

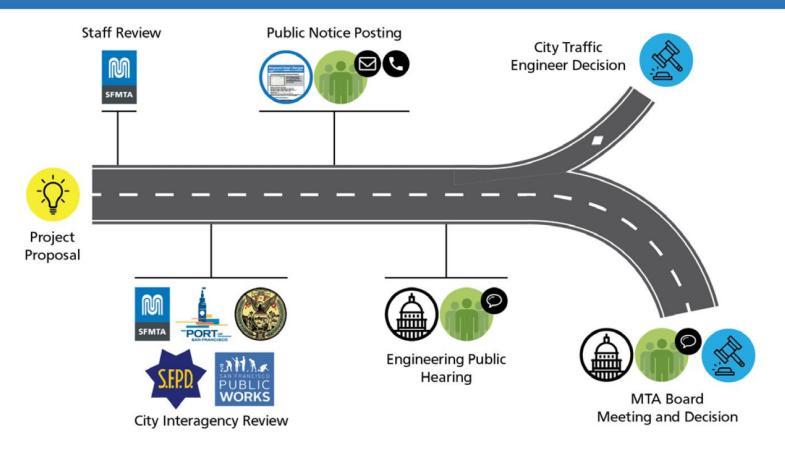
April 8, 2022 Engineering Public Hearing

https://sfmta.com/enghearing Conference Line: 888-398-2342 Access Code: 8647385#

SFMTA.com/ENGSpeakerCard

Proposed Street Changes

How does a proposed street change get approved?



https://www.sfmta.com/committees/engineering-public-hearings



Public Hearing Decision Posting

Results will be posted by 5 PM next Friday

https://www.sfmta.com/calendar/engineering-public-hearing-meeting-april-8-2022

Referenced Materials

Engineering Public Hearing Agenda, December 17, 2021
C Engineering Public Hearing Agenda, December 17, 2021
C Engineering Public Hearing Results, December 17, 2021







April 8, 2022 Engineering Public Hearing

https://sfmta.com/enghearing Conference Line: 888-398-2342 Access Code: 8647385#

SFMTA.com/ENGSpeakerCard

1. ESTABLISH - RESIDENTIAL PERMIT PARKING AREA T 254 Laguna Honda Blvd (Supervisor District 7) (Requires approval by the SFMTA Board) Gerry Porras, gerry.porras@sfmta.com





Conference Line: 1-888-398-2342 (use access code: 8647385)



2. ESTABLISH - RESIDENTIAL PERMIT PARKING AREA L 538-540 Balboa Street between 7th and 6th Avenues (Supervisor District 1) (Requires approval by the SFMTA Board) Gerry Porras, gerry.porras@sfmta.com






Conference Line: 1-888-398-2342 (use access code: 8647385)



3. ESTABLISH - RESIDENTIAL PERMIT PARKING AREA C 620 Jones Street between Post Street and Geary Street (Supervisor District 3) (Requires approval by the SFMTA Board) Gerry Porras, gerry.porras@sfmta.com






Conference Line: 1-888-398-2342 (use access code: 8647385)



4. ESTABLISH - RESIDENTIAL PERMIT PARKING AREA Q 1301-1327 Haight Street (Supervisor District 5) (Requires approval by the SFMTA Board) Gerry Porras, gerry.porras@sfmta.com






Conference Line: 1-888-398-2342 (use access code: 8647385)



5. ESTABLISH - RESIDENTIAL PERMIT PARKING AREA I

1946-1954 Mission Street between 15th and 16th Streets (Supervisor District 9) (Requires approval by the SFMTA Board) Gerry Porras, gerry.porras@sfmta.com






Conference Line: 1-888-398-2342 (use access code: 8647385)



6. ESTABLISH - RESIDENTIAL PERMIT PARKING AREA AA

3161-3163 Mission Street between Powers and Precita Avenues (Supervisor District 9) (Requires approval by the SFMTA Board) Gerry Porras, gerry.porras@sfmta.com






Conference Line: 1-888-398-2342 (use access code: 8647385)



7. ESTABLISH - RESIDENTIAL PERMIT PARKING AREA I

3172-3178 24th Street between South Van Ness Avenue and Shotwell Street (Supervisor District 9) (Requires approval by the SFMTA Board) Gerry Porras, gerry.porras@sfmta.com





Conference Line: 1-888-398-2342 (use access code: 8647385)



8. ESTABLISH - RESIDENTIAL PERMIT PARKING AREA Z

3751-3763 24th Street between Chattanooga Street and Church Street (Supervisor District 8) (Requires approval by the SFMTA Board) Gerry Porras, gerry.porras@sfmta.com





Conference Line: 1-888-398-2342 (use access code: 8647385)



9. RESCIND – RPP AREAS A, C, K, 2-HOUR PARKING 8 AM-9 PM, MONDAY THROUGH SATURDAY ESTABLISH - GENERAL METERED PARKING, TWO-HOUR TIME LIMIT, 9AM-6PM, MONDAY THROUGH SATURDAY Green Street, north side, from 30 feet to 90 feet west of Polk Street Green Street, south side, from 10 feet to 110 feet west of Polk Street

(Supervisor District 3) (Requires approval by the SFMTA Board) Kenya Wheeler, kenya.wheeler@sfmta.com







Conference Line: 1-888-398-2342 (use access code: 8647385)



10. ESTABLISH - GENERAL METERED PARKING, NO TIME LIMIT, 7AM-6PM, MONDAY THROUGH SATURDAY Rincon Street, west side, from Bryant Street to 180 feet north Rincon Street, east side, from Bryant Street to 180 feet north (Supervisor District 6) (Requires approval by the SFMTA Board) Kenya Wheeler, kenya.wheeler@sfmta.com





Conference Line: 1-888-398-2342 (use access code: 8647385)



11. ESTABLISH – STOP SIGNS Mangels Avenue, eastbound and westbound, at Nordhoff Street Nordhoff Street, southbound, at Mangels Avenue (Supervisor District 8) (Approvable by the City Traffic Engineer) Alvin Lam, alvin.lam@sfmta.com





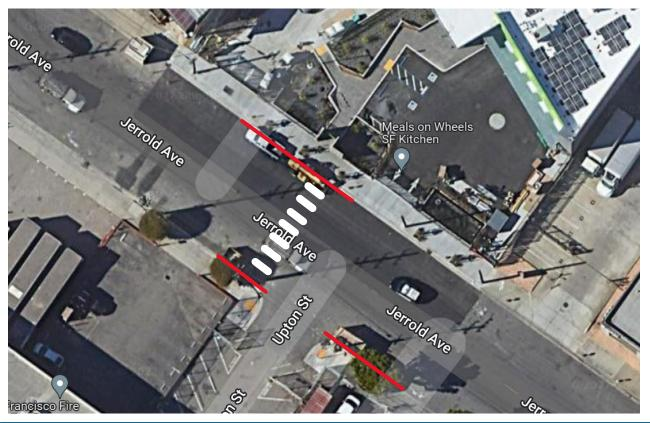


Conference Line: **1-888-398-2342** (use access code: 8647385) To comment on an item, press "1" and then "0" when prompted.



- A. Jerrold Avenue, south side, from Upton Street west curb line to 30 feet westerly (removes one parking space)
- B. Jerrold Avenue, south side, from Upton Street east curb line to 44 feet easterly (removes two parking spaces)
- C. Jerrold Avenue, north side, from 8 feet east of Upton Street west curb line to 62 feet westerly (removes three parking spaces)

(Supervisor District 10) (Approvable by the City Traffic Engineer) Alvin Lam, alvin.lam@sfmta.com







Conference Line: 1-888-398-2342 (use access code: 8647385)



13. ESTABLISH – STOP SIGN

Bertita Street, southbound, at Seneca Avenue (Supervisor District 11) (Approvable by the City Traffic Engineer) Amy Chun, amy.chun@sfmta.com








Conference Line: 1-888-398-2342 (use access code: 8647385)



14(a). ESTABLISH - RECTANGULAR RAPID FLASHING BEACON Turk Blvd at Roselyn Terrace, west leg (Approvable by the City Traffic Engineer) 14(b). ESTABLISH - CROSSWALK CLOSURE Turk Blvd at Roselyn Terrace, east side (Requires approval by the SFMTA Board) 14(c). ESTABLISH - CROSSWALK CLOSURE

Turk Blvd at Kittredge Terrace, west side (Requires approval by the SFMTA Board) (Supervisor District 1) Elliot Goodrich, elliot.goodrich@sfmta.com

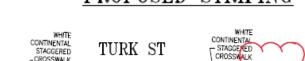
ONTINENTAL STAGGERED



200±'

Pavement Bars e STR 2634 for details





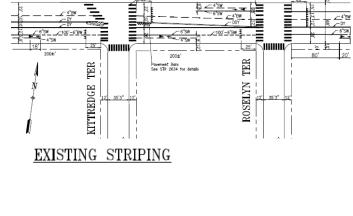
35'3*

ò.

25'

TER

ROSELYN



TURK ST

Conference Line: 1-888-398-2342 (use access code: 8647385)

JÜDHIV

35'3"

-100*

TER

KITTREDGE

200±'



15. RESCIND – 25 MPH SPEED LIMIT ESTABLISH – 20 MPH SPEED LIMIT

- A. 9th Avenue, between Lincoln Way and Judah Street (Supervisor District 5)
- B. Balboa Street, between 33rd Avenue and 39th Avenue (Supervisor District 1)
- C. Chestnut Street, between Divisadero Street and Fillmore Street (Supervisor District 2)
- D. Clement Street, between 26th Avenue and 22nd Avenue (Supervisor District 1)
- E. Grant Avenue, between Market Street and Filbert Street (Supervisor District 3)
- F. Irving Street, between 27th Avenue and 15th Avenue (Supervisor Districts 4 and 5)
- G. Irving Street, between 12th Avenue and 6th Avenue (Supervisor District 5)
- H. Jefferson Street, between Jones Street and Powell Street (Supervisor District 3)
- I. Post Street, between Laguna Street and Fillmore Street (Supervisor District 5)
- J. Sacramento Street, between Spruce Street and Lyon Street (Supervisor District 2)
- K. Union Street, between Steiner Street and Van Ness Avenue (Supervisor District 2)

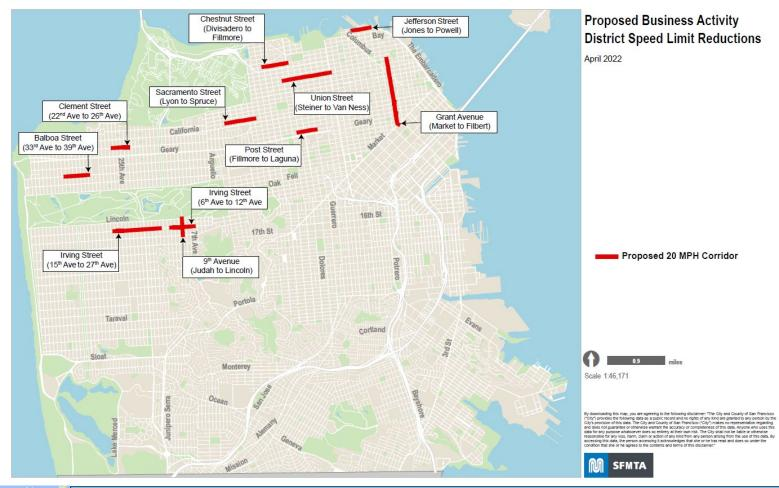
(Requires approval by the SFMTA Board) Jeffrey Tom, Jeffrey.tom@sfmta.com



Conference Line: 1-888-398-2342 (use access code: 8647385)



15. RESCIND – 25 MPH SPEED LIMIT ESTABLISH – 20 MPH SPEED LIMIT

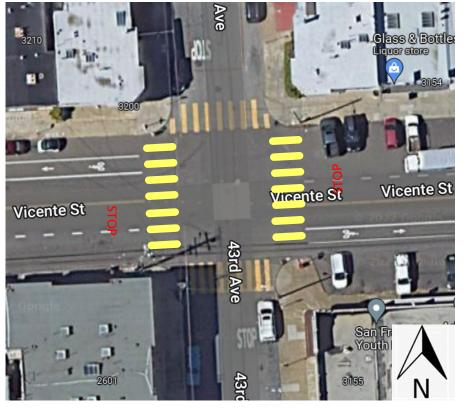


Conference Line: 1-888-398-2342 (use access code: 8647385)



16. ESTABLISH – STOP SIGNS

Vicente Street, eastbound and westbound, at 43rd Avenue, making this intersection an all-way STOP Wawona Street, eastbound and westbound, at 43rd Avenue, making this intersection an all-way STOP (Supervisor District 4) (Approvable by the City Traffic Engineer) Jeffrey Tom, jeffrey.tom@sfmta.com





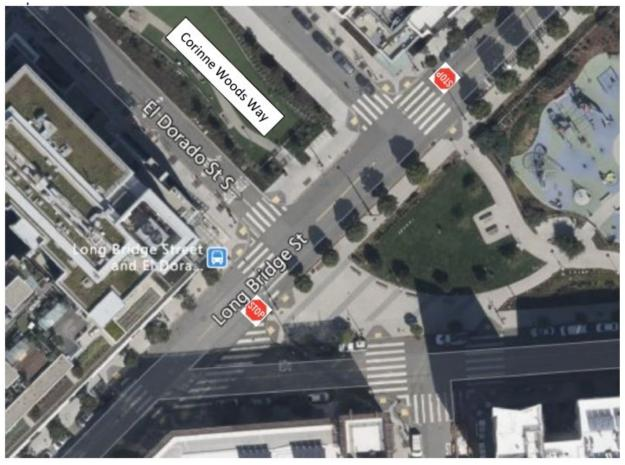


Conference Line: **1-888-398-2342** (use access code: 8647385) To comment on an item, press "1" and then "0" when prompted.



17. ESTABLISH – STOP SIGNS

Long Bridge Street, eastbound and westbound, at Corinne Woods Way, making this intersection an all-way STOP (Supervisor District 6) (Approvable by the City Traffic Engineer) Jeffrey Tom, jeffrey.tom@sfmta.com







Conference Line: 1-888-398-2342 (use access code: 8647385)



18. ESTABLISH – TOW-AWAY, NO PARKING ANYTIME

Molimo Drive, west side, from north of 526 Molimo Drive to dead-end (100 feet total) (Supervisor District 7) (Requires approval by the SFMTA Board) Simon Qin, simon.qin@sfmta.com

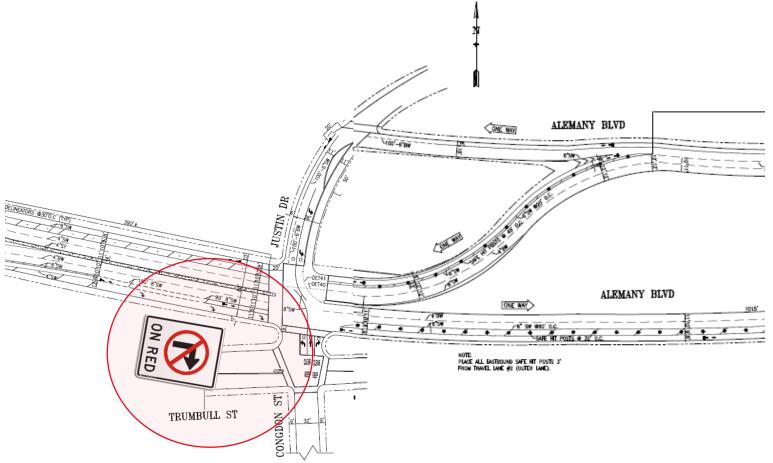




Conference Line: 1-888-398-2342 (use access code: 8647385)



19. ESTABLISH – NO RIGHT TURN ON RED Alemany Boulevard, eastbound at Congdon Street (Supervisor District 11) (Approvable by the City Traffic Engineer) Simon Qin, simon.qin@sfmta.com



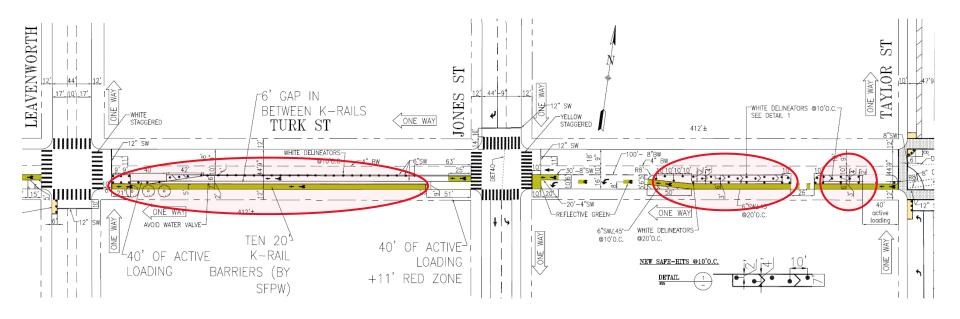


Conference Line: 1-888-398-2342 (use access code: 8647385)



20. ESTABLISH - TOW-AWAY, NO STOPPING ANYTIME

A. Turk Street, south side, from 40 feet to 85 feet west of Taylor Street (removes Tow-Away No Parking Except Active Loading Zone)
B. Turk Street, south side, from 131 feet to 231 feet west of Taylor Street (removes Tow-Away No Parking Except Active Loading Zone)
C. Turk Street, south side, from 51 feet to 343 feet west of Jones Street (removes Tow-Away No Parking Except Active Loading Zone)
D. Turk Street, south side, from 172 feet to 217 feet west of Leavenworth Street (removes Tow-Away No Parking Except Active Loading Zone)
E. Turk Street, south side, from Dodge Place to 294 feet east of Dodge Place (removes Tow-Away No Parking Except Active Loading Zone)
(Supervisor District 6) (Requires approval by the SFMTA Board) Shahram Shariati, Shahram.shariati@sfmta.com



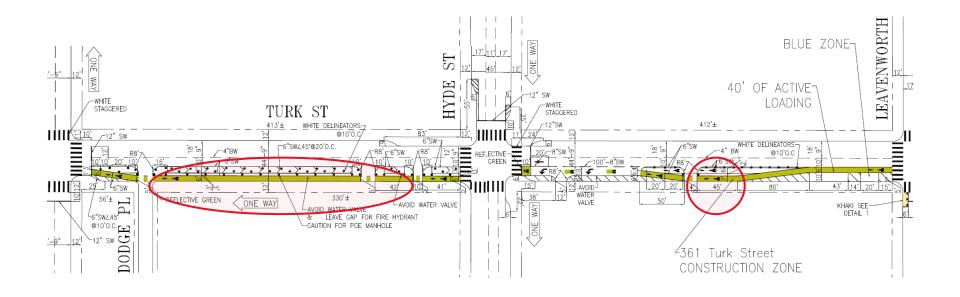


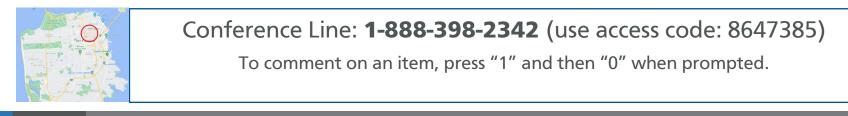
Conference Line: 1-888-398-2342 (use access code: 8647385)



20. ESTABLISH - TOW-AWAY, NO STOPPING ANYTIME

A. Turk Street, south side, from 40 feet to 85 feet west of Taylor Street (removes Tow-Away No Parking Except Active Loading Zone)
B. Turk Street, south side, from 131 feet to 231 feet west of Taylor Street (removes Tow-Away No Parking Except Active Loading Zone)
C. Turk Street, south side, from 51 feet to 343 feet west of Jones Street (removes Tow-Away No Parking Except Active Loading Zone)
D. Turk Street, south side, from 172 feet to 217 feet west of Leavenworth Street (removes Tow-Away No Parking Except Active Loading Zone)
E. Turk Street, south side, from Dodge Place to 294 feet east of Dodge Place (removes Tow-Away No Parking Except Active Loading Zone)
(Supervisor District 6) (Requires approval by the SFMTA Board) Shahram Shariati, Shahram.shariati@sfmta.com

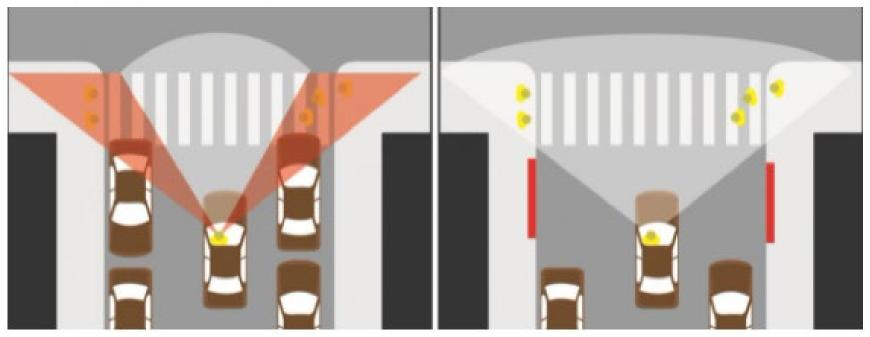






DAYLIGHTING

How does it work?





Conference Line: 1-888-398-2342 (use access code: 8647385)

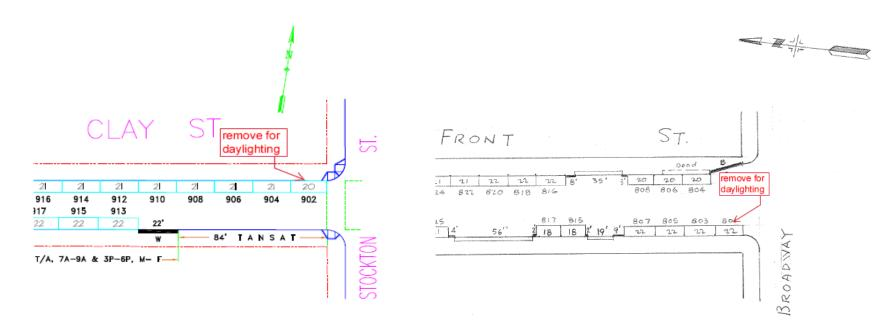


A. Clay Street, north side, from Stockton Street to 20 feet westerly (rescinds meter #359-09020) B. Front Street, west side, from Broadway to 22 feet northerly (rescinds meter #422-08010)

C. Kearny Street, east side, from 5 feet to 25 feet south of Broadway (rescinds meter #520-10320)

- D. Powell Street, west side, from 4 feet to 22 feet north of Washington Street (rescinds meter #616-11010)
- E. Columbus Avenue, south side, from 5 feet to 26 feet west of Lombard Street (rescinds meter #363-09010)
- F. Vallejo Street, north side, from 12 feet to 18 feet east of Columbus Avenue (rescinds meter #705-06120)
- G. Columbus Avenue, south side, from 2 feet to 20 feet west of Bay Street (rescinds meter #363-12010)
- H. Leavenworth Street, east side, from 3 feet to 22 feet south of Beach Street (rescinds meter #546-27280)

(Supervisor District 3) (Approvable by the City Traffic Engineer) Maurice Growney, Maurice.Growney@sfmta.com



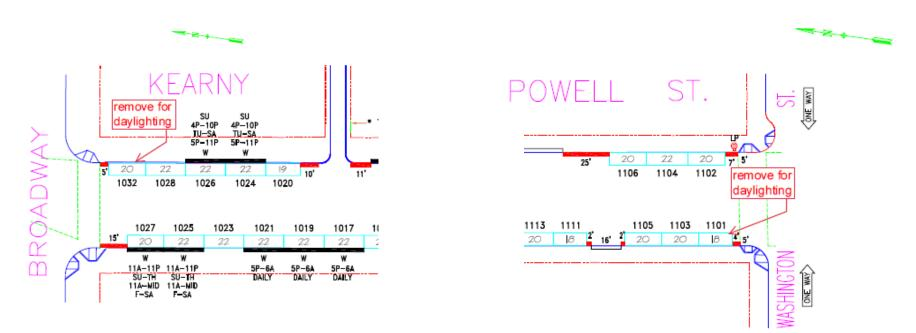


Conference Line: 1-888-398-2342 (use access code: 8647385)



- A. Clay Street, north side, from Stockton Street to 20 feet westerly (rescinds meter #359-09020)
- B. Front Street, west side, from Broadway to 22 feet northerly (rescinds meter #422-08010)
- C. Kearny Street, east side, from 5 feet to 25 feet south of Broadway (rescinds meter #520-10320)
- D. Powell Street, west side, from 4 feet to 22 feet north of Washington Street (rescinds meter #616-11010)
- E. Columbus Avenue, south side, from 5 feet to 26 feet west of Lombard Street (rescinds meter #363-09010)
- F. Vallejo Street, north side, from 12 feet to 18 feet east of Columbus Avenue (rescinds meter #705-06120)
- G. Columbus Avenue, south side, from 2 feet to 20 feet west of Bay Street (rescinds meter #363-12010)
- H. Leavenworth Street, east side, from 3 feet to 22 feet south of Beach Street (rescinds meter #546-27280)

(Supervisor District 3) (Approvable by the City Traffic Engineer) Maurice Growney, Maurice.Growney@sfmta.com



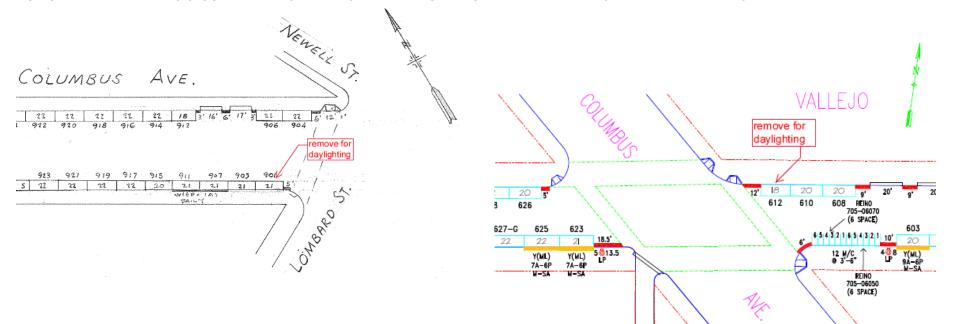


Conference Line: 1-888-398-2342 (use access code: 8647385)



- A. Clay Street, north side, from Stockton Street to 20 feet westerly (rescinds meter #359-09020)
- B. Front Street, west side, from Broadway to 22 feet northerly (rescinds meter #422-08010)
- C. Kearny Street, east side, from 5 feet to 25 feet south of Broadway (rescinds meter #520-10320)
- D. Powell Street, west side, from 4 feet to 22 feet north of Washington Street (rescinds meter #616-11010)
- E. Columbus Avenue, south side, from 5 feet to 26 feet west of Lombard Street (rescinds meter #363-09010)
- F. Vallejo Street, north side, from 12 feet to 18 feet east of Columbus Avenue (rescinds meter #705-06120)
- G. Columbus Avenue, south side, from 2 feet to 20 feet west of Bay Street (rescinds meter #363-12010)
- H. Leavenworth Street, east side, from 3 feet to 22 feet south of Beach Street (rescinds meter #546-27280)

(Supervisor District 3) (Approvable by the City Traffic Engineer) Maurice Growney, Maurice.Growney@sfmta.com



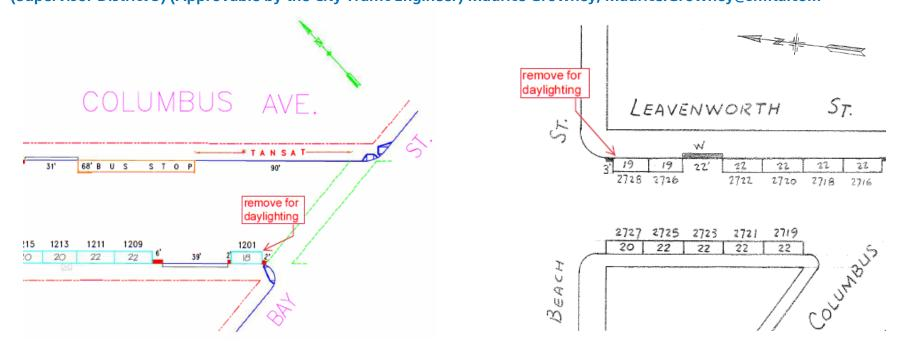


Conference Line: 1-888-398-2342 (use access code: 8647385)



- A. Clay Street, north side, from Stockton Street to 20 feet westerly (rescinds meter #359-09020)
- B. Front Street, west side, from Broadway to 22 feet northerly (rescinds meter #422-08010)
- C. Kearny Street, east side, from 5 feet to 25 feet south of Broadway (rescinds meter #520-10320)
- D. Powell Street, west side, from 4 feet to 22 feet north of Washington Street (rescinds meter #616-11010)
- E. Columbus Avenue, south side, from 5 feet to 26 feet west of Lombard Street (rescinds meter #363-09010)
- F. Vallejo Street, north side, from 12 feet to 18 feet east of Columbus Avenue (rescinds meter #705-06120)
- G. Columbus Avenue, south side, from 2 feet to 20 feet west of Bay Street (rescinds meter #363-12010)

H. Leavenworth Street, east side, from 3 feet to 22 feet south of Beach Street (rescinds meter #546-27280) (Supervisor District 3) (Approvable by the City Traffic Engineer) Maurice Growney, Maurice.Growney@sfmta.com





Conference Line: 1-888-398-2342 (use access code: 8647385)



A. Beach Street, north side, from 7 feet east of Jones Street to 22 feet easterly (removes General Metered Parking Space #438) B. Mason Street, west side, from 4 feet north of Beach Street to 18 feet northerly (removes General Metered Parking Space #2601)

C. Columbus Avenue, east side, from 9 feet south of North Point Street to 20 feet southerly (removes General Metered Parking Space #1228) D. Columbus Avenue, west side, from 10 feet north of Leavenworth Street to 18 feet northerly (removes General Metered Parking Space #1313)

E. California Street, north side, from Stockton Street to 22 feet easterly (removes General Metered Parking Space #748)

F. Vallejo Street, south side, from 5 feet west of Stockton Street to 19 feet westerly (removes General Metered Parking Space #701)

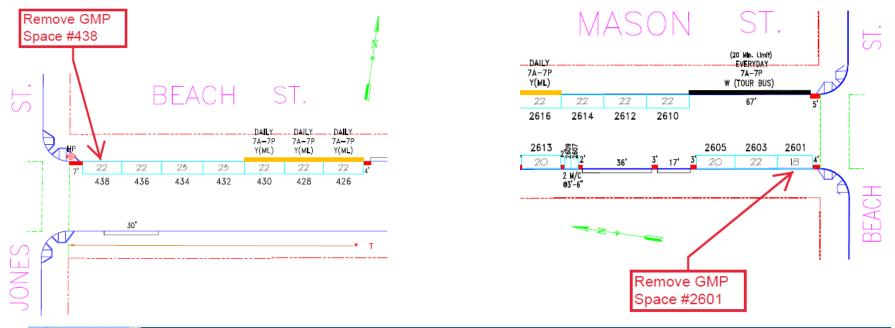
G. Vallejo Street, north side, from 5 feet east of Stockton Street to 20 feet easterly (removes General Metered Parking Space #638)

H. Taylor Street, west side, from 3 feet north of Beach Street to 18 feet northerly (removes General Metered Parking Space #2701)

I. Grant Avenue, east side, from 5 feet south of Post Street to 20 feet southerly (removes General Metered Parking Space #128)

J. Pine Street, north side, from Stockton Street to 20 feet easterly (removes General Metered Parking Space #648)

(Supervisor District 3) (Approvable by the City Traffic Engineer) Shahram Shariati, Shahram.Shariati@sfmta.com





Conference Line: 1-888-398-2342 (use access code: 8647385)




- A. Beach Street, north side, from 7 feet east of Jones Street to 22 feet easterly (removes General Metered Parking Space #438)
- B. Mason Street, west side, from 4 feet north of Beach Street to 18 feet northerly (removes General Metered Parking Space #2601)

C. Columbus Avenue, east side, from 9 feet south of North Point Street to 20 feet southerly (removes General Metered Parking Space #1228) D. Columbus Avenue, west side, from 10 feet north of Leavenworth Street to 18 feet northerly (removes General Metered Parking Space #1313)

- E. California Street, north side, from Stockton Street to 22 feet easterly (removes General Metered Parking Space #748)
- F. Vallejo Street, south side, from 5 feet west of Stockton Street to 19 feet westerly (removes General Metered Parking Space #701)
- G. Vallejo Street, north side, from 5 feet east of Stockton Street to 20 feet easterly (removes General Metered Parking Space #638)
- H. Taylor Street, west side, from 3 feet north of Beach Street to 18 feet northerly (removes General Metered Parking Space #2701)
- I. Grant Avenue, east side, from 5 feet south of Post Street to 20 feet southerly (removes General Metered Parking Space #128)
- J. Pine Street, north side, from Stockton Street to 20 feet easterly (removes General Metered Parking Space #648)

(Supervisor District 3) (Approvable by the City Traffic Engineer) Shahram Shariati, Shahram.Shariati@sfmta.com



Conference Line: 1-888-398-2342 (use access code: 8647385)



- A. Beach Street, north side, from 7 feet east of Jones Street to 22 feet easterly (removes General Metered Parking Space #438)
- B. Mason Street, west side, from 4 feet north of Beach Street to 18 feet northerly (removes General Metered Parking Space #2601)
- C. Columbus Avenue, east side, from 9 feet south of North Point Street to 20 feet southerly (removes General Metered Parking Space #1228)
- D. Columbus Avenue, west side, from 10 feet north of Leavenworth Street to 18 feet northerly (removes General Metered Parking Space #1313)
- E. California Street, north side, from Stockton Street to 22 feet easterly (removes General Metered Parking Space #748)
- F. Vallejo Street, south side, from 5 feet west of Stockton Street to 19 feet westerly (removes General Metered Parking Space #701)
- G. Vallejo Street, north side, from 5 feet east of Stockton Street to 20 feet easterly (removes General Metered Parking Space #638)
- H. Taylor Street, west side, from 3 feet north of Beach Street to 18 feet northerly (removes General Metered Parking Space #2701)
- I. Grant Avenue, east side, from 5 feet south of Post Street to 20 feet southerly (removes General Metered Parking Space #128)
- J. Pine Street, north side, from Stockton Street to 20 feet easterly (removes General Metered Parking Space #648)

(Supervisor District 3) (Approvable by the City Traffic Engineer) Shahram Shariati, Shahram.Shariati@sfmta.com



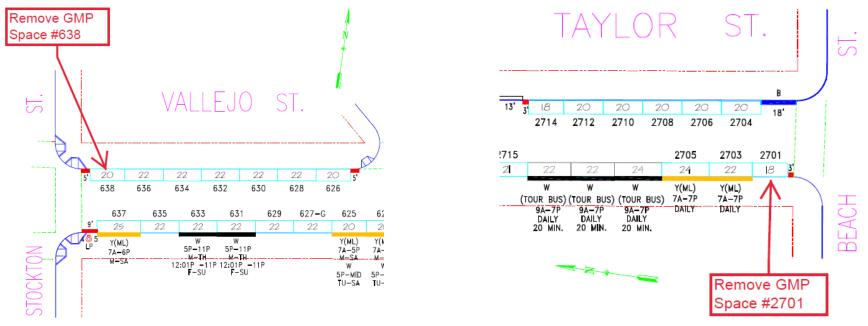


Conference Line: 1-888-398-2342 (use access code: 8647385)



- A. Beach Street, north side, from 7 feet east of Jones Street to 22 feet easterly (removes General Metered Parking Space #438)
- B. Mason Street, west side, from 4 feet north of Beach Street to 18 feet northerly (removes General Metered Parking Space #2601)
- C. Columbus Avenue, east side, from 9 feet south of North Point Street to 20 feet southerly (removes General Metered Parking Space #1228)
- D. Columbus Avenue, west side, from 10 feet north of Leavenworth Street to 18 feet northerly (removes General Metered Parking Space #1313)
- E. California Street, north side, from Stockton Street to 22 feet easterly (removes General Metered Parking Space #748)
- F. Vallejo Street, south side, from 5 feet west of Stockton Street to 19 feet westerly (removes General Metered Parking Space #701)
- G. Vallejo Street, north side, from 5 feet east of Stockton Street to 20 feet easterly (removes General Metered Parking Space #638) H. Taylor Street, west side, from 3 feet north of Beach Street to 18 feet northerly (removes General Metered Parking Space #2701)
- I. Grant Avenue, east side, from 5 feet south of Post Street to 20 feet southerly (removes General Metered Parking Space #128)
- J. Pine Street, north side, from Stockton Street to 20 feet easterly (removes General Metered Parking Space #648)

(Supervisor District 3) (Approvable by the City Traffic Engineer) Shahram Shariati, Shahram.Shariati@sfmta.com



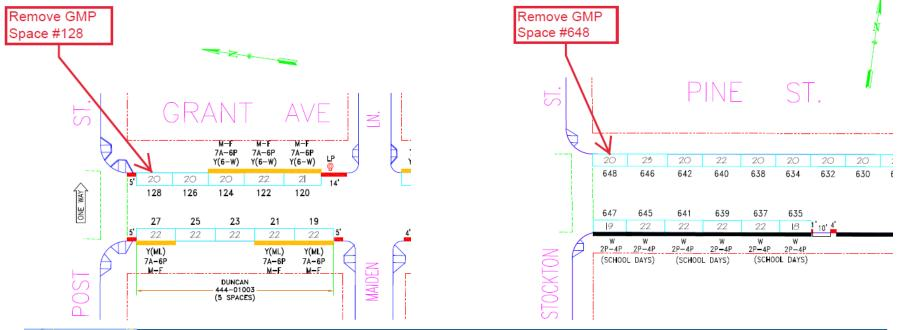


Conference Line: 1-888-398-2342 (use access code: 8647385)



- A. Beach Street, north side, from 7 feet east of Jones Street to 22 feet easterly (removes General Metered Parking Space #438)
- B. Mason Street, west side, from 4 feet north of Beach Street to 18 feet northerly (removes General Metered Parking Space #2601)
- C. Columbus Avenue, east side, from 9 feet south of North Point Street to 20 feet southerly (removes General Metered Parking Space #1228)
- D. Columbus Avenue, west side, from 10 feet north of Leavenworth Street to 18 feet northerly (removes General Metered Parking Space #1313)
- E. California Street, north side, from Stockton Street to 22 feet easterly (removes General Metered Parking Space #748)
- F. Vallejo Street, south side, from 5 feet west of Stockton Street to 19 feet westerly (removes General Metered Parking Space #701)
- G. Vallejo Street, north side, from 5 feet east of Stockton Street to 20 feet easterly (removes General Metered Parking Space #638)
- H. Taylor Street, west side, from 3 feet north of Beach Street to 18 feet northerly (removes General Metered Parking Space #2701)

I. Grant Avenue, east side, from 5 feet south of Post Street to 20 feet southerly (removes General Metered Parking Space #128) J. Pine Street, north side, from Stockton Street to 20 feet easterly (removes General Metered Parking Space #648) (Supervisor District 3) (Approvable by the City Traffic Engineer) Shahram Shariati, Shahram.Shariati@sfmta.com





Conference Line: 1-888-398-2342 (use access code: 8647385)

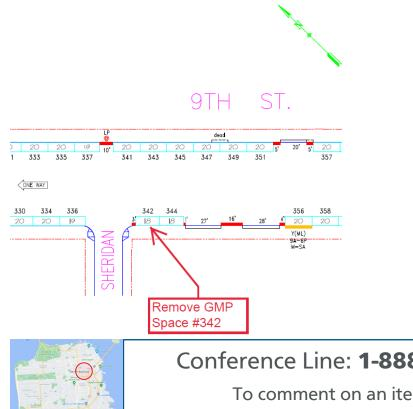


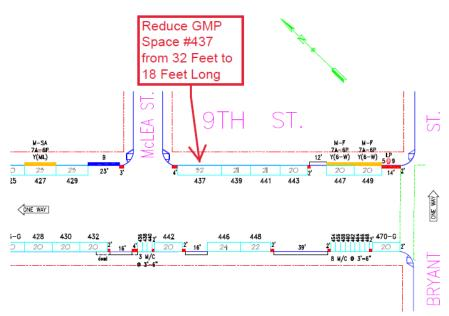
A. 9th Street, west side, from 3 feet south of Sheridan Street to 18 feet southerly (removes General Metered Parking Space #342)

B. 9th Street, east side, from 4 feet south of McLea Street to 14 feet southerly (reduces General Metered Parking Space #437 from 32 feet to 18 feet long)

C. 9th Street, east side, from Bryant Street to 20 feet southerly (removes General Metered Parking Space #501 and reduces General Metered Parking Space #503 from 20 feet to 18 feet long)

D.11th Street, east side, from Kissling Street to 19 feet southerly (removes General Metered Parking Space #223)E.11th Street, west side, from Harrison Street to 20 feet northerly (removes General Metered Parking Space #356)(Supervisor District 6) (Approvable by the City Traffic Engineer) Shahram Shariati, Shahram.Shariati@sfmta.com





Conference Line: 1-888-398-2342 (use access code: 8647385)

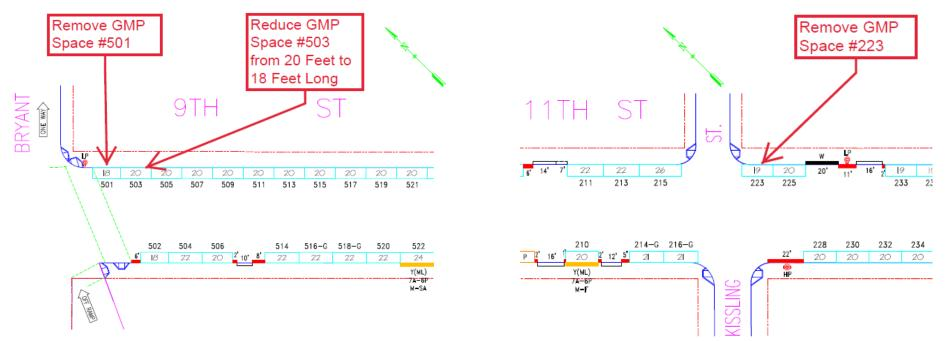


A. 9th Street, west side, from 3 feet south of Sheridan Street to 18 feet southerly (removes General Metered Parking Space #342)

B. 9th Street, east side, from 4 feet south of McLea Street to 14 feet southerly (reduces General Metered Parking Space #437 from 32 feet to 18 feet long)

C. 9th Street, east side, from Bryant Street to 20 feet southerly (removes General Metered Parking Space #501 and reduces General Metered Parking Space #503 from 20 feet to 18 feet long)

D.11th Street, east side, from Kissling Street to 19 feet southerly (removes General Metered Parking Space #223)E.11th Street, west side, from Harrison Street to 20 feet northerly (removes General Metered Parking Space #356)(Supervisor District 6) (Approvable by the City Traffic Engineer) Shahram Shariati, Shahram.Shariati@sfmta.com





Conference Line: 1-888-398-2342 (use access code: 8647385)



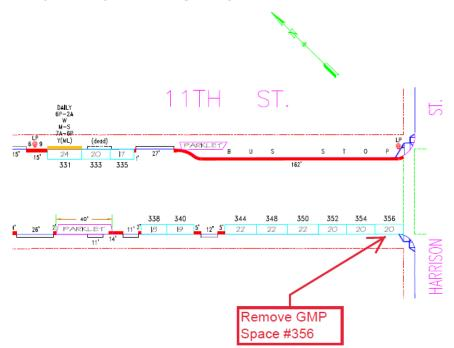
A. 9th Street, west side, from 3 feet south of Sheridan Street to 18 feet southerly (removes General Metered Parking Space #342)

B. 9th Street, east side, from 4 feet south of McLea Street to 14 feet southerly (reduces General Metered Parking Space #437 from 32 feet to 18 feet long)

C. 9th Street, east side, from Bryant Street to 20 feet southerly (removes General Metered Parking Space #501 and reduces General Metered Parking Space #503 from 20 feet to 18 feet long)

D. 11th Street, east side, from Kissling Street to 19 feet southerly (removes General Metered Parking Space #223)

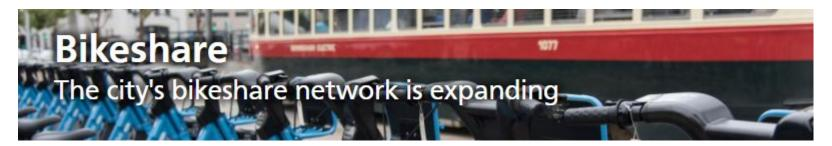
E. 11th Street, west side, from Harrison Street to 20 feet northerly (removes General Metered Parking Space #356) (Supervisor District 6) (Approvable by the City Traffic Engineer) Shahram Shariati, Shahram.Shariati@sfmta.com






Conference Line: 1-888-398-2342 (use access code: 8647385)





https://www.sfmta.com/getting-around/bike/bike-share

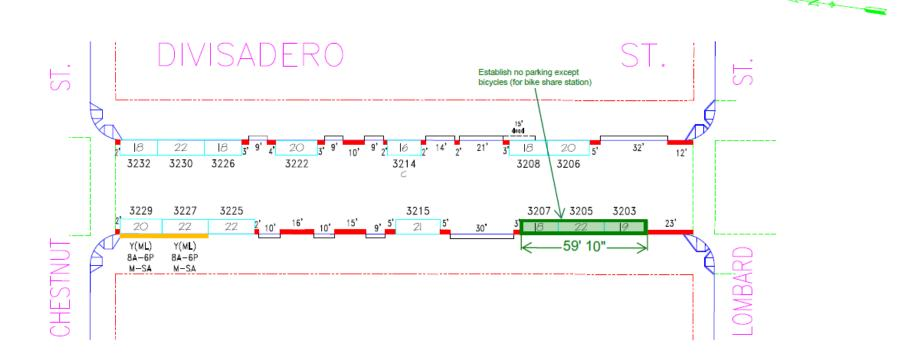


Quick Links

Overview | Equity | Bikeshare's Purpose | System Planning and Station Siting | Bay Area Bike Share Pilot | Stationless Bikeshare | Bikeshare Data



24. ESTABLISH – NO STOPPING EXCEPT BICYCLES ESTABLISH – BIKE SHARE STATION Divisadero Street, west side, from 24 feet to 84 feet north of Lombard Street (60-foot bike share station in parking lane) (Supervisor District 2) (Approvable by the City Traffic Engineer) Laura Stonehill, laura.stonehill@sfmta.com

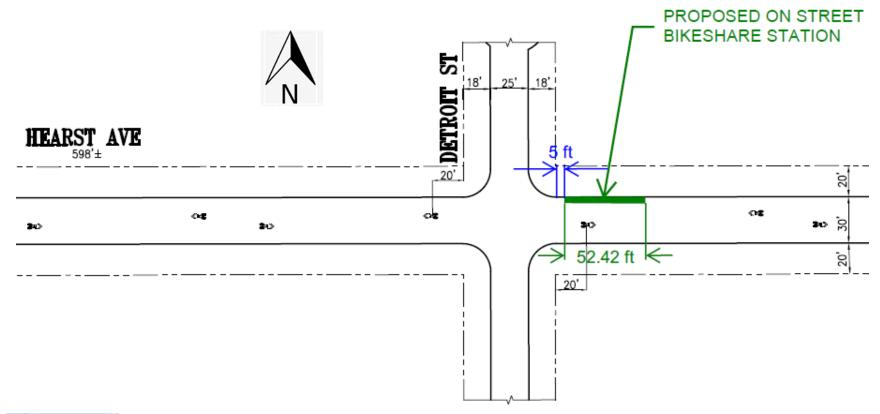




Conference Line: 1-888-398-2342 (use access code: 8647385)



25. ESTABLISH – NO STOPPING EXCEPT BICYCLES ESTABLISH – BIKE SHARE STATION Hearst Avenue, north side, from Detroit Street to 64 feet easterly (52-foot bike share station with red zones on either end) (Supervisor District 7) (Approvable by the City Traffic Engineer) Laura Stonehill, laura.stonehill@sfmta.com

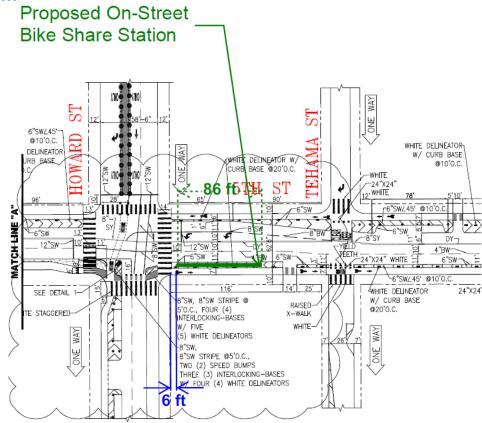




Conference Line: 1-888-398-2342 (use access code: 8647385)



26. ESTABLISH – NO STOPPING EXCEPT BICYCLES ESTABLISH – BIKE SHARE STATION 5th Street, west side, from 6 feet to 92 feet south of Howard Street (86-foot bike share station with angled plates in floating buffer) (Supervisor District 6) (Approvable by the City Traffic Engineer) Laura Stonehill, laura.stonehill@sfmta.com







Conference Line: 1-888-398-2342 (use access code: 8647385)



PUBLIC COMMENT



Conference Line: 1-888-398-2342 (use access code: 8647385)



Public Hearing Decision Posting

Results will be posted by 5 PM next Friday

https://www.sfmta.com/calendar/engineering-public-hearing-meeting-april-8-2022

Referenced Materials

Engineering Public Hearing Agenda, December 17, 2021
C Engineering Public Hearing Agenda, December 17, 2021
C Engineering Public Hearing Results, December 17, 2021







Next Engineering Public Hearing April 22, 2022

https://sfmta.com/enghearing Conference Line: 888-398-2342 Access Code: 8647385#