SFMTA - TASC SUMMARY SHEET

PreStaff_Date: 10/13/2020 Requested_by: SFMTA Handled: Ashley Kim (646-2565)	☐ Public Hearing Consent ☐ Public Hearing Regular ☐ Informational / Other	No objections: Item Held: Other:
Section Head: M.Sallaberry MS PH - Regular Location: Howard Street at Beale Street		
Subject: ESTABLISH TOW-AWAY, NO PARKING ANYTIME		
PROPOSAL / REQUEST: ESTABLISH – TOW-AWAY, NO PARKING ANYTIME		
Howard Street, north side, from Beale Street to 51 feet westerly		
(Supervisor District 6)		
Ashley Kim, Ashley.kim@sfmta.com		
Proposing a 51' tow-away, no parking zone on Howard Street, north side, from Beale Street to 51 feet westerly. The parking removal establishes tow-away no parking anytime and removes two proposed (but not yet installed) commercial loading spaces legislated near the northwest corner of Beale and Howard that would be in conflict with buses completing the southbound right turn from Beale Street to westbound Howard Street. Some buses making this southbound right turn utilize OCS, which restricts buses to use the north-most lane on Howard Street.		
BACKGROUND INFORMATION / COMMENTS		
This is cleanup legislation part of the Howard Quick Build Project. This parking removal is in response to the buses utilizing the southbound right turn. Some buses making the southbound right turn from Beale Street to westbound Howard Street utilize OCS, which restricts buses to use the northern-most lane on Howard Street. The purpose of this clean up legislation is to establish tow-away no parking anytime and remove two proposed (but not yet installed) commercial loading spaces legislated near the northwest corner of Beale and Howard that would be in potential conflict with buses completing the southbound right turn from Beale to westbound Howard. Loading needs in the immediate area would still be met with the implementation of TANPAT.		
HEARING NOTIFICATION AND PRO		IMENTAL CLEARANCE BY:

Aerial - Howard Quick-Build Project Limits

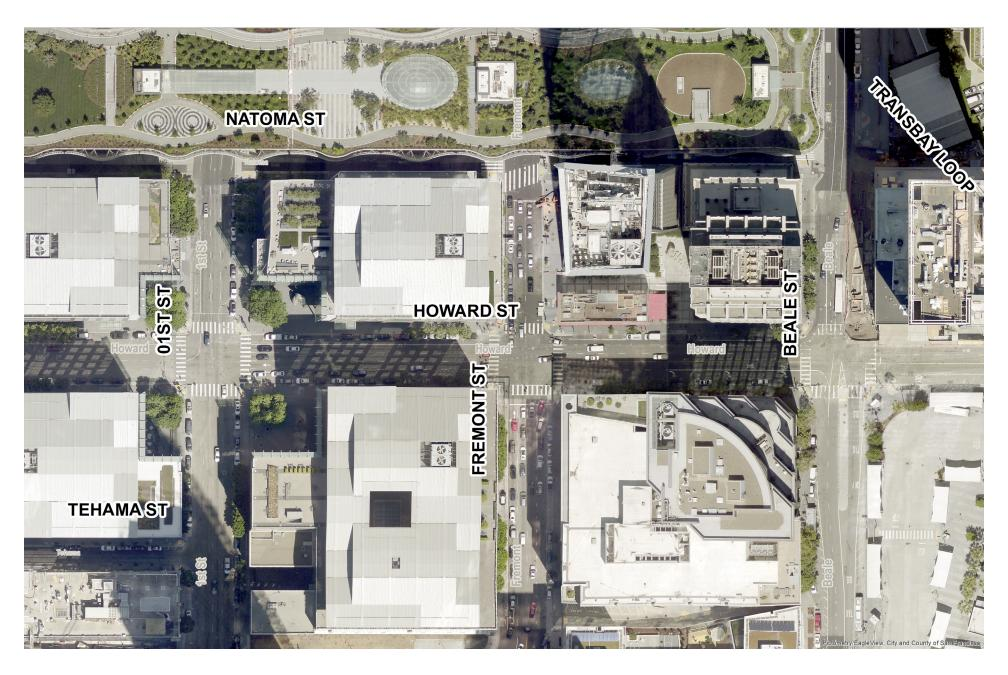


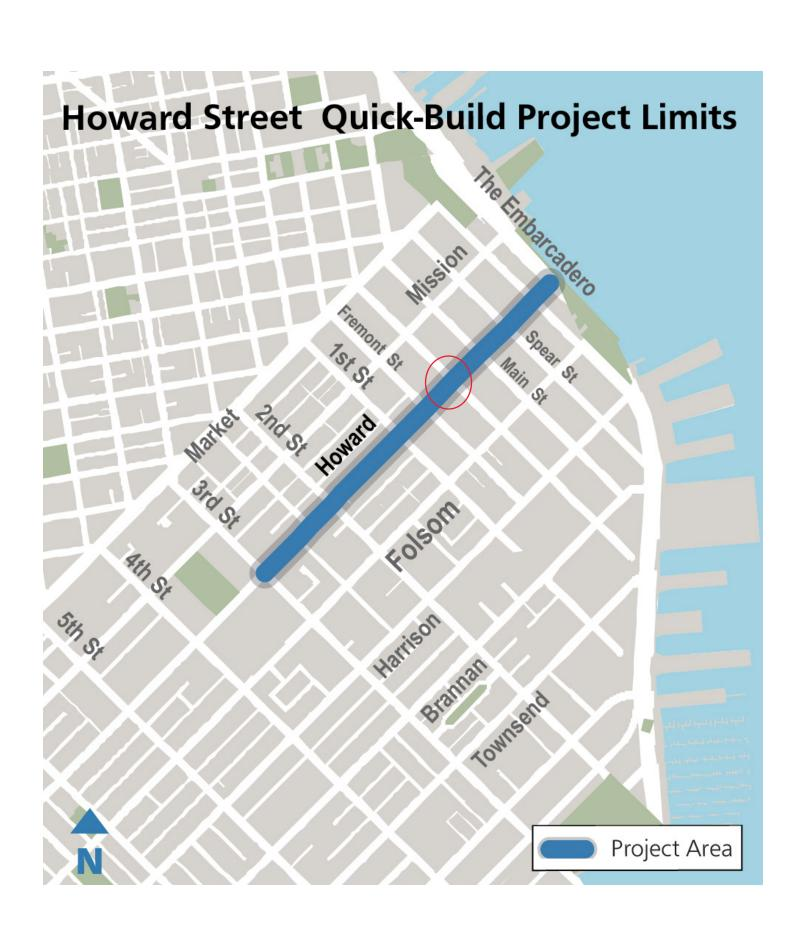
Howard Quick-Build Project Area (The Embarcadero to 3rd Street



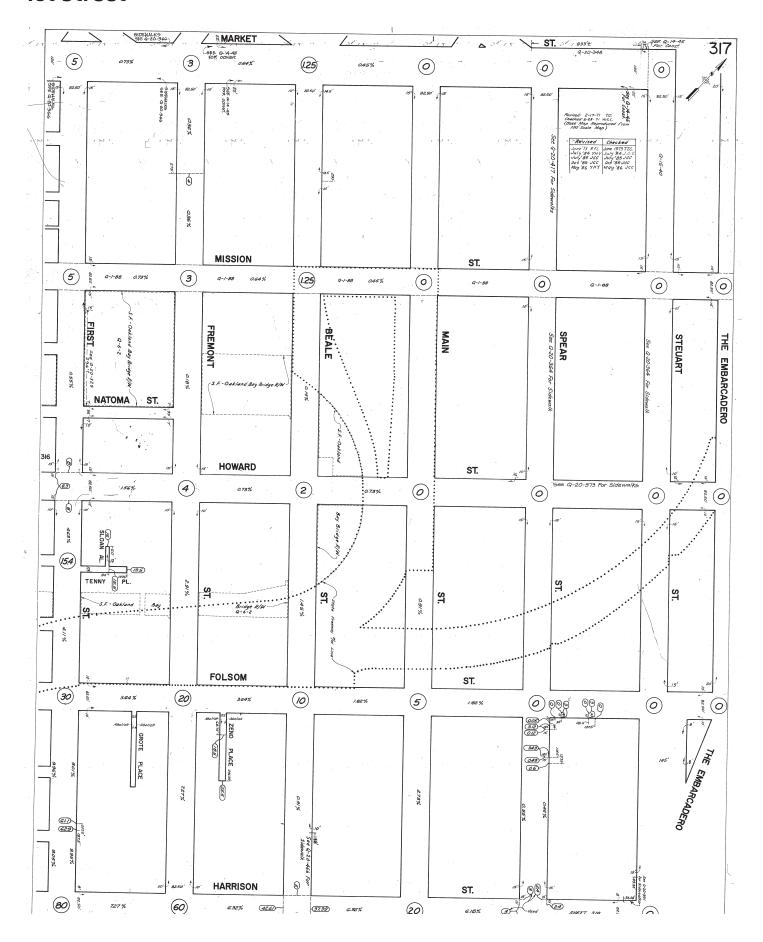
Aerial - Howard Between 1st to Beale Streets





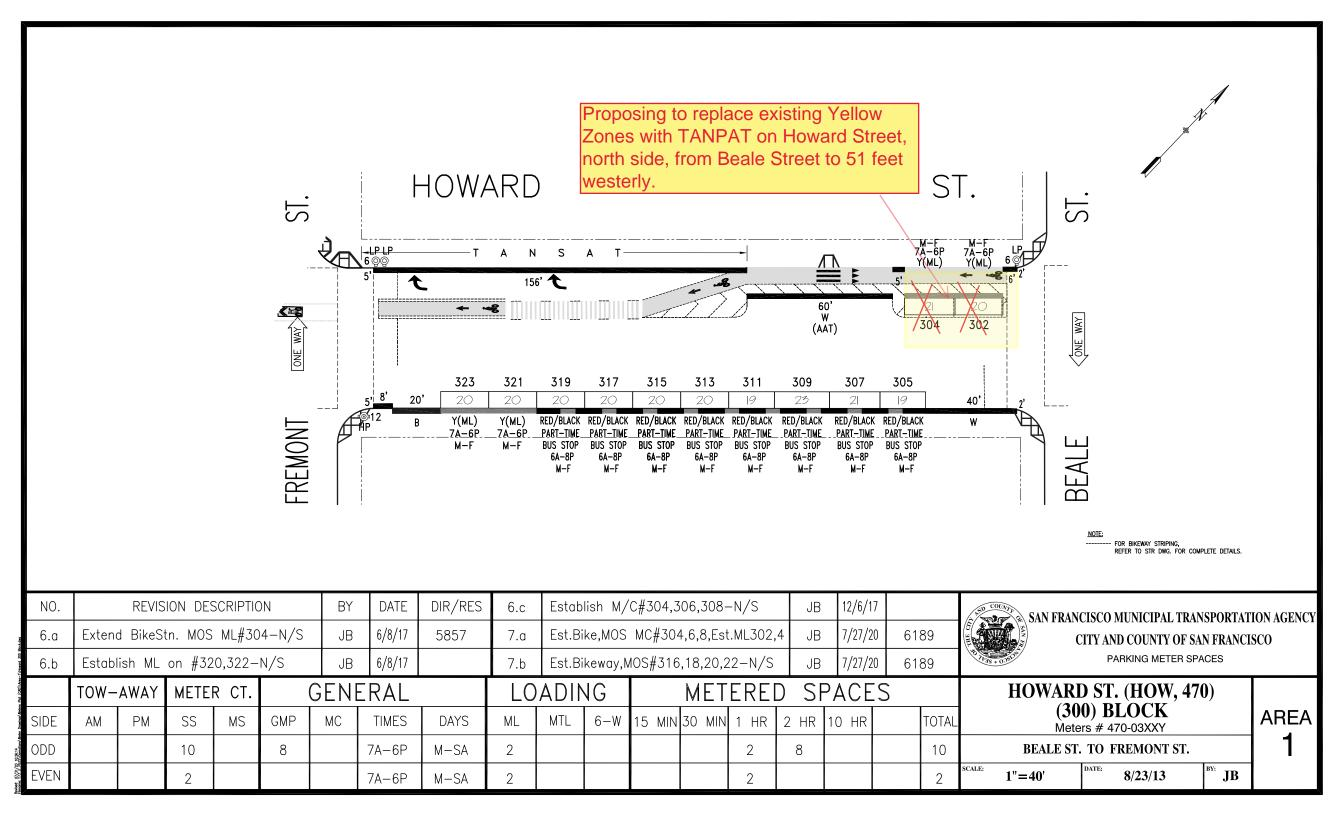


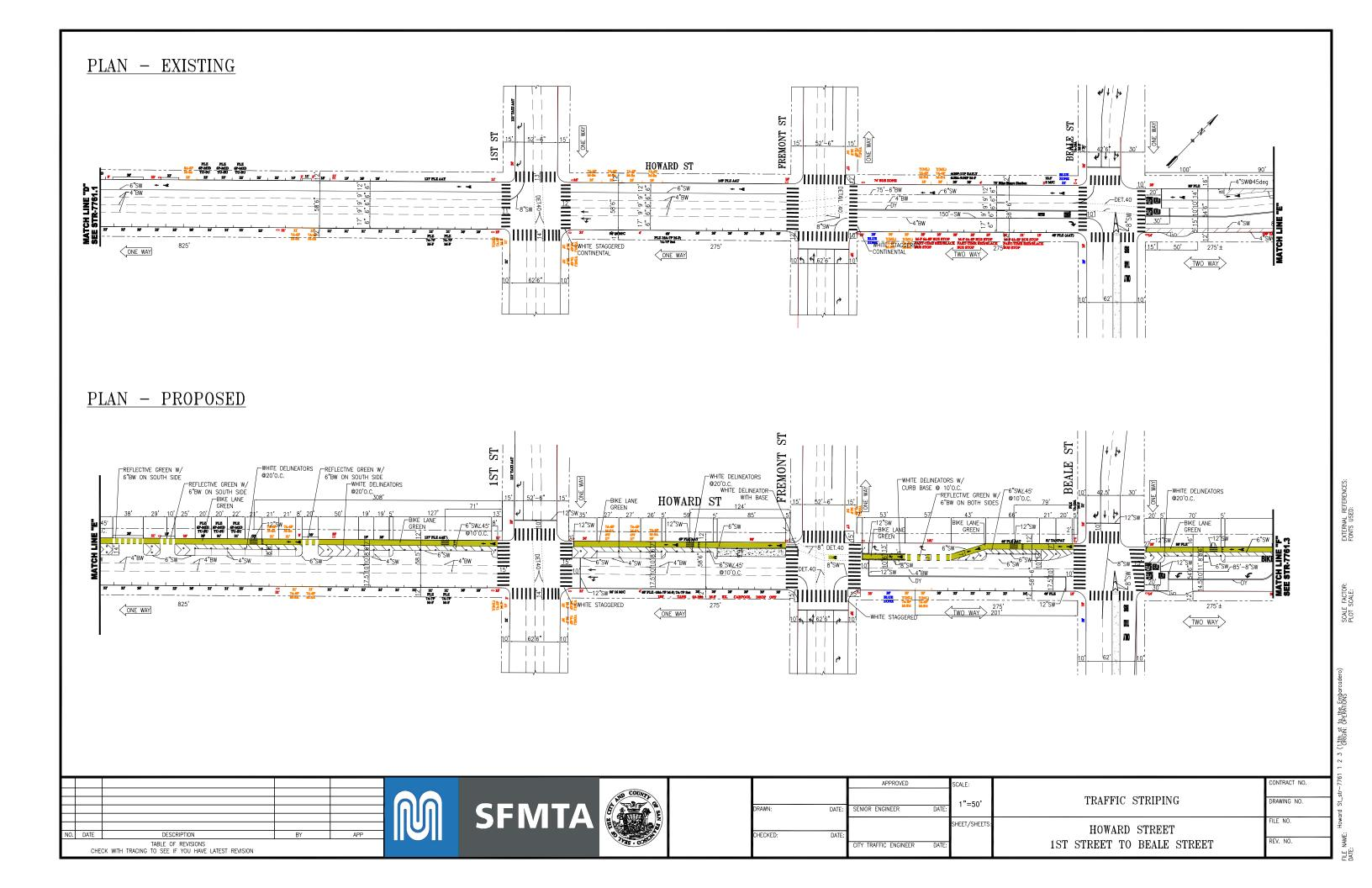
Roadway Grades: Howard Street between The Embarcadero and 1st Street

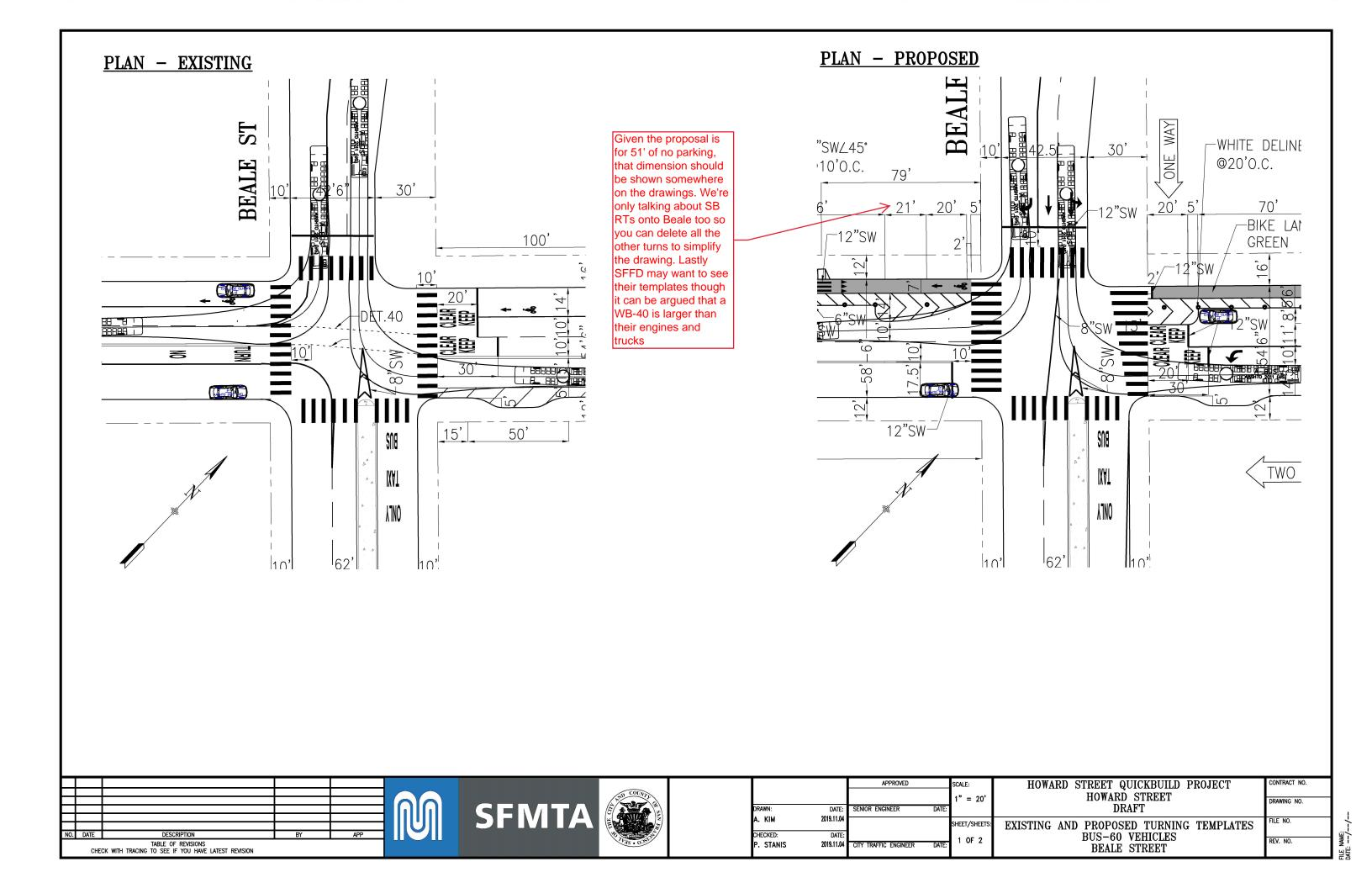


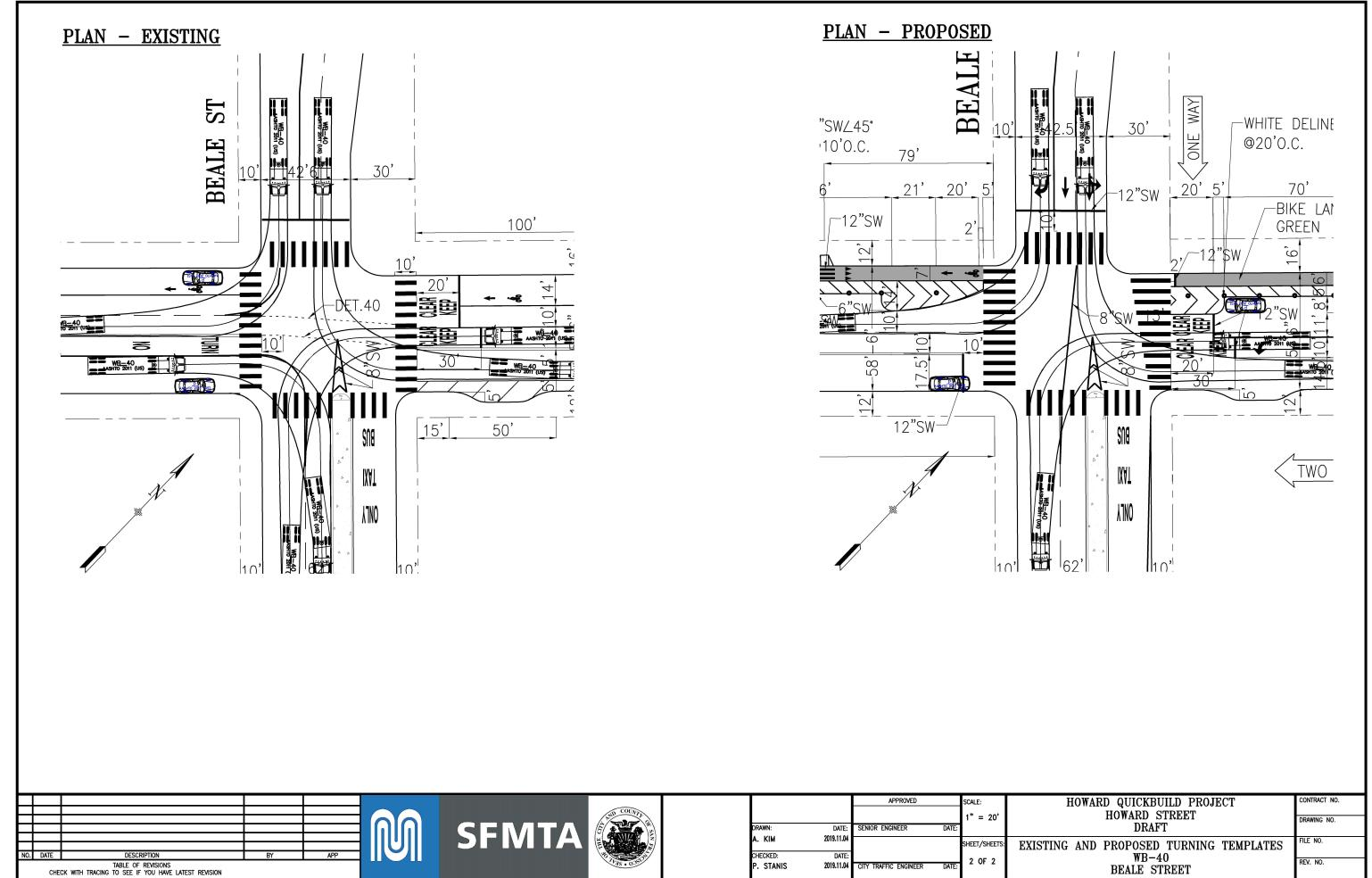












e name: Te: --/--