SFMTA - TASC SUMMARY SHEET

PreStaff_Date: 7/5/2023	Public Hearing (Consent	No objections:	
Requested_by: SFMTA	X Public Hearing I	Regular	Item Held:	
Handled: Daniel Mackowski	Informational / (Other	Other:	
Section Head: CL/MANGELING	PH - Regular			
Location: 14th Avenue at Geary E	3oulevard			
Subject: Bike Share Station				
PROPOSAL / REQUEST: ESTABLISH – SIDEWALK BIKE SHARE STATION				
14th Avenue, east side, from 5 feet to 78 feet south of Geary Boulevard (72'6" bike share station with a 20 foot red zone daylighting on the northern end of the station) (Supervisor District 1)				
Proposing to relocate the on-street Bay	Wheels bike share station	n onto the w	idened sidewalk.	
Daniel Mackowski, Daniel.Mackowski@	SFMTA.com			
BACKGROUND INFORMATION / COMMENTS In coordination with the Geary Boulevard Improvement Project, SFMTA proposes to install a widened sidewalk and relocate the existing on-street, perpendicular bike share station onto the new wider sidewalk with angled docks. Station will have bicycles that are approximately 6 feet long and 4 feet tall parked in angled docks, with a map panel and kiosk approximately 7.8 feet tall at the northern end of the station. Station will be solar powered via a panel system that extends vertically from the kiosk. The number of bicycle docks decreases from 27 to 21, still enough to meet the demand here.				
- This site is located on a street with no bike facilities This site is located on a street with no MUNI lines but is near Geary Blvd which has the 38 and 38R bus lines, though the inbound bus stop is proposed to be relocated across Park Presidio.				
Grid G10-2 21-dock station				
HEARING NOTIFICATION AND PR	OCESSING NOTES:		IMENTAL CLEARANCE BY: √A X Attached Pending	
CHECK IF PREPARING SEPARATE	CHECK IF PREPARING SEPARATE SFMTA BOARD CALENDAR ITEM FOR PROPOSAL:			

BayWheels Bike Share Station TASC Packet

Date: 07.13.2023 **Grid** SF-G10-2

Supervisor District

Address/Location 14th Avenue at Geary Boulevard

Station Location Off-Street

Number of Docks 21

Packet Checklist

\boxtimes	COVE	SHEEL	Content	(แแจ	211661

- Site Plan and photo with station rendering
- ☐ Parking Regulation Map

- Striping Plans (STR drawing) for on-street stations with station location identified
- Documentation of Outreach Efforts and support from fronting property owners & operators
- Documentation of Outreach Efforts and support from merchant or neighborhood associations (within 300 ft.)
- □ Documentation of Project Coordination (DotMaps)

Cover Letter Content

PROPOSAL / REQUEST / LEGISLATION:

ESTABLISH - SIDEWALK BIKE SHARE STATION

14th Avenue, east side, from 5 feet to 78 feet south of Geary Boulevard (72'6" bike share station with a 20 foot red zone daylighting on the northern end of the station) (Supervisor District 1)

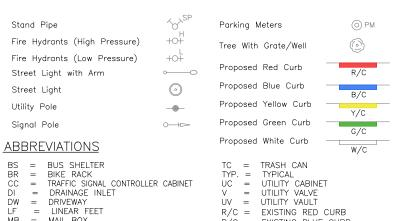
Proposing to relocate the on-street Bay Wheels bike share station onto the widened sidewalk.

BACKGROUND INFO:

In coordination with the Geary Boulevard Improvement Project, SFMTA proposes to install a widened sidewalk and relocate the existing on-street, perpendicular bike share station onto the new wider sidewalk with angled docks. Station will have bicycles that are approximately 6 feet long and 4 feet tall parked in angled docks, with a map panel and kiosk approximately 7.8 feet tall at the northern end of the station. Station will be solar powered via a panel system that extends vertically from the kiosk. The number of bicycle docks decreases from 27 to 21, still enough to meet the demand here.

- This site is located on a street with no bike facilities.
- This site is located on a street with no MUNI lines but is near Geary Blvd that has the 38 and 38R bus lines, though the inbound bus stop is proposed to be relocated across Park Presidio.





= LINEAR FEET = MAIL BOX = MANHOLE

NS = NEWSPAPER STAND PB = PULL BOX M/C = MOTORCYCLE

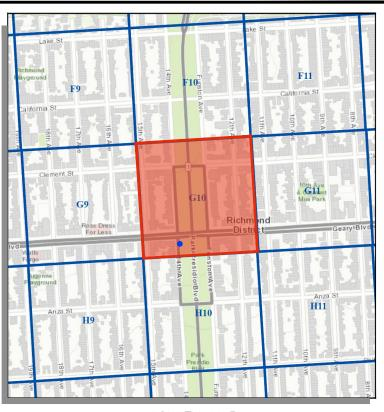
R/C = EXISTING RED CURBB/C = EXISTING BLUE CURB

Y/C = EXISTING YELLOW CURB G/C = EXISTING GREEN CURB

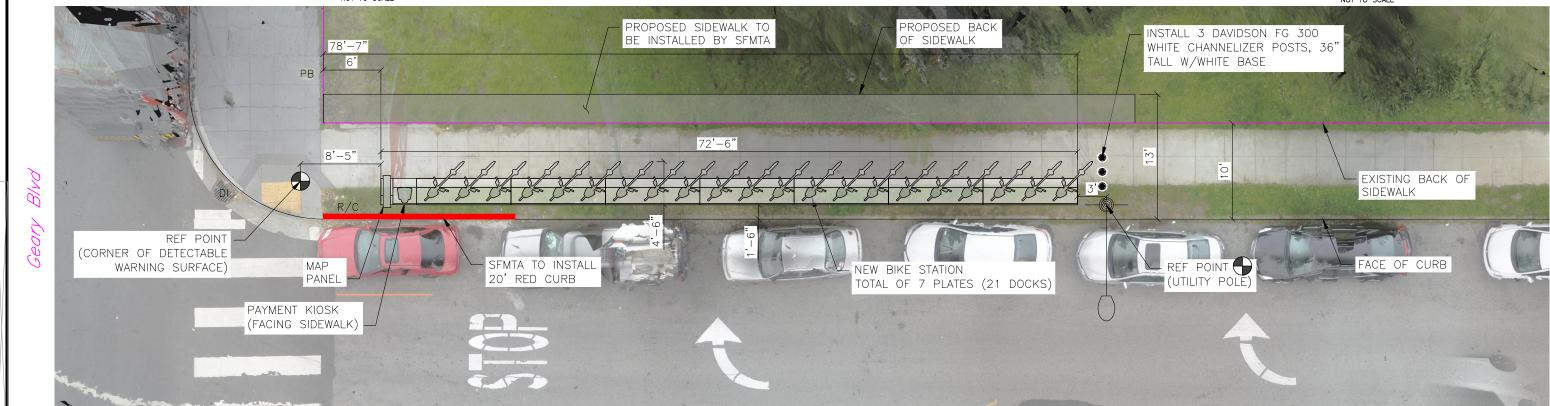
W/C = EXISTING WHITE CURB

SITE NOTES

- OFF-STREET SITE
- ACROSS THE STREET FROM 407 14TH AVENUE
- UNMETERED PARKING



VICINITY MAP NOT TO SCALE



14th Ave

SITE PLAN

REVISIONS 1 6/26/23 ANGLED/SIDEWALK STATION



DRAWN BY: CMV DESIGNED BY: CMV CHECKED BY: CMV DATE: 6/26/23 PROJECT NO:

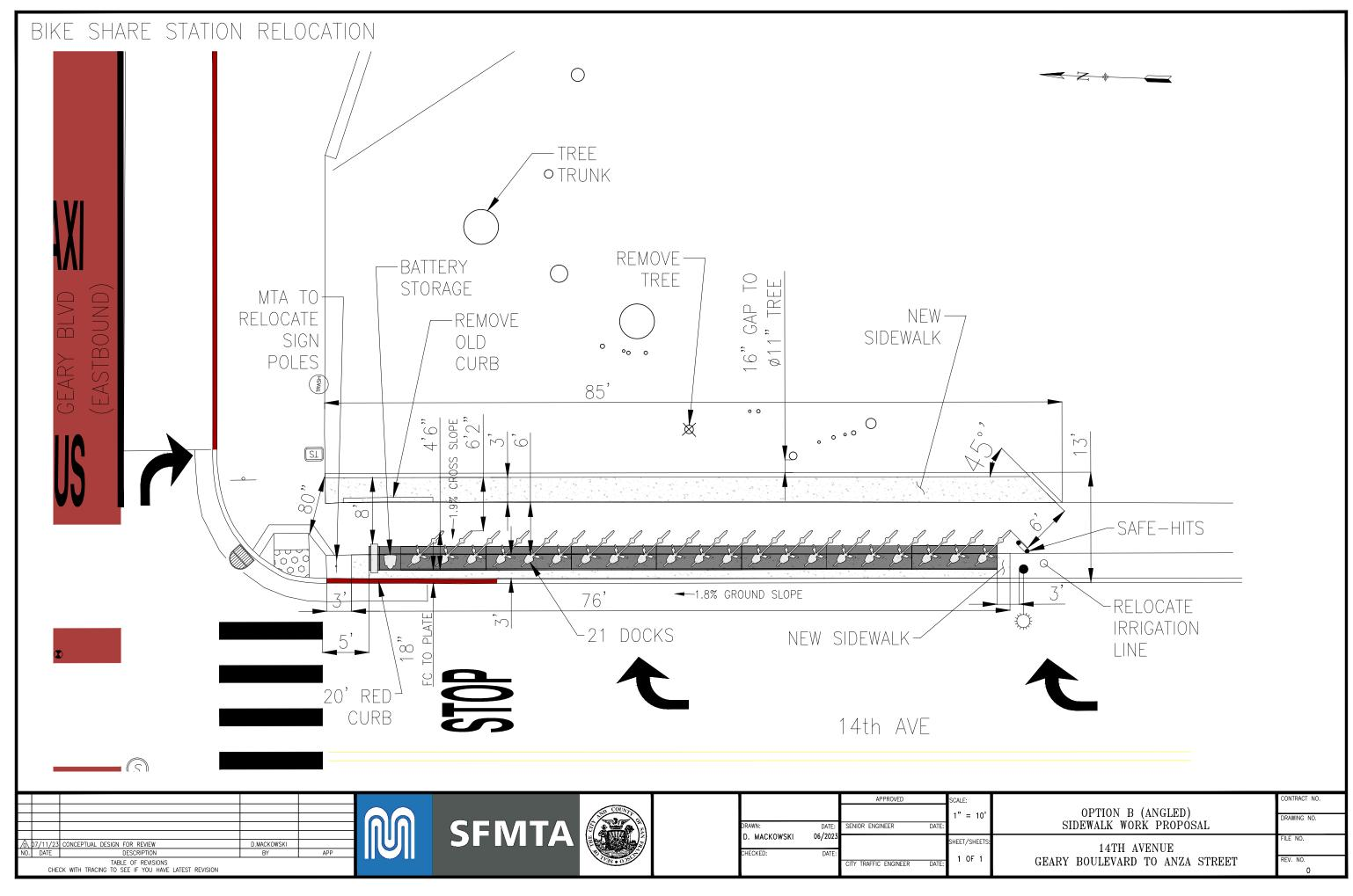


baywheels

STATION TYPE:	Angled On-Street
STATION ID:	SF-G10-2
PLATES:	7
DOCKS:	21
KIOSKS:	1

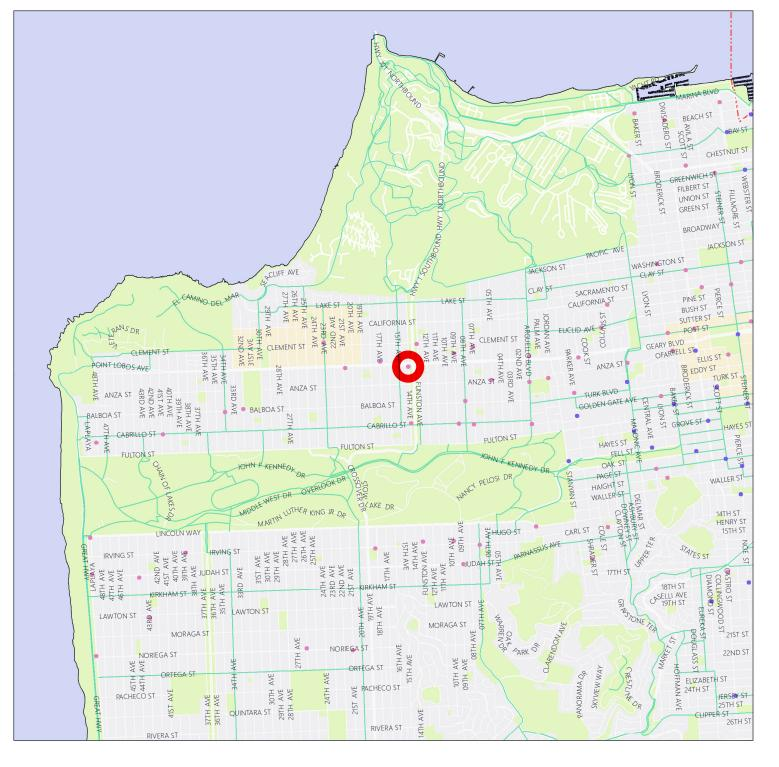
GIVEN DIMENSIONS TAKE PRECEDENCE OVER SCALED MEASUREMENTS

Station Site and Plan SF-G10-2 14TH AVE AT GEARY BLVD



TLE NAME: DATE: --/--





Existing, Permitted, and Proposed Stations



- Existing or Permitted
- Proposed
- Bikeways
- Streets
- Public Space
- Communities of Concern
- ---- Port Jurisdiction

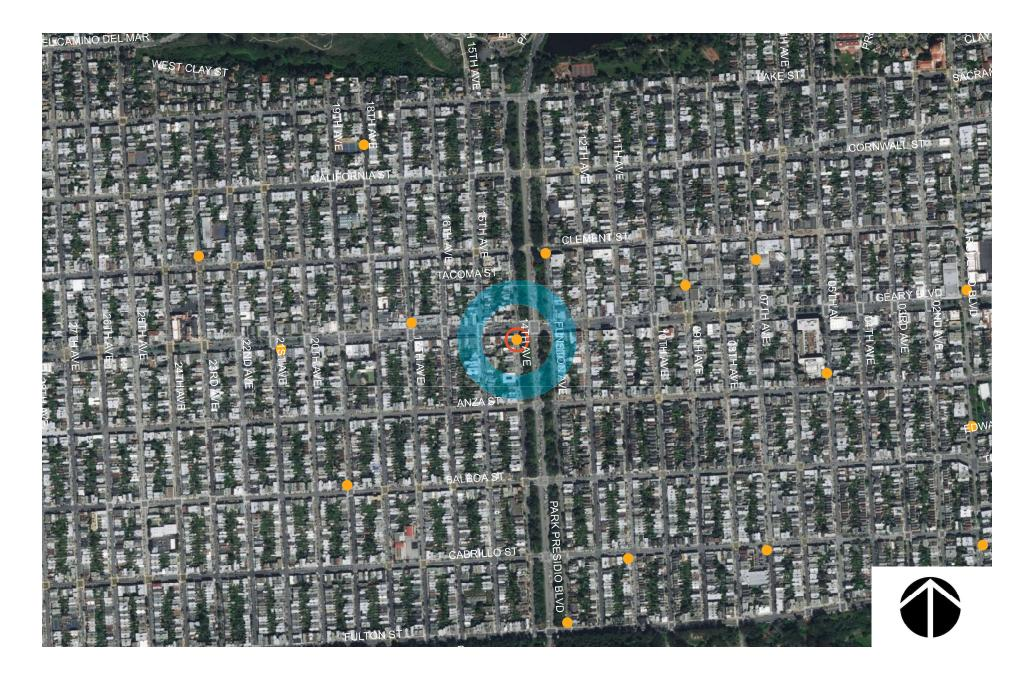
Reference Map



Last Updated: May 24, 2019

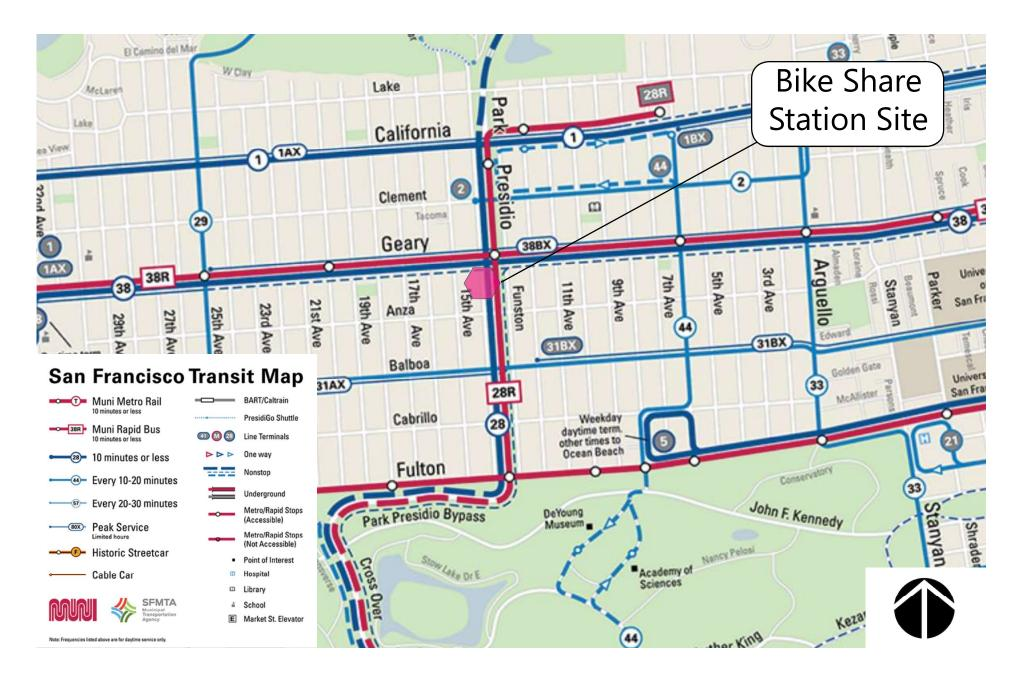


Data sources: SFMTA (SF Boundary, Bikeways, Streets, and Public Space) NOAA (San Mateo County Shoreline)

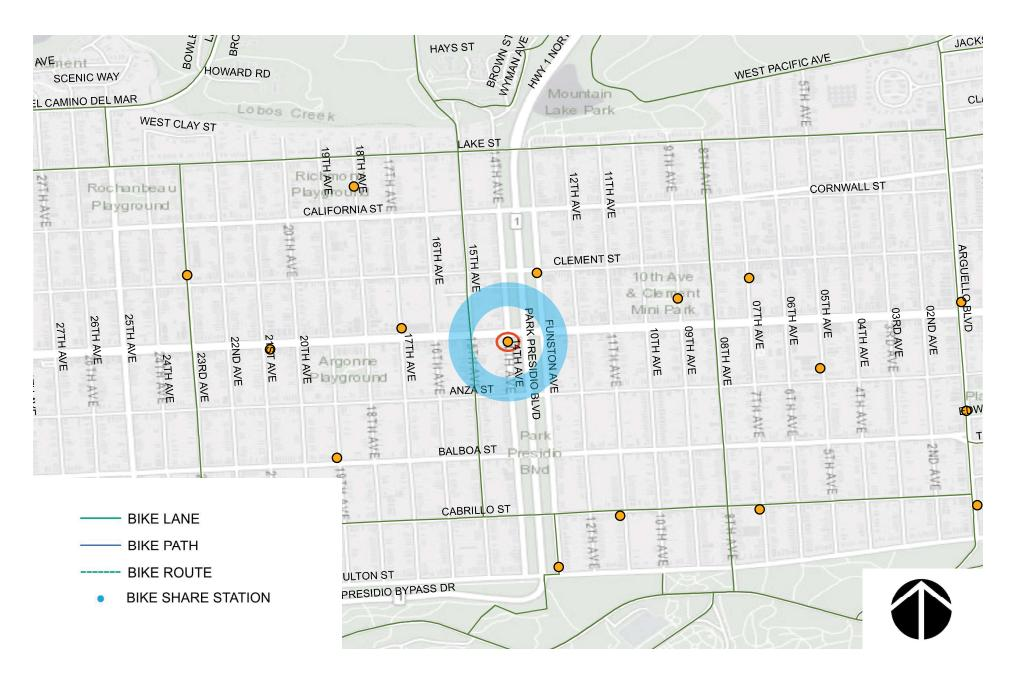




Bay Wheels Aerial Map

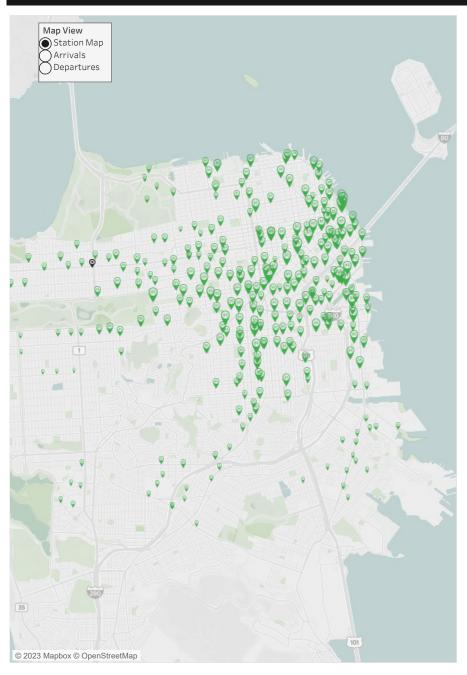








Bike Share Station by Station



Station: 14th Ave at Geary Blvd

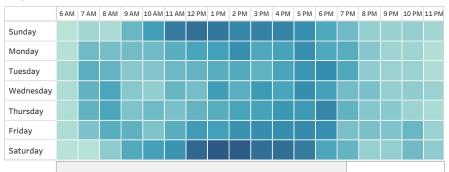
Select a station to take a closer look at its trip history:

14th Ave at Geary Blvd

Set Date RangeOct 02, 2019 to Feb 28, 2023

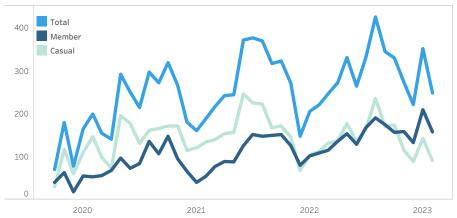
			Arrivals	Departures	Grand Total
•	BayWheels Mode Type	Total Trips in SF	5,363	5,661	10,406
		Average Daily Trips	4	5	9
		Member Trips	2,472	2,250	4,538
		Casual User Trips	2,891	3,411	5,868
		Bike Share For All Trips	342	343	614

Trip Start Time

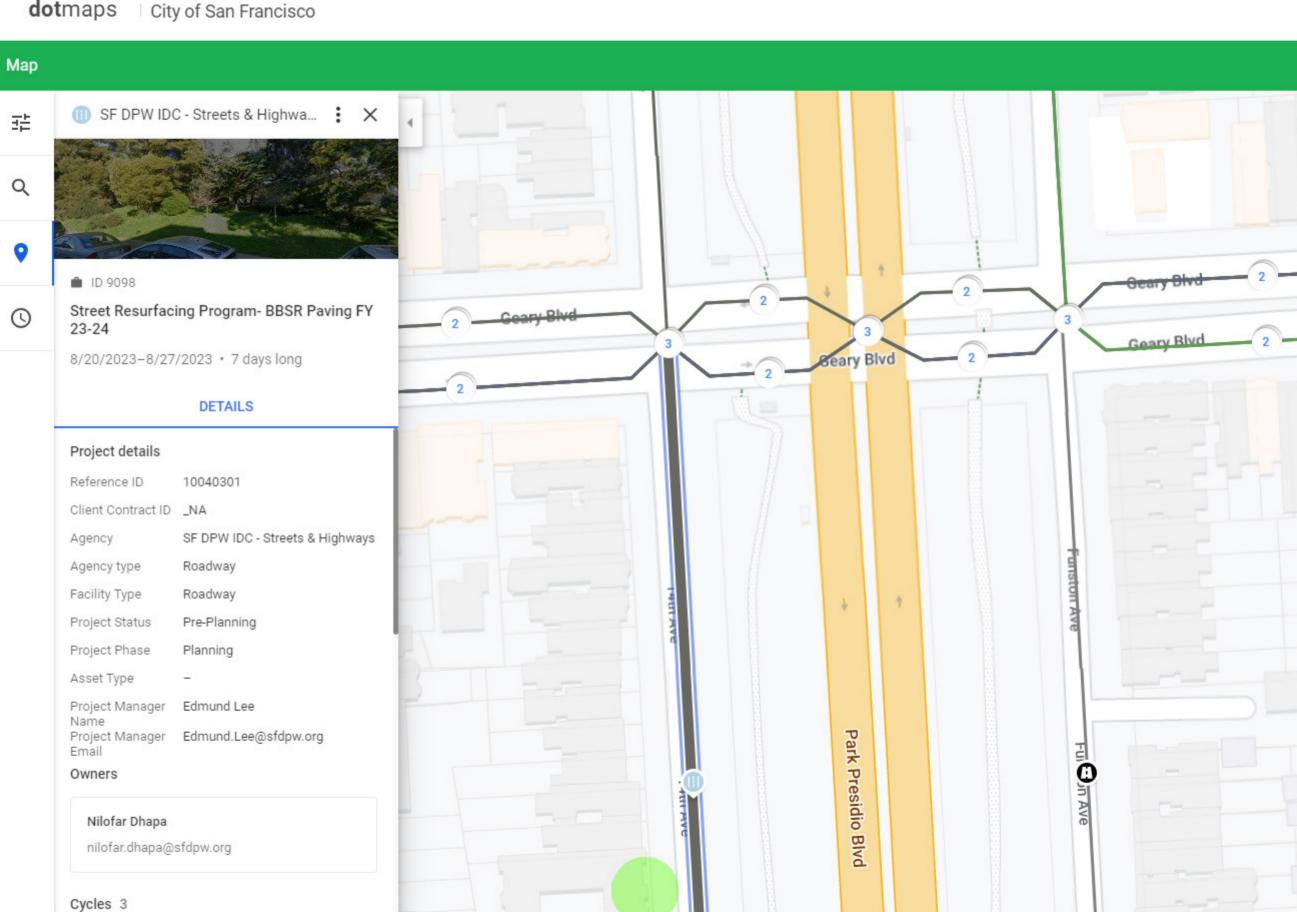


Trips Over Time

Hover over date axis and select + to see trips by week, day, and hour. Click - to undo.



Month of Trip



SF-G10-2 Documentation of Outreach

Abutting Properties

- Primary Abutter: Presidio Boulevard Greenway (Rec & Park)
- Secondary Abutter: Residences (Across)
 - o Will reach out to 5001 Geary Blvd; 407, 409, 411, 415 14th Ave.

Record of Meetings

- 5/19/23: MTA sent proposal to Mayor's Office. Requested to proceed with plan.
- 6/8/23: MTA met with Rec & Park staff on-site. Okay with planned sidewalk expansion and bike share station relocation.

<u>Attachments</u>

None



SAN FRANCISCO PLANNING DEPARTMENT

S POSTED

Notice of Exemption

Suite 400 San Francisco, CA 94103-2479

Approval Date: December 18, 2015

Case No.:

2015-005492ENV, SFMTA Bay Area Bicycle Share Project

Project Title: Citywide in San Francisco, primarily within the

public right-of-way

Zoning: Not applicable, primarily in the public right of way

Block/Lot: Not applicable, primarily in the public right of way

Lot Size: Not applicable, primarily in the public right of way

Lead Agency: San Francisco Planning Department Project Sponsor: Heath Maddox, San Francisco Municipal Transportation Agency

415-701-4789

heath.maddox@sfmta.com Staff Contact: Debra Dwyer

415-575-9031

debra.dwyer@sfgov.org

County Clerk, City and County of San Francisco

City Hall Room 168

1 Dr. Carlton B. Goodlett Place

1650 Mission St.

Reception:

415.558.6378

Fax: 415.558.6409

Planning Information:

415.558.6377

To:

San Francisco, CA 94102

ENDORSED

Deputy County Clerk

Pursuant to the California Environmental Quality Act (CEQA), the Guidelines of the Secretary for Resources, and San Francisco requirements, this Notice of Exemption is transmitted to you for filing. At the end of the posting period, please return this Notice to the Staff Contact with a notation of the period it was posted.

Attached fee:

\$60 filing fee

PROJECT DESCRIPTION:

The San Francisco Municipal Transportation Agency (SFMTA) proposes to implement a city-wide bicycle sharing system in San Francisco as part of the regional Bay Area Bicycle Share (BABS) system described in detail below. The current regional bicycle share system in San Francisco is a pilot project managed by the Bay Area Air Quality Management District (BAAQMD). The regional BABS system will transfer to the Metropolitan Transportation Commission (MTC) for program oversight at the end of 2015. As part of a BABS pilot project initiated on August 29, 2013, the system operator installed approximately 35 bicycle share stations with input from the SFMTA, comprising 350 bicycles within the public right-of-way, located generally in the northeast section of the City. The proposed project would maintain and upgrade the existing 35 pilot bicycle share stations, and expand the BABS system within San Francisco to comprise a total of approximately 450 stations and 4,500 bicycles across the City and County of San Francisco (San Francisco).

DETERMINATION:

The City and County of San Francisco decided to carry out or approve the project on December 18, 2015. The San Francisco Board of Supervisors (BOS) approved a coordination agreement with the Metropolitan Transportation Commission (MTC), other local partners in the East and South Bay, and the bicycle share operator to carry out the Bay Area Bicycle Share Program, which would be overseen in San Francisco by the San Francisco Municipal Transportation Agency (SFMTA) on December 8, 2015. The agreement was provided to Mayor Lee for his signature and becomes effective upon signing or when ten days have passed. A copy of documents related to this action may be examined at the San Francisco Board of Supervisors, City Hall, 1 Carlton B. Goodlett Place Room 244, San Francisco, CA, 94102 in File Number 151144.

1.	An Exemption from Environmental Review has been prepared pursuant to the CEQA under:	provisions	of
	Ministerial (Sec. 21080(b)(1); 15268)	•	
	Declared Emergency (Sec. 21080(b)(3); 15269(a))		
	Emergency Project (Sec. 21080(b)(4); 15269(b)(c))		
	X Categorical Exemption, Class 3, Section 15303		
	Statutory Exemption, State code number:		
	Community Plan Exemption (Sec. 21083.3; 15183)		

2. This project in its approved form has been determined to be exempt from environmental review because it would result in the installation of up to 450 bicycle sharing stations throughout San Francisco, primarily within the public right-of-way and on some parcels. The proposed individual stations are portable, modular, and would be solar and battery powered, and would thus not involve excavation or utility connections. The bicycle sharing station equipment is small in scale and massing relative to surrounding buildings or sites. Bicycle facilities and infrastructure are common sights within the urban environment. There would be no potential for significant environmental impacts at either a project or cumulative level. Therefore, the proposed project would be exempt from environmental review under Class 3.

John Rahaim Planning Director

By Sarah B. Jones

Environmental Review Officer

December 22, 2015

cc: Heath Maddox, SFMTA Interested parties