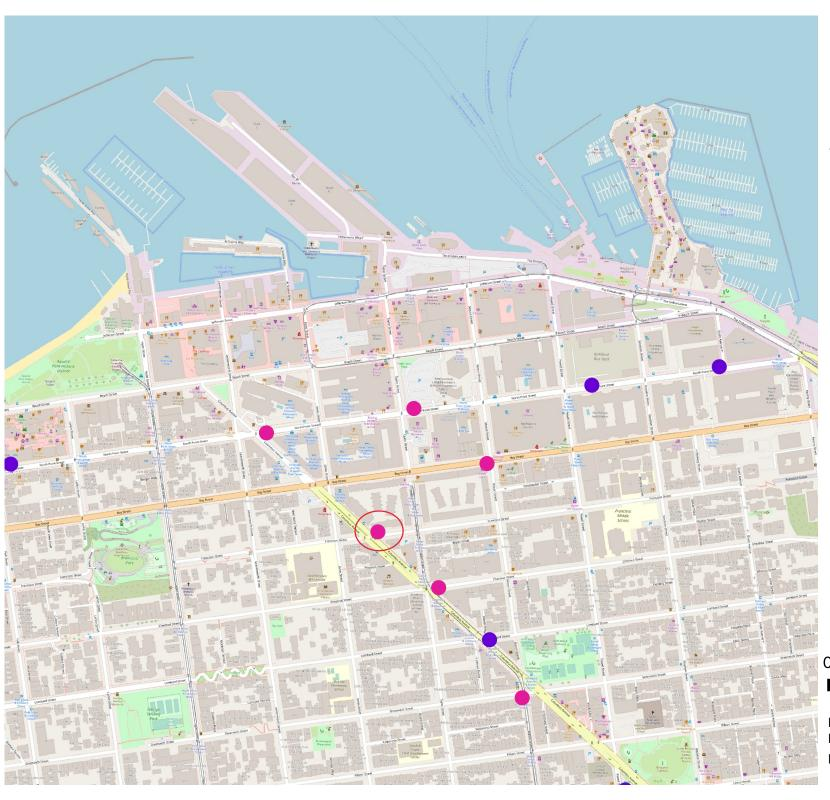
SFMTA - TASC SUMMARY SHEET

PreStaff_Date: 12/6/2022	Public Hearing (Consent	No objections:			
Requested_by: SFMTA	Public Hearing F	Regular	Item Held:			
Handled: Laura Stonehill (646-4320)	Informational / C	Other	Other:			
Section Head: M. Sallaberry M.S.	PH - Regular					
Location: Francisco Street at Colo	umbus Avenue					
Subject: Bike Share Station						
PROPOSAL / REQUEST: ESTABLISH – NO STOPPING EXCEPT BICYCLES ESTABLISH – BIKE SHARE STATION Francisco Street, north side, from 23 feet to 112 feet east of Columbus Avenue (Supervisor District 3)						
Proposing a Bay Wheels bike share station in the parking lane on the north side of Francisco, east of Columbus, adjacent to 650 Francisco St.						
Laura Stonehill, laura.stonehill@sfmta.com						
BACKGROUND INFORMATION / CO	_					
Stations with bicycles are 6 feet wide and 4 feet tall with a kiosk 7.8 feet tall and map panel at the eastern end of the station. Stations are solar powered via a panel system that extends vertically from the kiosk. No excavation is necessary. - No bike facilities - No Muni						
 unmetered parking Lyft conducted outreach to the adjacent property. This station was shared with multiple neighborhood groups and the District 3 supervisor was notified of this location. 						
Grid A24-2 27 docks						
HEARING NOTIFICATION AND PR	OCESSING NOTES:	ENVIRON	MENTAL CLEARANCE BY:			
	2 2 2 2 3 11 3 11 2 1 2 3 1		A X Attached Pending			



Existing & Proposed Bike Share Stations

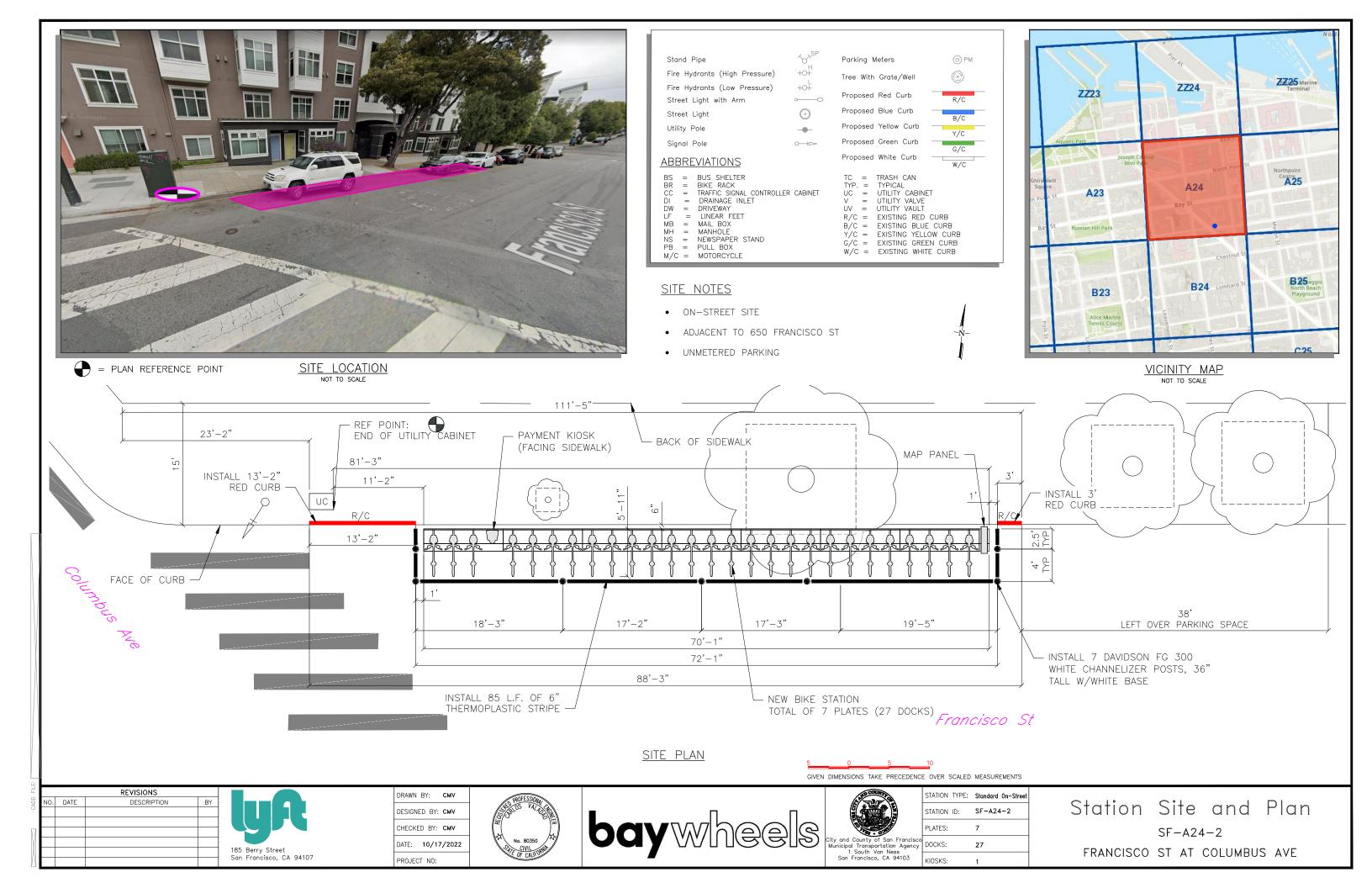
Bike Share Stations
Existing
Planned

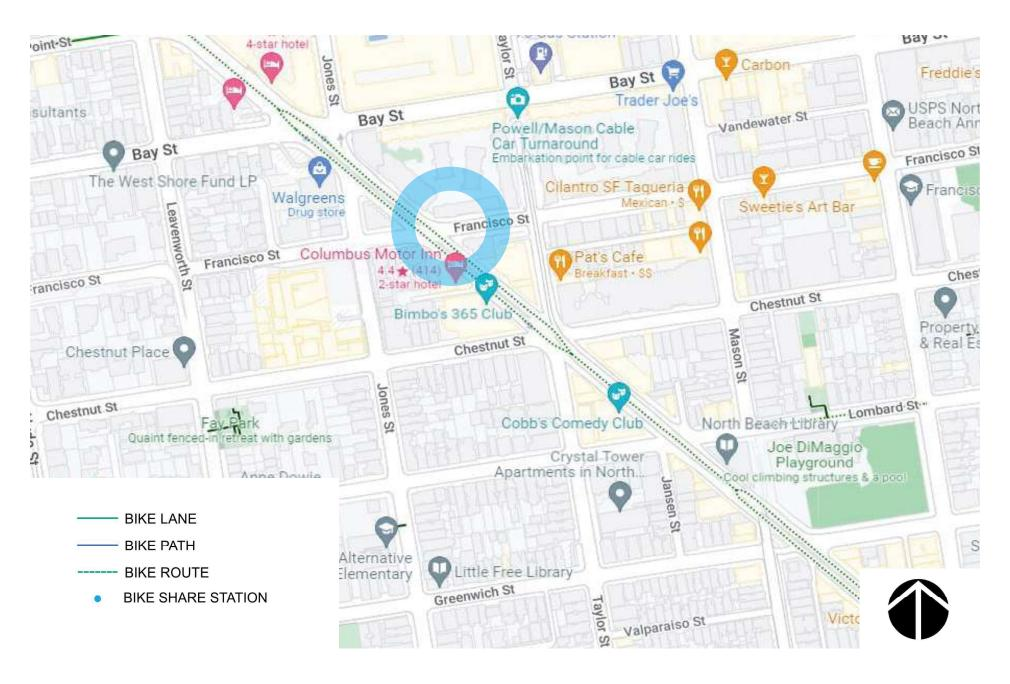
0 500 1,000 ft

 ${\tt Data\ sources:\ OpenStreetsMap,}$

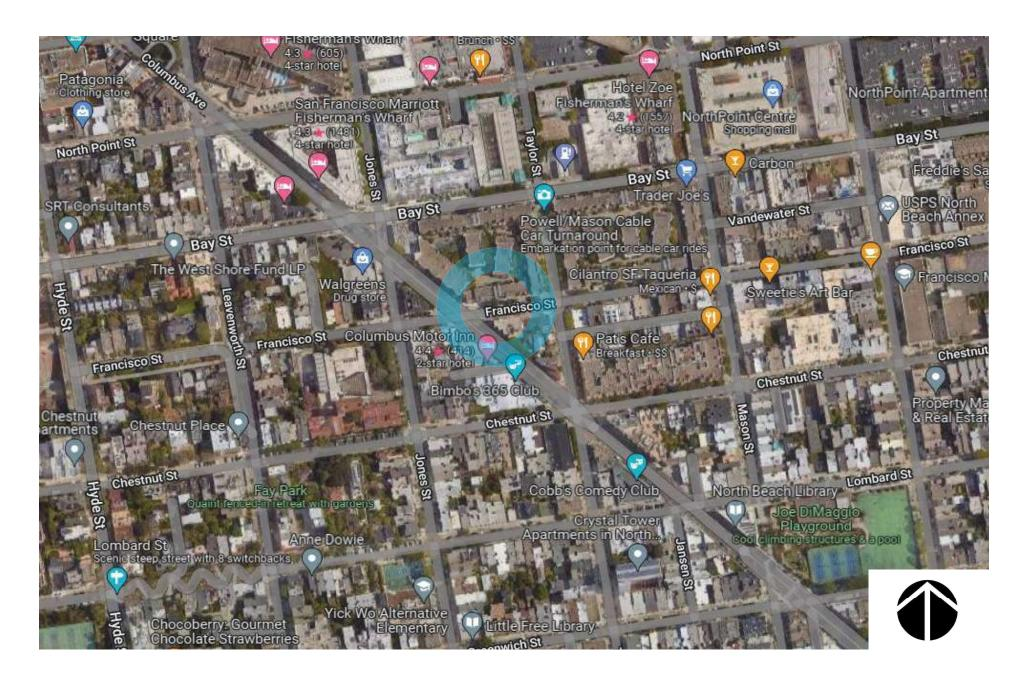
Lyft

Last Updated: 2022-10-26



















Envista: Documentation of Project Coordination

NORTH



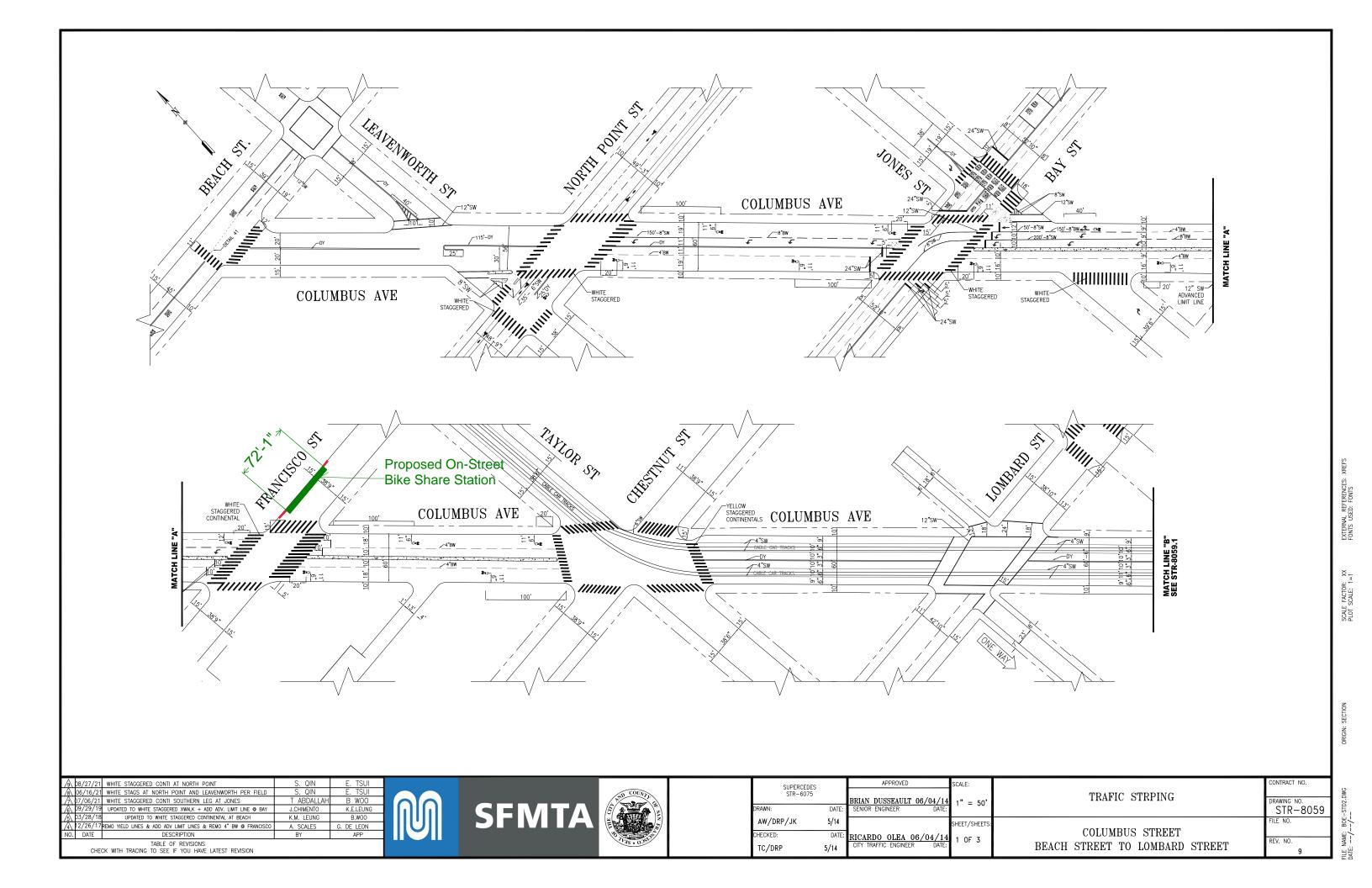


SOUTH

baywheels

WEST

Bay Wheels Photo Array



SF-A24-2 Francisco at Columbus Documentation of Outreach

Record of Meetings & Correspondence

• Sent a mailer with proposed station information to the following businesses and residences. One response received (attached below)

Resident	658 Francisco	San Francisco	94133
Resident	654 Francisco	San Francisco	94133
Resident	650 Francisco	San Francisco	94133
Resident	640 Francisco	San Francisco	94133
Resident	624 Francisco	San Francisco	94133
Resident	620 Francisco	San Francisco	94133
Resident	1050 Columbus	San Francisco	94133

Attachments

- Email thread with resident of 650 Francisco
- Email with MTA and Supervisor Peskin's office Email 1 and Email 2





Bikes

Neal Patel <nealpatel@lyft.com> To: Daisy Gong <days.gong@gmail.com> Cc: community@baywheels.com

Wed, Sep 28, 2022 at 3:44 PM

Hi Daisy -

Thank you for the email and I'm glad that the outreach flier landed in your mailbox. We are collecting input on this proposed station and I appreciate you taking the time to share your thoughts.

I understand that there may be concerns about repurposing parking spaces in the neighborhood. Bay Wheels tries to limit that impact but we believe a few parking spaces is a small investment towards healthier and more sustainable transportation options.

Thanks again for the email - I will keep you informed as to next steps with this proposed station.

Neal

On Tue, Sep 27, 2022 at 3:33 PM Daisy Gong <days.gong@gmail.com> wrote: To whom it may concern,

I currently live at 650 Francisco St. San Francisco, CA, 94133. Please do not add bikes on Francisco and Columbus street as street parking is already limited to residents. There is also already a wide variety of commute in the area such as the cable car and muni that already blocks residential parking. Thank you.

Daisy

Neal Patel

Community Affairs Manager Lyft Bikes and Scooters, SF Bay Area





Neal Patel <nealpatel@lyft.com>

D2, D3 Station Check In

Leung, Adrian < Adrian.Leung@sfmta.com>

Fri, Jul 15, 2022 at 2:47 PM

To: Alexandria Fiorini <afiorini@lyft.com>, "Stonehill, Laura" <Laura.Stonehill@sfmta.com>

Hey Alexandria and other Expansioneers,

Reporting back from my meeting with Sup Peskin earlier this week -- After a lengthy critique of scootershare, he said he felt completely opposite about bikeshare, and said we were doing a better job about keeping bikes relatively corralled. When I showed him the citation heat maps, he mentioned he likes the idea of more stations, but also realizes there is a lot of complicated dynamics with the public when trying to push for more stations, both with residents and commercial folks.

Ultimately, he said he was fine with proceeding with outreach, and wasn't sure how it would go, but he felt more comfortable with the proposed sites in commercial areas over residential, and he said some of the spots in North Beach would likely be more complicated. He also suggested he wasn't as concerned about unfounded bike rental concerns, and was fine with recommendations on Bay or North Point.

Let's chat more about it next week. Happy Friday.

Adrian Leung Bikeshare & Bike Parking Program Manager (415)646.2533

all pronouns welcome

From: Alexandria Fiorini <afiorini@lyft.com>
Sent: Tuesday, May 10, 2022 1:49 PM

[Quoted text hidden]

[Quoted text hidden]



Neal Patel <nealpatel@lyft.com>

D3 Bikeshare - data for citations and stations

Leung, Adrian <Adrian.Leung@sfmta.com> To: "Angulo, Sunny (BOS)" <sunny.angulo@sfgov.org> Cc: Neal Patel <nealpatel@lyft.com>

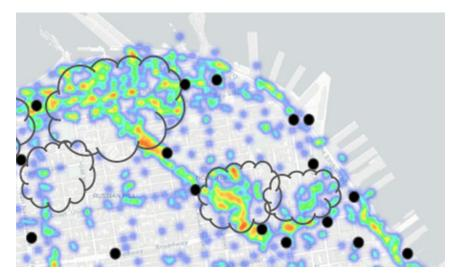
Wed, May 25, 2022 at 3:58 PM

Hello Sunny,

It's been awhile. I hope you're doing well. I'm reaching out with instructive data we've collected related to bikeshare usage in D3.

Since installing stations closer to the Fisherman's Wharf area, we've seen predictable benefits in people parking bikes at docks, reducing misparking instances. To be honest, this isn't surprising since it's cheaper to park at, or near, a station.

On the other hand, in areas without station coverage, we are still seeing misparking. Here's a heat map demonstrating how this looks. On the street, people see a misparked bike; they report it; then SFMTA investigates and issues a citation. But from a broader scope, you can see how citations tend to occur where we have gaps in the system.



With that in mind, we've been considering how to fill these gaps with new potential stations.

- North Point/Columbus south side of North Point, east of Columbus, in the parking lane
- North Pont/Taylor north side of North Point, east of Taylor, in the parking lane
- Bay/Mason south side of Bay, west of Mason, in the parking lane
- Chestnut/Columbus north side of Chestnut, east of Columbus, in the parking lane or Francisco/Columbus- north side of Francisco, east of Columbus, in the parking lane
- Greenwich/Mason north side of Greenwich, west of Mason, in the parking lane
- Vallejo/Columbus north side of Vallejo, west of Columbus, in the parking lane



Of course, the first step is to ask you and Sup Peskin how you feel about these, which is why we're reaching out. Next, we'd open up discussions with the Bike Rental Companies since some of these stations are close to their operations.

Finally, it's helpful to remember data shows demand already exists here. Bike trips already start and end in these areas without stations. The addition of stations would simply help organize the bikes better.

Adrian Leung

Bikeshare & Bike Parking Program Manager

415.646.2533

adrian.leung@sfmta.com

all pronouns welcome

San Francisco Municipal Transportation Agency

1 South Van Ness Avenue, 7th Floor

San Francisco, CA 94103





SAN FRANCISCO PLANNING DEPARTMENT

POSTED DEC 2 2 2 2 2 2 2 2 TO

To:

Notice of Exemption

1650 Mission St. Suite 400 San Francisco, CA 94103-2479

Approval Date:

December 18, 2015

Reception:

Case No.:

2015-005492ENV, SFMTA Bay Area Bicycle Share Project Citywide in San Francisco, primarily within the

415.558.6378

Project Title:

public right-of-way

Fax:

Zoning: Block/Lot: Not applicable, primarily in the public right of way Not applicable, primarily in the public right of way 415.558.6409

Lot Size:

Not applicable, primarily in the public right of way Not applicable, primarily in the public right of way Planning Information: 415.558.6377

Lead Agency:

San Francisco Planning Department

2015-060

Project Sponsor:

Heath Maddox, San Francisco Municipal Transportation Agency

415-701-4789

10-701-4707

heath.maddox@sfmta.com

ENDORSED

Staff Contact:

Debra Dwyer 415-575-9031

County Clerk, City and County of San Francisco

SAN FRANCISCO

FRANCISCO County Clerk

2119) 221111011

debra.dwyer@sfgov.org

5,0 (22, 1

hu EMNIV HANC

City Hall Room 168

1 Dr. Carlton B. Goodlett Place San Francisco, CA 94102

Deputy County Clerk

Pursuant to the California Environmental Quality Act (CEQA), the Guidelines of the Secretary for Resources, and San Francisco requirements, this Notice of Exemption is transmitted to you for filing. At the end of the posting period, please return this Notice to the Staff Contact with a notation of the period it was posted.

Attached fee:

\$60 filing fee

PROJECT DESCRIPTION:

The San Francisco Municipal Transportation Agency (SFMTA) proposes to implement a city-wide bicycle sharing system in San Francisco as part of the regional Bay Area Bicycle Share (BABS) system described in detail below. The current regional bicycle share system in San Francisco is a pilot project managed by the Bay Area Air Quality Management District (BAAQMD). The regional BABS system will transfer to the Metropolitan Transportation Commission (MTC) for program oversight at the end of 2015. As part of a BABS pilot project initiated on August 29, 2013, the system operator installed approximately 35 bicycle share stations with input from the SFMTA, comprising 350 bicycles within the public right-of-way, located generally in the northeast section of the City. The proposed project would maintain and upgrade the existing 35 pilot bicycle share stations, and expand the BABS system within San Francisco to comprise a total of approximately 450 stations and 4,500 bicycles across the City and County of San Francisco (San Francisco).

DETERMINATION:

The City and County of San Francisco decided to carry out or approve the project on December 18, 2015. The San Francisco Board of Supervisors (BOS) approved a coordination agreement with the Metropolitan Transportation Commission (MTC), other local partners in the East and South Bay, and the bicycle share operator to carry out the Bay Area Bicycle Share Program, which would be overseen in San Francisco by the San Francisco Municipal Transportation Agency (SFMTA) on December 8, 2015. The agreement was provided to Mayor Lee for his signature and becomes effective upon signing or when ten days have passed. A copy of documents related to this action may be examined at the San Francisco Board of Supervisors, City Hall, 1 Carlton B. Goodlett Place Room 244, San Francisco, CA, 94102 in File Number 151144.

An Exemption from Environmental Review has been prepared pursuant to the CEQA under:	provisions	O
Ministerial (Sec. 21080(b)(1); 15268)		
Declared Emergency (Sec. 21080(b)(3); 15269(a))		
Emergency Project (Sec. 21080(b)(4); 15269(b)(c))		
X Categorical Exemption, <u>Class 3, Section 15303</u>		
Statutory Exemption, State code number:		
Community Plan Exemption (Sec. 21083.3; 15183)		

2. This project in its approved form has been determined to be exempt from environmental review because it would result in the installation of up to 450 bicycle sharing stations throughout San Francisco, primarily within the public right-of-way and on some parcels. The proposed individual stations are portable, modular, and would be solar and battery powered, and would thus not involve excavation or utility connections. The bicycle sharing station equipment is small in scale and massing relative to surrounding buildings or sites. Bicycle facilities and infrastructure are common sights within the urban environment. There would be no potential for significant environmental impacts at either a project or cumulative level. Therefore, the proposed project would be exempt from environmental review under Class 3.

John Rahaim Planning Director

By Sarah B. Jones

Environmental Review Officer

December 22, 2015

cc: Heath Maddox, SFMTA Interested parties