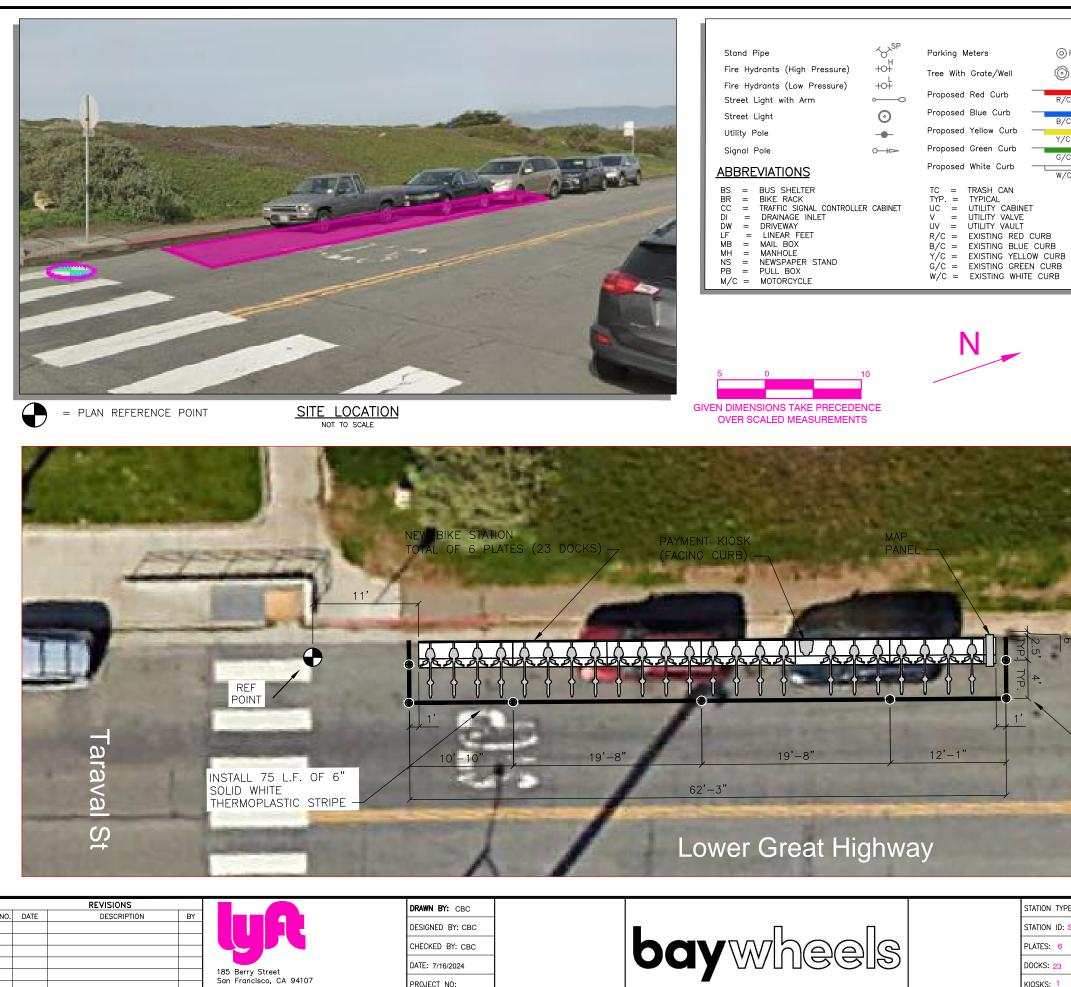
SFMTA - TASC SUMMARY SHEET						
PreStaff_Date: 7/30/2024 Requested_by: SFMTA Handled: Laura Stonehill (646-4320) Section Head : M. Sallaberry MS	 Public Hearing Consent Public Hearing Regular Informational / Other PH - Regular 	No objections: Item Held: Other:				
Location: Lower Great Highway at Taraval Street						
<i>Subject:</i> Bike Share Station						
PROPOSAL / REQUEST: ESTABLISH – NO STOPPING EXCEPT BICYCLES ESTABLISH – BIKE SHARE STATION Lower Great Highway, west side, from 10 feet to 73 feet north of Taraval Street (63-foot station) (Supervisor District 4) Proposing to install a Bay Wheels bike share station in the parking lane on the west side of Lower Great Highway, north of Taraval, adjacent to the planted area. Laura Stonehill, laura.stonehill@sfmta.com						
BACKGROUND INFORMATION / COMMENTS Stations with bicycles are 6 feet long and 4 feet tall with a kiosk 7.8 feet tall and map panel at the north end of the station. Stations are solar powered via a panel system that extends vertically from the kiosk. No excavation is necessary. - no Muni						
Grid S1 23-dock station						

HEARING NOTIFICATION AND PROCESSING NOTES:	ENVIRONMENTAL CLEARANCE BY:

L

CHECK IF PREPARING SEPARATE SFMTA BOARD CALENDAR ITEM FOR PROPOSAL:





() PM

 \bigcirc

R/C

B/C

Y/C

G/C

W/C

STATION TYPE:Standard On-Str

STATION ID: SF-S1

PLATES: 6

DOCKS: 23

KIOSKS:

VICINITY MAP NOT TO SCALE

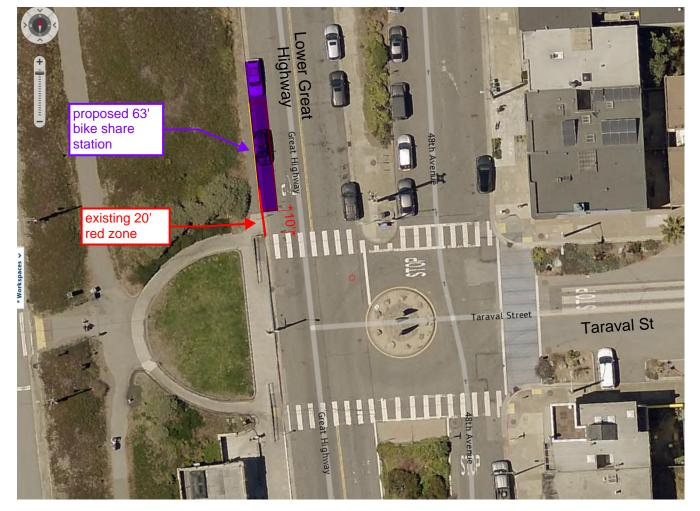


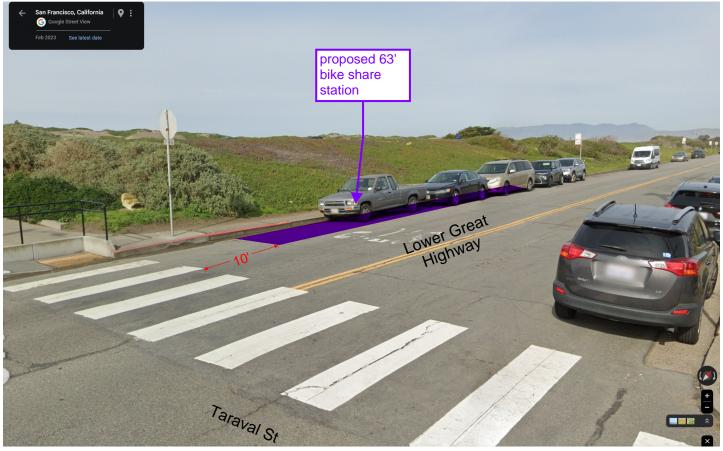
Station Site & Plan

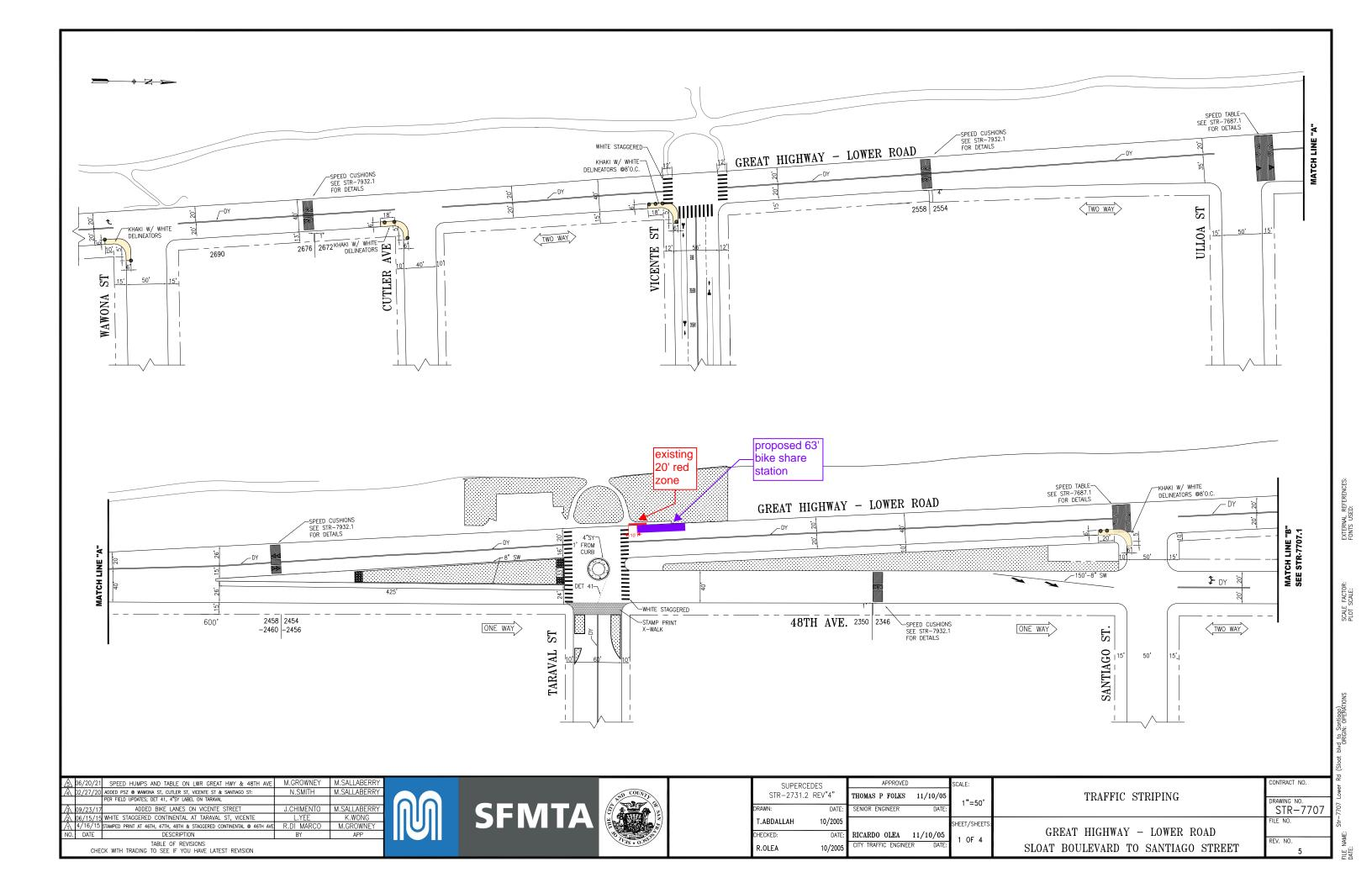
SF-S1

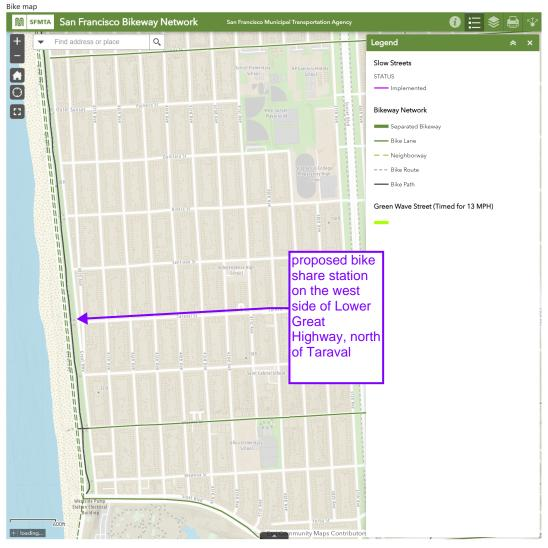
Great Highway at Taraval St

Proposed bike share station in the parking lane on the west side of Lower Great Highway, north of Taraval

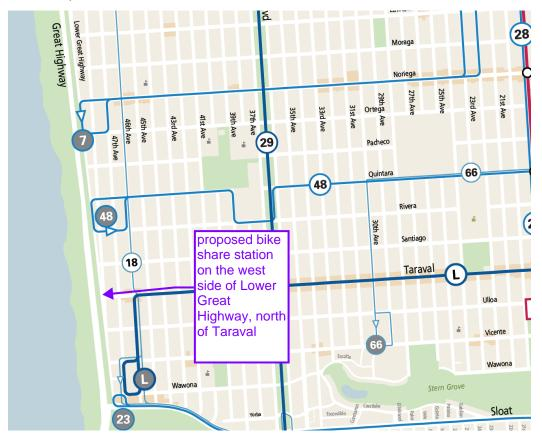








Muni Map



oreline Hwy HEI Moraga St • Existing Stations 60 26th Ave 00 Noriega St 20th Ave 21st Ave 22nd Ave 🗸 👎 Uniform style Noriega 25th Ave 28th Ave 27th Ave Sun 37th Noriega S Noriega St 38th Ave 43rd Ave 42nd Ave \delta All items (342) 00 rtega \$ 60 Sunset Reservoir Upper Great Hwy ✓ D4 Station Proposals 0 0 0 \sim 👕 Uniform style 24th Ave/Quintara Pacheco S 0 • All items (17) 41st Ave/Quintara 0 Ave 0 Quintara/Great Highway Base map Blvd 40th Ave Rivera St 0 SUNSET DISTRICT 27th Ave 26th Ave Rivera St Upper Great Hus INNER PARKSID iago St Santiago S Santiago Taraval St 0 41st Ave/Taraval PARKSIDE 28th Ave 29th Ave 16th Ave Taraval St 20th Ave Great Highway/Tarava Faraval St 23rd Ave 27th Ave 40th Ave 48th Ave 39th Ave Ulloa St 46th 45th 18th Ave 17th Ave AV Ulloa St Su Vicente/26th WE Vicente/40th Ave Shoreline Hwy Blvd Esco/ta Way Vicente Great Hwy Wawonast 37th Ave Sloat Blvd Ĩ Crestlake Di 23rd Ave/Sloat Sloat Blvd Yorba St Ave 21st Ave 20th Ave 24th Ave 25th Great Hwy Ext MERCED MANOR Sunset Blvd Lakeshore Dr Eucalyptus/26th Ave ā ngside Dr Lake Merced Slvd alyptus n. റ്റ ٦ ave Merced Blvd 10 march 19th Ave Seline LAKESHORE Great Hwy EX Winstor Winston D⁴ STONESTOWN Harding Rd Ś 66 pvl

Supervisor District 4 Bike Share Station Proposals



DEC 22 2015

SAN FRANCISCO PLANNING DEPARTMENT

		Notice of Exemption			
	11.	Approval Date:	December 18, 2015	CA 94103-2479	
OSTED OSTED		Case No.:	2015-005492ENV, SFMTA Bay Area Bicycle Share Project	Reception:	
		Project Title:	Citywide in San Francisco, primarily within the	415.558.6378	
		Zoning: Block/Lot: Lot Size: Lead Agency:	public right-of-way		
			Not applicable, primarily in the public right of way	415.558.6409	
	- 11		Not applicable, primarily in the public right of way	Planning	
	11		Not applicable, primarily in the public right of way	Information: 415.558.6377	
			San Francisco Planning Department 2015-060	410.000.0077	
	1	Project Sponsor:	Heath Maddox, San Francisco Municipal Transportation Agency		
			415-701-4789		
SC	0		heath.maddox@sfmta.com ENDORSED		
PC -	F	Staff Contact:	Debra Dwyer FTIED		
			415-575-9031 SAN FRANCISCO County Clerk		
			debra.dwyer@sfgov.org		
To:		County Clerk, City	and County of San Francisco		
		City Hall Room 168	by: FANNY WONG		
		1 Dr. Carlton B. Go			
		San Francisco, CA			

Pursuant to the California Environmental Quality Act (CEQA), the Guidelines of the Secretary for Resources, and San Francisco requirements, this Notice of Exemption is transmitted to you for filing. At the end of the posting period, please return this Notice to the Staff Contact with a notation of the period it was posted.

Attached fee: \$60 filing fee

PROJECT DESCRIPTION:

The San Francisco Municipal Transportation Agency (SFMTA) proposes to implement a city-wide bicycle sharing system in San Francisco as part of the regional Bay Area Bicycle Share (BABS) system described in detail below. The current regional bicycle share system in San Francisco is a pilot project managed by the Bay Area Air Quality Management District (BAAQMD). The regional BABS system will transfer to the Metropolitan Transportation Commission (MTC) for program oversight at the end of 2015. As part of a BABS pilot project initiated on August 29, 2013, the system operator installed approximately 35 bicycle share stations with input from the SFMTA, comprising 350 bicycles within the public right-of-way, located generally in the northeast section of the City. The proposed project would maintain and upgrade the existing 35 pilot bicycle share stations, and expand the BABS system within San Francisco to comprise a total of approximately 450 stations and 4,500 bicycles across the City and County of San Francisco (San Francisco).

CASE NO. 2015-005492ENV

SFMTA Bay Area Bicycle Share Project

Citywide in San Francisco, primarily within the public right-of-way

DETERMINATION:

The City and County of San Francisco decided to carry out or approve the project on December 18, 2015. The San Francisco Board of Supervisors (BOS) approved a coordination agreement with the Metropolitan Transportation Commission (MTC), other local partners in the East and South Bay, and the bicycle share operator to carry out the Bay Area Bicycle Share Program, which would be overseen in San Francisco by the San Francisco Municipal Transportation Agency (SFMTA) on December 8, 2015. The agreement was provided to Mayor Lee for his signature and becomes effective upon signing or when ten days have passed. A copy of documents related to this action may be examined at the San Francisco Board of Supervisors, City Hall, 1 Carlton B. Goodlett Place Room 244, San Francisco, CA, 94102 in File Number 151144.

1. An Exemption from Environmental Review has been prepared pursuant to the provisions of CEQA under:

____Ministerial (Sec. 21080(b)(1); 15268)

____Declared Emergency (Sec. 21080(b)(3); 15269(a))

Emergency Project (Sec. 21080(b)(4); 15269(b)(c))

X Categorical Exemption, Class 3, Section 15303

__Statutory Exemption, State code number: ___

Community Plan Exemption (Sec. 21083.3; 15183)

2. This project in its approved form has been determined to be exempt from environmental review because it would result in the installation of up to 450 bicycle sharing stations throughout San Francisco, primarily within the public right-of-way and on some parcels. The proposed individual stations are portable, modular, and would be solar and battery powered, and would thus not involve excavation or utility connections. The bicycle sharing station equipment is small in scale and massing relative to surrounding buildings or sites. Bicycle facilities and infrastructure are common sights within the urban environment. There would be no potential for significant environmental impacts at either a project or cumulative level. Therefore, the proposed project would be exempt from environmental review under Class 3.

John Rahaim **Planning Director**

300\$

By Sarah B. Jones **Environmental Review Officer**

December 22, 2015 Date

cc: Heath Maddox, SFMTA Interested parties