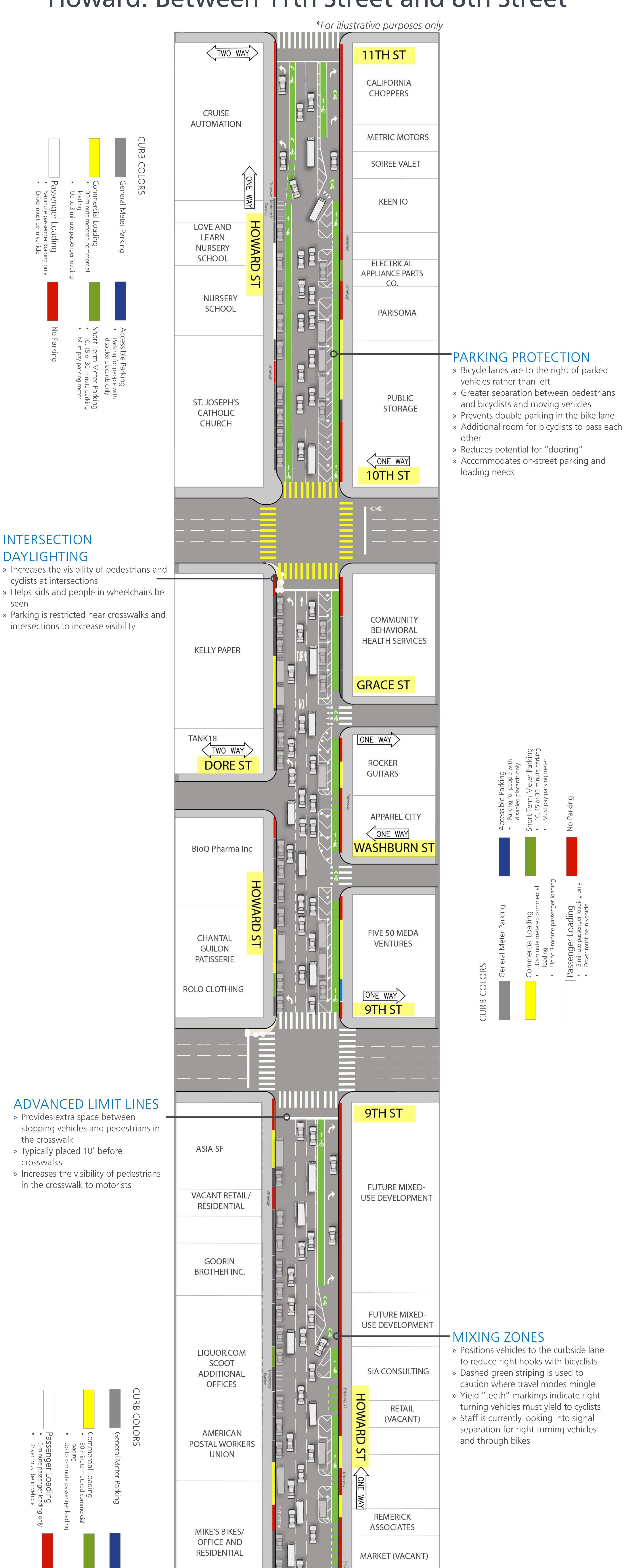
SFMTA Howard Near-Term Improvements

Proposed Changes Howard: Between 11th Street and 8th Street



VACANT LIGHT

INDUSTRIAL AND

RESIDENTIAL

UNIMART

TWO-STAGE TURN BOX

STAN LEE GATTI

GREEN 215

ONE WAY

8TH ST

- » Clarifies where cyclists can turn left to connect to other bike routes
- » Brings awareness to all road users of where cyclists can be expected
- » Reduces conflicts between turning

cyclists and vehicles



SFMTA Howard Near-Term Improvements

*For illustrative purposes only

8TH ST

ONE WAY

HARVEST URBAN

MARKET/ RALPH

GRACIE JIU-JITSU/

RESIDENTIAL

VIVE LA TART

CELLARMAKER

BREWING CO

LARGE SCREEN

VIDEO

VENTIONS LLC/

NOWDOCS

REMEDY

EDITORIALS LLC

TRAACKR/

PARKSIDE

LENDING

BENCHLING

ORGANIZER

VACANT LOT

SOMCAM

ONE WAY

7TH ST

TONY BALONEY

DELI/ APPLE TREE

DAY CARE/

RESIDENTIAL

VACANT LOT

HOWARD

ONE

HOWARD

Proposed Changes Howard: Between 8th Street and 6th Street

EPISCOPAL

COMMUNITY

SERVICES -SF

LIGHTFORM

SUMNER ST

TWO WAY

BRONDELL/

RHUMBIX

ONE WAY

LIVE/WORK

UNITS

DICKERMAN

PRINTS

FAULTLINE

STUDIOS

HOWARD &

LANGTON

MINI PARK

LANGTON ST

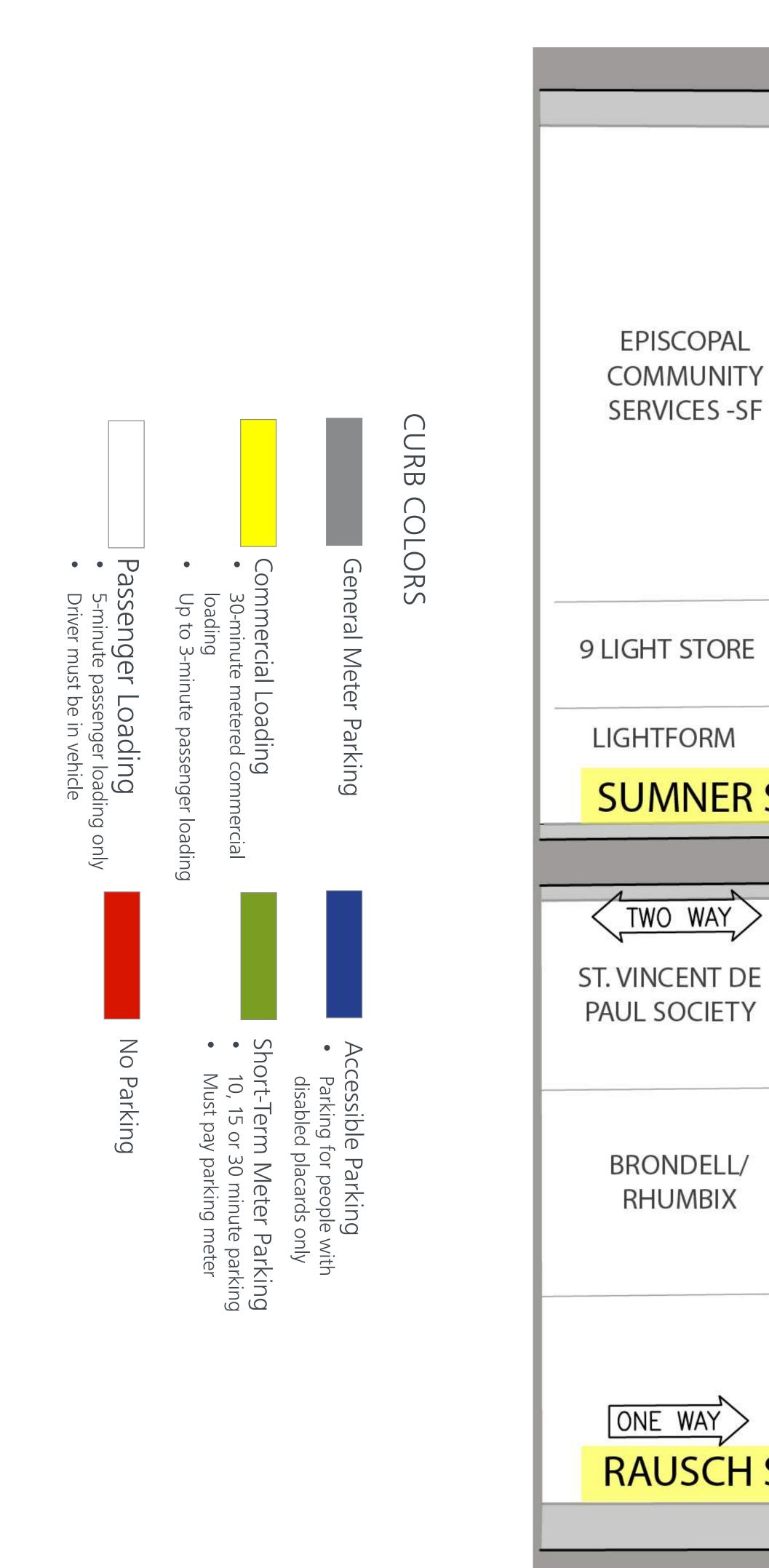
ARTTITUD

OFFICE (UNDER

CONSTRUCTION)

ONE WAY

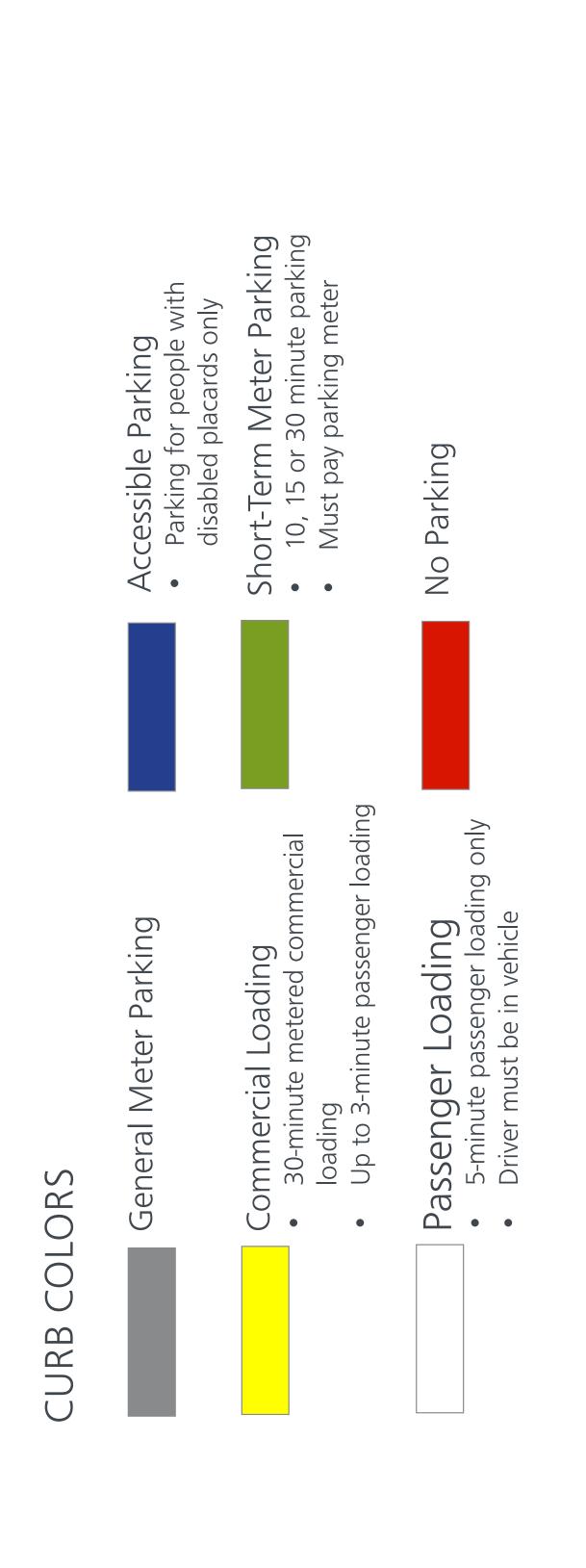
RAUSCH ST



- » Provides extra space between stopping vehicles and pedestrians in the crosswalk
- » Typically placed 10' before crosswalks
- » Increases the visibility of pedestrians in the crosswalk to motorists

PARKING PROTECTION

- » Bicycle lanes are to the right of parked vehicles rather than left
- » Greater separation between pedestrians and bicyclists and moving vehicles
- » Prevents double parking in the bike lane » Additional room for bicyclists to pass
- each other » Reduces potential for "dooring"
- » Accommodates on-street parking and
- loading needs



DAYLIGHTING » Increases the visibility of pedestrians and cyclists at intersections

INTERSECTION

- » Helps kids and people in wheelchairs be
- seen » Parking is restricted near crosswalks and
- intersections to increase visibility

RETAIL (VACANT/-CLOSED) **VACANT** RETAIL (VACANT)/ MIXING ZONES RESIDENTIAL ONE WAY RETAIL (VACANT)/ **MOSS ST** RESIDENTIAL LIGHT INDUSTRIAL (VACANT) THE BOX SF

(MIXED-USE W/RESI-

DENTIAL UNITS)

BMA SOLUTIONS/

SF CHAMPAGNE

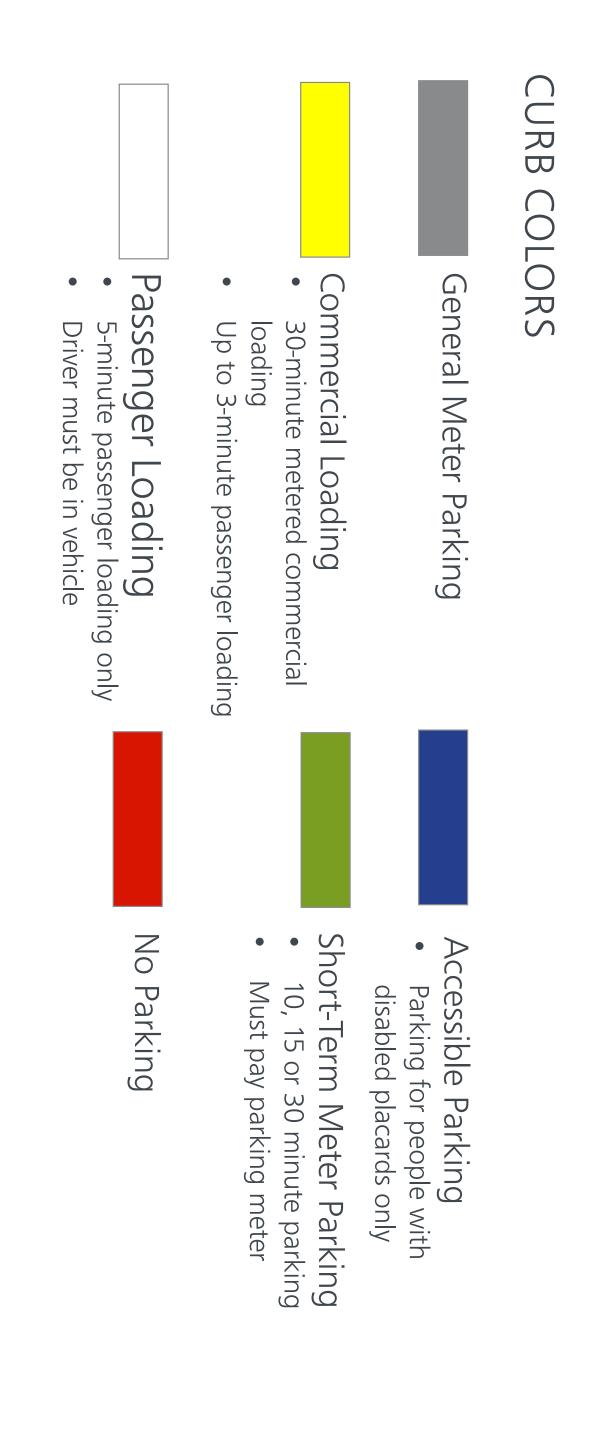
SOCIETY

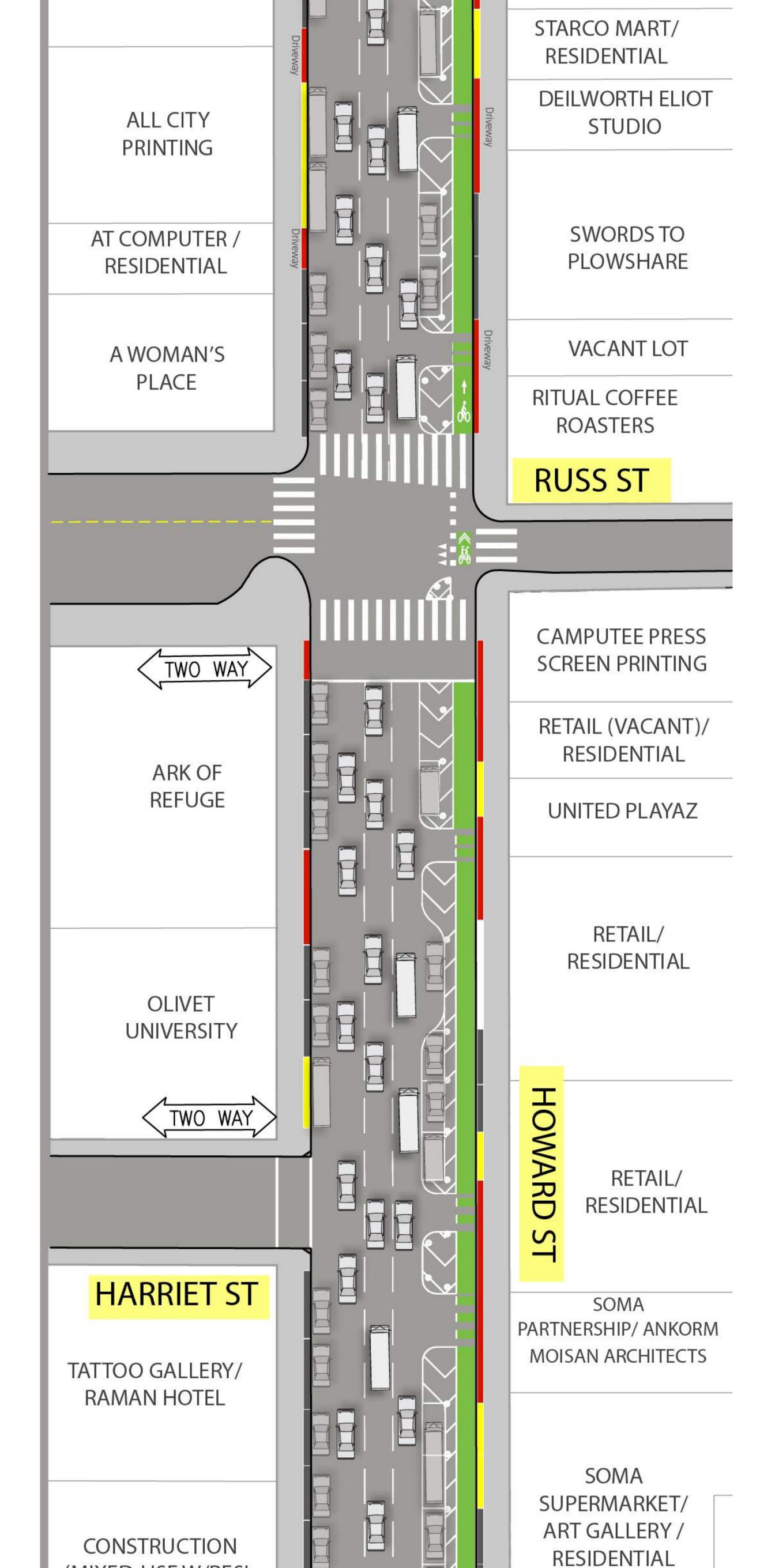
to reduce right-hooks with bicyclists

» Dashed green striping is used to caution where travel modes mingle

» Positions vehicles to the curbside lane

- » Yield "teeth" markings indicate right turning vehicles must yield to cyclists » Staff is currently looking into signal
 - separation for right turning vehicles and through bikes





6TH ST

Folsom Near-Term Improvements

Proposed Changes Folsom: Between 4th Street and 5th Street

