

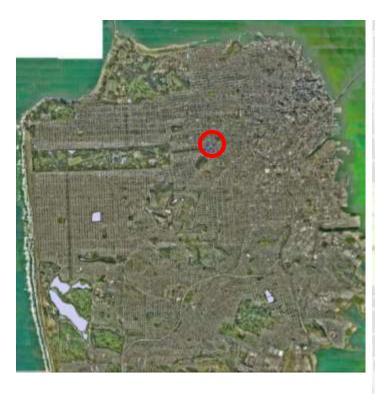
# Oak and Fell Pedestrian and Bicycle Safety Project

10 | 16 | 2012 SAN FRANCISCO, CALIFORNIA



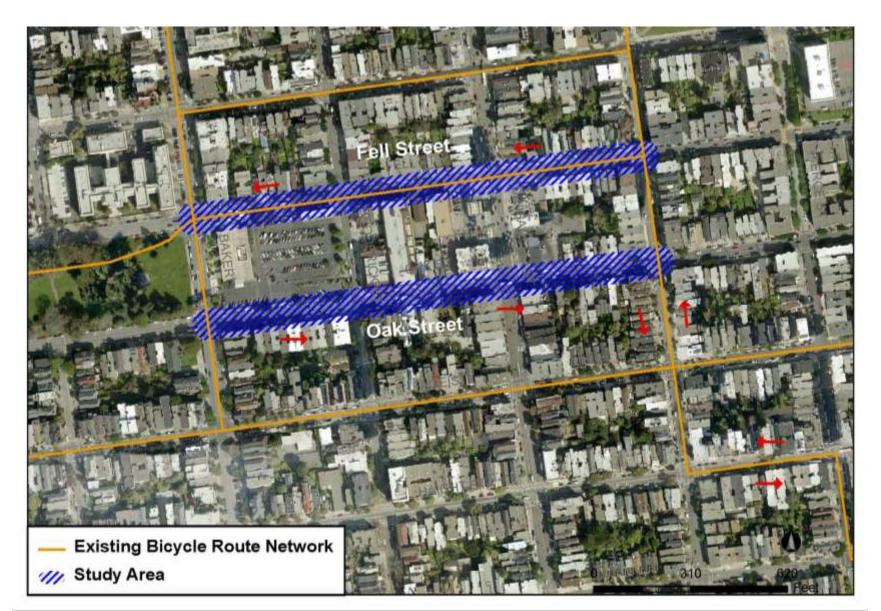


## **Project Area**





## **Project Area**





## **Existing Roadway Design-Fell Street**



**Existing Roadway Design-Oak Street** 





## **Existing Conditions**









## **Project Overview**

 16 bicycle injury collisions and 14 pedestrian injury collisions reported in a five year period

#### Project Goals:

- Increase safety for all street users
- Increase comfort and direct connections for people on bicycles
- Add greenery

#### Other considerations:

- Maintain the functionality of arterial streets
- Maintain access to driveways

## **Community Planning Process**

- One weekday evening public meeting
- Two Saturday workshops
- 18 meetings with neighborhood groups, advisory bodies, and advocates





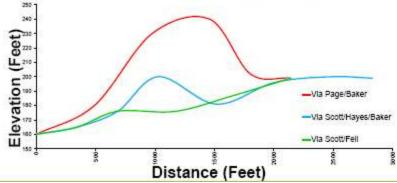
## **Individual Group Meetings**

- Pedestrian Safety Advisory Committee (PSAC)
- Bicycle Advisory Committee (BAC)
- Mayor's Disability Council
- Walk San Francisco
- San Francisco Bicycle Coalition
- Multi-modal Accessibility Advisory Committee (MAAC)
- Paratransit Coordinating Committee (PCC)
- Alamo Square Neighborhood Association
- North of the Panhandle Neighborhood Association
- Lower Haight Merchants and Neighbors Association
- Wigg Party

 Direct cyclists to use Hayes Street and Page Street instead of improving Oak Street and Fell Street

Westbound comparison





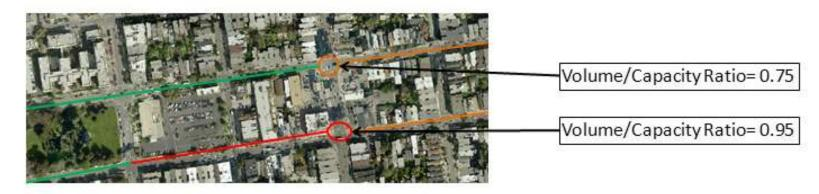
Eastbound comparison





 Remove a lane of traffic to accommodate a separated bikeway

Existing Conditions During Peak Hour

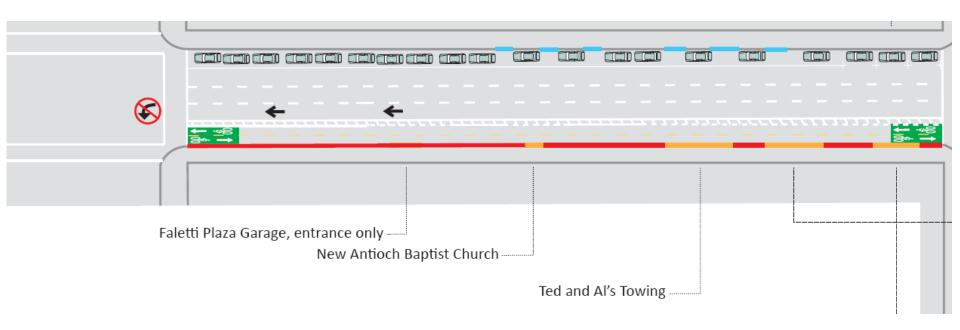


Potential Conditions With Only Two Lanes of Traffic During Peak Hour





 Install a two-way buffered bikeway by removing parking on Fell Street



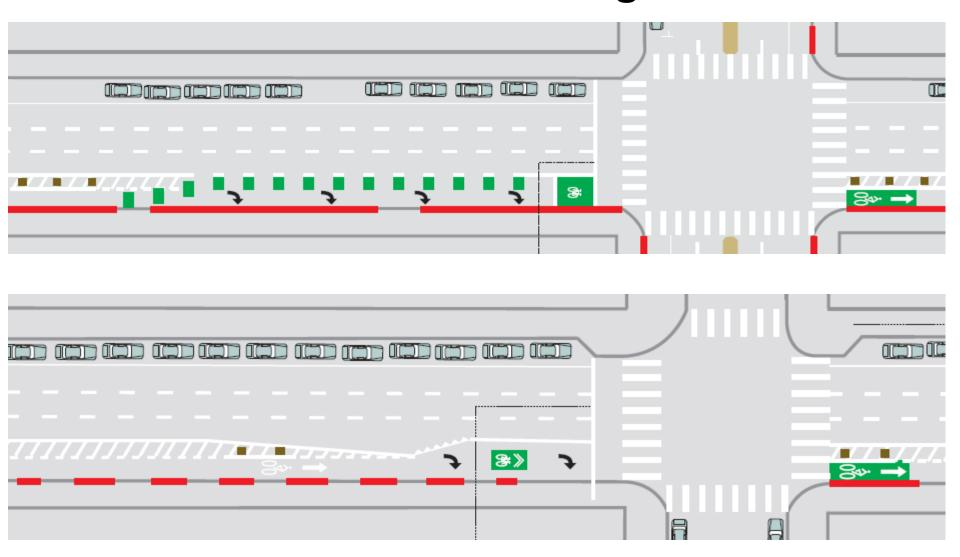
Allow overnight parking



## Proposed Pedestrian and Bicycle Safety Improvements

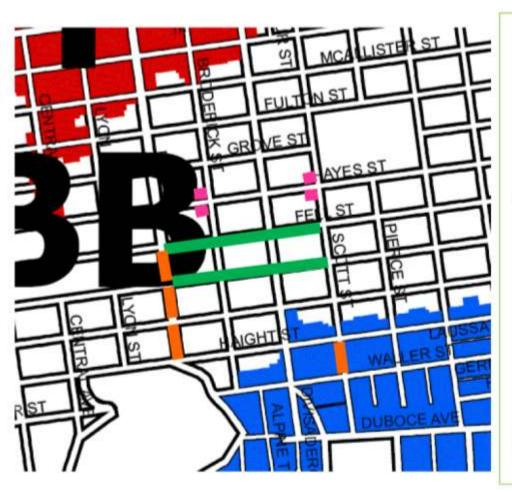


## **Intersection Designs**



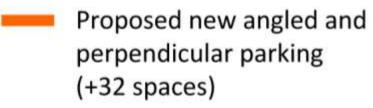


## **Proposed Parking Changes**



#### Legend

Proposed parking removal for bikeways and bulbouts (-100 spaces)



 Proposed bus stop conversion (+13 spaces)

Existing Residential Permit Parking Areas

## **Proposed Implementation Timeline**

- October 2012: Fell Street separated bikeways, crosswalk enhancements and parking mitigation measures
- Winter 2012: Oak Street separated bikeways, crosswalk enhancements and traffic signal modifications

 Spring/Summer 2013: Corner bulb-outs, plantings, and physical bikeway barriers



### **Thank You!**

