

11 | 06 | 2012 SAN FRANCISCO, CALIFORNIA



Overview

- Issues and Opportunities
- Recent Accomplishments
- BP Station Capacity Study
- Fast Track Improvements
- Upper Yard Transit Village
- Community & Agency Outreach





Big Squeeze, Big Opportunities

- Limited Space for Multiple Modes
- Potential for Transit-Oriented Development
- Need for Rail Vehicle Storage
- Transit Boarding Areas Dispersed
- Transit Accessibility and Safety Issues











Recent Accomplishments:

Westside Walkway and Ocean Avenue Pedestrian Crossing





Station Capacity Study

• Purpose:

- Review Transportation
 Proposals in the Long-range
 Vision
- Develop Short/Mid-range Improvement Projects
- Consultant Team Led by Jacobs Engineering
- Technical & Policy Input for Investment Decisions
- Implementation & Funding Emphasis





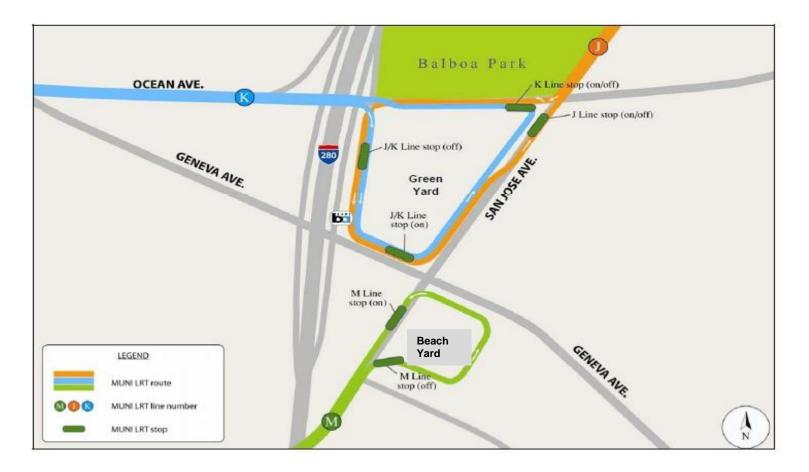
Better Neighborhoods Station Area Plan Vision

- Knit Neighborhood Together with Freeway Deck and Development
- Improve Transit Access
- Upper Yard Transit
 Village
- Consider Green Yard Deck





Transit Boarding Areas: Circulation

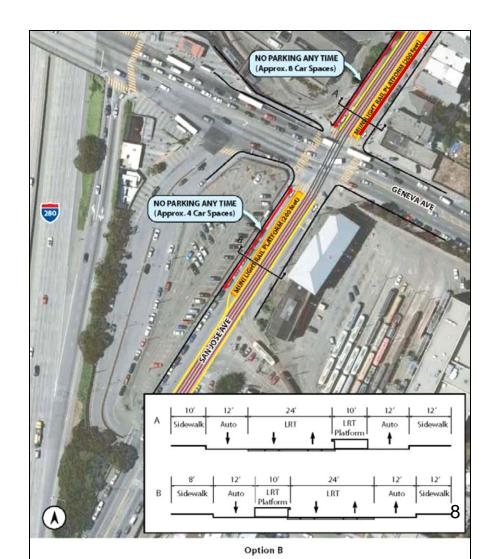






M Line Platforms on San Jose Avenue

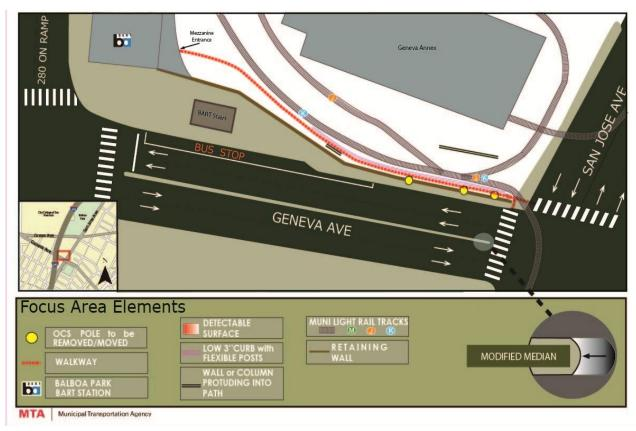
- Investigate Move of Northernmost Stops to Geneva/San Jose Intersection
- Mid-Term Option







J/K Walkway



- Short Term Improvements
- More Extensive Solution Requires Major Track Changes





"Fast Track" Improvements



Wayfinding Signs



Canopies



Sidewalk & Accessibility Improvements



Flashing Beacon on I-280 Off-ramp at Ocean Ave.



J/K Walkway Improvements





Fast Track Improvements

- Conceptual Design Under Way
- Lifeline Funding Available
- OneBayArea Grant (OBAG) Application Being Prepared
- Prop B Streets Bond Project for Geneva Avenue Sidewalk Widening





BART/SFMTA Projects

- BART AMENITY IMPROVEMENTS:
 - Real-Time Bus/BART Arrival Signs
 - Wayfinding Signs in BART Station
 - Lighting in BART Station
- EASTSIDE CONNECTION
 - Pedestrian Bridge
 Connecting Westside
 Walkway with J/K
 Boarding

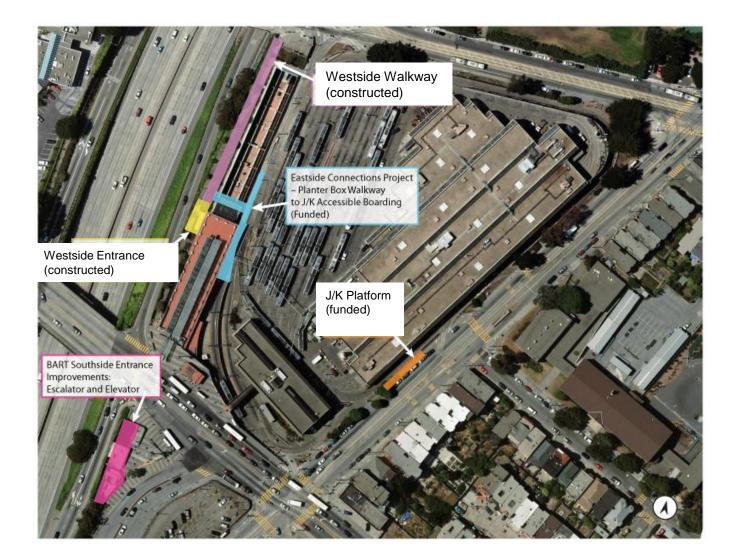








BART/Muni Station Improvements







Upper Yard Transit Village



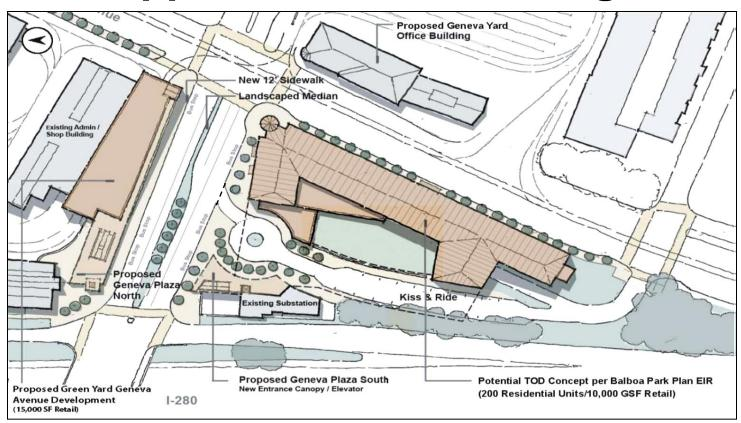
Rendering of a redesigned Geneva Avenue looking Southeast (towards Upper Yard development).

- Increase Transit Ridership
- Help Revitalize Station Area
- Provide Affordable Housing and/or Community Services
- Support Regional Environmental Goals





Upper Yard Transit Village

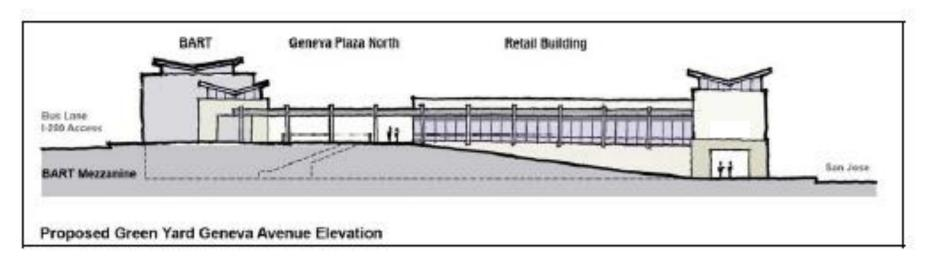


Note: This is not a design proposal, but an illustrative concept used to evaluate circulation and access impacts.



Geneva Avenue/Green Yard "Gap" Transit-Oriented Development

- Retail Building Next to the North Side Geneva Avenue Bus Loading Area
- Long-Term Option







Community and Agency Outreach

- Extensive Outreach for Recent Projects
- BP Community Advisory Committee To Meet Quarterly
 - Staffed by SFMTA and SFCTA
- Technical Advisory Committee Involves Other Agencies

