

Eastbound 13th Street Safety Project

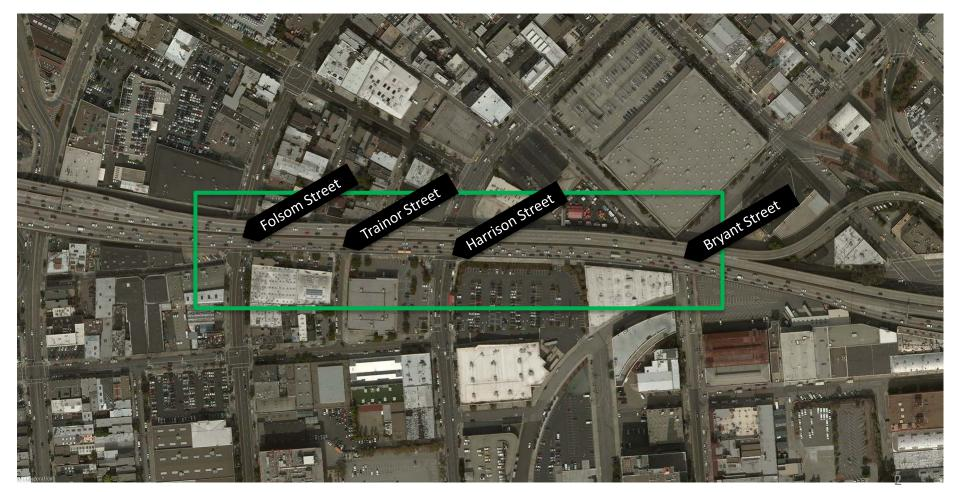
Jennifer Wong, Transportation Planner Sustainable Streets Division, SFMTA

SFMTA Board of Directors Meeting April 18, 2017



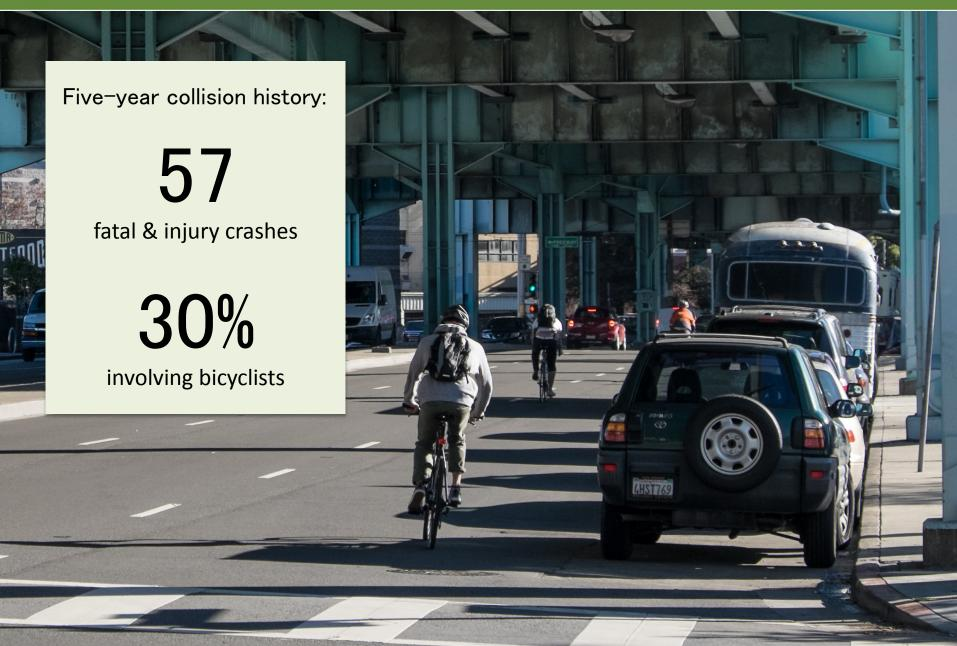
Project Area

Eastbound 13th Street, Folsom Street to Bryant Street





Working Towards Vision Zero





Project Scope

Summary of Changes





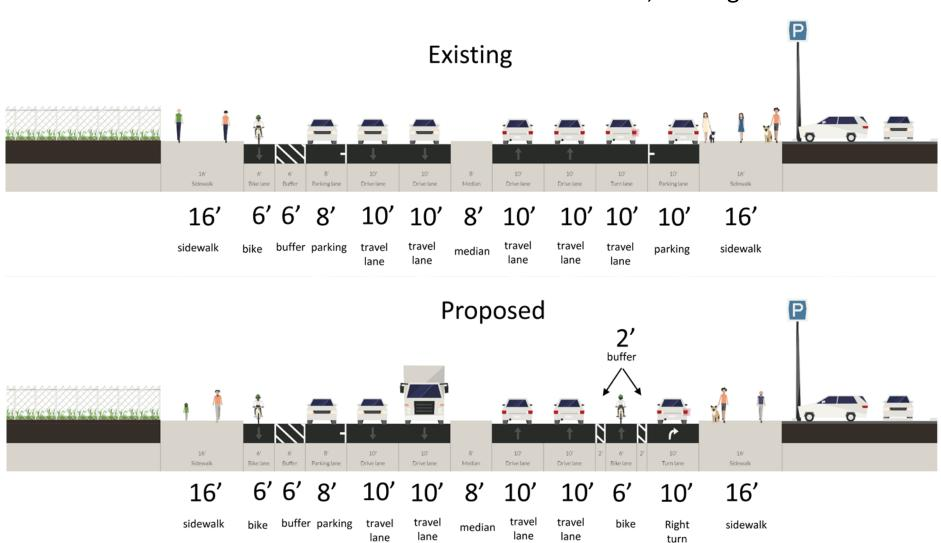
Travel Lane Reduction (Road Diet) South Van Ness Avenue to Bryant Street





Protected Bikeway

13th Street between Folsom and Harrison, looking east

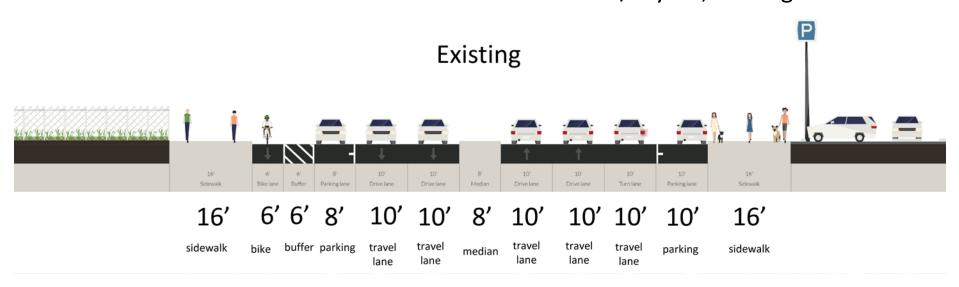


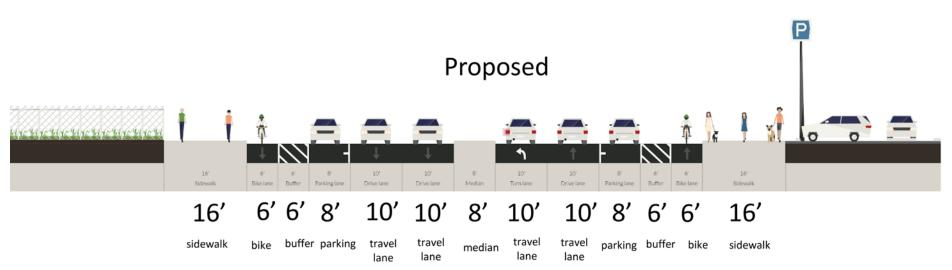
lane



Parking-Protected Bikeway

13th Street between Harrison and 11th/Bryant, looking east







Parking-Protected Bikeway

Harrison Street to Bryant Street





2018 Signal Upgrades & Curb Extension


13th/11th/Bryant/Division intersection





Public Outreach & Engagement

- Door to door outreach
- Stakeholder meetings
- Site visits
- E-mail updates
- Public hearing





Project Timeline & Next Steps

Conceptual Design and Environmental Review December 2016 – February 2017

Community and Stakeholder Outreach January – March 2017

Public Hearing March 17, 2017

SFMTA Board Meeting

April 18, 2017

Construction
Summer 2017





For more information, please contact:

Jennifer Wong
Sustainable Streets Division
jennifer.wong@sfmta.com
415-701-4551

12