# Balboa Area Transportation Demand Management Plan

# **Progress Update**



August 23 2016

Presented by: Jeff Tumlin



# **CITYWIDE:** COMPREHENSIVE APPROACH TO GROWING SUSTAINABLY

## Public investments for existing and future population:

- Transit capital & operations
- Bicycle infrastructure (e.g. protected lanes, parking)
- Pedestrian safety (e.g. Vision Zero, Walk First)
- Demand Management (e.g. bikeshare, shuttles, citywide TDM)

#### New Development: Transportation Sustainability Program and TDM

Assess development's transportation impacts in a more meaningful way and require developers to reduce their impacts and pay their fair share for those impacts

Balboa Park Station CAC August 23, 2016

# **CITY-WIDE AND NEIGHBORHOOD SOLUTIONS IN PROGRESS**



Adapted from https://www.sfmta.com/projects-planning/projects/balboa-park-station-project-status-map

## NEW DEVELOPMENT: TDM MENU

GORY		WEASURE	IONS (CARACTERINA)	DEMAND MANAGEMENT Measures	POINTS
<u>ک</u>	ACTIVE-1	Improve Walking Conditions: Options A - B	Provide streetscope improvements to encourage walking	•	1
ACTINE and ACTIVITY	ACTIVE-2	Bioyole Parking: Options A - D	Provide seoure bioyole parking, more spaces given more points		1.4
	ACTIVE-3	Showers and Lookers	Provide on-site showers and lookers so commuters can travel by active modes	_/.	1
	ACTIVE-4	Bike Share Membership: Locations A - B	Provide Bike Share memberships for residents and employees (1 point) additional point if the project site is within the Bike Share network	/	1-2
	ACTIVE-5A	Bioyole Repair Station	Provide on-site tools and space for bioyole repair	•	1
	ACTIVE-58	Bioyole Repair Services	Provide repair services through an on-call mechanic or vouchers to a local shop	•	1
	ACTIVE-0	Fleet of Bioyolea	Provide an onsite fleet of bioyoles for residents, employees, and/or guests to use	•	1
	ACTIVE-7	Temporary Bioyole Valet Parking: Options A - B	For large events. Provide monitored bioyale parking for 10% of guests (1 point) or 20% (2 points)	••	1-2
(1) 201-1942	CSHARE-1	Car-Share Parking: Options A - F	Several options for prividing oar-share parking and memberships, more points given for higher levels of participation	•••••	1-6
₹Ì.	DELIVERY-1	Delivery Supportive Amenities	Facilitate ediveries with a staffed reception desk, lookers, or other accommodations	•	1
82.14297	DELIVERY-2	Provide Delivery Services	Provide delivery of produots (grooeries) or services (dry cleaning)	•	1
	FAMILY-1	Family TDM Amenities: Options A - B	Provide storage for oar seats near oar-share parking, oargo bikes and shopping oarts	••	2
7482	FAMILY-2	On-site Childoare	Provide on-site ohildoare services	••	2
	FAMILY-3	Family TDM Paekage	Provide a combination of oar-share parking and memberships and family amenities	••	2
× 🗐	HOV-1	Contributions or Incentives for Sustainable Transportation: Options A - D	25, 50, 75, or 100% subsidies for sustainable transportation use (e.g. Muni fast pass), more points given for where rate of subsidy	•••••	2 - 8
	HOV-2	Shuttle Bus Service: Options A - B'	Provide shuttle bus services, more points given for monorequent service	•••••	7 - 14
	HOV-3	Vanpool Program: Options A' - G'	Provide vanpool services to employees, more points for serving larger projects	<b></b>	1-7
	INFO-1	Multimodal Wayfinding Signage	Provide directional signage for locating transportation services (shuttle stop) and amenities (bioyole parking)		
Q	_				
	INFO-2	Real Time Transportation Information Displays	Large soreen or monitor that displays, at a minimum, transit arrival and departure information	•	1
	INFO-2 INFO-3		Large soreen or monitor that displays, at a minimum, transit arrival and departure information Provide residents and employees with information about travel options, more points given for providing more marketing services	•	1-4
		Information Displays Tailored Transportation Marketing Services:	departure information Provide residents and employees with information about travel options,	•	1-4
	INFO-3	Information Displays Tailored Transportation Marketing Services: Options A - D Healthy Food Retail in	departure information Provide residents and employees with information about travel options, more points given for providing more marketing services Proving healthy food options (restaurants. procery stores) in an area		
	INFO-3	Information Displays Tailored Transportation Marketing Services: Options A - D Underserved Area On-site Affordable Housing:	departure information Provide escidents and employees with information about travel options, more points given for providing more marketing services Proving healthy food options (restaurants, groovery stores) in an area information as being underserved Providing on-site affordable housing as part of a residential project,	••	2
	INF0-3 LU-1 LU-2	Information Displays Tailorad Transportation Markeing Sarvisse: Options A - D Healthy Food Retail in Underserved Area On-site Affordable Housing: Options A - D Unbundle Parking:	departure information Provide residents and employees with information about travel options, more points given for providing more marketing services Proving healthy food options (restaurants, grocery stores) in an area identified as being underserved Providing on-site alfordable housing as part of a residential project, more points given for a higher percentage of alfordable units Separating the cost of parking from the cost of rent, lease or ownership, more points given for ornisets loaded in areas where parking in more more points units or mark in areas where parking in more	••	2
	INF0-3 LU-1 LU-2 PKG-1	Information Displays Tailored Transportation Marketing Berviese: Options A - D Healthy Food Retail in Underserved Area On-site Affordable Housing: Options A - D Unbundle Parking: Locations A - E	departure information Provide residents and employees with information about travel options, more points given to providing more marketing services Proving healthy food options (instruments, groopy stores) in an area identified as being underserved Providing on-site alfordable housing as part of a residential project, more points given for a higher preventage of affordable units Separating the cost of parking from the cost of rent, lease or ownership, more points given for a higher preventage of affordable units Separating the cost of parking from the cost of rent, lease or ownership, more points given for a higher preventage of affordable units No parking rets discounted beyond a dely pass, no weekly, monthly,	•••••	2 1-4 1-5

TRANSPORTATION DEMAND MANAGEMENT MEASURES

#### FAMILY-1

POINTS:

POINTS:

1

1

#### **Family TDM Amenities**

#### TDM MEASURE:

Provide amenities that address particular challenges that families face in making trips without a private vehicle.

The project sponsor shall provide one or both of the following options:

#### OPTION A

Amenities: On-site secure location for storage of personal carseats, strollers, and cargo bicycles or other large bicycles. Personal carseat storage should be located near offstreet car-share parking space(s).

#### OPTION B

Amenities: One shopping cart for every 10 residential units and one cargo bicycle for every 20 Dwelling Units. All equipment shall be kept clean and well maintained.

APPLICABILITY: Any residential use, particularly those with larger Dwelling Units. POINTS: One point for each option, up to two points.

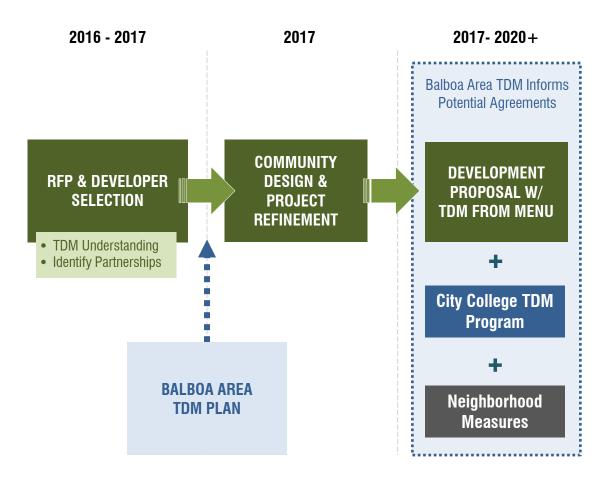
V. 04.28.2016

SAN FRANCISCO TRANSPORTATION DEMAND MANAGEMENT MEASURES

sf-planning.org/transportation-sustainability-program

1. Although a project aponsor can select both of these measures, a sponsor can only receive up to 14 points combined between these two measures.

# **BALBOA RESERVOIR & NEIGHBORHOOD TDM PLANNING**











Balboa Park Station CAC August 23, 2016

# **BALBOA AREA TDM PLAN (in progress)**



#### DELIVERABLES

- Short term & long term recommendations for Balboa Area
- Coordination measures and techniques
- Qualitative assessment of circulation
- Guidance for future monitoring and implementation at neighborhood level









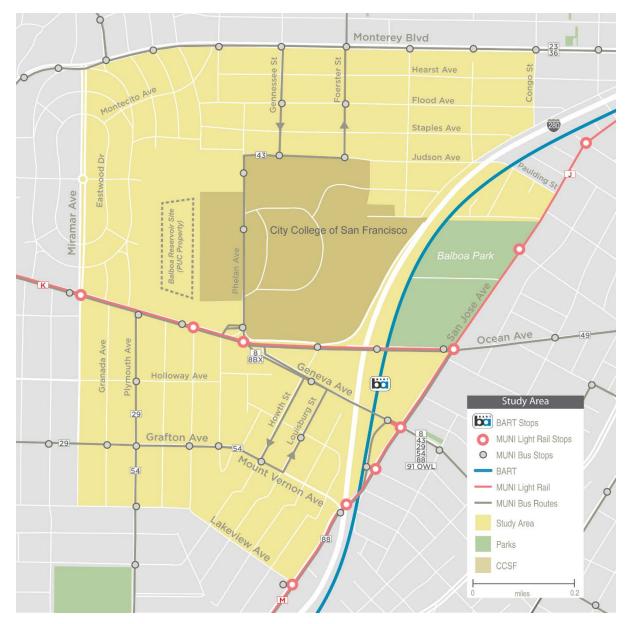
Balboa Park Station CAC August 23, 2016

### What Are We Aiming For?

Transportation is not an end in itself; it is merely a means by which we support the community.



# Balboa Area TDM – Study Area



- There are high levels of transportation activity in the Balboa Park Area
- Multiple neighborhoods with diverse needs
  - Westwood
  - Ingleside
  - Sunnyside
- Two strong commercial corridors in a primarily residential area
- Major regional destinations
  - CCSF Ocean Campus
  - Balboa Park BART Station



### **Topics to Discuss**

 Transportation Connectivity and Safety

 Transit
 Bicycling

- Walking

Parking Patterns

CCSF Student/Employee Travel Behavior



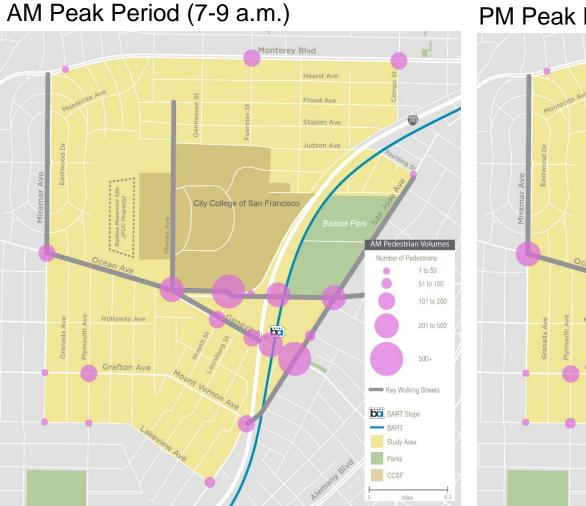
## **Transportation Connectivity and Safety**

#### **Transit Network & Access**

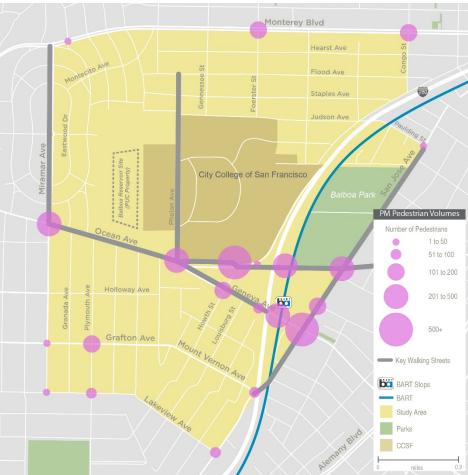
- Area well-served by local and regional transit
- Lack of transit shelters, lighting, and seating
- Barriers to transfer between lines and modes
- Currently undergoing multiple physical and operational improvements



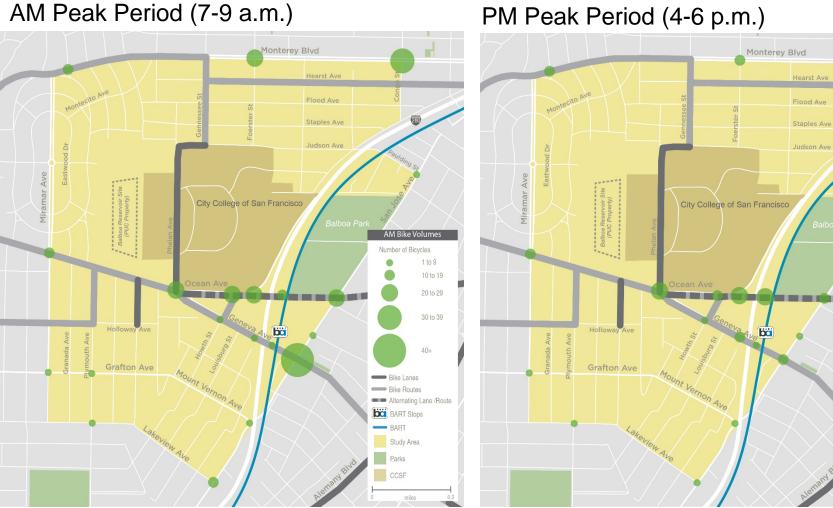
## **Pedestrian Activity**



#### PM Peak Period (4-6 p.m.)



## **Bicycle Activity**



PM Peak Period (4-6 p.m.)

**PM Bike Volumes** 

1 to 9

10 to 19

20 to 29

30 to 39

40+

Number of Bicycles

Bike Lanes

Bike Routes

BART Stops

Study Area

BART

Parks

CCSF

miles

Alternating Lane /Route

#### **Pedestrian and Bicycle Safety**



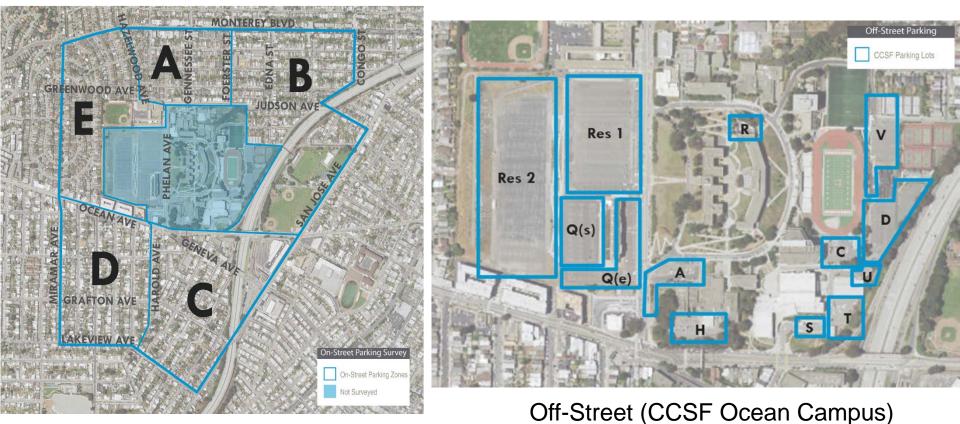


# **Parking Patterns**



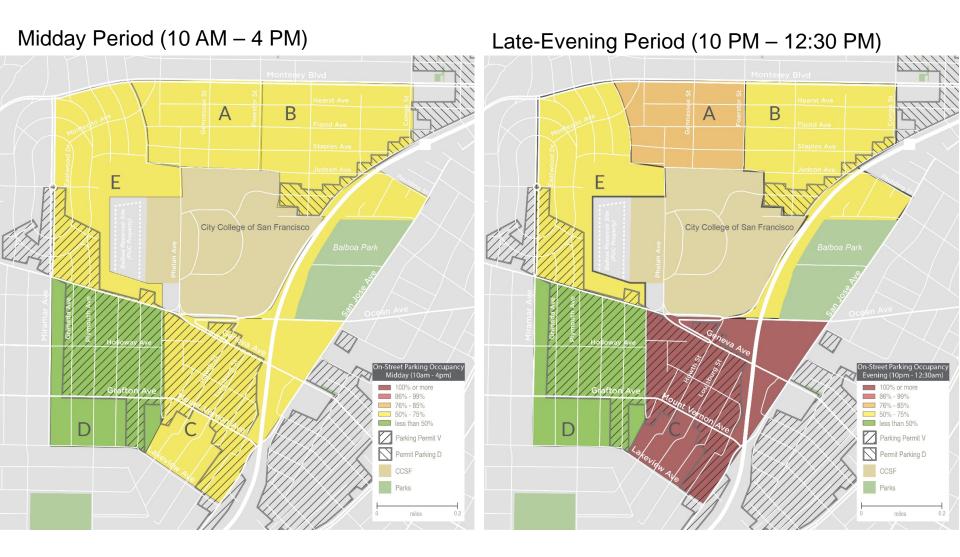
## **Parking Conditions (data collection in progress)**

Parking observed during weekday midday (10:00 AM – 4:00 PM) and late-evening (10:00 PM – 12:30 AM)



**On-Street (Study Area)** 

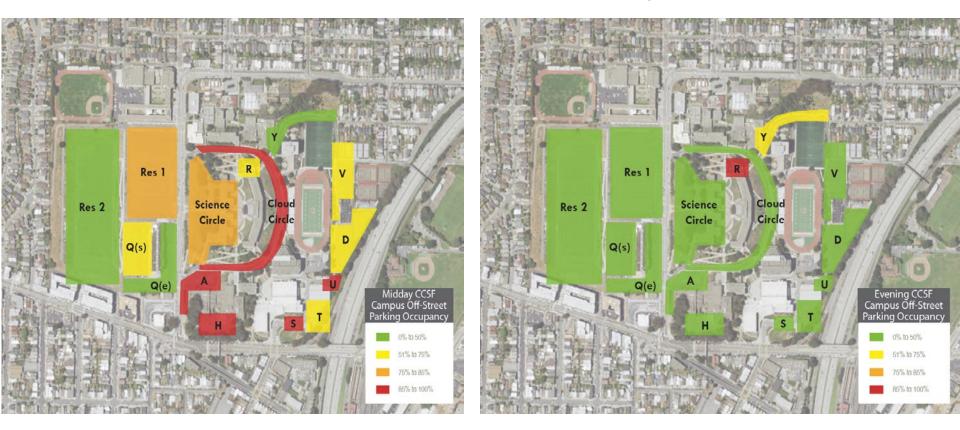
## **On-Street Parking Conditions (data collection in progress)**



#### **CCSF Ocean Campus – Off-Street Parking Conditions**

Midday Period (10 AM – 4 PM)

Late-Evening Period (10 PM – 12:30 PM)

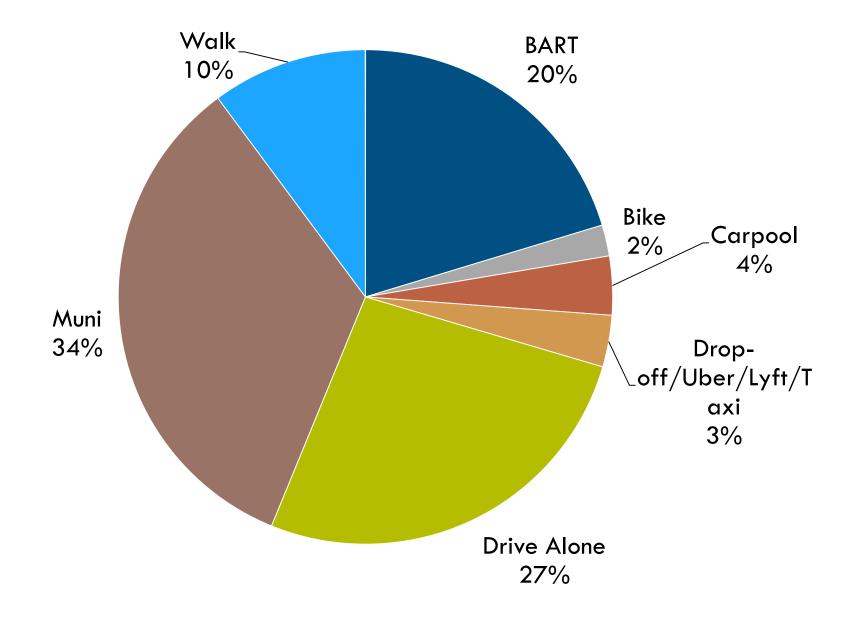




# **CCSF Ocean Campus Travel Behavior**



#### **CCSF Ocean Campus Survey – Overall Mode Split**

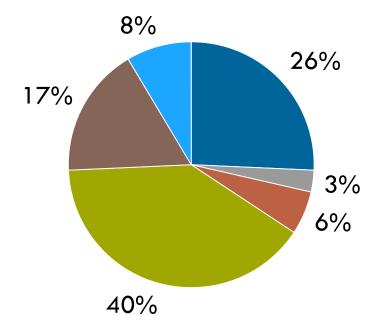


#### **CCSF Ocean Campus Survey**

Student Mode Split (n=338)

35%

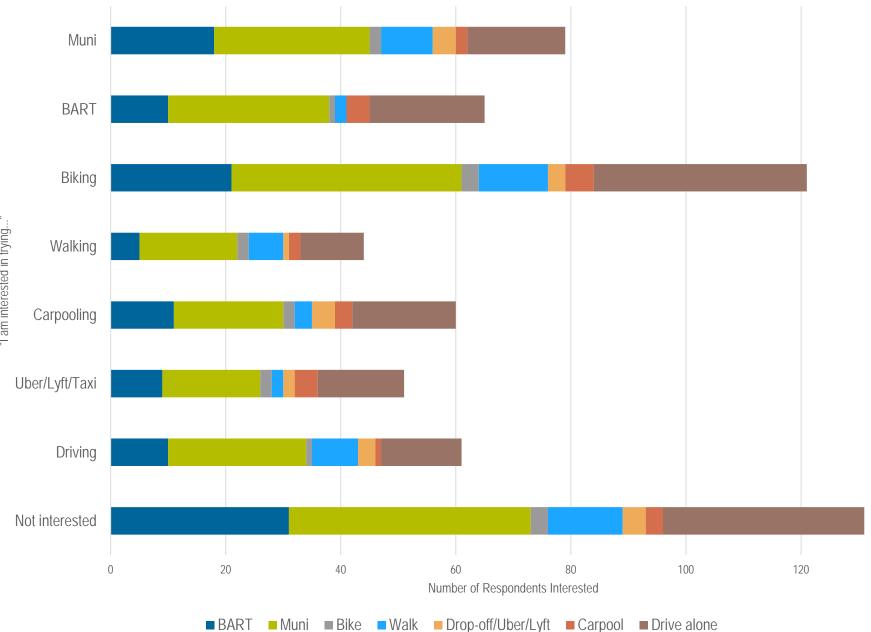




- BART
- Carpool
- Drive Alone
- Walk

- Bike
- Dropped off/Uber/Lyft/Taxi
- Muni

#### **CCSF Ocean Campus Survey – Most Interested In...**



140

#### BALBOA PARK AREA GOALS OF TRANSPORTATION DEMAND MANAGEMENT

- Ongoing dialogue with the community about concerns and plans for the future
- Making the most of limited roadway space and existing services
- Expanding transportation options to reduce need to drive/park in neighborhood
- Minimizing traffic congestion through engineered solutions
- Creating safer, more livable streets that connect to businesses and transit
- Supporting neighborhood economic growth
- Reducing environmental impacts

#### BALBOA PARK AREA TDM Plan How It Can Work

- Focus on CCSF student retention fewer parking does not mean fewer students
- Incentive programs support CCSF and community access
- Development in Balboa Area subject to Citywide TDM Ordinance
- Guide development that complements community goals
- > TDM to mitigate traffic and parking impacts from development
- Our Contract Understand trade-offs of desired needs and interests by multiple groups

## **NEXT STEPS**

- Ongoing coordination with City College
- Continue data collection
- Existing Conditions memo
- Identification of circulation needs for further assessment
- Short & long term recommendations, including monitoring & implementation (Dec 2016)

## **ONGOING TRANSPORTATION PLANNING**

#### **BALBOA RESERVOIR**

sf-planning.org/brcac brcac@sfgov.org

#### **BALBOA PARK STATION CAC**

sfmta.com/about-sfmta/organization/committees/balboa-park-station-community-advisory-committee keith.tanner@sfmta.com

#### **BALBOA AREA TDM**

sf-planning.org/balboaTDM pcosta@nelsonnygaard.com







# Thank You!



#### **Jeff Tumlin**

#### 415-281-6915 jtumlin@nelsonnygaard.com

NELSON\NYGAARD CONSULTING ASSOCIATES © 2016