











Transportation Sustainability Program

Keeping people moving as our City grows





ENHANCE TRANSPORTATION TO SUPPORT GROWTH



November 2015



MODERNIZE ENVIRONMENTAL REVIEW



March 2016



ENCOURAGE SUSTAINABLE TRAVEL

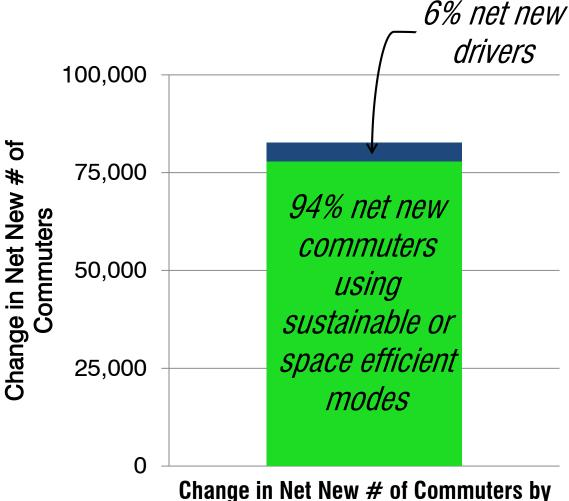


Initiation Hearing – April 28, 2016



Recent Trends – Commuter Trips

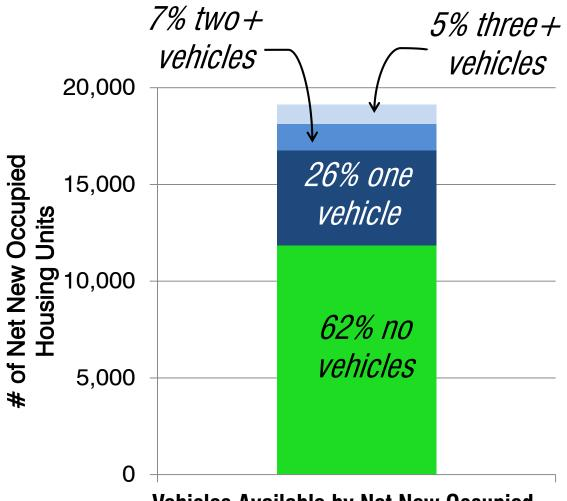
Travel Behavior
Trends are
Shifting for
Commuters



Change in Net New # of Commuters by Mode – San Francisco (2006 – 2014)

Recent Trends – Vehicle Availability

Travel Behavior Trends are Shifting for **Residents**



Vehicles Available by Net New Occupied Housing Units – San Francisco (2000 – 2014)

Source: Michael Rhodes, Census and ACS Data



Transportation Demand Management (TDM)



Current San Francisco

Framework Varying Planning Code requirements

Timing Afterthought

Parking n/a; parking maximums

Menu n/a

Compliance In limited circumstances

TDM Staffing n/a; transportation team review

Transportation Demand Management (TDM)

Command Con Francisco



	Current San Francisco	Best Practices*
Framework	Varying Planning Code requirements	TDM Ordinance; separate Standards
Timing	Afterthought	Upfront; Integral
Parking	n/a; parking maximums	TDM requirements = dependent on # of parking spaces
Menu	n/a	Flexibility, neighborhood-specific
Compliance	In limited circumstances	Pre-occupancy site visit, ongoing submittals
TDM Staffing	n/a; transportation team review	Dedicated staff via admin fee

^{*}Best practice research included, but not limited to, following jurisdictions: Oakland, CA (proposed); San Mateo, CA (proposed); Santa Monica, CA; Boulder, CO; Cambridge, MA; Arlington, VA; Fairfax, County, VA; Bellevue, WA; and Seattle, WA.



TDM Ordinance Basics

Target

Aimed at reducing Vehicle Miles Traveled (VMT)

Menu of Options

Project sponsor chooses the best fit for each project and neighborhood to reach targets

Implementation Strategy

Measure and enforce progress to ensure targets are achieved

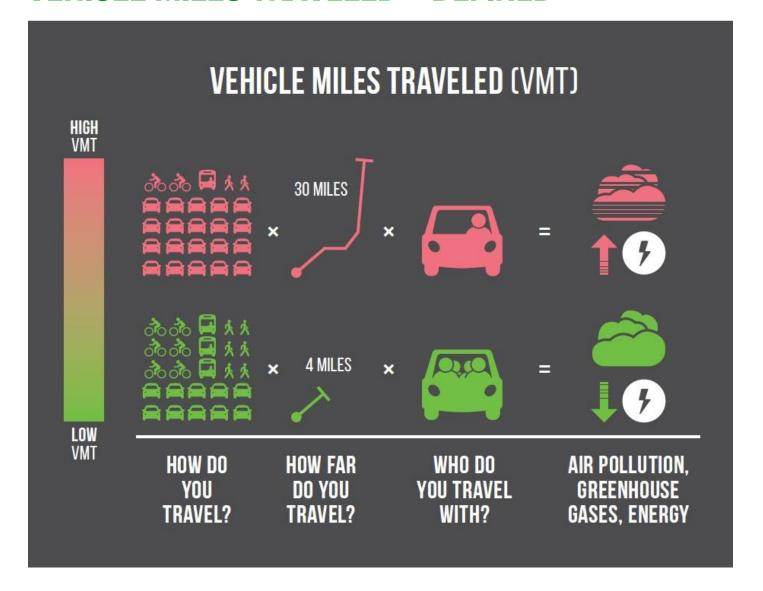






VEHICLE MILES TRAVELED – DEFINED





TDM Ordinance Target



Based on # off-street vehicular parking spaces

Land Use Category	Typical Land Use Type	# of Parking Spaces proposed by Land Use	Target
A	Retail	Base number: 0 <= 4	Base Target: 13 points
		Each additional 2	1 additional point
В	Office	Base number: 0 <= 20	Base Target: 13 points
		Each additional 10	1 additional point
С	Residential	Base number: 0 <= 20	Base Target: 14 points
		Each additional 10	1 additional point
D	Other	Any # of parking spaces	3 points



TDM Ordinance Basics

Target

Aimed at reducing Vehicle Miles Traveled (VMT)

Menu of Options

Project sponsor chooses the best fit for each project and neighborhood to reach targets

Implementation Strategy

Measure and enforce progress to ensure targets are achieved







TDM Menu



26 Measures:

Under the control of the developer or tenant All reduce vehicle miles traveled (VMT)



Range of Effectiveness: Sample Measures

Low: 1 point		Medium: 3 points		High: 10+ points	_\
Wayfinding Signage	Family TDM Amenities	Additional Bicycle	Public Transit	Reduced Parking	
		Parking	Subsidy	Supply	

How will this work?



1.



Sponsor goes online, selects measures, submits measures with application



Dwelling Units 44

of Parking Spaces 12

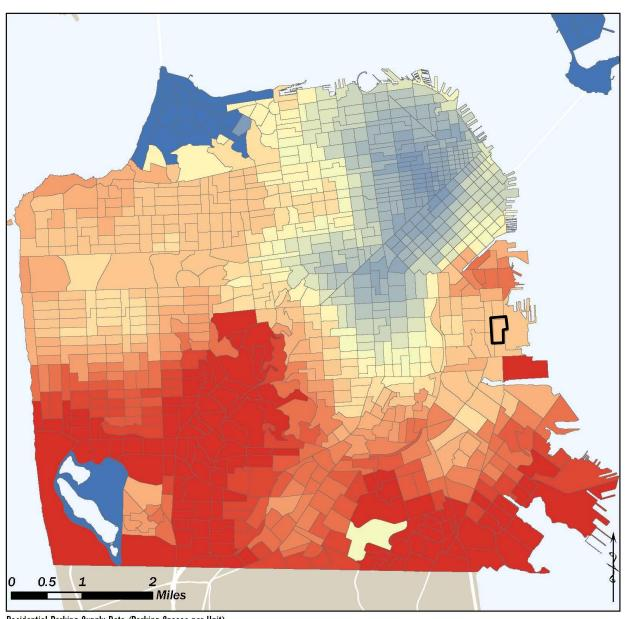
Target 14 Points

Code Compliance/ -Bicycle Parking (1 point)

Location -Parking Unbundling (2 points)

Note: represents TDM measures the Project Sponsor could select.

Neighborhood Parking Rate - Residential






Meet Neighborhood Parking Rate = 1 Point

Every 10% below Neighborhood Parking Rate = 1+ points

11 total points available

Neighborhood Parking Rate = 0.6 per unit





Dwelling Units 44

of Parking Spaces 12

Target 14 Points

Code Compliance/ -Bicycle Parking (1 point)

Location -Parking Unbundling (2 points)

Parking Supply -Neighborhood Parking Rate 0.6 per unit

-Project Parking Rate 0.3 per unit

(6 points)

Note: represents TDM measures the Project Sponsor could select.



Dwelling Units 44

of Parking Spaces 14

Target 14 Points

Code Compliance/ -Bicycle Parking (1 point)

Location -Parking Unbundling (2 points)

Parking Supply -Neighborhood Parking Rate 0.6 per unit

-Project Parking Rate 0.3 per unit

(6 points)

Additional Measures -Multimodal Wayfinding Signage (1 point)

-Car-Share Parking (2 points)

-Family TDM – Amenities (2 points)

Note: represents TDM measures the Project Sponsor could select.



Dwelling Units	44	44
# of Parking Spaces	12	33
Target	14 Points	14 + 2 = 16 Points
Code Compliance/ Location	-Bicycle Parking (1 point) -Parking Unbundling (2 points)	-Additional Bicycle Parking (4 points)-Parking Unbundling (2 points)
Parking Supply	-Neighborhood Parking Rate 0.6 per unit-Project Parking Rate 0.3 per unit(6 points)	-Neighborhood Parking Rate 0.6 per unit-Project Parking Rate 0.75 per unit(0 points)
Additional Measures	-Multimodal Wayfinding Signage (1 point) -Car-Share Parking (2 points) -Family TDM – Amenities (2 points)	 -Multimodal Wayfinding Signage (1 point) -Additional Car-Share Parking (4 points) -Additional Family TDM (4 points) -On-site Affordable Housing (1 point)

Note: represents measures the Project Sponsor could select.

How will this work?



1.



Sponsor goes online, selects measures, submits measures with application

2.



City staff reviews; recommends measures as conditions of approval

How will this work?



1.



Sponsor goes online, selects measures, submits measures with application

3.



Planning Commission approves; building permits issued

2.



City staff reviews; recommends measures as conditions of approval



TDM Ordinance Basics

Target

Aimed at reducing Vehicle Miles Traveled (VMT)

Menu of Options

Project sponsor chooses the best fit for each project and neighborhood to reach targets

Implementation Strategy

Measure and enforce progress to ensure targets are achieved







How will this work?



1.



Sponsor goes online, selects measures, submits measures with application

3.



Planning Commission approves; building permits issued

2.



City staff reviews; recommends measures as conditions of approval 4.



Preoccupancy
compliance;
on-going
compliance
documentation

Outreach and Next Steps



Completed & Future

- Community Advisory Committees
- Development community
- Transportation advocates
- Boards and Commissions (MTA, SFCTA, Environment)
- Open House (5/18)

Legislative Process

- Planning Commission Initiation Hearing April 28th
- Planning Commission Adoption Hearing July 7th
- Board of Supervisor Hearings to follow

THANK YOU

TRANSPORTATION SUSTAINABILITY PROGRAM



Keeping people moving as our city grows

Website: http://tsp.sfplanning.org
Email: TSP@sfgov.org









