

# Wiggle Neighborhood Green Corridor

SFMTA Board of Directors Meeting November 17, 2015

#### "Wiggle" Route in Context



## San Francisco Bicycle Network



## The Wiggle Today



#### **Project Goals**

- SFPUC: Reduce the amount of stormwater going into the combined sewer system
- SFMTA: Improve conditions for people who walk, bike and live along the Wiggle
  - Ensure that pedestrians feel safe crossing the street
  - Minimize congestion from motor vehicles
  - Encourage slow, safe speeds from all roadway users

#### **Project Timeline**

- Planning & Outreach May 2013 to Jan 2014
- Environmental Review Feb 2014 to Oct 2015
- Detailed Design (on-going) Summer to Fall 2015
- Legislation (current phase) Fall 2015
- Bid/Award/Construction (estimated) 2016 to 2017

#### **Community Outreach**

- 4 Community Meetings
- Over 20 smaller meetings with stakeholder groups
- Ongoing communication through email, neighborhood groups, etc
- Public Hearing in April, 2015

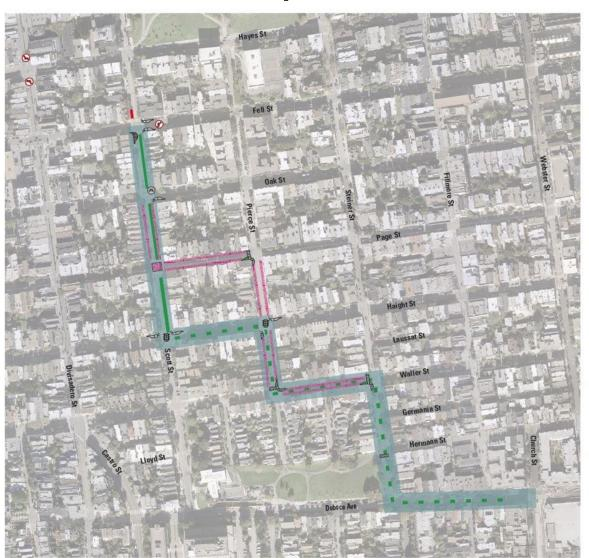


#### **Proposed Elements**

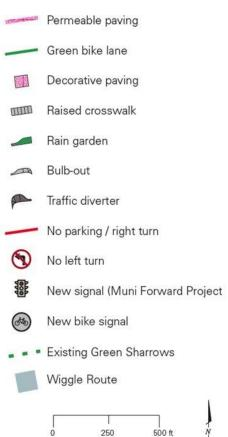
- Traffic Diverter
- Bulb-Outs (curb extensions)
- Rain Gardens
- Permeable Paving
- Raised Crosswalks



## **Proposed Elements**



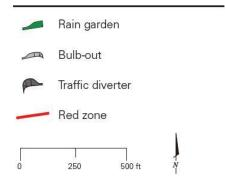
#### Wiggle Neighborhood Green Corridor



### Measures for Approval: Bulbs

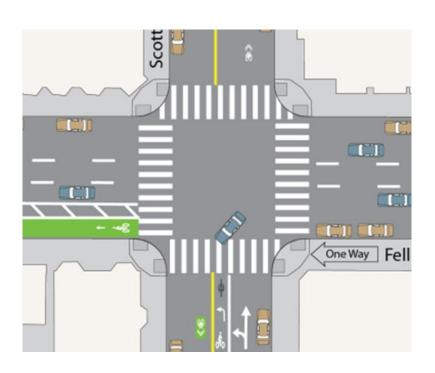


#### Wiggle Neighborhood Green Corridor

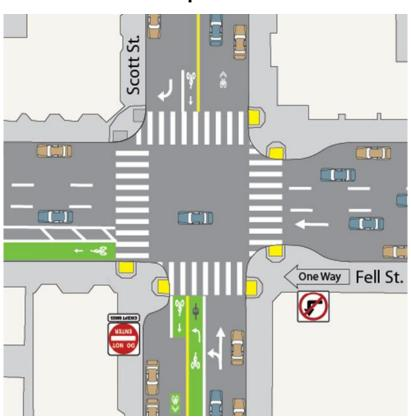


#### Measures for Approval: Traffic Diversion

#### Existing



#### Proposed



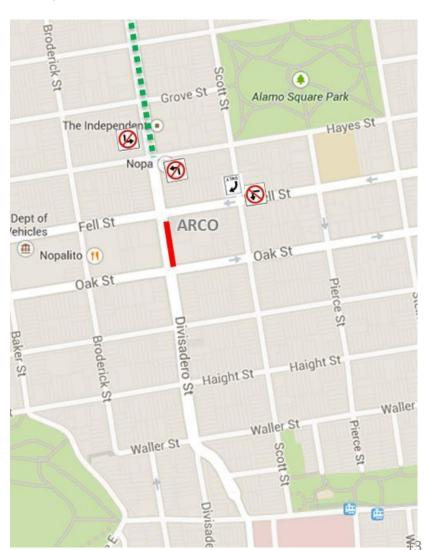
## Measures for Approval: Divisadero Improvements

- Traffic signals coordinated –
- Left turns prohibited –
- Peak Hour No Stopping –



#### Response to Key Concerns

- Parking
- Spillover Traffic
- Accessing Lower Haight



#### Early Implementation

- Paint Scott St. Bike Lane Green
- Divisadero Turn and Parking Restrictions
- Painted Safety Zones
- Divisadero Signal Progression



#### Thank You

