

Folsom Streetscape Project (2nd Street to Steuart)

San Francisco Municipal Transportation Agency Board
Policy and Governance
June 20, 2014
One South Van Ness Ave, 7th Floor

Folsom Street and the Transit Center Area

- Introduction of Interdepartmental Team
- General Background
- Transbay Redevelopment Plan and Transit Center District Plan
- Folsom Street Proposal (2nd St to Steuart)
- Next steps

General Background

- Embarcadero Freeway torn down after 1989
 Loma Prieta Earthquake
- State transfers parcels along Folsom St and nearby streets to SF
- Area becomes Transbay Redevelopment
 - Project Area in 2005
- Folsom and the parcels on its northside a focus of the project.

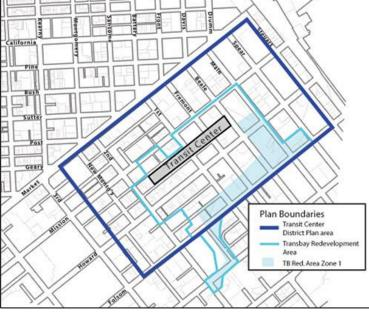


General Background

- Planning Commission certifies and adopts
 Transit Center District EIR and Plan in 2012
- EIR and Plan complement and are consistent with the Transbay Redevelopment Plan



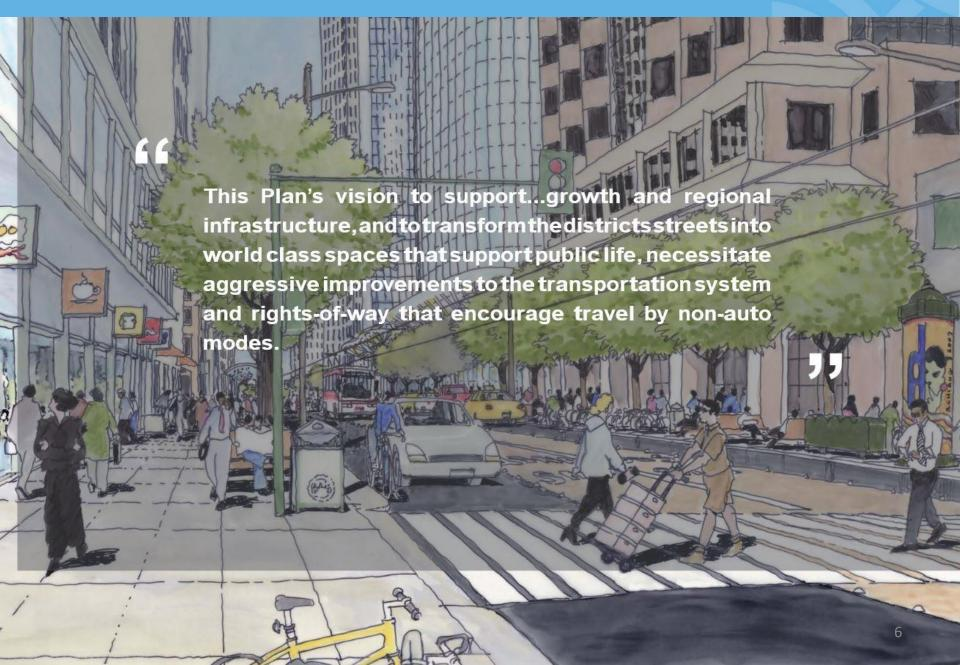
Both plans include new and denser developments, along with enhanced streetscape designs.



Transbay Redevelopment Plan and Transit Center District Plan

- Plans increase density of residential and office development
- Concurrently, travel lanes are repurposed to widened sidewalks, enhanced bikeways, and improved transit access
- Increased development, fewer travel lanes, and expected traffic growth put most intersections at Level of Service F by 2030
- EIR for Transit Center District Plan clears LOS F for 49 out of 62 intersections

Transit Center District Plan



Folsom Street Proposal (2nd St to Steuart)

Reduce Capacity

Convert to two-way traffic

LEGEND

Streetscape project:

- Wider sidewalks + bulb outs + trees
- Enhanced parking separated bikeways
- Two-way traffic and fewer travel lanes



BART

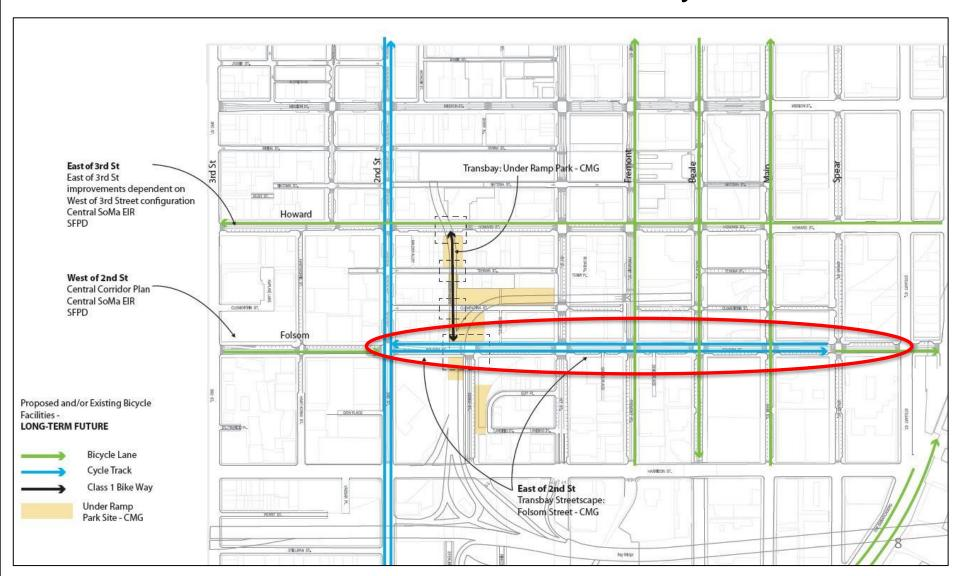
Reduce

orthbound

TRANSIT CENTER DISTRICT PLAN Figure 3a Public Realm Plan Roadway Network Changes

Folsom Street Proposal (2nd St to Steuart)

In context of Transit Center bikeway network



Next Steps

- 2014: Complete design and legislate
- 2015: Complete construction drawings and advertise
- 2015/16: Begin construction (2nd Street Streetscape
- Project also begins construction)
- 2017/18: Transit Terminal Opens, Temporary Terminal near Folsom is closed, Folsom moves to 2018 striping design
- **2018+:** Central SoMa project for Folsom and Howard west of 2nd Street yields either one-way or two-way recommendation, streets are redesigned, and Folsom is adjusted accordingly

Next Steps

Are there any questions or concerns about the Folsom design or the overall area plans for the Transit Center District?

Do you suggest a presentation or memo with information for the full Board in July/Aug, or should staff go the full Board when legislation is ready in early Fall?