Biking and Rolling Plan

DRAFT NOVEMBER 2024





Timeline







What is the Biking and Rolling Plan?

The Biking and Rolling Plan envisions a citywide infrastructure connecting communities across San Francisco, making it easy to travel to school, work, shops and parks via bike, skateboard, motorized scooter, and other lowspeed wheeled devices.

> A strong biking and rolling network supports a safe and well-connected city and aligns with the goals of SFMTA's Transit First Policy, Vision Zero Policy, the City's Climate Action Plan and goal that 80% of trips are made on low-carbon modes by 2030, and others.

Plan Goals



Goal 1

Goal 3

Putting People First

Make biking and rolling safe to increase fairness and lower harm, especially for those who experience greater risk on the street, including people with disabilities, Indigenous, Black, and Brown people, seniors, and youth.

Setting a Northstar

Goal 2

Goal 4

As an essential choice for people in San Francisco, the city must plan for a complete, well-connected, and safe biking and rolling network for people on low-speed human or electric-powered devices. This Northstar network is defined as All Ages and Abilities bikeway facilities within a quarter mile of all San Franciscans prioritizing access to schools and connecting residential areas to open spaces, job centers, transit hubs, and commercial districts.

Serving Local Needs

Design active transportation to serve local needs while being mindful of vulnerable communities, neighborhoods experiencing or at risk of displacement or gentrification, small business needs, transit corridors, space constraints, and implementation disruption.

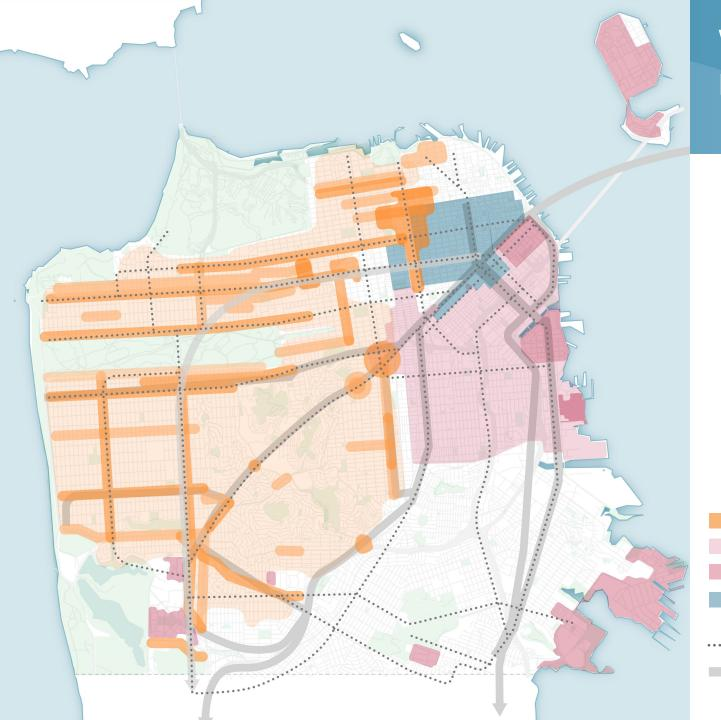
Delivering the plan

Be accountable to communities and deliver the Northstar network by stewarding the plan as a living document and delivering it in stages, recognizing that the City needs to expand resources, recognize community readiness, and manage unique technical challenges. Start with projects that have high network value defined by: higher harm repair, network gap closure, and community agreement and lower risk, cost, and technical difficulty.

Goal 5

Resourcing People

Provide programs, resources and assets that invite and support people, especially youth and low-income residents and workers, to use the network, such as safe device parking, education programs, travel choice incentives, and pilots to support emerging systems that meet plan goals.



Why do we need a plan?



We're planning ahead SF Housing Plan anticipates 82,000 units across the city over 8 years

Transit, Walking, Driving, Biking & Rolling transportation system that delivers Safety, Comfort, Choice

Proposed rezoning areas
Previously rezoned areas
Recent large developments
Core multi-family areas

Five-minute transit networkBART and Subway



Who the Plan is For

A safe and well-connected biking and rolling network serves all San Franciscans. In keeping with the core principles of equity and inclusion, the plan emphasizes certain audiences to ensure full engagement.



Equity Priority Communities

Equity priority communities are census tracts with a higher concentration of under-served populations, including households with low-income and people of color.



Local Communities

San Francisco communities have historically rooted themselves in neighborhood centers for goods, services, and activities that reinforce identity and connection. The Biking and Rolling Plan seeks to meet their specific needs by focusing on local trips and addressing accessibility to the providers of such amenities.



Creating safe and reliable pathways to local schools and providing programs for families and caregivers to keep children safe is a primary goal for the plan.





People with Disabilities


Biking and rolling provides support for San Francisco's aging population and people with disabilities who need more options for safe transportation.

Who are our partners?

Neighborhoods where we first need to repair harm from the past

Commitment to deep engagement and strong agency

Community Action Plans





Chinatown Community Development Center Chinatown TRIP CYC – Bayview CYC – **Richmond Family Connections Center** SOMCAN We are OMI **OMI Cultural Participation Project Excelsior Collaborative Excelsior District Improvement Association New Mission Terrance Improvement** Association **Glen Park Association Bayview Hill Neighborhood Association Southeast Community Facility Commission BMAGIC** SF Council of District Merchants **Tenderloin Neighborhood Development** Corporation **Potrero Boosters Dogpatch Neighborhood Association East Cut Community Benefit District Financial District CBD**

SF Bike Bus KidSafe SF **SF Parks Alliance Outer Sunset Neighbors Senior Power** Lighthouse for the Blind **Mission Merchants Association NorCal Pedal Gang Skating on Native Land Common Roots** Lower Polk CBD **Lower Polk Neighbors Discover Polk Barbary Coast Neighborhood Association Telegraph Hill Dwellers North Beach Neighbors North Beach Business Association Northern Neighbors Richmond Families** University of California, San Francisco North of Panhandle Neighborhood Association

Duboce Triangle Neighborhood Association Golden Gate Restaurant Association Transgender District SF African American Arts & Cultural District **Bay Area Outreach and Recreation Program Mission YMCA Bayview YMCA Grattan Elementary School Flynn Elementary School Tenderloin Community School Outer Sunset Farmer's Market Castro Farmer's Market** Fort Mason Farmer's Market Earth Day SF SF Youth Commission **Bring Your Own Big Wheel Central City SRO Citywide CBD Alliance** Small Business Commission SFMTA Small Business Working Group

Just some of whom we have met with...



and Rolling oad! Participating or creating over 26

CE 250 50 60 60

Community partners hosted 12 vorkshops in thei neighborhoods







Bike and Roll Weeks and Bike to Wherever Days were robust events where school groups, caregivers, and advocates Focused conversation on schoo





Biking and Rolling Plan was originally called the Active Communities Plan, but we heard the from community that they weren't clear on what





How is this plan different?





The Biking and Rolling Plan shifts the paradigm, centering ownership of the process in the hands of local communities and populations

Biking and rolling today

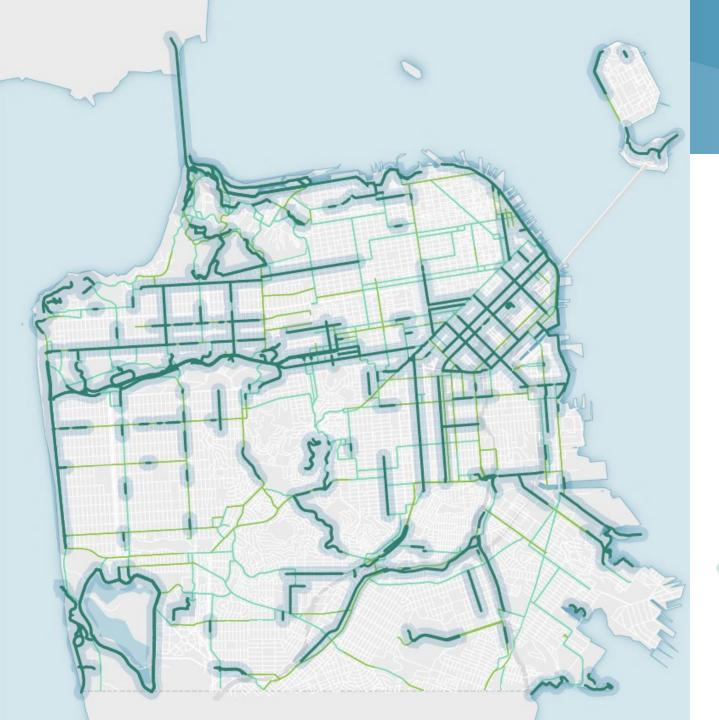




29% of people in SF bike or roll every week

> Quick-builds increased bicycle trips by 27%

- Quick-build, protected, and car-free facilities added since 2010
- Existing sharrows and painted lanes 11







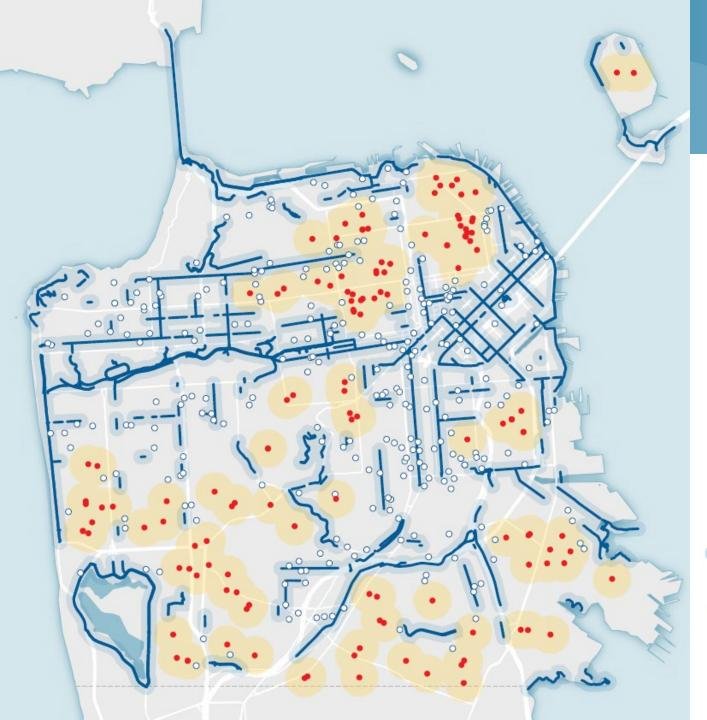
All Ages and Abilities Facilities Network



All-ages and abilities network

Class I, Class IV, and Slow Streets Class II with BCI > 80 Class III with traffic calming and BCI > 80

- Class II facilities
- Class III facilities



School Access



Over half of public K-12 schools are further than a ¼ mile from a bikeway designed for All Ages and Abilities

 All-ages and abilities network

- Schools not near all-ages and abilities network
- Schools near all-ages and abilities network



Missing Connectivity



A truly connected network is more than just having bike lanes and paths – it requires facilities that form a coherent system where people of all ages and abilities can safely travel from their starting point to their destination

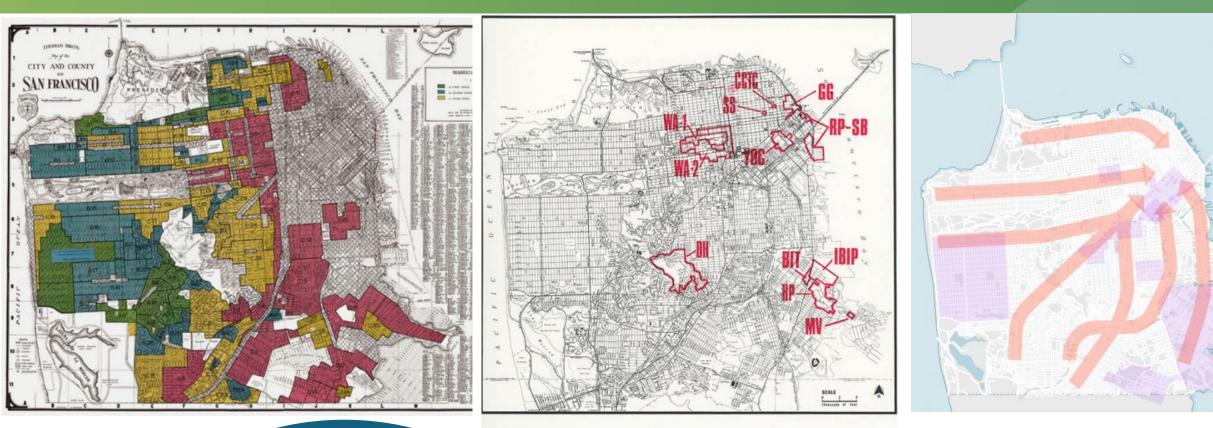
All-ages and abilities network

Class I, Class IV, and Slow Streets Class II with BCI > 80 Class III with traffic calming and BCI > 80

Major gaps between the network

Acknowledging Past Harms





Redlining Map

Often underserved by transit and lacking community-oriented connectivity, residents of lower-income neighborhoods were forced to adapt their daily lives around automobile use

SAN FRANCISCO REDEVELOPMENT AREAS

Downtown Oriented Connectivity

How does the plan work for all transportation modes



A successful transportation network must work to harmoniously integrate all modes of travel

The Plan aims to strengthen the relationship between public transit and biking/rolling infrastructure through improved integration



Muni Metro and Rapid lines

lines

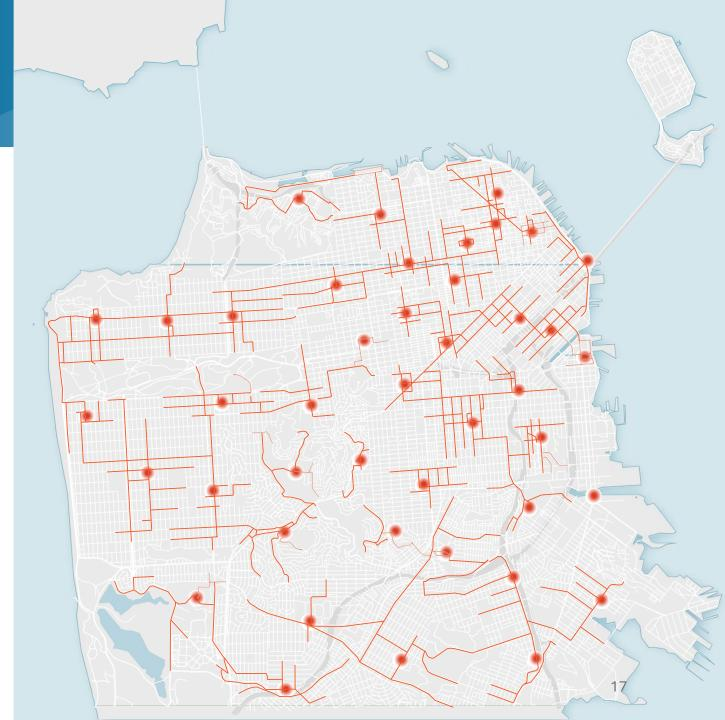
Muni lines

Lower frequency Muni

How do first responders get around

Working with our Fire Department partners, we will look for options that increase traffic safety on our streets while maintaining emergency response capabilities





Business Focus

San Francisco recognizes that small businesses are an integral part of the city's legacy, culture, and vibrancy

The plan is responsive to small business needs by providing certainty and clarity of where and when biking and rolling infrastructure will be implemented







Accountability





Clear reporting on metrics and subjects defined in the policies of the plan





The Draft Plan



50



Goal 1 Putting people first





Make biking and rolling safe to **increase fairness** and **lower harm**, especially for those who experience greater risk on the street, **including people with disabilities**, **Indigenous**, **Black**, **and Brown people**, **seniors**, **and youth**.



Community Action Plans



Transportation priorities Policy, program and infrastructure recommendations













Goal 2 Setting a Northstar



As an essential choice for people in San Francisco, the city must plan for **a complete**, **well-connected**, **and safe** biking and rolling network for people on low-speed human or electric-powered devices.

This Northstar network is defined as All Ages and Abilities bikeway facilities within a quarter mile of all San Franciscans

prioritizing access to schools and connecting residential areas to open spaces, job centers, transit hubs, and commercial districts.





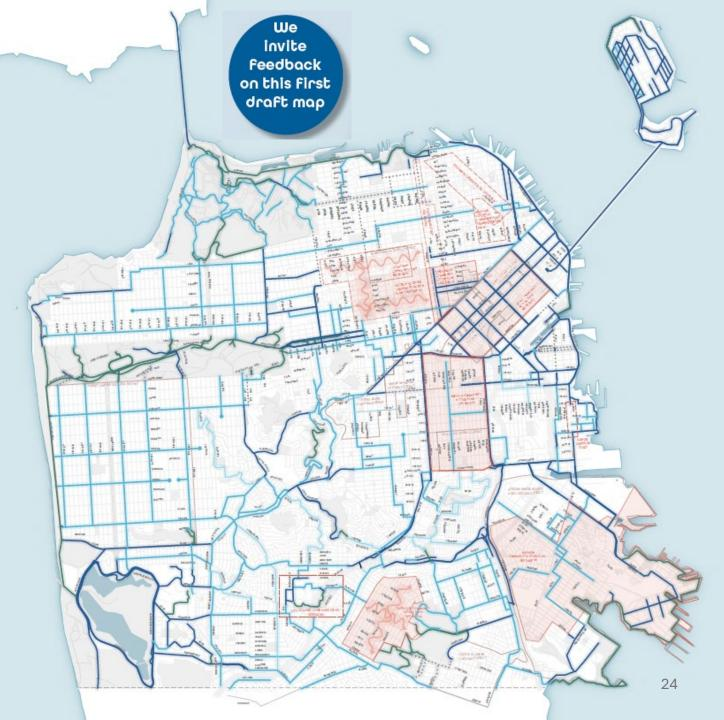
Northstar Network

The Northstar helps us ensure that each project we build adds up to a whole network

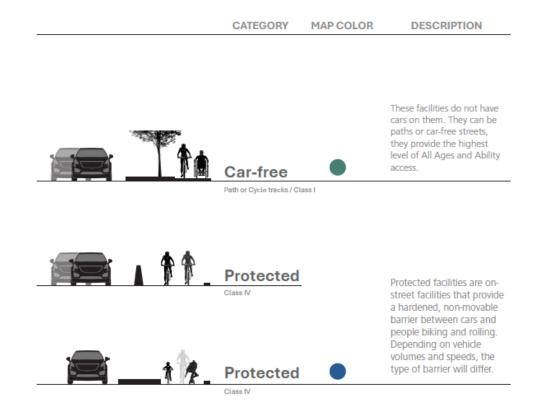
> Work with Communities to build key connections and gap closures



Undecided
 Destination (school, park, etc.)
 Future Connection (with community plan process)
 Future Plan / Study



Bikeway types – Separated from Cars and Transit



Separated facilities are best exemplified by San Francisco's quick-build program, typically painted buffers with flexible posts and frequently including parking protection between moving vehicles and people biking and rolling.



Car-free JFK Promenade MLK Jr. Avenue

Protected



San Jose Avenue

Folsom Street



11th Street

Separated





3rd Street

25

CATEGORY MAP COLOR DESCRIPTION

Shared Level Slow Streets

"Neighborways" and "Bicycle Boulevards." Slow Streets with somewhat higher motor vehicle speed + volume thresholds and lower infrastructure investment. For example, Ortega St would get added traffic calming to support safe access to the several schools in this corridor. An All-Ages-and-Abilities facility.

Traffic-calmed streets that manage motor vehicle speed not volume. Corridors like Corbett are the mostlevel route for cyclists, but also the only available route for transit and neighborhood car and emergency

accommodating local car traffic. An All-

Ages-and-Abilities facility.

Slow Streets that meet low motor vehicle speed + volume thresholds. Corridors like Page Slow Street would be further refined with permanent greening, stormwater mitigation, community art, and other infrastructure to meet thresholds while still


Shared Level II

Neighborways

Level III



Traffic-Calmed



vehicle access.

Shared Level III







Washington Boulevard

Channing Street, Berkeley

Doyle Street, Emeryville



Class II

Goal 3 Serving local needs first





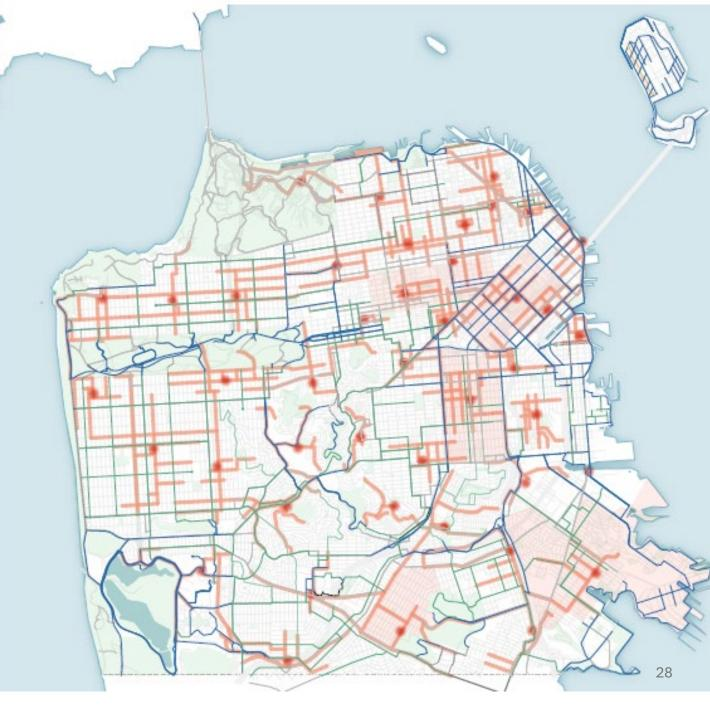
Design active transportation to serve local needs first that is mindful of vulnerable community needs and intentional in implementation, especially in neighborhoods that have experienced displacement or are at risk of gentrification, with small businesses experiencing economic stress, along major transit corridors, and where many needs occupy a constrained space.





SFFD Stations and Key Routes

The Northstar is designed to not impact high usage areas for the SF Fire Department



Local Transit Access

The Northstar uses alternative bikeway locations to not delay or stress transit service



Goal 4 Delivering the Plan



Be accountable to communities and deliver the north star network by stewarding the plan as a living document and delivering it in stages, recognizing that the City needs to substantially expand resources, be responsive to community readiness, and manage unique technical challenges.

Start with projects that have high network value defined by: higher harm repair, network gap closure, and community agreement and lower risk, cost, and technical difficulty.



Constraints





Resource Constraints Community Readiness Technical Constraints Funding Project timing and prioritization will be dynamic, allowing for both opportunistic decision-making and long-term engagement

> Maintaining trust and starting a project when there is community readiness will substantially reduce staff time and project costs

Goal 5 Resourcing People





Provide programs, resources and assets that invite and support people, especially youth and low-income residents and workers, to use the network, such as safe device parking, education programs, travel choice incentives, and pilots to support emerging systems from the plan.

Programs



Affordability and Access

Lending and Sharing Adaptive Bikeshare Scootershare Bikeshare Community Bike Shops

Reducing the Cost E-Bike Rebates and Leasing



ebike Delivery Support Partnering with SF Environment

Business Incentives and Benefits Partnering with the Office of Workforce and Development





Education and Encouragement

Mobility Education Safe Driving Program Adult Bicycle Education Scooter Safety Program

School Safety Programs In-School Bike Education Safe Routes to School

Events and Event Support Sunday Streets Tourist Bike/Roll Support Program Bicycle/Rolling Event Access Education and Outreach 33

Next Steps

We will continue to engage communities and the public as we develop a work plan towards the Northstar Network.