## SFMTA - TASC SUMMARY SHEET

| PreStaff_Date: 8/13/2024  | Public Hearing                | Consent         | No objections:                            |
|---|-------------------------------|-----------------|---|
| Requested_by: SFMTA   | X Public Hearing I            | Regular         | Item Held:                                |
| Handled: Edgar Orozco   | Informational / 0             | Other           | Other:                                    |
| Section Head : CL/MV//  | PH - Regular                  |                 |   |
| Location: Church Street between   | 30th Street and Clippe        | er Street       |   |
| Subject: J Church Stop Optimiza   | ation & Stop Sign Insta       | llation         |   |
| PROPOSAL / REQUEST: Please see next page for legislative  | ve details.                   |                 |   |
| BACKGROUND INFORMATION / CC<br>*As part of the J Church Muni Forward Pi   | roject, this proposal seek    |                 |   |
| *By consolidating the four existing transit schedule variability along the corridor. At neighborhood.                                 | t stops into three stops, M   | luni will be al | ble to reduce travel times and            |
| *Based on the most recently available five<br>seven reported collisions at 28th and Chu<br>that occurred at the intersection on Augus | urch. Additionally, the pro   | ject team wa    | as made aware of another collision        |
| *The project team has been in contact wi  | ith the district supervisor i | regarding thi   | s proposal.                               |
| HEARING NOTIFICATION AND PR   | ROCESSING NOTES:              |                 | IMENTAL CLEARANCE BY: TA Attached Pending |
| CHECK IF PREPARING SEPARATE   | SFMTA BOARD CAL               | ENDAR IT        | EM FOR PROPOSAL:                          |

| FST | ΔRI       | ISH   | - STO | PS | IGN     |
|-----|-----------|-------|-------|----|---------|
| -01 | $\neg$ ບL | .1011 | - 010 |    | I O I V |

Church Street, northbound and southbound, at 28th Street

**ESTABLISH - RED ZONE** 

Church Street, west side, from 28th Street to 20 feet northerly

**ESTABLISH - TRANSIT STOP** 

Church Street, northbound and southbound, at 26th Street

Church Street, northbound and southbound, at 28th Street

**RESCIND - TRANSIT STOP** 

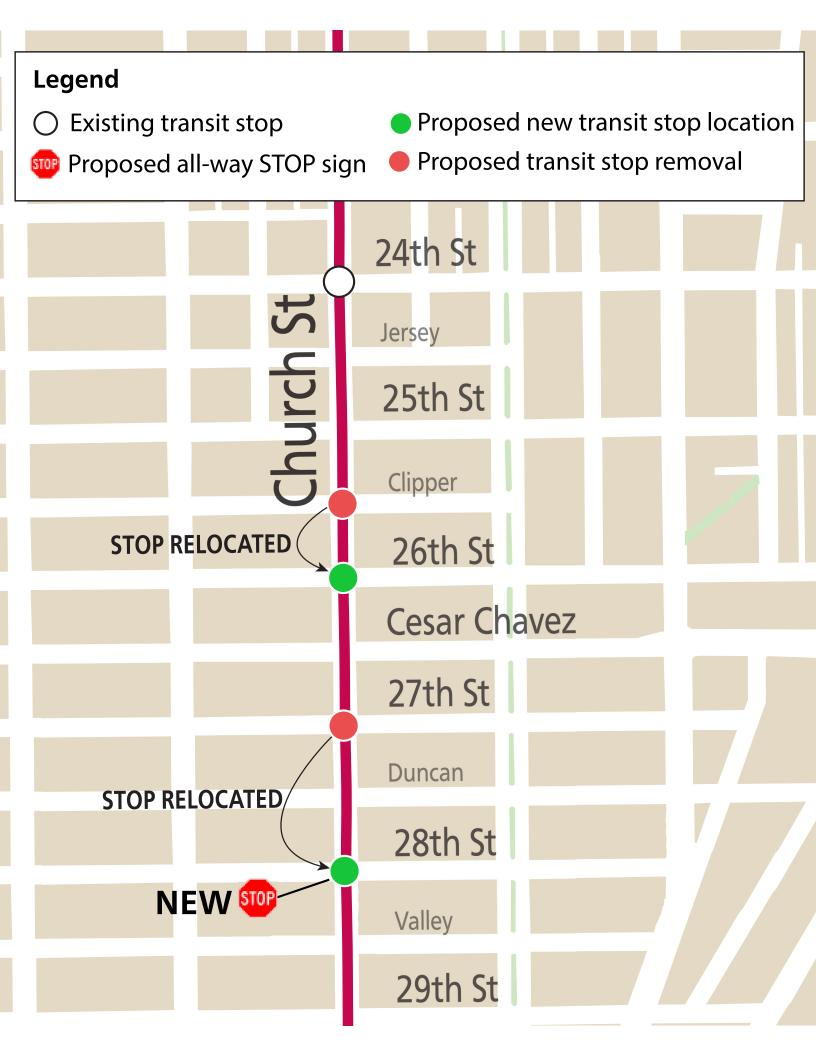
Church Street, northbound and southbound, at Clipper Street

Church Street, northbound and southbound, at 27th Street

(Supervisor District 8)

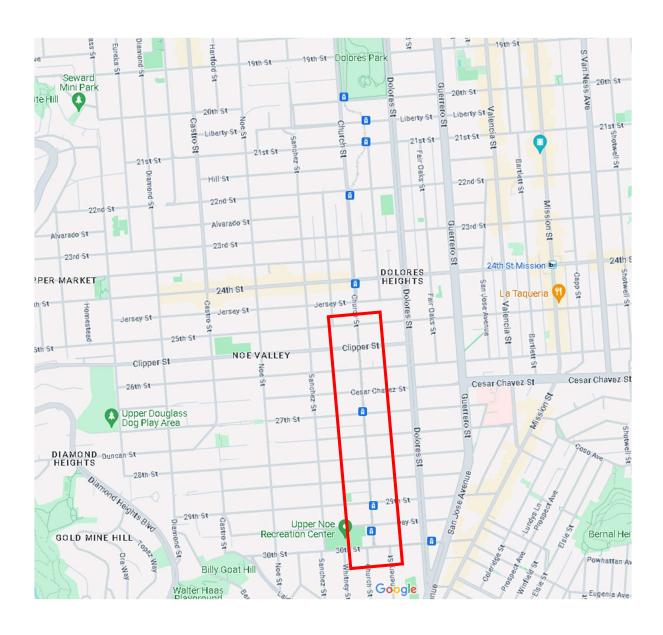
Proposal to optimize J-Church stops on Church St. between 30th and Clipper Streets as well as to implement an all-way STOP at Church St. and 28th St.

Edgar Orozco (edgar.orozco@sfmta.com)

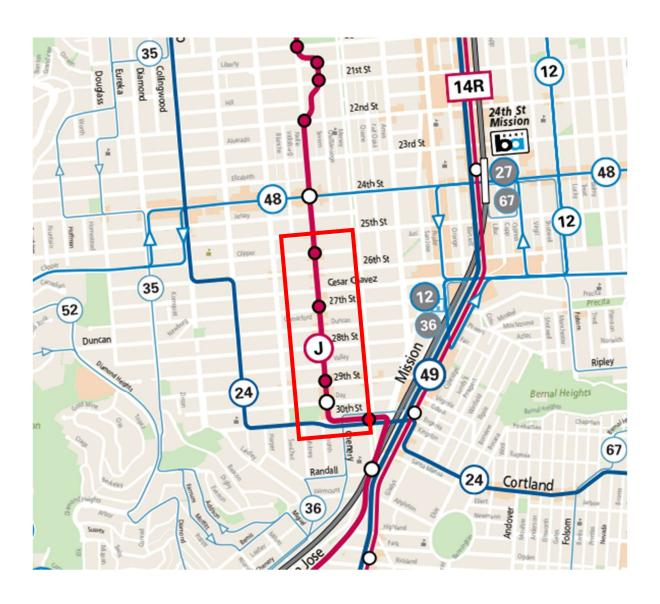


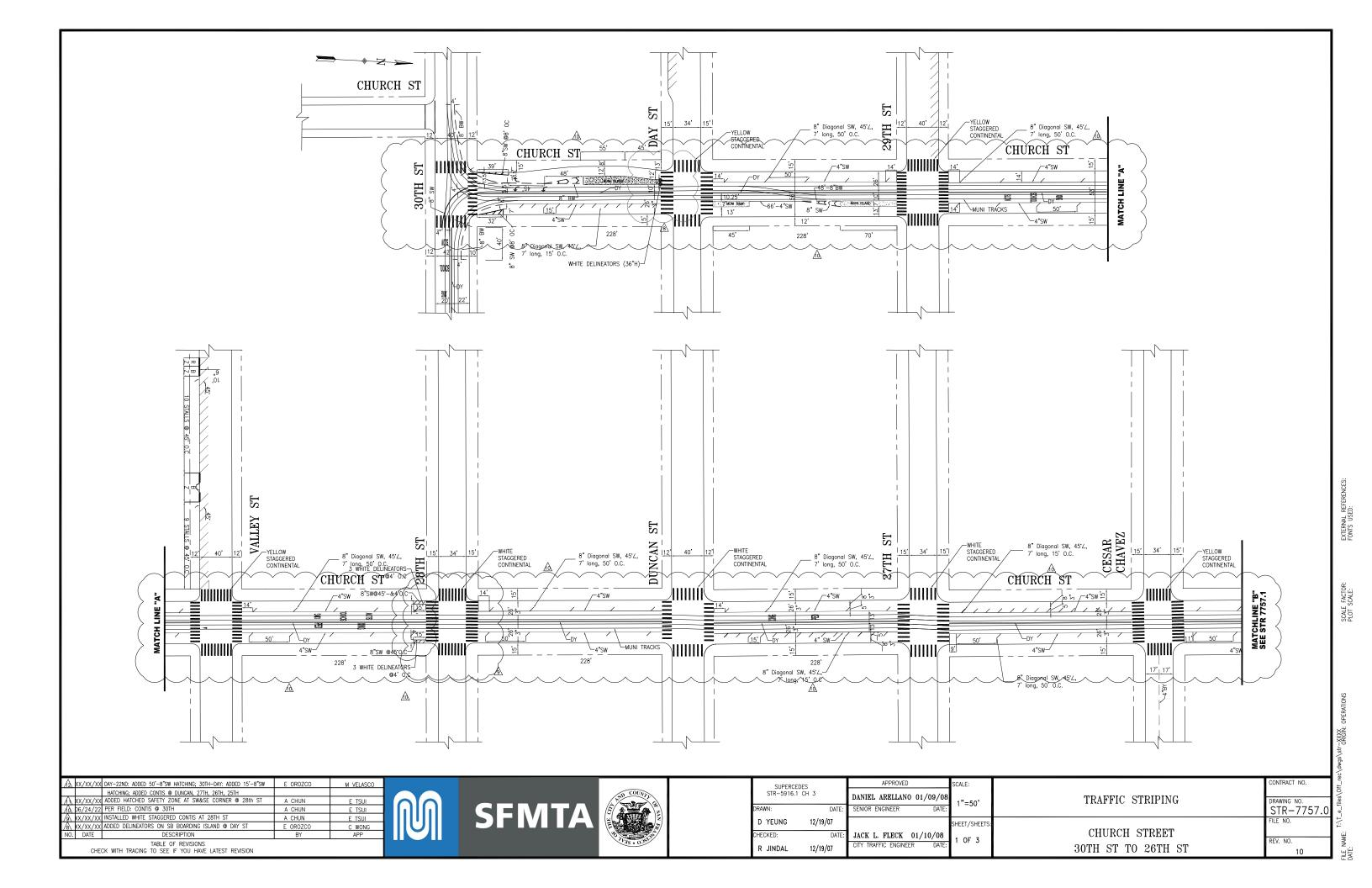
#### **Close-Up View of Project Area**

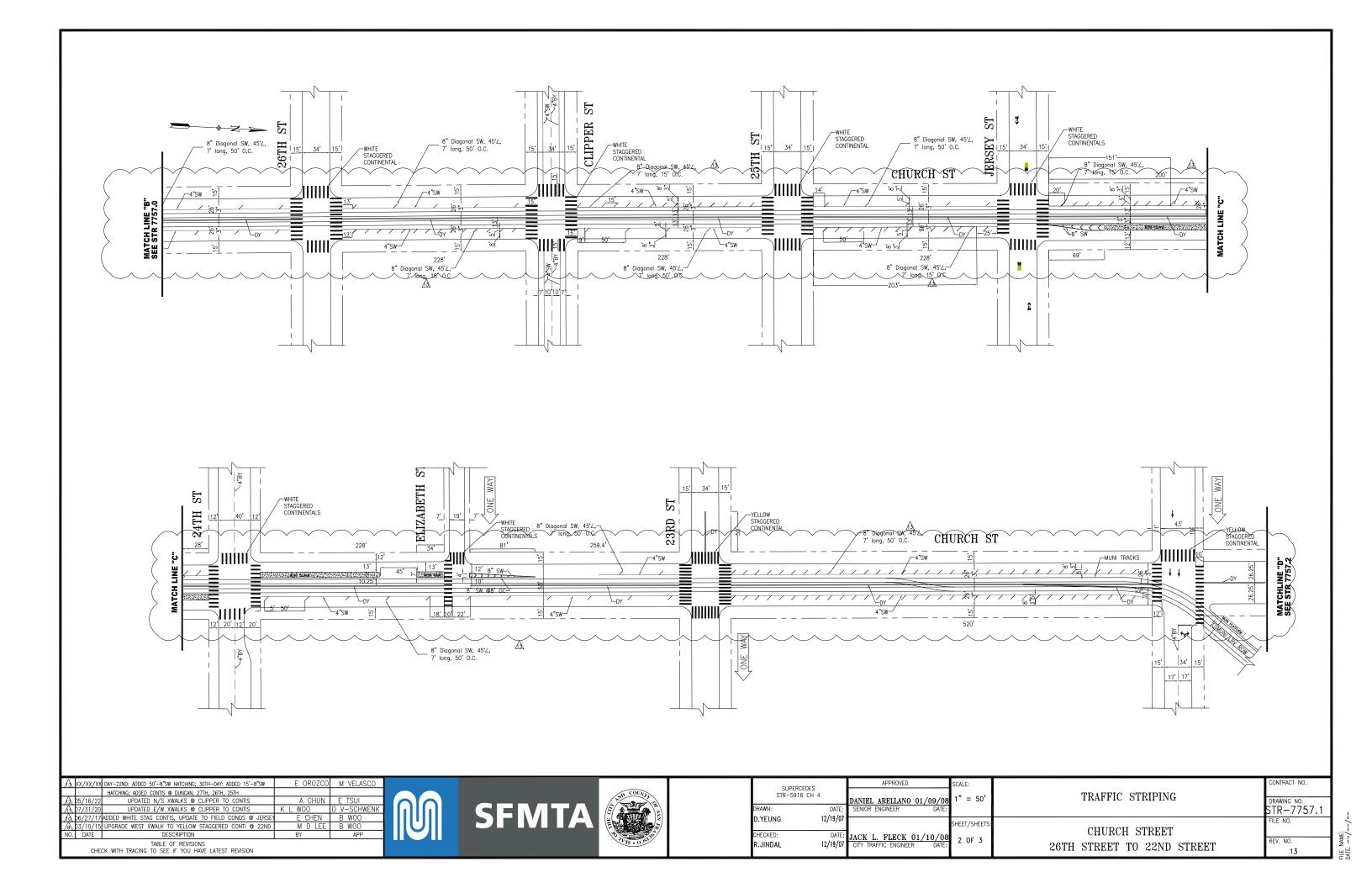










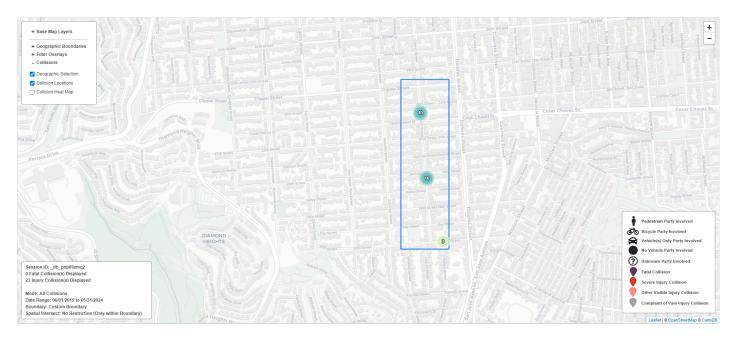


Geographic Extent: Custom Boundary Spatial Intersect: No Restriction (Only within Boundary)

Data Range: 06/01/2019 to 05/31/2024

Pull Date: 7/25/2024

### **Geographic Extent**



Geographic Extent: Custom Boundary

Spatial Intersect: No Restriction (Only within Boundary)

Data Range: 06/01/2019 to 05/31/2024

Pull Date: 7/25/2024

### Collision/Party/Victim Table Showing 1 to 23 of 23 entries

Count of Fatal Collisions: 0

Count of Non-Fatal Injury Collisions: 23 Total Count of Fatal/Non-Fatal Injury Collisions: 23

| Case ID   | Collision<br>Date | Collision<br>Time | Day of<br>Week | Primary<br>Road       | Secondary<br>Road     | Distance | Direction     | Party 1<br>Type | Party 1<br>Direction<br>of Travel | Party 1<br>Movement<br>Preceeding<br>Crash | Party 2<br>Type | Party 2<br>Direction<br>of Travel | Party 2<br>Movement<br>Preceeding<br>Crash | Vehicle<br>Code<br>Violation | Highest<br>Degree of<br>Injury   | Type of<br>Collision   | Motor<br>Vehicle<br>Involved<br>With | Hit<br>and<br>Run | Road<br>Surface | Road<br>Condition                            | Lighting |
|-----------|-------------------|-------------------|----------------|-----------------------|-----------------------|----------|---------------|-----------------|-----------------------------------|--|-----------------|-----------------------------------|--|------------------------------|----------------------------------|------------------------|--------------------------------------|-------------------|-----------------|--|----------|
| 240287735 | 05/07/2024        | 16:05             | Tuesday        | CHURCH<br>ST          | VALLEY<br>ST          | 0        | Not<br>Stated | Driver          | South                             | Making<br>Left Turn                        | Driver          | North                             | Proceeding<br>Straight                     | CVC<br>21801(a)              | Injury<br>(Complaint<br>of Pain) | Broadside              | Other<br>Motor<br>Vehicle            | Felony            | Dry             | No<br>Unusual<br>Condition/<br>Not<br>Stated | Daylight |
| 240229981 | 04/12/2024        | 14:45             | Friday         | CLIPPER<br>ST         | CHURCH<br>ST          | 0        | Not<br>Stated | Driver          | West                              | Proceeding<br>Straight                     | Pedestrian      | North                             | Proceeding<br>Straight                     | CVC<br>21950(a)              | Injury<br>(Complaint<br>of Pain) | Vehicle/<br>Pedestrian | Pedestrian                           | No                | Dry             | No<br>Unusual<br>Condition/<br>Not<br>Stated | Daylight |
| 240011142 | 01/05/2024        | 15:25             | Friday         | CLIPPER<br>ST         | CHURCH<br>ST          | 0        | Not<br>Stated | Driver          | South                             | Making<br>Right Turn                       | Driver          | East                              | Proceeding<br>Straight                     | CVC<br>22450(a)              | Injury<br>(Complaint<br>of Pain) | Broadside              | Other<br>Motor<br>Vehicle            | No                | Dry             | No<br>Unusual<br>Condition/<br>Not<br>Stated | Daylight |
| 230861286 | 12/08/2023        | 10:26             | Friday         | CHURCH<br>ST          | CESAR<br>CHAVEZ<br>ST | 0        | Not<br>Stated | Bicyclist       | North                             | Proceeding<br>Straight                     | Driver          | East                              | Making<br>Left Turn                        | CVC<br>22450(a)              | Injury<br>(Other<br>Visible)     | Broadside              | Bicycle                              | No                | Dry             | No<br>Unusual<br>Condition/<br>Not<br>Stated | Daylight |
| 230840832 | 11/29/2023        | 11:10             | Wednesday      | CHURCH<br>ST          | VALLEY<br>ST          | 0        | Not<br>Stated | Driver          | East                              | Proceeding<br>Straight                     | Driver          | North                             | Proceeding<br>Straight                     | CVC<br>22450(a)              | Injury<br>(Complaint<br>of Pain) | Broadside              | Other<br>Motor<br>Vehicle            | No                | Dry             | No<br>Unusual<br>Condition/<br>Not<br>Stated | Daylight |
| 230563341 | 08/10/2023        | 08:50             | Thursday       | 30TH ST               | CHENERY<br>ST         | 0        | Not<br>Stated | Driver          | East                              | Making<br>Right Turn                       | Driver          | East                              | Proceeding<br>Straight                     | CVC<br>22450(a)              | Injury<br>(Other<br>Visible)     | Broadside              | Other<br>Motor<br>Vehicle            | No                | Dry             | No<br>Unusual<br>Condition/<br>Not<br>Stated | Daylight |
| 230082686 | 02/03/2023        | 16:21             | Friday         | CESAR<br>CHAVEZ<br>ST | CHURCH<br>ST          | 188      | West          | Bicyclist       | East                              | Proceeding<br>Straight                     |                 |                                   |  | CVC<br>22350                 | Injury<br>(Other<br>Visible)     | Overturned             | Non-<br>Collision                    | No                | Dry             | No<br>Unusual<br>Condition/<br>Not<br>Stated | Daylight |
| 220310867 | 05/12/2022        | 15:08             | Thursday       | CHURCH<br>ST          | 28TH ST               | 0        | Not<br>Stated | Driver          | West                              | Proceeding<br>Straight                     | Driver          | South                             | Proceeding<br>Straight                     | CVC<br>21800(a)              | Injury<br>(Complaint<br>of Pain) | Broadside              | Other<br>Motor<br>Vehicle            | No                | Not<br>Stated   | No<br>Unusual<br>Condition/<br>Not<br>Stated | Daylight |

Geographic Extent: Custom Boundary Spatial Intersect: No Restriction (Only within Boundary) Data Range: 06/01/2019 to 05/31/2024 Pull Date: 7/25/2024

| Case ID   | Collision<br>Date | Collision<br>Time | Day of<br>Week | Primary<br>Road | Secondary<br>Road     | Distance | Direction     | Party 1<br>Type | Party 1<br>Direction<br>of Travel | Party 1<br>Movement<br>Preceeding<br>Crash | Party 2<br>Type | Party 2<br>Direction<br>of Travel | Party 2<br>Movement<br>Preceeding<br>Crash | Vehicle<br>Code<br>Violation | Highest<br>Degree of<br>Injury   | Type of<br>Collision   | Motor<br>Vehicle<br>Involved<br>With | Hit<br>and<br>Run | Road<br>Surface | Road<br>Condition                            | Lighting                   |
|-----------|-------------------|-------------------|----------------|-----------------|-----------------------|----------|---------------|-----------------|-----------------------------------|--|-----------------|-----------------------------------|--|------------------------------|----------------------------------|------------------------|--------------------------------------|-------------------|-----------------|--|----------------------------|
| 220224973 | 04/06/2022        | 11:15             | Wednesday      | CHURCH<br>ST    | VALLEY<br>ST          | 0        | Not<br>Stated | Driver          | East                              | Proceeding<br>Straight                     | Driver          | North                             | Proceeding<br>Straight                     | CVC<br>21802(a)              | Injury<br>(Complaint<br>of Pain) | Broadside              | Other<br>Motor<br>Vehicle            | No                | Dry             | No<br>Unusual<br>Condition/<br>Not<br>Stated | Daylight                   |
| 220220830 | 04/04/2022        | 20:24             | Monday         | CHURCH<br>ST    | 28TH ST               | 0        | Not<br>Stated | Driver          | South                             | Proceeding<br>Straight                     | Pedestrian      | West                              | Proceeding<br>Straight                     | CVC<br>21950(a)              | Injury<br>(Complaint<br>of Pain) | Vehicle/<br>Pedestrian | Pedestrian                           | No                | Dry             | No<br>Unusual<br>Condition/<br>Not<br>Stated | Dark -<br>Street<br>Lights |
| 220080684 | 02/05/2022        | 09:45             | Saturday       | CHURCH<br>ST    | 28TH ST               | 0        | Not<br>Stated | Driver          | South                             | Making<br>Left Turn                        | Driver          | Not<br>Stated                     | Proceeding<br>Straight                     | CVC<br>21801(a)              | Injury<br>(Complaint<br>of Pain) | Head-On                | Other<br>Motor<br>Vehicle            | No                | Dry             | No<br>Unusual<br>Condition/<br>Not<br>Stated | Daylight                   |
| 210511586 | 08/11/2021        | 16:34             | Wednesday      | CHURCH<br>ST    | 28TH ST               | 0        | Not<br>Stated | Driver          | West                              | Stopped                                    | Driver          | South                             | Proceeding<br>Straight                     | CVC<br>21800(a)              | Injury<br>(Complaint<br>of Pain) | Broadside              | Other<br>Motor<br>Vehicle            | No                | Dry             | No<br>Unusual<br>Condition/<br>Not<br>Stated | Daylight                   |
| 210450906 | 07/16/2021        | 22:44             | Friday         | CHURCH<br>ST    | 26TH ST               | 0        | Not<br>Stated | Driver          | South                             | Proceeding<br>Straight                     | Driver          | West                              | Proceeding<br>Straight                     | CVC<br>22450(a)              | Injury<br>(Complaint<br>of Pain) | Broadside              | Other<br>Motor<br>Vehicle            | No                | Dry             | No<br>Unusual<br>Condition/<br>Not<br>Stated | Dark -<br>Street<br>Lights |
| 210308515 | 05/19/2021        | 17:37             | Wednesday      | CHURCH<br>ST    | 27TH ST               | 22       | South         | Pedestrian      | East                              | Making<br>Left Turn                        | Driver          | South                             | Crossed<br>Into<br>Opposing<br>Lane        | CVC<br>21954(a)              | Injury<br>(Complaint<br>of Pain) | Vehicle/<br>Pedestrian | Pedestrian                           | No                | Dry             | No<br>Unusual<br>Condition/<br>Not<br>Stated | Dayligh                    |
| 200648525 | 10/27/2020        | 13:49             | Tuesday        | CHURCH<br>ST    | CESAR<br>CHAVEZ<br>ST | 0        | Not<br>Stated | Driver          | South                             | Proceeding<br>Straight                     | Pedestrian      | East                              | Proceeding<br>Straight                     | CVC<br>21950(a)              | Injury<br>(Complaint<br>of Pain) | Vehicle/<br>Pedestrian | Pedestrian                           | No                | Dry             | No<br>Unusual<br>Condition/<br>Not<br>Stated | Dayligh                    |
| 200633162 | 10/20/2020        | 14:25             | Tuesday        | CHURCH<br>ST    | 27TH ST               | 0        | Not<br>Stated | Driver          | South                             | Entering<br>Traffic                        | Driver          | South                             | Proceeding<br>Straight                     | CVC<br>21804(a)              | Injury<br>(Other<br>Visible)     | Broadside              | Other<br>Motor<br>Vehicle            | No                | Dry             | No<br>Unusual<br>Condition/<br>Not<br>Stated | Daylight                   |
| 200613095 | 10/11/2020        | 13:35             | Sunday         | 30TH ST         | CHENERY<br>ST         | 0        | Not<br>Stated | Driver          | North                             | Making<br>Left Turn                        | Driver          | East                              | Proceeding<br>Straight                     | CVC<br>21802(a)              | Injury<br>(Complaint<br>of Pain) | Broadside              | Other<br>Motor<br>Vehicle            | No                | Dry             | No<br>Unusual<br>Condition/<br>Not<br>Stated | Daylight                   |
| 200542842 | 09/09/2020        | 11:10             | Wednesday      | CHURCH<br>ST    | CESAR<br>CHAVEZ<br>ST | 0        | Not<br>Stated | Driver          | West                              | Proceeding<br>Straight                     | Driver          | North                             | Proceeding<br>Straight                     | CVC<br>22450(a)              | Injury<br>(Complaint<br>of Pain) | Broadside              | Other<br>Motor<br>Vehicle            | No                | Dry             | No<br>Unusual<br>Condition/<br>Not<br>Stated | Dusk -<br>Dawn             |

Geographic Extent: Custom Boundary Spatial Intersect: No Restriction (Only within Boundary) Data Range: 06/01/2019 to 05/31/2024 Pull Date: 7/25/2024

| Case ID     | Collision<br>Date | Collision<br>Time | Day of<br>Week | Primary<br>Road | Secondary<br>Road | Distance | Direction     | Party 1<br>Type | Party 1<br>Direction<br>of Travel | Party 1<br>Movement<br>Preceeding<br>Crash | Party 2<br>Type | Party 2<br>Direction<br>of Travel | Party 2<br>Movement<br>Preceeding<br>Crash | Vehicle<br>Code<br>Violation | Highest<br>Degree of<br>Injury   | Type of<br>Collision   | Motor<br>Vehicle<br>Involved<br>With    | Hit<br>and<br>Run | Road<br>Surface | Road<br>Condition                            | Lighting        |
|-------------|-------------------|-------------------|----------------|-----------------|-------------------|----------|---------------|-----------------|-----------------------------------|--|-----------------|-----------------------------------|--|------------------------------|----------------------------------|------------------------|---|-------------------|-----------------|--|-----------------|
| 200530580   | 09/03/2020        | 12:35             | Thursday       | 28TH ST         | CHURCH<br>ST      | 161      | East          | <b>Driver</b>   | West                              | Other                                      | Driver          | East                              | Proceeding<br>Straight                     | CVC<br>21751                 | Injury<br>(Other<br>Visible)     | Head-On                | Motor<br>Vehicle on<br>Other<br>Roadway | No                | Dry             | No<br>Unusual<br>Condition/<br>Not<br>Stated | <b>Daylight</b> |
| 200083943   | 02/03/2020        | 09:10             | Monday         | CHURCH<br>ST    | 28TH ST           | 0        | Not<br>Stated | Driver          | West                              | Proceeding<br>Straight                     | Driver          | South                             | Proceeding<br>Straight                     | CVC<br>21804(a)              | Injury<br>(Complaint<br>of Pain) | Broadside              | Other<br>Motor<br>Vehicle               | No                | Dry             | No<br>Unusual<br>Condition/<br>Not<br>Stated | Daylight        |
| 190767265   | 10/11/2019        | 18:13             | Friday         | CLIPPER<br>ST   | CHURCH<br>ST      | 20       | East          | Driver          | West                              | Backing                                    | Pedestrian      | East                              | Stopped                                    | CVC<br>22106                 | Injury<br>(Other<br>Visible)     | Vehicle/<br>Pedestrian | Pedestrian                              | No                | Dry             | No<br>Unusual<br>Condition/<br>Not<br>Stated | Daylight        |
| (190712549) | 09/23/2019        | 12:32             | Monday         | CHURCH<br>ST    | 28TH ST           | 0        | Not Stated    | Driver          | West                              | Proceeding<br>Straight                     | Driver          | South                             | Proceeding<br>Straight                     | CVC<br>21803(a)              | Injury<br>(Complaint<br>of Pain) | Head-On                | Other<br>Motor<br>Vehicle               | No                | Dry             | No<br>Unusual<br>Condition/<br>Not<br>Stated | Daylight        |
| 190691501   | 09/16/2019        | 12:42             | Monday         | 30TH ST         | CHENERY<br>ST     | 0        | Not<br>Stated | Driver          | West                              | Proceeding<br>Straight                     | Driver          | South                             | Making<br>Left Turn                        | CVC<br>22350                 | Injury<br>(Complaint<br>of Pain) | Other                  | Non-<br>Collision                       | No                | Dry             | No<br>Unusual<br>Condition/<br>Not<br>Stated | Daylight        |

## **Transit Collisions**

2018-2022

| Date of<br>Incident | Charge 1        | Time of Incident | Location On<br>(from intelex) | Location At<br>(from Intelex) | Description of Location | Weather  | Lighting | Description of<br>Environmental<br>Conditions | Collision with  | Line<br>Number             | Vehicle Action       | Collision Type  | Day of the<br>Week |      | Was an<br>Injury<br>Involved | Description of Incident   | Property<br>Damage | Type of Vehicle<br>Involved | MTA Damage | How many<br>other vehicle(s)<br>were involved? | How Many<br>Pedestrians<br>were Involved |
|---------------------|-----------------|------------------|-------------------------------|-------------------------------|-------------------------|----------|----------|---|-----------------|----------------------------|----------------------|-----------------|--------------------|------|------------------------------|---|--------------------|-----------------------------|------------|--|--|
| 3/15/22             | Non-Preventable | 8:00 AM          | CHURCH ST                     | 28TH ST                       | GREEN/MME               | Cloudy   | Daylight |   | MV – Van        | N                          |                      | Right Sideswipe | Tuesday            | Rail |                              | LRV Operator ID: 3671 could not have reasonably prevented this incident. The onboard video showed that the operator assessed the traffic situation before he cautiously proceeded to pass the double-parked School Bus-van. After the front area of the LRV Tra |                    |                             |            |  |  |
| 3/12/20             | Non-Preventable | 09:17:00 AM      | 30TH ST                       | CHURCH ST                     | inbound/nearsi<br>de    | Clear    | Daylight | traffic/light<br>road/dry                     | Auto/Van        | E<br>Embarca<br>dero       | Standing/Stopp<br>ed | Back            | Thursday           | Rail | No                           | Stoped at 30 & Church a van made contact to rear of the car . Call central and inspector came   | Yes                | LRV                         | Minor      | 0  | (  |
| 8/13/19             | Preventable     | 08:33:00 AM      | CHURCH ST                     | DUNCAN ST                     | outbound                |          |          |   | Auto/Van        | J Church                   | Going Straight       | Right Sideswipe | Tuesday            | Rail | No                           | where car on right side made a illegal U-turn in front of   | Yes                | LRV                         | Moderate   | 1  |  |
| 5/27/19             | Non-Preventable | 08:18:00 AM      | CHURCH ST                     | DAY ST                        | midblock                | Cloudy   | Daylight | traffic/light<br>road/dry                     | Auto/Van        | J Church                   | Going Straight       | Right Sideswipe | Monday             | Rail |                              | the train . No injury and supervisor at the scene take picture and statement  | Yes                | LRV                         | Minor      | 1  |  |
| 4/9/19              | Preventable     | 08:00:00 AM      | CHURCH ST                     | VALLEY ST                     | inbound                 |          |          |   | Auto/Van        |                            | Going Straight       | Back            | Tuesday            | Rail | No                           |   | No                 | LRV                         |            | 1  | (  |
| 3/16/19             | Non-Preventable | 08:00:00 AM      | CHURCH ST                     | DUNCAN ST                     | inbound far<br>side     | Clear    | Daylight | traffic; light road;<br>dry                   | Auto/Van        | F Market<br>and<br>Wharves | Going Straight       | Left Sideswipe  | Saturday           | Rail | No                           | this automobile in Duncan didn't stop at stop sign and made contact with the left side of the train. I call CC. Inspector respon.   | Yes                | PCC                         | Minor      | 1  | c  |
| 1/26/19             | Preventable     | 08:22:00 PM      | 30TH ST                       | CHURCH ST                     | westbound               |          |          |   | Another<br>MUNI |                            |                      | Left Sideswipe  | Saturday           | Rail | No                           |   | Yes                | Other                       | Minor      | 1  | 0  |
| 1/26/19             | Non-Preventable | 08:55:00 PM      | 30TH ST                       | CHURCH ST                     | westbound               |          |          |   | Truck           | F Market<br>and<br>Wharves | Going Straight       | Front           | Saturday           | Rail | No                           |   | Yes                | PCC                         | Minor      | 1  |  |
| 11/23/18            | Preventable     | 02:10:00 PM      |                               | 28TH ST                       | outbound                | Fog/Mist | Daylight | traffic; medium<br>road; wet                  | Auto/Van        |                            | Going Straight       |                 | Friday             | Rail | No                           | I was in the intersection and a driver ran a stop sign and hit the train on the left side.  | Yes                | LRV                         | Minor      | 1  | •  |

## 2016 Ridership Data

| ROUTE DESCRIPTION    | STOP LOCATION          | TOTAL |     |         |       |
|----------------------|------------------------|-------|-----|---------|-------|
|                      |                        | ON    | OFF | LOAD    | Total |
| J-Church [ INBOUND ] | 30th St & Dolores St   | 249   | 101 | 1270.32 | 350   |
| J-Church [ INBOUND ] | Church St & 30th St    | 351   | 39  | 1582.72 | 390   |
| J-Church [ INBOUND ] | Church St & 29th St    | 356   | 27  | 1911.76 | 383   |
| J-Church [ INBOUND ] | Church St & 27th St    | 426   | 37  | 2301.22 | 463   |
| J-Church [ INBOUND ] | Church St & Clipper St | 286   | 50  | 2537.24 | 335   |
| J-Church [ INBOUND ] | Church St & 24th St    | 687   | 201 | 3022.94 | 888   |
|                      |                        |       |     |         | 2810  |

| ROUTE DESCRIPTION     | STOP LOCATION          | TOTAL |     |         |       |
|-----------------------|------------------------|-------|-----|---------|-------|
|                       |                        | ON    | OFF | LOAD    | Total |
| J-Church [ OUTBOUND ] | Church St & 24th St    | 186   | 808 | 1894.63 | 993   |
| J-Church [ OUTBOUND ] | Church St & Clipper St | 66    | 234 | 1726.60 | 301   |
| J-Church [ OUTBOUND ] | Church St & 27th St    | 54    | 312 | 1468.79 | 366   |
| J-Church [ OUTBOUND ] | Church St & Day St     | 88    | 471 | 1085.99 | 558   |
| J-Church [ OUTBOUND ] | Church St & 30th St    | 22    | 78  | 1030.56 | 100   |
| J-Church [ OUTBOUND ] | 30th St & Dolores St   | 50    | 150 | 930.74  | 200   |
|                       |                        |       |     |         | 2510  |

## 2024 Ridership Data

| ROUTE DE | SCRIPTION | STOP LOCATION          | TOTAL |     |       |       |
|----------|-----------|------------------------|-------|-----|-------|-------|
|          |           |                        | ON    | OFF | LOAD  | Total |
| J Church | INBOUND   | 30th St & Dolores St   | 68    | 28  | 397   | 96    |
| J Church | INBOUND   | Church St & 30th St    | 87    | 16  | 468   | 103   |
| J Church | INBOUND   | Church St & 29th St    | 170   | 9   | 627   | 179   |
| J Church | INBOUND   | Church St & 27th St    | 192   | 16  | 802   | 208   |
| J Church | INBOUND   | Church St & Clipper St | 108   | 14  | 895   | 122   |
| J Church | INBOUND   | Church St & 24th St    | 370   | 92  | 1,172 | 462   |
|          |           |                        |       |     |       | 1170  |

| % Change |  |
|----------|--|
| -73%     |  |
| -74%     |  |
| -53%     |  |
| -55%     |  |
| -64%     |  |
| -48%     |  |
| -58%     |  |
|          |  |

| ROUTE DE | SCRIPTION | STOP LOCATION          | TOTAL    |              |            |         |
|----------|-----------|------------------------|----------|--------------|------------|---------|
|          |           |                        | ON       | OFF          | LOAD       | Total   |
| J Church | OUTBOUND  | Church St & 24th St    | 70       | 420          | 878        | 490     |
| J Church | OUTBOUND  | Church St & Clipper St | 18       | 98           | 798        | 116     |
| J Church | OUTBOUND  | Church St & 27th St    | 15       | 175          | 639        | 190     |
| J Church | OUTBOUND  | Church St & Day St     | 25       | 214          | 451        | 239     |
| J Church | OUTBOUND  | Church St & 30th St    | see Chui | rch St & Day | and 30th 8 | Dolores |
| J Church | OUTBOUND  | 30th St & Dolores St   | 26       | 96           | 380        | 122     |
|          |           |                        |          |              |            | 1157    |

| ı | % Change |
|---|----------|
| ı | -51%     |
| ı | -61%     |
| ı | -48%     |
| ı | -57%     |
| ı | N/A      |
| ı | -39%     |
| ı | -54%     |
|   |          |

| Avg. Daily IB J Line Boardings:                | 2,929  |
|--|--------|
|  |        |
| Avg. Daily OB J Line Boardings:                | 1,174  |
|  |        |
| Avg. Daily IB J Line Disembarkments:           | 1,398  |
| 3 7 7 7 2 2 2 2 2 2 2 2 2 2 2 2 2 2 2 2        | ,,,,,, |
| Ave Deily OB Lline Beaudines Disambeulments    | 2.010  |
| Avg. Daily OB J Line Boardings Disembarkments: | 2,810  |
|  |        |
| Number of Inbound J Line Stops:                | 20     |
|  |        |
| Number of Outbound J Line Stops:               | 19     |
| radifiber of Outboulld J Lille Stops.          | 19     |

<sup>\*</sup>all data is from 2024 and excludes all stops/riders in Market Street Subway\*

#### **Inbound Data**

| TOP LOCATION           | TOTAL |     |       |       |
|------------------------|-------|-----|-------|-------|
|                        | ON    | OFF | LOAD  | Total |
| 30th St & Dolores St   | 68    | 28  | 397   | 96    |
| Church St & 30th St    | 87    | 16  | 468   | 103   |
| Church St & 29th St    | 170   | 9   | 627   | 179   |
| Church St & 27th St    | 192   | 16  | 802   | 208   |
| Church St & Clipper St | 108   | 14  | 895   | 122   |
| Church St & 24th St    | 370   | 92  | 1,172 | 462   |
|                        | •     |     |       | 1170  |

#### **Outbound Data**

| STOP LOCATION          | TOTAL |     |      |       |
|------------------------|-------|-----|------|-------|
|                        | ON    | OFF | LOAD | Total |
| Church St & 24th St    | 70    | 420 | 878  | 490   |
| Church St & Clipper St | 18    | 98  | 798  | 116   |
| Church St & 27th St    | 15    | 175 | 639  | 190   |
| Church St & Day St     | 25    | 214 | 451  | 239   |
| 30th St & Dolores St   | 26    | 96  | 380  | 122   |
| ·                      |       |     |      | 1157  |

| Stop Location          | Rank (IB Total Activity) | % IB Total Activity | Rank (IB Board) | % IB Boardings | Rank (IB Disembarkments) | % IB Disembarkments |
|------------------------|--------------------------|---------------------|-----------------|----------------|--------------------------|---------------------|
| 30th St & Dolores St   | 14                       | 2.22%               | 15              | 2.32%          | 8                        | 2.00%               |
| Church St & 30th St    | 12                       | 2.38%               | 13              | 2.97%          | 13                       | 1.14%               |
| Church St & 29th St    | 8                        | 4.14%               | 7               | 5.80%          | 17                       | 0.64%               |
| Church St & 27th St    | 7                        | 4.81%               | 6               | 6.56%          | 12                       | 1.14%               |
| Church St & Clipper St | 11                       | 2.82%               | 10              | 3.69%          | 15                       | 1.00%               |
| Church St & 24th St    | 3                        | 10.68%              | 2               | 12.63%         | 6                        | 6.58%               |

| Stop Location          | Rank (OB Total Activity) | % OB Total Activity | Rank (OB Board) | % OB Boardings | Rank (OB Disembarkments) | % OB Disembarkments |
|------------------------|--------------------------|---------------------|-----------------|----------------|--------------------------|---------------------|
| Church St & 24th St    | 3                        | 12.30%              | 6               | 5.96%          | 1                        | 14.95%              |
| Church St & Clipper St | 11                       | 2.91%               | 12              | 1.53%          | 10                       | 3.49%               |
| Church St & 27th St    | 8                        | 4.77%               | 13              | 1.28%          | 7                        | 6.23%               |
| Church St & Day St     | 6                        | 6.00%               | 8               | 2.13%          | 5                        | 7.62%               |
| 30th St & Dolores St   | 10                       | 3.06%               | 7               | 2.21%          | 11                       | 3.42%               |

# **Current Stops**

| Inbound Stop Name      | Blocks to Next IB Stop | Distance to Next I | B Stop |
|------------------------|------------------------|--------------------|--------|
| 30th St & Dolores St   | 1                      | 720                | feet   |
| Church St & 30th St    | 1                      | 500                | feet   |
| Church St & 29th St    | 4                      | 1180               | feet   |
| Church St & 27th St    | 3                      | 870                | feet   |
| Church St & Clipper St | 3                      | 865                | feet   |
| Church St & 24th St    |                        |                    |        |

| Outbound Stop Name     | Blocks to Next OB Stop | Distance to Next ( | OB Stop |
|------------------------|------------------------|--------------------|---------|
| Church St & 24th St    | 3                      | 900                | feet    |
| Church St & Clipper St | 3                      | 880                | feet    |
| Church St & 27th St    | 5                      | 1,600              | feet    |
| Church St & Day St     | 2                      | 780                | feet    |
| 30th St & Dolores St   |                        |                    |         |

# **Proposed Stops**

| Inbound Stop Name    | Blocks to Next IB Stop | Distance to Next IB Stop |      |
|----------------------|------------------------|--------------------------|------|
| 30th St & Dolores St | 1                      | 720                      | feet |
| Church St & 30th St  | 4                      | 1,140                    | feet |
| Church St & 28th St  | 4                      | 1,175                    | feet |
| Church St & 26th St  | 4                      | 1,150                    | feet |
| Church St & 24th St  |                        |                          |      |

| Outbound Stop Name   | Blocks to Next OB Stop | Distance to Next OB Stop |
|----------------------|------------------------|--------------------------|
| Church St & 24th St  | 4                      | 1,165 feet               |
| Church St & 26th St  | 4                      | 1,175 feet               |
| Church St & 28th St  | 3                      | 1,025 feet               |
| Church St & Day St   | 2                      | 780 feet                 |
| 30th St & Dolores St |                        |                          |

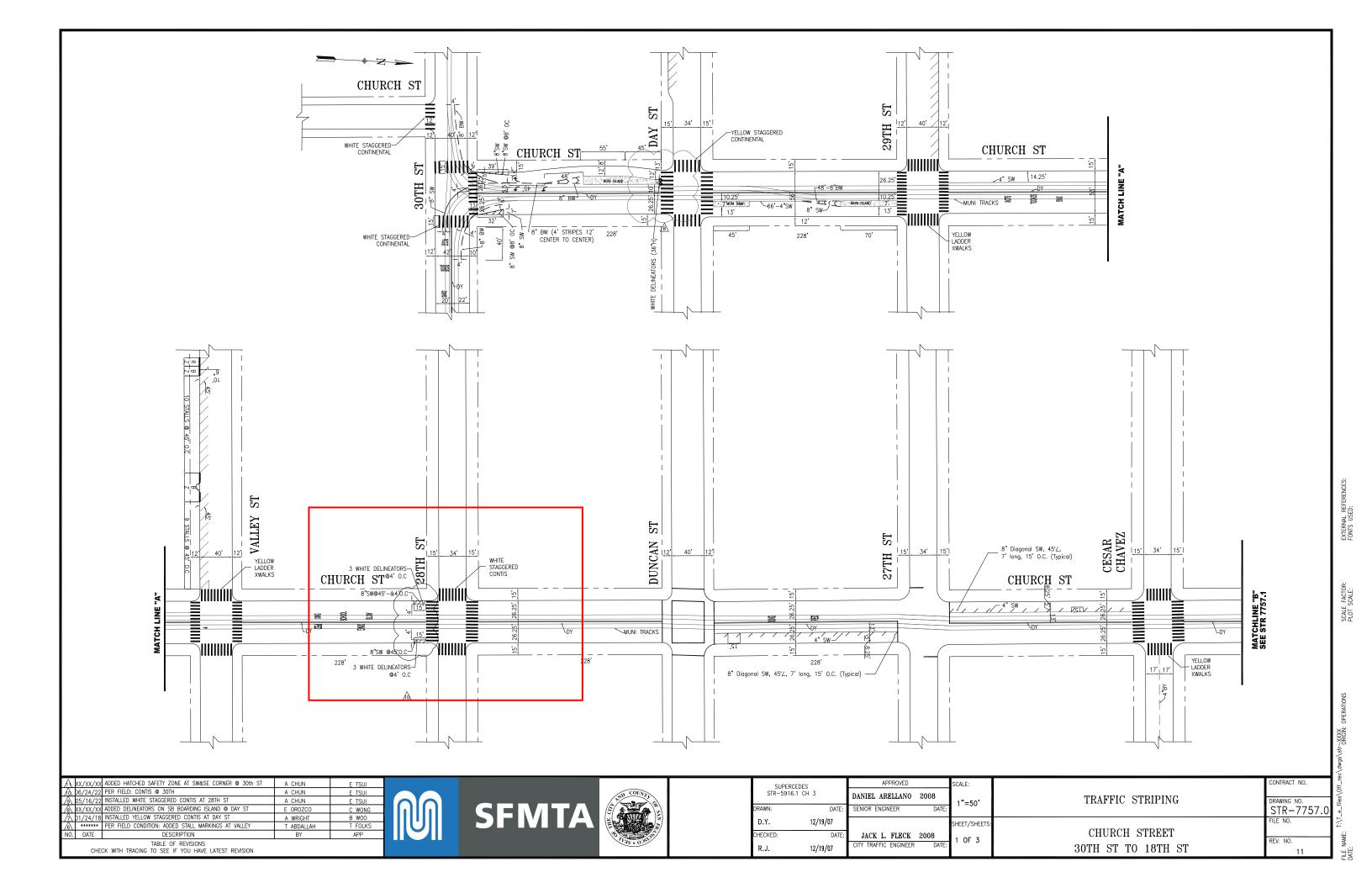
# Changes

| Distance Changed |  |
|------------------|--|
| 0 feet           |  |
| 640 feet         |  |
| -5 feet          |  |
| 280 feet         |  |

| Distan | ice Changed |  |
|--------|-------------|--|
|        | 265 feet    |  |
|        | 295 feet    |  |
|        | -575 feet   |  |
|        | 0 feet      |  |

## SFMTA TRAFFIC ENGINEERING STOP SIGN CHECKLIST

| ST        | TREET A:  | <i>BY</i> : |          |              |
|-----------|---|-------------|----------|--------------|
| SI        | REET B:   |             |          |              |
| RI        | EQUESTED STREET(S) TO BE STOPPED:   |             |          |              |
|           | ATE OF FIELD OBSERVATIONS:  |             |          |              |
| 1         | PREVIOUS CORRESPONDENCE   |             |          |              |
| 1.        | · Number of related letters within last five years:                       |             |          |              |
| 2         | TRAFFIC VOLUMES   |             |          |              |
| ۷.        | · Previous 24-hour machine traffic counts?                                | Ye          | 20       | No           |
|           | • Street A ten minute ADT estimate (10 min. off-peak volume x 6 x         |             | 23       | 110          |
|           | Street B ten minute ADT estimate (10 min. off-peak volume x 6 x           |             |          |              |
|           | • Time of ten minute count:   | . 20).      |          |              |
| 3         | INTERSECTION COLLISIONS   |             |          |              |
| J.        | · Five-year intersection reported collision total: Total _                |             | Rate     | <b>a</b>     |
|           | · Five-year intersection collisions correctable by STOP: Total            |             |          | ry           |
|           | • Three or more injury correctable collisions in a 12 month period?       |             | -        | No           |
|           | ("Correctable" includes right-angle, right turn, left turn, and           |             |          |              |
| 4         | FIELD CONDITIONS  | i pedesti   | i iuii 🕻 | 20111310113) |
| ••        | · Sketch of intersection with street widths, striping, grades, parking    | obstrue     | ction    | s etc        |
|           | · Check for adequate stopping sight distances                             | ,           |          | -,           |
|           | · Check condition of striping, STOP pavement markings, STOP sig           | ns. red     | curbs    | s. etc.      |
| 5.        | AREA CONDITIONS   | ,,          |          | ,            |
|           | · Attach map with approaching traffic controls or STOP sign patter        | ns          |          |              |
|           | · Speed limit of street to be stopped:                                    |             |          | MPH          |
|           | · Area type: Residential Commerci   | al I        | ndus     | trial        |
|           | · Is the street to be stopped a designated major or minor arterial?       | Yε          | es       | No           |
|           | · Does the street to be stopped carry a bus or rail transit route?        | Yε          | es       | No           |
|           | If Yes, affected transit route(s):  |             |          |              |
| <b>6.</b> | PEDESTRIANS   |             |          |              |
|           | · Estimated 10 minute pedestrian volume crossing street to be stopp       | oed:        |          |              |
|           | · Check for adequate traffic gaps for pedestrians to cross                |             |          |              |
|           | · Check for potential pedestrian traffic generators in the area           |             |          |              |
|           | · Five-year intersection collisions involving pedestrians                 |             | Tota     | 1            |
| 7.        | SCHOOLS   |             |          |              |
|           | · Is the intersection a designated school crossing (yellow crosswalk      | •           | es       | No           |
|           | If Yes, Name Type   |             |          |              |
| 8.        | ALTERNATIVES TO STOP SIGNS  |             |          |              |
|           | · Check for possible red curbs, tall vehicle restrictions, additional s   |             |          |              |
|           | · If the street to be stopped is a major traffic street, consider traffic | _           | revie    | W            |
| ST        | OP SIGN INSTALLATION FIELD CHECKLIST (If recommende                       | • /         |          |              |
|           | · Will tree trimming be necessary for new STOP sign visibility?           | Yε          |          | No           |
|           | · Will "STOP Ahead" signs be necessary for new STOP signs?                | Υe          |          | No           |
|           | · Any parking and height restrictions that should be modified?            | Υe          |          | No           |
|           | · "SLOW SCHOOL XING" markings or warning signs to be remove               | ved? Ye     | es       | No           |



Geographic Extent: 21906000: 28TH ST at CHURCH ST Spatial Intersect: SFMTA Intersection Related (<=20ft or <=150ft if Rear End)

Data Range: 04/01/2017 to 03/31/2022 Pull Date: 6/6/2022

## **Geographic Extent**



Geographic Extent: 21906000: 28TH ST at CHURCH ST

Spatial Intersect: SFMTA Intersection Related (<=20ft or <=150ft if Rear End)

Data Range: 04/01/2017 to 03/31/2022

Pull Date: 6/6/2022

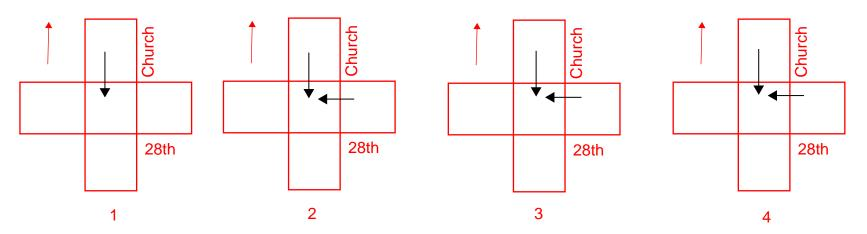
# Collision/Party/Victim Table Showing 1 to 4 of 4 entries

Count of Fatal Collisions: 0

Count of Non-Fatal Injury Collisions: 4

Total Count of Fatal/Non-Fatal Injury Collisions: 4

|   | Case ID   | Collision<br>Date | Collision<br>Time | Day of<br>Week | Primary<br>Road | Secondary<br>Road | Distance | Direction     | Party<br>1<br>Type | Party 1<br>Direction<br>of Travel | Party 1<br>Movement<br>Preceeding<br>Crash | Party<br>2<br>Type | Party 2<br>Direction<br>of Travel | Party 2<br>Movement<br>Preceeding<br>Crash | Vehicle<br>Code<br>Violation | Highest<br>Degree of<br>Injury   | Type of<br>Collision | Motor<br>Vehicle<br>Involved<br>With | Weather | Road<br>Condition                      | Lighting |
|---|-----------|-------------------|-------------------|----------------|-----------------|-------------------|----------|---------------|--------------------|-----------------------------------|--|--------------------|-----------------------------------|--|------------------------------|----------------------------------|----------------------|--------------------------------------|---------|--|----------|
| 1 | 220080684 | 02/05/2022        | 09:45             | Saturday       | CHURCH<br>ST    | 28TH ST           | 0        | Not<br>Stated | Driver             | South                             | Making Left<br>Turn                        | Driver             | Not<br>Stated                     | Proceeding<br>Straight                     | CVC<br>21801(a)              | Injury<br>(Complaint<br>of Pain) | Head-On              | Other<br>Motor<br>Vehicle            | Clear   | No Unusual<br>Condition/<br>Not Stated | Daylight |
| 2 | 210511586 | 08/11/2021        | 16:34             | Wednesday      | CHURCH<br>ST    | 28TH ST           | 0        | Not<br>Stated | Driver             | West                              | Stopped                                    | Driver             | South                             | Proceeding<br>Straight                     | CVC<br>21800(a)              | Injury<br>(Complaint<br>of Pain) | Broadside            | Other<br>Motor<br>Vehicle            | Clear   | No Unusual<br>Condition/<br>Not Stated | Daylight |
| 3 | 200083943 | 02/03/2020        | 09:10             | Monday         | CHURCH<br>ST    | 28TH ST           | 0        | Not<br>Stated | Driver             | West                              | Proceeding<br>Straight                     | Driver             | South                             | Proceeding<br>Straight                     | CVC<br>21804(a)              | Injury<br>(Complaint<br>of Pain) | Broadside            | Other<br>Motor<br>Vehicle            | Clear   | No Unusual<br>Condition/<br>Not Stated | Daylight |
| 4 | 190712549 | 09/23/2019        | 12:32             | Monday         | CHURCH<br>ST    | 28TH ST           | 0        | Not<br>Stated | Driver             | West                              | Proceeding<br>Straight                     | Driver             | South                             | Proceeding<br>Straight                     | CVC<br>21803(a)              | Injury<br>(Complaint<br>of Pain) | Head-On              | Other<br>Motor<br>Vehicle            | Clear   | No Unusual<br>Condition/<br>Not Stated | Daylight |



\*direction of 2nd vehicle is unknown\*

I was in the intersection and a driver ran a stop sign and hit the train on the left side.

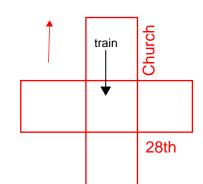
Incident Number Injury InvolMTA Vehicle Action On Street

Going Straight

FY17-04173 DETERMINATION: NON-PREVENTABLE - LRV vs. Van (van unsafely sped into

AVOIDABLE Collision. OP ID 4414, failed to travel at a safe speed for conditions. Operator failed to reduce speed for intersections. Operator did not Scan(get the big picture).

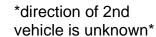
Operator did not take any emergency braking action.



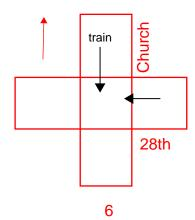
11/23/2018 J Church LRV

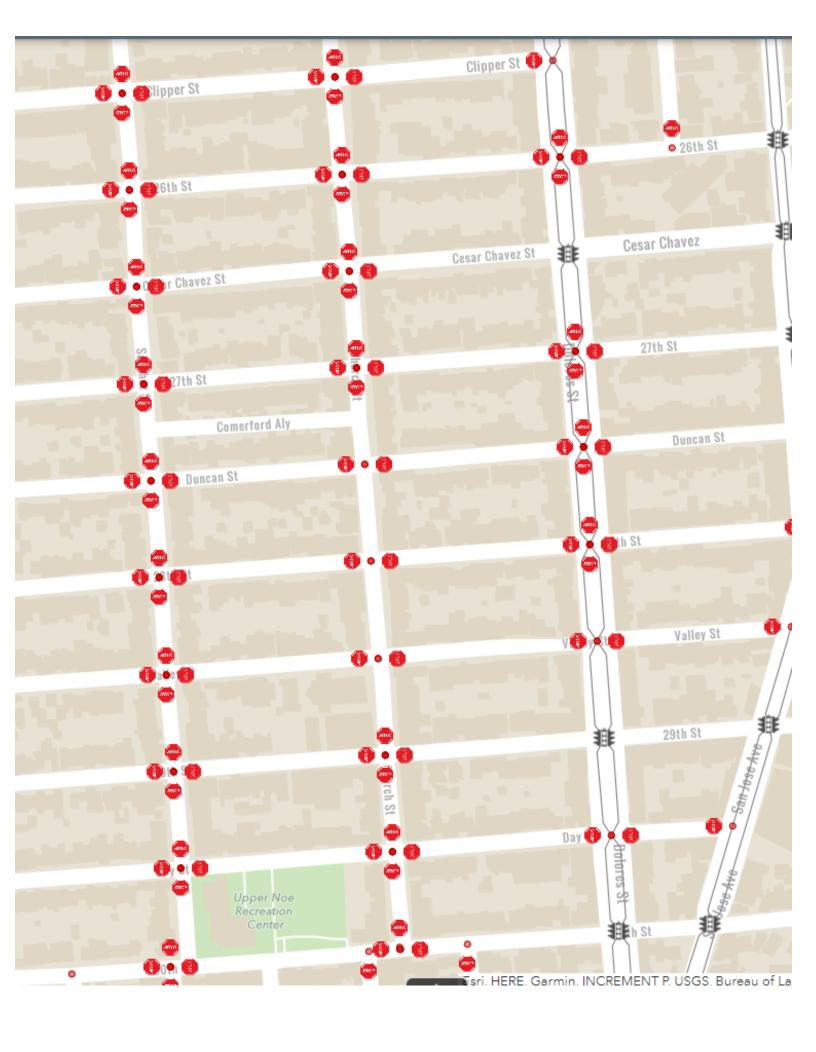
Mode Upd ARB Charge At Street Collision Type Collision With (Operator) Direction

IE\_DESC



5







Church St, approaching 28<sup>th</sup> St – looking south




 $28^{th}\,\text{St}$ , approaching Church St – looking east



 $28^{\text{th}}$  St, approaching Church St – looking north




 $28^{\text{th}}\,\text{St},$  approaching Church St – looking south



 $28^{\text{th}}$  St, approaching Church St - looking north (inching forward)



28<sup>th</sup> St, approaching Church St - looking south (inching forward)



Church St, approaching  $28^{th}$  St – looking north



 $28^{th}$  St, approaching Church St – looking west




28<sup>th</sup> St, approaching Church St – looking south



28<sup>th</sup> St, approaching Church St – looking north



 $28^{\text{th}}\,\text{St},$  approaching Church St, looking south (inching forward)



 $28^{\text{th}}$  St, approaching Church St, looking north (inching forward)