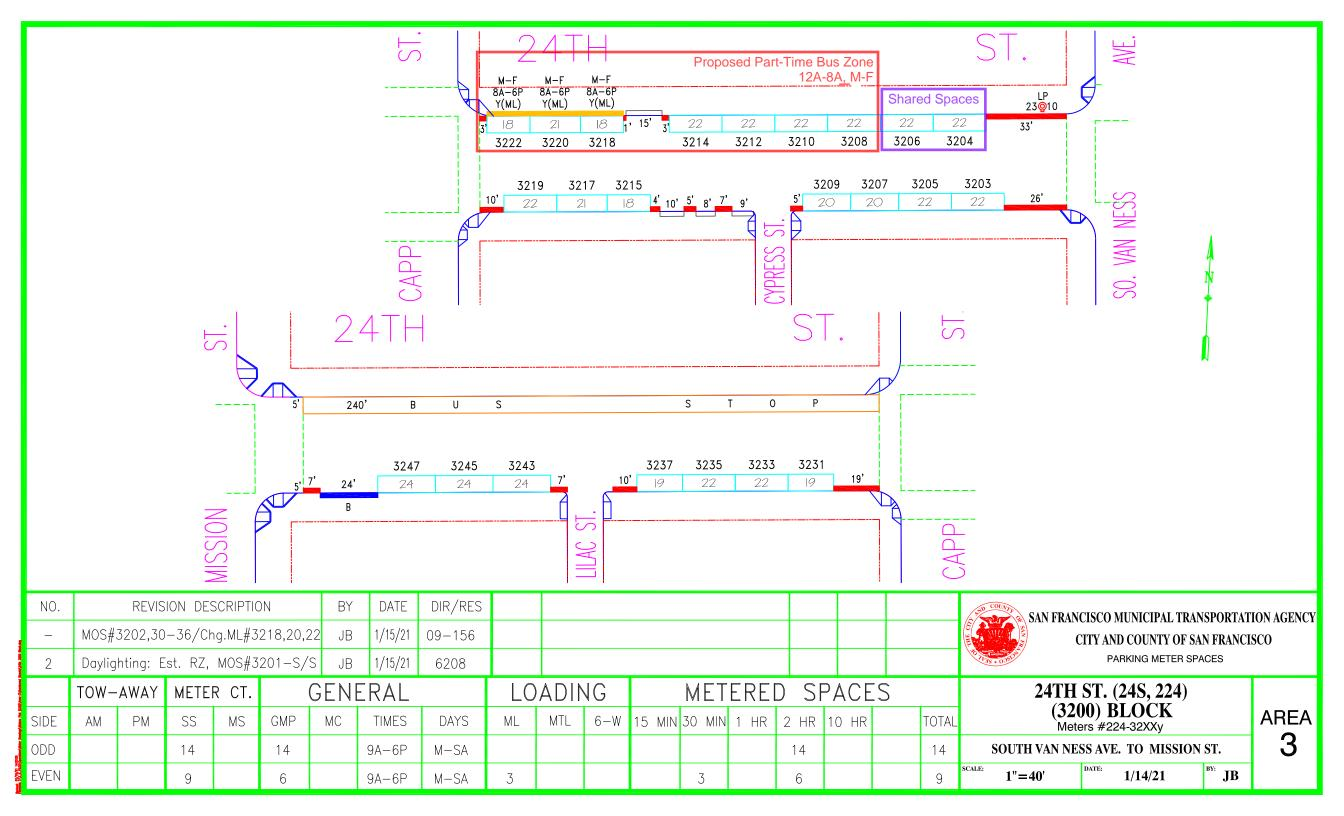
SFMTA - TASC SUMMARY SHEET

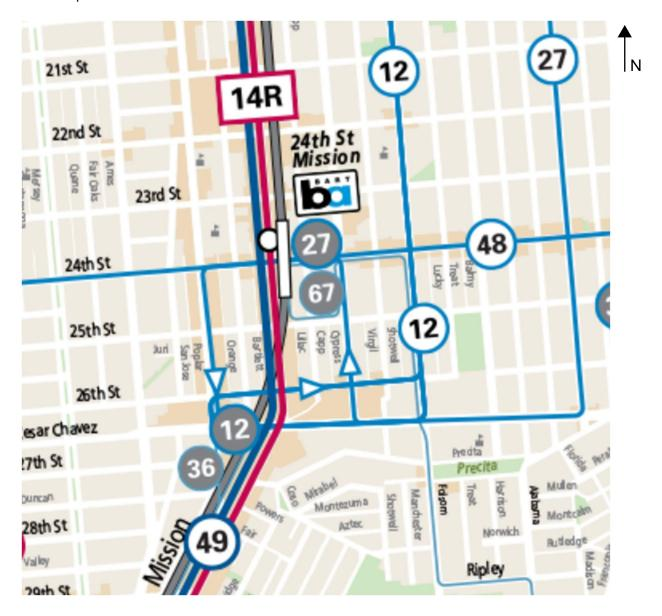
						
PreStaff_Date: 8/16/2022	Public Hearing	Consent	No objections:			
Requested_by: SFMTA	Public Hearing	Regular	Item Held:			
Handled: Hester Yu K K	Informational / (Other	Other:			
Section Head : CL/BT	PH - Regular					
Location: 24th Street at Capp Str	reet					
Subject: Part-Time Bus Zones						
PROPOSAL / REQUEST: ESTABLISH – PART-TIME BUS ZONE 24th Street, north side, from Capp Stree 3208)						
(Supervisor District 9)						
Proposal for part-time bus zone to provi for the bus zone on 24th Street, north si						
Hester Yu, hester.yu@sfmta.com						
BACKGROUND INFORMATION / CO	OMMENTS					
Request from Muni and AC Transit. The Capp Street currently serves multiple bu - Bus stop for the 48 Quintara and Mur - Terminal for the 27 Bryant, 67 Bernal Due to heavy usage of this bus zone, the proposal will establish a part-time bus zo intersection. The zone will be used by At 800 service at Mission St and 24th St ru	s lines such as: ni employee shuttle Heights, and AC Transit & ere is often not enough av one on weekday mornings C Transit which will free u	300 (up to 2 vailable spac s, nearside c p space for	buses for each line) ce for buses to layover. This of the Mission St and Capp St			
Frequency (weekday mornings): - 48 Quintara: 15 minutes - 27 Bryant: 15 minutes (layovers ~10-15 - 67 Bernal Heights: 20 minutes (layover - AC Transit 800 (layovers ~15 minutes)						
Parking: - Removes parking on weekday morning - Shared Spaces in meters 3206, 3204 a			eters			
HEARING NOTIFICATION AND PR	ENVIRONMENTAL CLEARANCE BY: SFMTA Attached Pending					

CHECK IF PREPARING SEPARATE SFMTA BOARD CALENDAR ITEM FOR PROPOSAL:



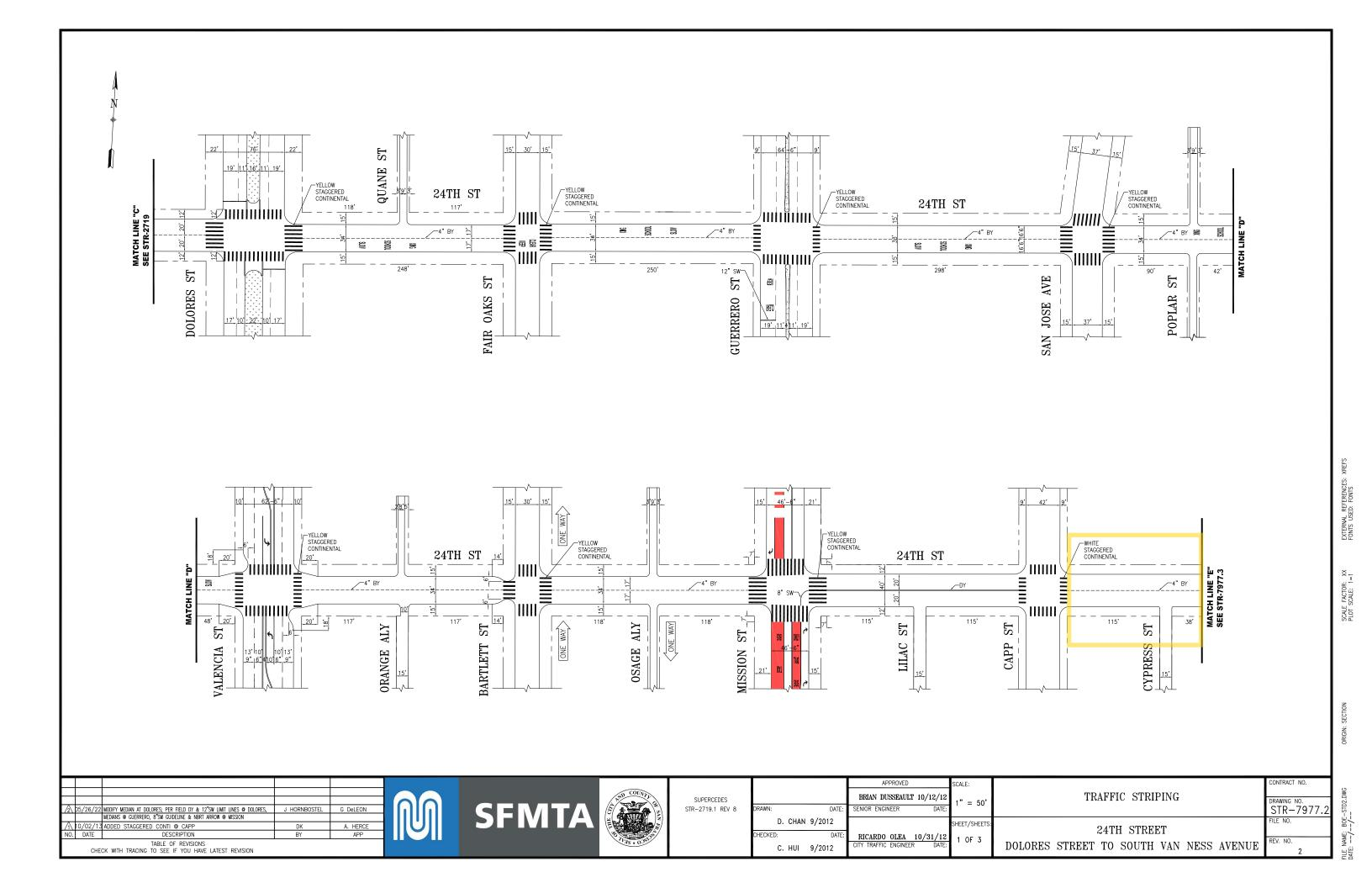






 24^{th} Street, west of South Van Ness Ave, looking westward towards Capp St





Yu, Hester

From: Long, Jean

Sent: Thursday, July 14, 2022 1:49 PM **To:** Yu, Hester; Schofield, Jesse

Cc: Lee, Matthew C

Subject: FW: AC Transit 24th St & Mission layover zone

Changed to 5am start time for part time bus zone. Thanks Hester for starting the legislation!

8/16/22: Hours changed to start at 12AM per staff review discussions

-Jean

From: Long, Jean

Sent: Thursday, July 14, 2022 12:50 PM

To: Howard Der <HDer@actransit.org>; Michael Eshleman <meshleman@actransit.org>

Cc: Lee, Matthew C < Matthew.Lee@sfmta.com> **Subject:** AC Transit 24th St & Mission layover zone

Hi Howard and Mike,

Thanks again for a productive meeting today. To summarize:

- Convert three yellow loading parking spaces and three (or four) general metered parking spaces into a part-time bus zone for AC Transit 800 line on 24th St & Capp, near side, northeast corner.
- Up to two 60-foot articulated coaches could layover (overlapping layover time). About 190 to 210-foot bus zone for two buses. Need additional room to accommodate parklet on northwest corner of 24th St at South Van Ness.
- Part-time weekday only bus zone from 5:00am to 7:30am as AC Transit ends 800 service from 24th St at 7:37am. Note that the 27 Bryant, 48 Quintara, and 67 Bernal Heights begins weekday service at 5am.

Let me know if you have other comments.

Thanks.

Jean

Jean Long

Transportation Planner Transit Planning Office: 415.646.2391

E-mail: <u>iean.long@sfmta.com</u>

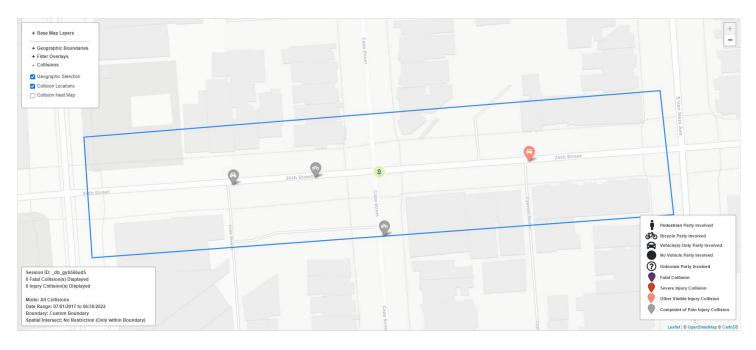


TransBASE Internal Dashboard

Geographic Extent: Custom Boundary Spatial Intersect: No Restriction (Only within Boundary) Data Range: 07/01/2017 to 06/30/2022

Pull Date: 8/10/2022

Geographic Extent



TransBASE Internal Dashboard

Geographic Extent: Custom Boundary

Spatial Intersect: No Restriction (Only within Boundary)

Data Range: 07/01/2017 to 06/30/2022

Pull Date: 8/10/2022

Collision/Party/Victim Table Showing 1 to 6 of 6 entries

Count of Fatal Collisions: 0

Count of Non-Fatal Injury Collisions: 6

Total Count of Fatal/Non-Fatal Injury Collisions: 6

Case ID	Collision Date	Collision Time	Day of Week	Primary Road	Secondary Road	Distance	Direction	Party 1 Type	Party 1 Direction of Travel	Party 1 Movement Preceeding Crash	Party 2 Type	Party 2 Direction of Travel	Party 2 Movement Preceeding Crash	Vehicle Code Violation	Highest Degree of Injury	Type of Collision	Motor Vehicle Involved With	Weather	Road Condition	Lighting
220345717	05/26/2022	20:30	Thursday	24TH ST	CAPP ST	0	Not Stated	Driver	East	Proceeding Straight	Bicyclist	East	Proceeding Straight	CVC 22350	Injury (Complaint of Pain)	Rear End	Bicycle	Clear	No Unusual Condition/ Not Stated	Dusk - Dawn
210839225	12/19/2021	21:50	Sunday	24TH ST	CYPRESS ST	0	Not Stated	Driver	West	Proceeding Straight	Parked Vehicle	East	Parked	CVC 23153(a)	Injury (Other Visible)	Overturned	Parked Motor Vehicle	Clear	No Unusual Condition/ Not Stated	Dark - Street Lights
200573740	09/23/2020	13:35	Wednesday	CAPP ST	24TH ST	65	South	Parked Vehicle	South	Other	Bicyclist	South	Proceeding Straight	CVC 22517	Injury (Complaint of Pain)	Sideswipe	Bicycle	Clear	No Unusual Condition/ Not Stated	Daylight
190530090	07/22/2019	08:50	Monday	24TH ST	LILAC ST	0	Not Stated	Other	East	Proceeding Straight				CVC 22350	Injury (Complaint of Pain)	Overturned	Non- Collision	Clear	No Unusual Condition/ Not Stated	Daylight
190196357	03/19/2019	11:35	Tuesday	24TH ST	CAPP ST	0	Not Stated	Driver	South	Proceeding Straight	Driver	East	Proceeding Straight	CVC 21453(a)	Injury (Complaint of Pain)	Broadside	Other Motor Vehicle	Clear	No Unusual Condition/ Not Stated	Daylight
180091444	02/03/2018	15:05	Saturday	24TH ST	CAPP ST	66	West	Bicyclist	West	Proceeding Straight	Driver	Not Stated	Proceeding Straight	CVC 20001(a)	Injury (Complaint of Pain)	Sideswipe	Bicycle	Clear	No Unusual Condition/ Not Stated	Daylight

TransBASE Internal Dashboard

Geographic Extent: Custom Boundary

Spatial Intersect: No Restriction (Only within Boundary)

Data Range: 07/01/2017 to 06/30/2022

Pull Date: 8/10/2022

Metadata Information

Collision Filters

Database Source: TransBASESF.org
Database Pull Date: 8/10/2022
Collision Level: Injury Collisions
Boundary: Custom Boundary
Collision Dates: 07/01/2017 to 06/30/2022
Collision Month Filter(s): No Restrictions
Collision Distance: Any Distance
Collision Severity Filter(s): No Restrictions
Primary Collision Factor Filter(s): No Restrictions
Collision Type Filter(s): No Restrictions
Intersection/Midblock: No Restriction (Only within Boundary)

Party Filters

Party Inters
Party Involved Type: No Restrictions
Party Involved Gender: No Restrictions
Party Involved Age: No Restrictions
Party Involved Age: No Restrictions
Party Involved Sobriety: No Restrictions
Party Involved Condition: No Restrictions
Party Involved Direction of Travel: No Restrictions
Party Involved Safety Equipment 1: No Restrictions
Party Involved Safety Equipment 2: No Restrictions
Party Involved Insurance: No Restrictions
Party Involved Other Associated Factors: No Restrictions

Party Involved Movement Preceding Collision: No Restrictions Party Involved Vehicle Type: No Restrictions Party Involved Race: No Restrictions Party Involved Special Info: No Restrictions

Party Involved Autonomous Vehicle: No Restrictions

Victim Filters

Victim Involved Role: No Restrictions
Victim Involved Degree of Injury: No Restrictions
Victim Involved Age: No Restriction
Victim Involved Seating Position: No Restrictions
Victim Involved Safety Equipment: No Restrictions
Victim Involved Ejected: No Restrictions

Environmental Filters

Neaest Traffic Control: No Restriction Intersecting Speed Limit: No Restriction Intersecting Network: No Restriction Intersecting Street Class: No Restriction Weather Description: No Restrictions Lighting Description: No Restrictions