

Evans Avenue Quick-Build Project

SFMTA Board of Directors

March 15, 2022

Project Overview

The Evans Avenue Quick-Build project is in support of the city's commitment to <u>Vision Zero</u>. The project's main goal is to improve traffic safety conditions and comfort for all who travel along Evans Avenue between Cesar Chavez and 3rd streets by using **adjustable**, **quick-to-construct**, **and reversible** roadway treatments.



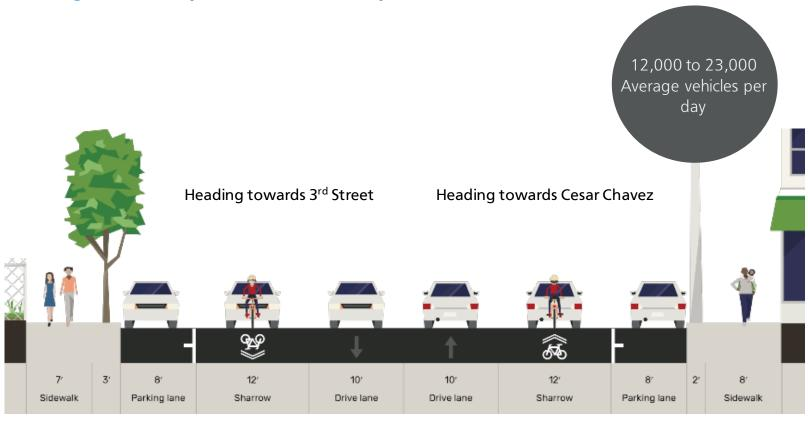




- A. PUC City Distribution Division (scheduled completion date 2027)
- **B.** SFPD Traffic Company and Forensic Services Division (scheduled completion date October 2021)
- C. DHSS Navigation Center (open)
- **D.** PUC Biosolids Digester Facilities Project (completion date 2026)
- E. PUC Southeast Treatment Plant Headworks Facility Project (completion date 2024)
- F. PUC Southeast Community Center (completion date 2022)
- **G.** SFFD Station 49 Ambulance Deployment Facility Project (completion date Spring 2021)
- H. Meals on Wheels SF 35,974 sqft. Facility (completion date November 2020)
- I. Lift Partners real estate firm purchased 201 and 301 Toland St. 138,000 sqft. (March 2020)

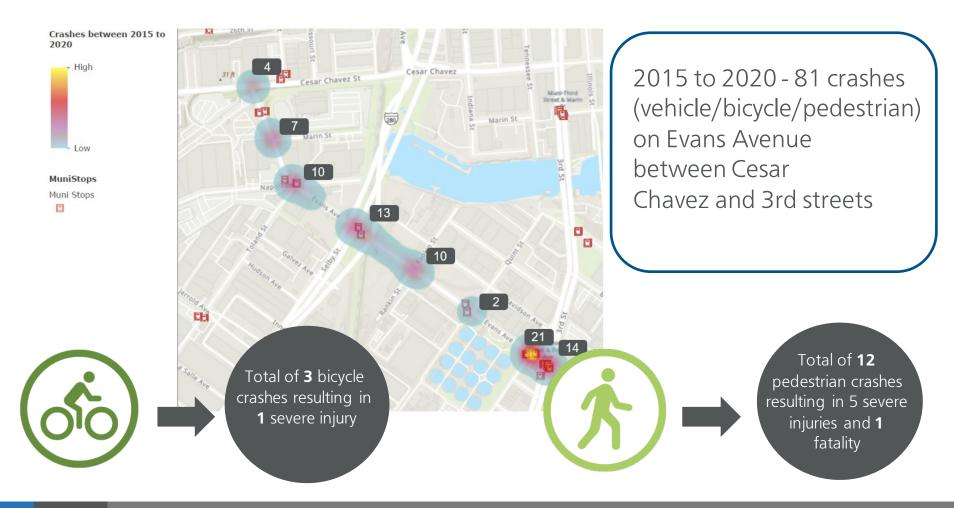
Evans Avenue Today

Existing – 4 lanes (2 in each direction) with bike sharrows



Evans Avenue Today

Evans Avenue is part of <u>San Francisco's Vision Zero High Injury Network</u> (<u>HIN</u>), which highlights that 75% of the city's traffic injuries and fatalities occur on 13% of San Francisco streets.



Evans Avenue Quick-Build Project

Objectives include:

Improvements within the project area will provide a greater sense of safety while cycling/walking and support the City's Vision Zero goals.





High-visibility crosswalks



Leading Pedestrian Intervals



Painted Safety Zones and Red Zones



Community Outreach and Engagement

We met with:

Colleagues, City Family and other Government Entities example includes:

- Muni operators
- Bureau of Urban Forestry
- PUC
- Caltrans
- Selby St. Navigation Center
- SamTrans

Community Stakeholders:

- Bayview CAC
- BMAGIC Conveners
- SE Facility and Design Committee
- WalkSF
- SF Bike Coalition

Engagement Opportunities:

- Spoke with 40 businesses along the corridor and Bayview Plaza
- Mailers to residents and businesses
- Provided fact sheets to RV households
- One virtual event
- Two in-person community events



ZOOM

MAGIC 2022 Convener Meetings - Shared screen with speaker view





What We Heard

We need to have options for pedestrians and bikes to go East-West from Bayview, so your plan is a must. - Ximena (Bayview resident)

Need more lights in certain pedestrian walkways.
- Navigation Center Guest

I'm from Sonoma County and work near Evans/Napoleon. Sometimes the 19 Polk passes me up, so I need to walk to work. - Anonymous

Relationship to Evans Avenue 70% 58% 60% 50% 40% 34% 29% 30% 20% 11% 10% 0% Work on or Commute or Do not live. Unsure Other near Evans make trips on work, or travel near Evans on Evans



Key Changes on Evans Avenue



Bike Lanes

- Protected lanes: 54%
- Buffered lanes: 39%
- Standard lanes:7%

Parking

 Retains 84% of on-street parking in the area



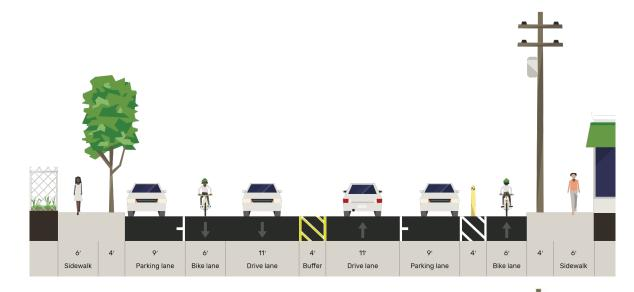
lanes

Road Diet

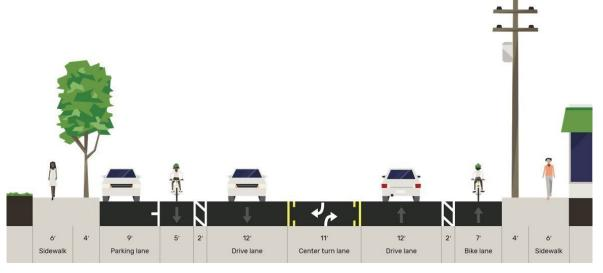
• 4 lanes > 2

Recommended Design – Typical Sections

Typical Section: Bike Lanes & Parking Protected Bike Lanes



Typical Section: Buffered Bike Lanes



Proposed Bus Stop Relocations



Summary & Next Steps

Today's Board Actions

- Approve bus stop relocations
- Approve change to bicycle network

Next Steps

- Construction to follow scheduled roadway paving
- Construction to take 2-4 weeks

