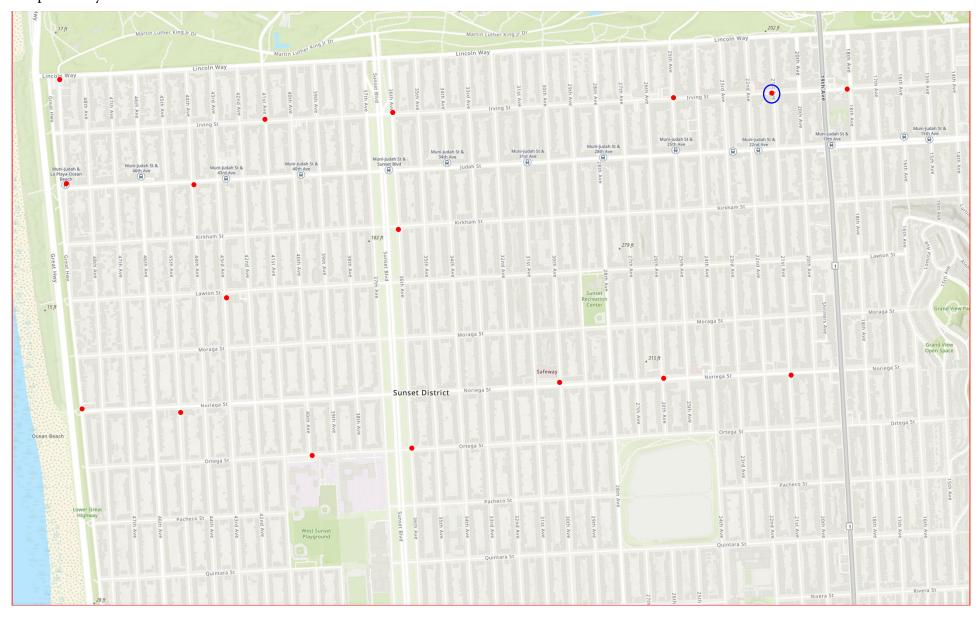
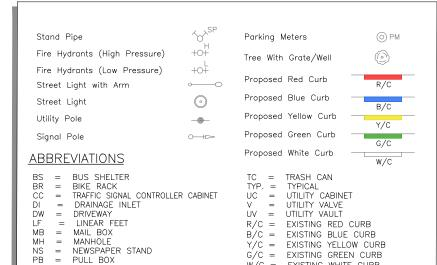
## SFMTA - TASC SUMMARY SHEET

<b>PreStaff_Date:</b> 9/23/2021	Public Hea	ring Consent	No objections:
Requested_by: SFMTA	X Public Hea	ring Regular	Item Held:
Handled: Laura Stonehill (646-4320)	Information		Other:
Section Head: M. Sallaberry M.S.	PH - Regula		
<b>Location:</b> Irving Street at 21st Ave	enue		
Subject: Bike Share Station			
PROPOSAL / REQUEST: ESTABLISH - NO STOPPING EXCEPT ESTABLISH - BIKE SHARE STATION Irving Street, north side, from 24 feet to 8 on each side of the station). (Supervisor District 4) Proposing a Bay Wheels bike share stat Citibank.  Laura Stonehill, laura.stonehill@sfmta.co	33 feet west of 21s	·	
BACKGROUND INFORMATION / CO Stations with bicycles are 6 feet long and the station. Stations are solar powered vi is necessary.  - No bike facilities  - no MUNI  - Lyft conducted outreach to the adjacent office.  Grid M8 19-dock station	4 feet tall with a ki a a panel system t	hat extends vertica	ally from the kiosk. No excavation
HEARING NOTIFICATION AND PRO	DCESSING NOT		MENTAL CLEARANCE BY: ∇A X Attached Pending

## Proposed Bay Wheels Stations in District 4





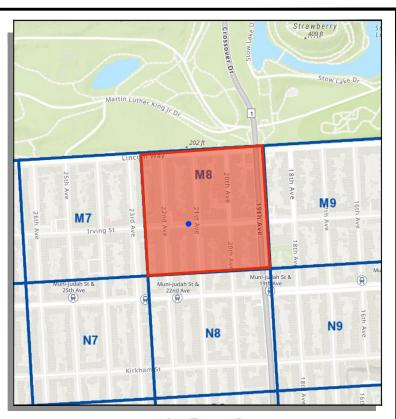


G/C = EXISTING GREEN CURBW/C = EXISTING WHITE CURB

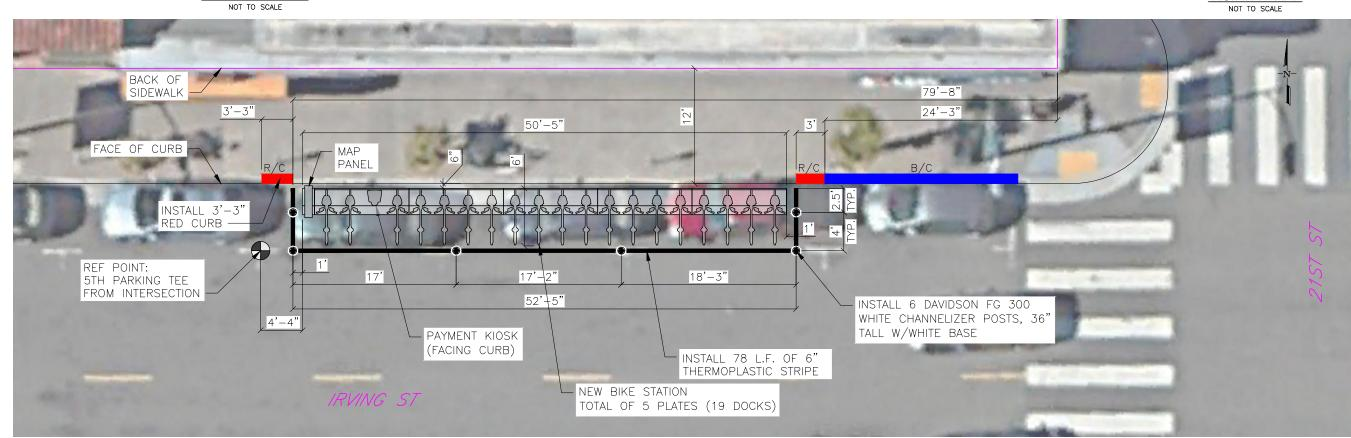
## SITE NOTES

- ON-STREET SITE
- ADJACENT TO CITIBANK (2000 IRVING ST)
- UNMETERED PARKING

M/C = MOTORCYCLE



VICINITY MAP NOT TO SCALE




## SITE PLAN

GIVEN DIMENSIONS TAKE PRECEDENCE OVER SCALED MEASUREMENTS

Ē	REVISIONS											
CADD	NO.	DATE	DESCRIPTION	BY								
0												
П					1							
W												
M												





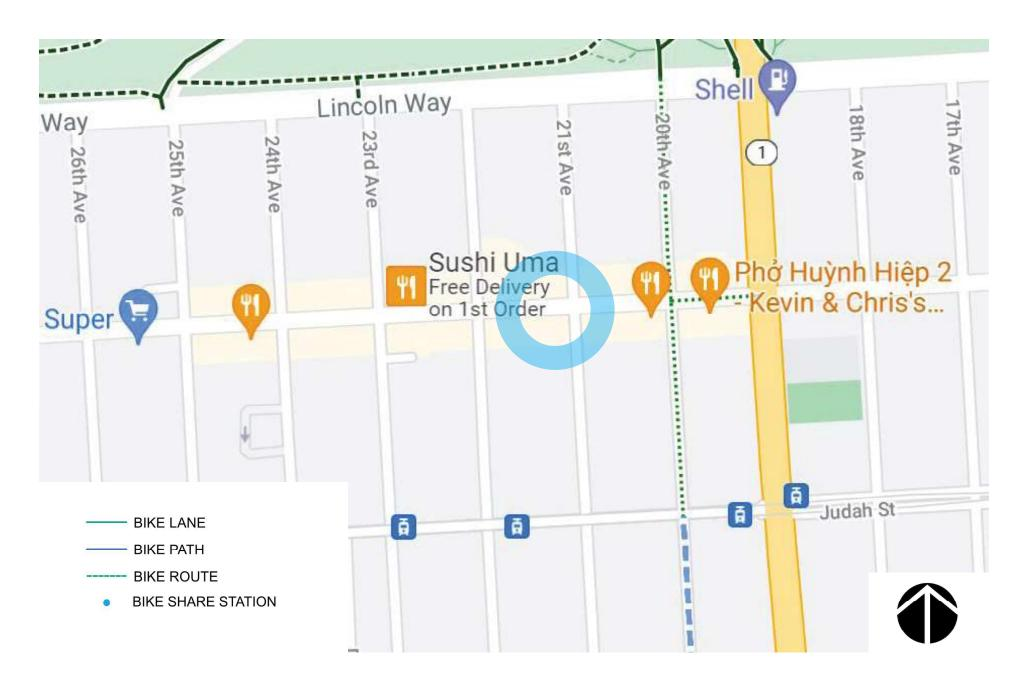






STATION	TYPE:	Standard Off-Street
NOITAT	ID:	SF-M8
PLATES:		5
OCKS:		19
(IOSKS:		1

Station Site and Plan SF-M8 IRVING ST AT 21ST AVE

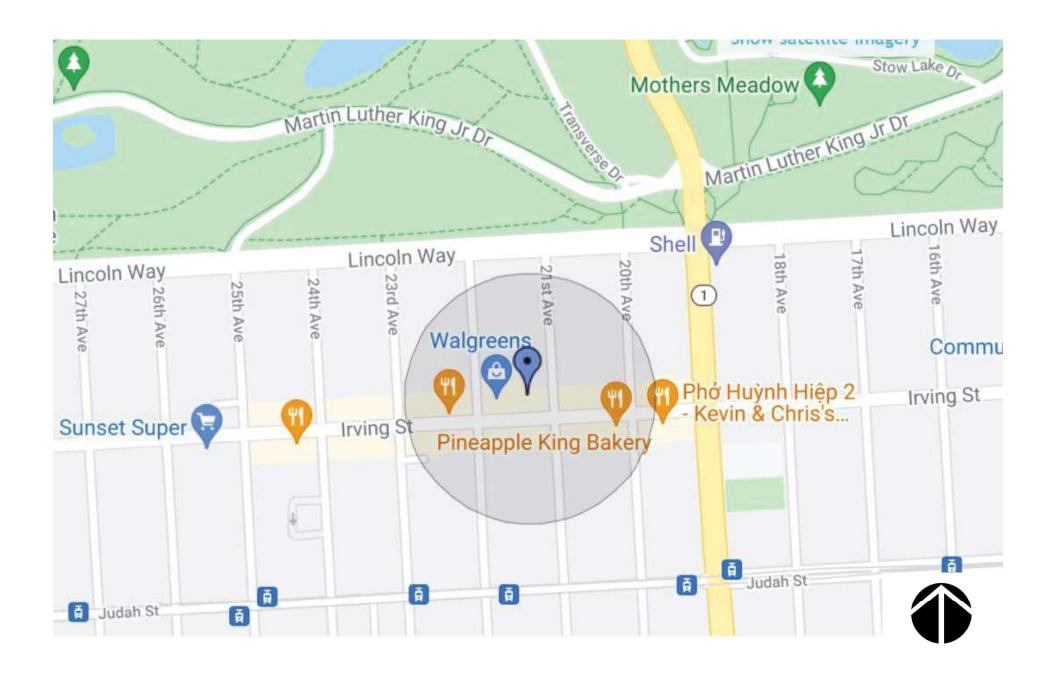




Bay Wheels Bike Facilities Map









Bay Wheels Envista: Documentation of Project Coordination

Screen Capture Date: 08.26.2021

NORTH





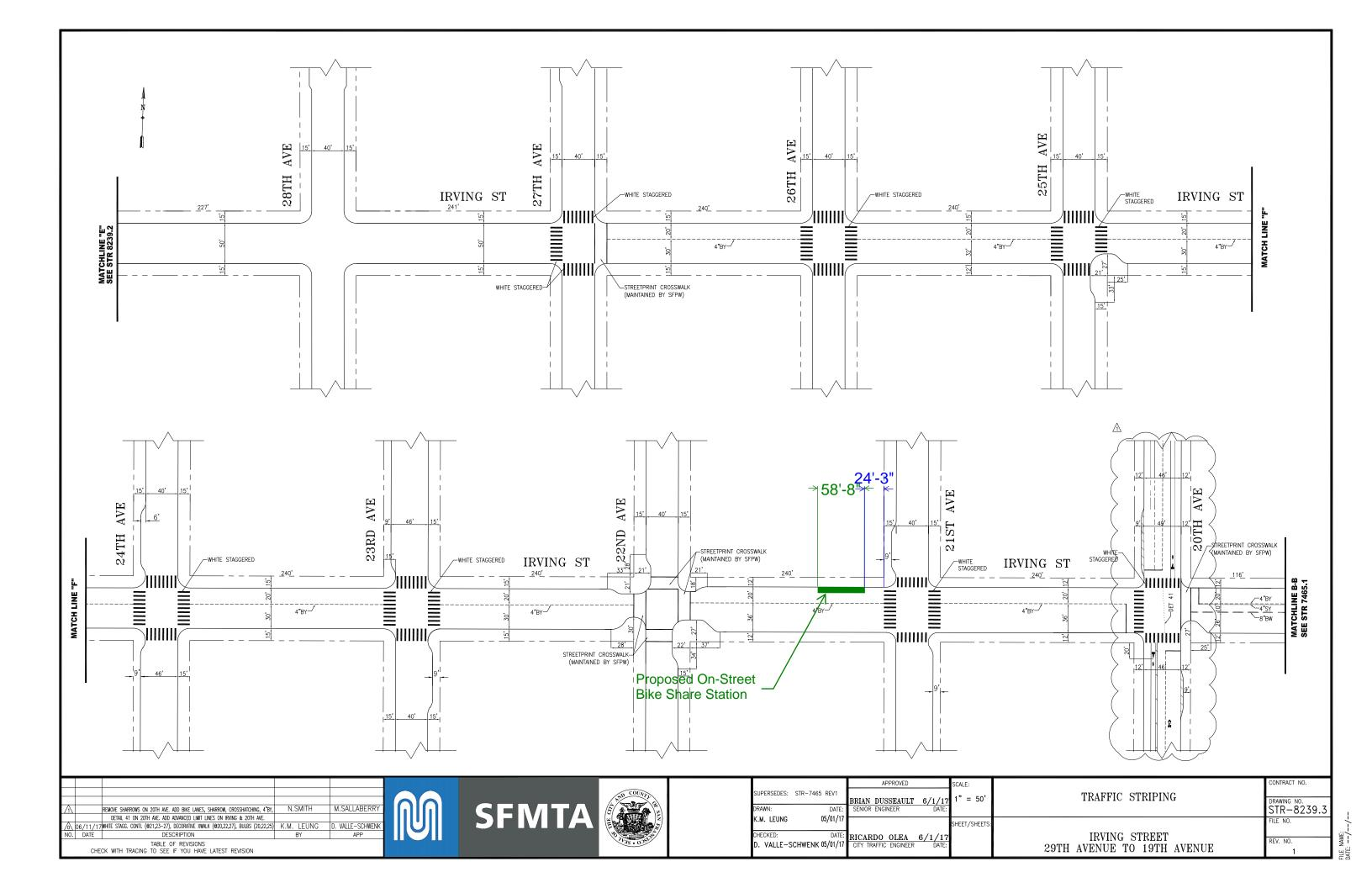


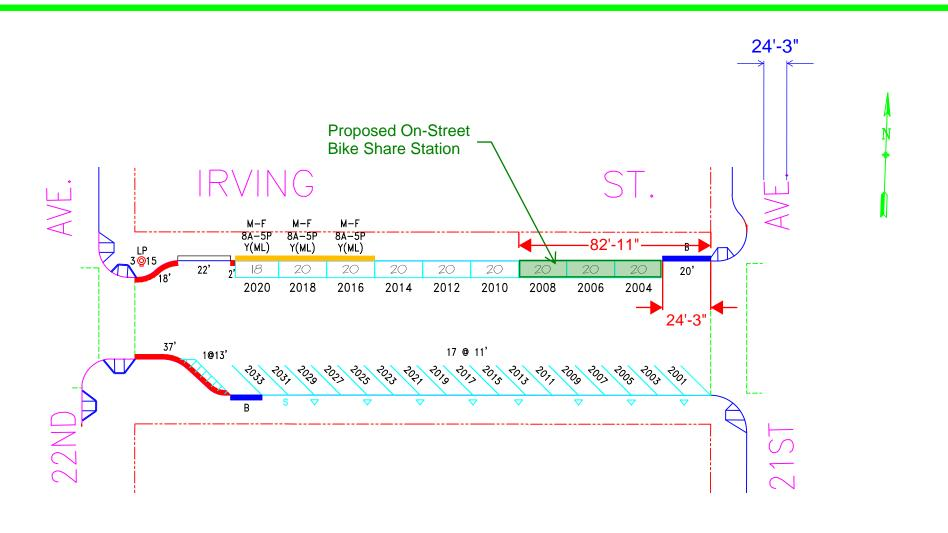
**SOUTH** 

baywheels

WEST

Bay Wheels Photo Array





▽ - TWIN MOUNT S - SINGLE MOUNT

NO. 1a 1.b		2002forl		ore#200	)N )4-20,N <sub>/</sub> 39forBZ,	_	' '	*5691											SA	SAN FRANCISCO MUNICIPAL TRANSPORTAT  CITY AND COUNTY OF SAN FRANCI  PARKING METER SPACES				
- PRE (CHRIT/NOS-	TOW-	-AWAY	METEI	R CT.	(	GENI	ERAL		LO	ADII	٧G		MET	EREI	) SF	PACE	S		IRVING ST. (IRV, 490)					
SIDE	АМ	PM	SS	MS	GMP	MC	TIMES	DAYS	ML	MTL	6-W	15 MIN	30 MIN	1 HR	2 HR	10 HR		TOTAL		`	,	LOCK 0-20XXY		AREA
ODD			17		17		9A-6P	M-SA							17			17	2	IST AV	E. TO 2	22ND AVE.		3
EVEN			9		6		9A-6P	M-SA	3				3		6			9	SCALE: 1"=40		DATE:	4/14/15	BY: <b>JB</b>	

## SF-M8 Irving at 21st Ave Documentation of Outreach

#### Record of Meetings & Correspondence

- Summer/Fall 2020: NP discussed Sunset Expansion with Supervisor Mar's office and sent information about several community outreach events including the Open House and Farmer's Market Outreach
- July 2020: SP emailed organizations about the Sunset Bikeshare Virtual Open House
  - MSNA, POPS, SNBC, GGP, Sunset Rec Center, SDA, OSPRA, SPEAK, OSMPA, West Side Best Side
- September 2020: SP emailed organizations with a survey and expansion update
  - MSNA, POPS, SNBC, GGP, Sunset Rec Center, SDA, OSPRA, SPEAK, OSMPA, West Side Best Side

### <u>Attachments</u>

- Email thread with Supervisor Mar
- Additional Email thread with Supervisor Mar



Neal Patel <nealpatel@lyft.com>

## **Bay Wheels - Sunset District expansion update**

#### Neal Patel <nealpatel@lyft.com>

Wed, Aug 26, 2020 at 4:40 PM

To: "Mar, Gordon (BOS)" <gordon.mar@sfgov.org>, Edward Wright <Edward.W.Wright@sfgov.org>, Bay Wheels Community <community@baywheels.com>, Alex Tourk <tourk@gfpublicaffairs.com>, Jannely Rodriguez <jannely@gfpublicaffairs.com>, Ajouah Grass <ajouah@gfpublicaffairs.com>

Bcc: "Leung, Adrian" <Adrian.Leung@sfmta.com>

Hello Supervisor Mar and Edward.

Hope you both are doing well. Supervisor, I hope you're feeling well and in good spirits. I appreciate your transparency and your comments on your recent COVID diagnosis and wish you a speedy recovery.

We are sending out the following community update to our stakeholders on Friday morning and I wanted to give you all a heads up. We've been busy the last few months and will be sharing a summary of what we've heard and some proposed changes to the bikeshare network.

It would be great if you could include a quick blurb about our expansion efforts and link to the recorded Zoom workshops in your next newsletter.

Please let us know if you have any questions.

#### Community Update

I hope you're well! I wanted to share an update on expanding the bikeshare program to the Sunset District. Over the past few months, my team has been gathering a variety of input from the Sunset community to understand how to best bring bikeshare stations to the neighborhood. We've engaged with over 300 people through <u>neighborhood outreach</u> and virtual forums and are learning a lot from the community. Through this outreach, we've identified 10 locations for bikeshare stations that we believe will best serve the Sunset. Please see below for more details on the outreach to date and what we've learned so far.



## **Next Steps for D4 Bikeshare Stations**

### Neal Patel <nealpatel@lyft.com>

Thu, Mar 4, 2021 at 1:12 PM

To: Edward Wright <Edward.W.Wright@sfgov.org>, "Mar, Gordon (BOS)" <gordon.mar@sfgov.org> Cc: "Leung, Adrian" <Adrian.Leung@sfmta.com>, Bay Wheels Community@baywheels.com>

Hi Supervisor Mar and Edward

I hope you are doing well. I wanted to follow up with you all to discuss next steps for the Bay Wheels bikeshare expansion into D4. You may be aware that Stefania Pombo was laid off along with several others on our team late last year. I'll be your primary contact as we move forward. Before she left the group, Stefania engaged with business owners and neighbors directly adjacent to the draft list of bikeshare stations that came from the initial community outreach phase.

Before we proceed, we would like to check in with your office to see if you support the stations that we have listed as "On Track". Our intention would be to re-site those stations we've indicated as "Re-site" so we have a full, supported list of stations for the District to bring to SFMTA Public Hearing.

Please see below for notes - happy to schedule time for a call if you'd like to discuss this.

Station Intersection	Status	Notes & Feedback to Date
La Playa St at Lincoln Way	On track	Rodeway Inn & Suites shared support for the station by their hotel. Mailers were sent to residences across the street. No feedback to date.
44th Ave at Judah St	Possible resite - looking for feedback from Supervisor Mar	Owner of Maxwell Window Shades opposed to the sidewalk station location due to concerns of loitering and building/sidewalk maintenance. Option 1: Keep station in current proposed location to minimize parking conversion in the area.  Option 2: Resite station to nearby on-street location to alleviate the owner's concerns.
43rd Ave at Lawton St	On track	Andytown supportive of station location to alleviate bikeshare use of their existing corral. Sunset Church concerned the station would cause further congestion and draw unwanted attention to the area. The bikeshare program recommends moving forward with this station and working with Sunset Church on any issues.
Great Hwy at Noriega St	On track	SFRPD shared support for the station by their property. Mailers were sent to residences across the street. 3 emails received with concerns around parking conversion and the potential effects of poor climate on the bikes.
45th Ave at Noriega St	On track	Lyft has sent mailers, called, and emailed the adjacent business Papa Mak's Burgers. No response received to date. Lyft recommends moving the site forward and continuing with outreach to surrounding neighbors.
Ortega St at 40th Ave	On track	Location pending review by SFPL Leadership team.
30th Ave at Noriega St	On track	Safeway manager is fine with the station location. Mailers were sent to residences across the street and nearby businesses at the intersection. One

		email received with concerns around the proposed station density and resulting parking conversion.
26th Ave at Noriega St	Resite	Adjacent orthodontist office/property owner is opposed to the station due to parking conversion and feelings that their clients would not be served by the bikes. Lyft recommends relocating the proposal across the street to the west side of 26th Ave, by Citibank, to alleviate concerns of adjacent parking conversion by the orthodontist.
21st Ave at Noriega St	Resite	Adjacent restaurant HD Yunnan Rice Noodle opposed to the station location. Lyft recommends relocating the proposal to the west side of 21st Ave, north of Noriega, adjacent to North East Medical Services.
Irving St at 18th Ave	On track	Location pending review by SFPL Leadership team.

## **Neal Patel**

Community Affairs Manager Lyft Bikes and Scooters, SF Bay Area





We distributed an online survey to understand existing transportation patterns in the neighborhood, what the perceived benefits and areas for improvement are for the program, and where the community is interested in seeing bikeshare stations. A summary of the survey results is <u>available here</u>.

We also hosted a series of <u>Open Houses</u> to educate about the program and collect feedback on a draft network based on initial survey results. The first open house was focused around understanding the needs of small businesses; the second was open to the wider neighborhood and community. If you were unable to attend, below are recordings of the open house presentation in English and Cantonese:

<u>Sunset Expansion Open House – ENGLISH</u> Password: HRS?9pn! <u>Sunset Expansion 開放參觀日 – CANTONESE (廣東話)</u> Password: 7#?6HDnP

Attached is the <u>bikeshare station network</u> we are now proposing for the neighborhood, taking into account the feedback we've received through the survey and open houses. Specifically, common themes in feedback in designing this network were to have:

- · Stations along Noriega
- More Great Hwy connections
- · More than 7 stations
- Station that connects to the Outer Sunset Farmer's Market and Mercantile around 37th/Ortega
- Stations that minimize car parking conversion where possible

Next steps are to continue collecting feedback on this map, so please feel free to review the station locations, share with your networks, and let me know if there are any questions! I'd be happy to schedule some time to chat or join an upcoming virtual meeting if there's interest.

A special thanks to our partners for their efforts in supporting bikeshare and outreach in the Sunset, specifically:

- District 4 Supervisor Gordon Mar
- SFMTA
- Great Highway Park
- Outer Sunset Farmers Market & Mercantile
- West Side = Best Side!

--

### **Neal Patel**

Community Affairs Manager Lyft Bikes and Scooters, SF Bay Area 415-264-0840



### 4 attachments



OpenHouse\_Sunset\_July2020\_2.PNG 740K



SunsetMercantile\_August2020\_2.jpg 2336K



D4 Proposed Network Map 8-20.pdf 9275K



# SAN FRANCISCO PLANNING DEPARTMENT

S POSTED

# **Notice of Exemption**

Suite 400 San Francisco, CA 94103-2479

Approval Date: December 18, 2015

Case No.:

2015-005492ENV, SFMTA Bay Area Bicycle Share Project

Project Title: Citywide in San Francisco, primarily within the

public right-of-way

Zoning: Not applicable, primarily in the public right of way

Block/Lot: Not applicable, primarily in the public right of way

Lot Size: Not applicable, primarily in the public right of way

Lead Agency: San Francisco Planning Department Project Sponsor: Heath Maddox, San Francisco Municipal Transportation Agency

415-701-4789

heath.maddox@sfmta.com Staff Contact: Debra Dwyer

415-575-9031

debra.dwyer@sfgov.org

County Clerk, City and County of San Francisco

City Hall Room 168

1 Dr. Carlton B. Goodlett Place

1650 Mission St.

Reception:

415.558.6378

Fax: 415.558.6409

Planning Information:

415.558.6377

To:

San Francisco, CA 94102

**ENDORSED** 

Deputy County Clerk

Pursuant to the California Environmental Quality Act (CEQA), the Guidelines of the Secretary for Resources, and San Francisco requirements, this Notice of Exemption is transmitted to you for filing. At the end of the posting period, please return this Notice to the Staff Contact with a notation of the period it was posted.

Attached fee:

\$60 filing fee

#### PROJECT DESCRIPTION:

The San Francisco Municipal Transportation Agency (SFMTA) proposes to implement a city-wide bicycle sharing system in San Francisco as part of the regional Bay Area Bicycle Share (BABS) system described in detail below. The current regional bicycle share system in San Francisco is a pilot project managed by the Bay Area Air Quality Management District (BAAQMD). The regional BABS system will transfer to the Metropolitan Transportation Commission (MTC) for program oversight at the end of 2015. As part of a BABS pilot project initiated on August 29, 2013, the system operator installed approximately 35 bicycle share stations with input from the SFMTA, comprising 350 bicycles within the public right-of-way, located generally in the northeast section of the City. The proposed project would maintain and upgrade the existing 35 pilot bicycle share stations, and expand the BABS system within San Francisco to comprise a total of approximately 450 stations and 4,500 bicycles across the City and County of San Francisco (San Francisco).

## **DETERMINATION:**

The City and County of San Francisco decided to carry out or approve the project on December 18, 2015. The San Francisco Board of Supervisors (BOS) approved a coordination agreement with the Metropolitan Transportation Commission (MTC), other local partners in the East and South Bay, and the bicycle share operator to carry out the Bay Area Bicycle Share Program, which would be overseen in San Francisco by the San Francisco Municipal Transportation Agency (SFMTA) on December 8, 2015. The agreement was provided to Mayor Lee for his signature and becomes effective upon signing or when ten days have passed. A copy of documents related to this action may be examined at the San Francisco Board of Supervisors, City Hall, 1 Carlton B. Goodlett Place Room 244, San Francisco, CA, 94102 in File Number 151144.

1.	An Exemption from Environmental Review has been prepared pursuant to the CEQA under:	provisions	of
	Ministerial (Sec. 21080(b)(1); 15268)	•	
	Declared Emergency (Sec. 21080(b)(3); 15269(a))		
	Emergency Project (Sec. 21080(b)(4); 15269(b)(c))		
	X Categorical Exemption, Class 3, Section 15303		
	Statutory Exemption, State code number:		
	Community Plan Exemption (Sec. 21083.3; 15183)		

2. This project in its approved form has been determined to be exempt from environmental review because it would result in the installation of up to 450 bicycle sharing stations throughout San Francisco, primarily within the public right-of-way and on some parcels. The proposed individual stations are portable, modular, and would be solar and battery powered, and would thus not involve excavation or utility connections. The bicycle sharing station equipment is small in scale and massing relative to surrounding buildings or sites. Bicycle facilities and infrastructure are common sights within the urban environment. There would be no potential for significant environmental impacts at either a project or cumulative level. Therefore, the proposed project would be exempt from environmental review under Class 3.

John Rahaim Planning Director

By Sarah B. Jones

**Environmental Review Officer** 

December 22, 2015

cc: Heath Maddox, SFMTA Interested parties