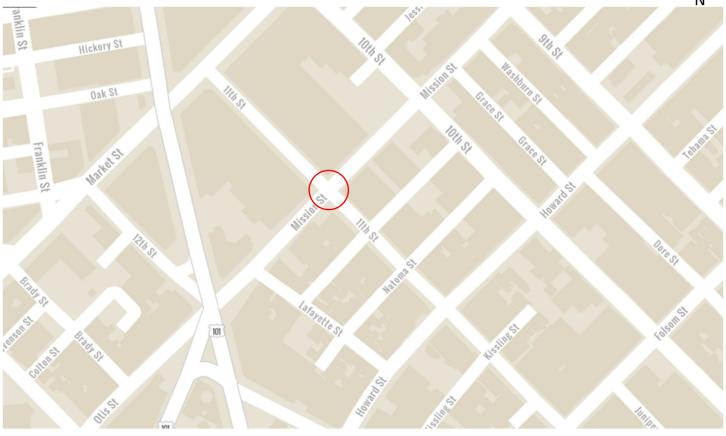
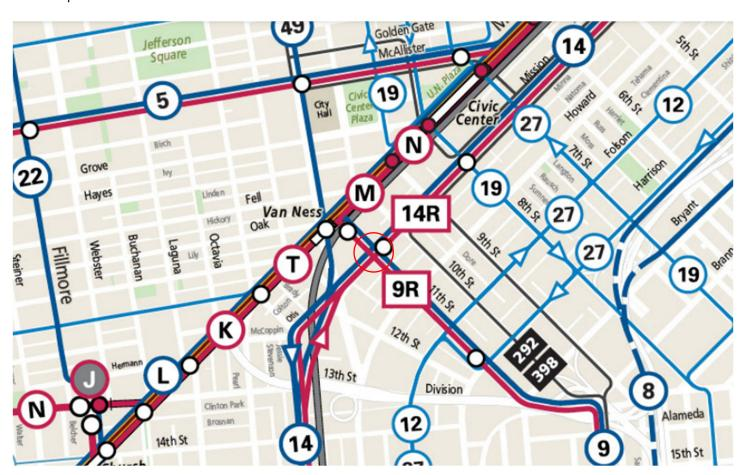
SFMTA - TASC SUMMARY SHEET

PreStaff_Date: 8/26/2021	Public Hearing Cons	sent	No objections:							
Requested_by: SFMTA	Public Hearing Regi	ular	Item Held:							
Handled: Hester Yu ズズ	Informational / Othe	r	Other:							
Section Head : CL MA & CL	PH - Consent									
Location: Mission Street at 11th Street										
Subject: Taxi Exemption for Right Lane Must Turn Right										
PROPOSAL / REQUEST: ESTABLISH – RIGHT LANE MUST TUR Mission Street, eastbound, at 11th Stree		ND TAXI								
This proposal adds a taxi exemption to a previously legislated "Right Lane Must Turn Right Except Muni".										
(Supervisor District 6)										
Hester Yu, hester.yu@sfmta.com										
BACKGROUND INFORMATION / CO	MMENTS									
Mission St eastbound, west of 11th Street, is two travel lanes. Mission St eastbound, east of 11th Street is two travel lanes, with a transit only curbside lane.										
Collision history (past 5 years): - 8 traffic collisions (1 collision in eastbound direction, broadside) - 31 transit collisions - 17 for 14/14R/14X (along Mission St) - 7 for 47 (along Mission St)										
Routes: On Mission: 14 Mission, 14 Mission Rapid	d									
Traffic counts: 2/2016 PM Mission EBT: 220 Mission EBR: 28										
HEARING NOTIFICATION AND PRO	_	_	MENTAL CLEARANCE BY: A Attached Pending							




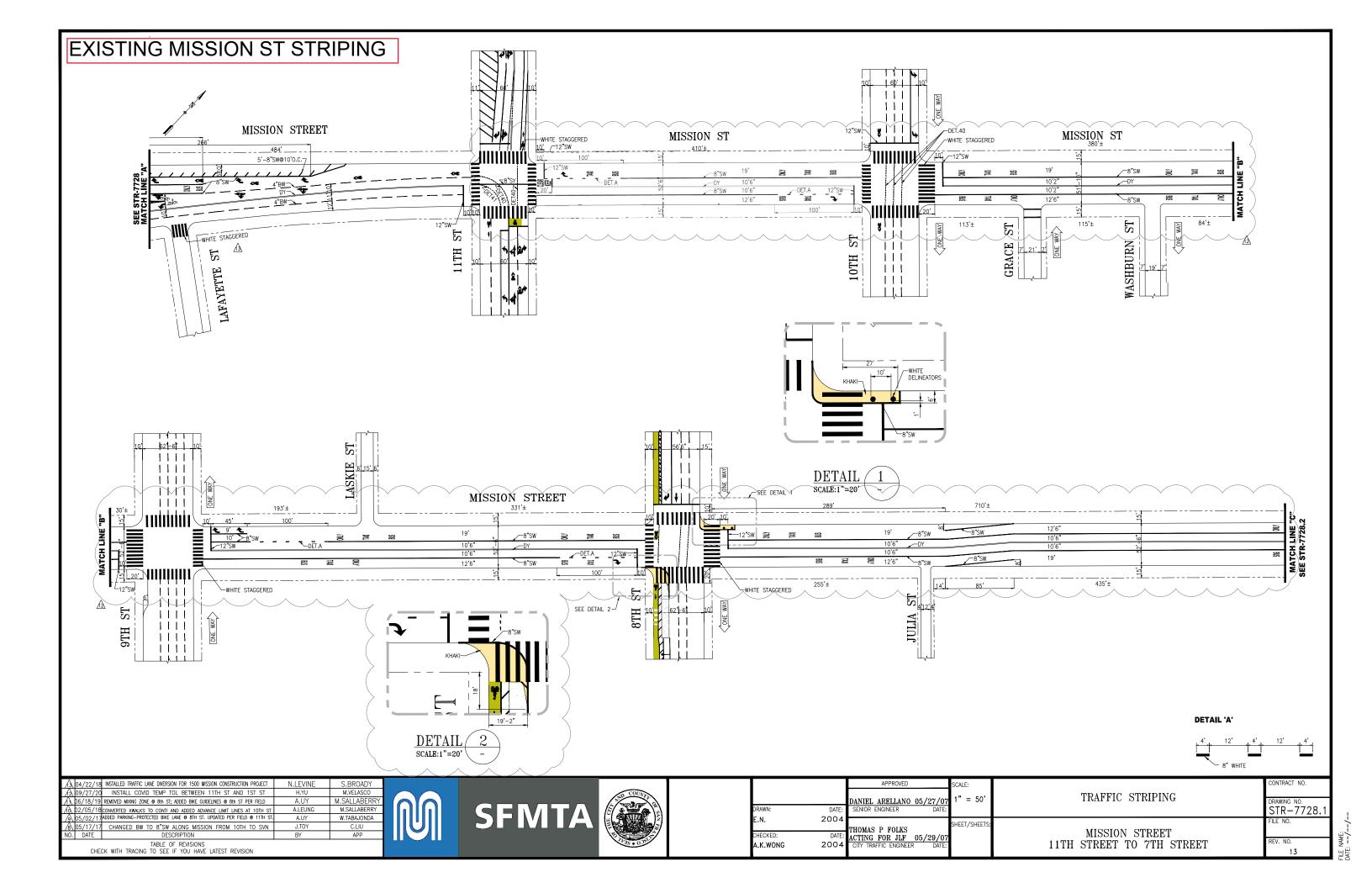


Muni Map

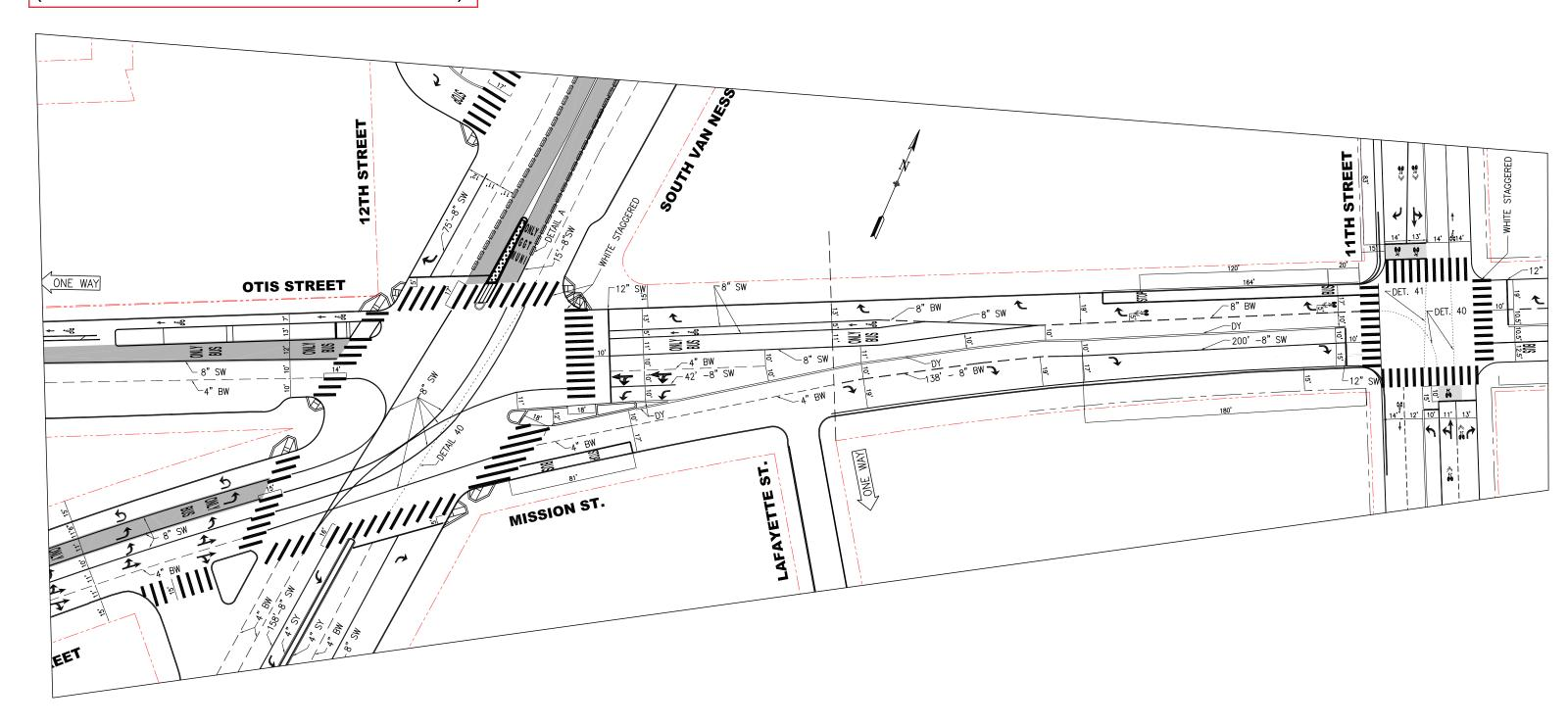


Mission Street at 11th Street, facing east

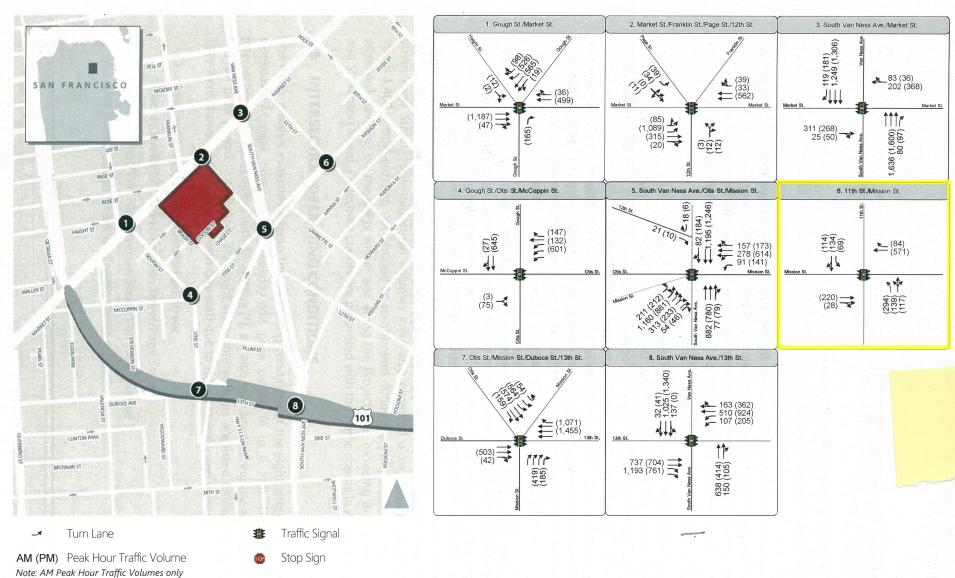




PROPOSED MISSION ST STRIPING (AFTER VAN NESS BRT PROJECT)



Turning movement counts taken in teb 2016.





presented for intersections 3, 6, and 8.

Figure 5 Existing Peak Hour Turning Movement Volumes, Lane Configurations, and Traffic Controls

TransBASE Internal Dashboard

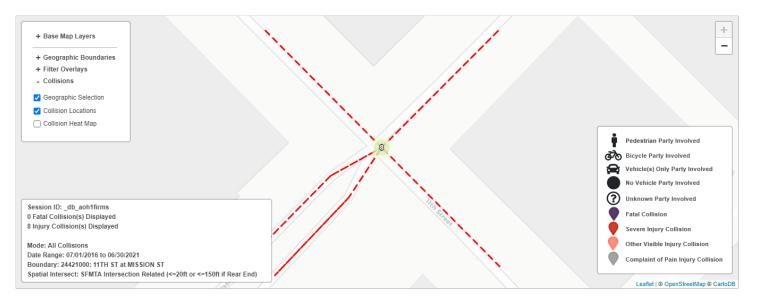
Geographic Extent: 24421000: 11TH ST at MISSION ST

Spatial Intersect: SFMTA Intersection Related (<=20ft or <=150ft if Rear End)

Data Range: 07/01/2016 to 06/30/2021

Pull Date: 8/10/2021

Geographic Extent



TransBASE Internal Dashboard

Geographic Extent: 24421000: 11TH ST at MISSION ST

Spatial Intersect: SFMTA Intersection Related (<=20ft or <=150ft if Rear End)

Data Range: 07/01/2016 to 06/30/2021

Pull Date: 8/10/2021

Collision/Party/Victim Table Showing 1 to 8 of 8 entries

Count of Fatal Collisions: 0

Count of Non-Fatal Injury Collisions: 8

Total Count of Fatal/Non-Fatal Injury Collisions: 8

Case ID	Collision Date	Collision Time	Day of Week	Primary Road	Secondary Road	Distance	Direction	Party 1 Type	Party 1 Direction of Travel	Party 1 Movement Preceeding Crash	Party 2 Type	Party 2 Direction of Travel	Party 2 Movement Preceeding Crash	Vehicle Code Violation	Highest Degree of Injury	Type of Collision	Motor Vehicle Involved With	Weather	Lighting
210396316	06/24/2021	18:27	Thursday	MISSION ST	11TH ST	0	Not Stated	Other	West	Proceeding Straight	Driver	North	Stopped	CVC 21235(g)	Injury (Complaint of Pain)	Broadside	Other Motor Vehicle	Clear	Daylight
210219940	04/09/2021	14:42	Friday	MISSION ST	11TH ST	0	Not Stated	Driver	East	Proceeding Straight	Driver	North	Proceeding Straight	CVC 21453(a)	Injury (Complaint of Pain)	Broadside	Other Motor Vehicle	Clear	Daylight
210180200	03/22/2021	15:26	Monday	11TH ST	MISSION ST	0	Not Stated	Driver	West	Proceeding Straight	Pedestrian	South	Making Left Turn	CVC 22350	Injury (Other Visible)	Vehicle/ Pedestrian	Pedestrian	Clear	Daylight
210084226	02/06/2021	14:04	Saturday	11TH ST	MISSION ST	0	Not Stated	Driver	South	Other	Pedestrian	South	Proceeding Straight	CVC 21954(a)	Injury (Complaint of Pain)	Sideswipe	Pedestrian	Clear	Daylight
190598781	08/14/2019	20:30	Wednesday	MISSION ST	11TH ST	0	Not Stated	Pedestrian	East	Stopped	Driver	West	Proceeding Straight	CVC 21954(a)	Injury (Complaint of Pain)	Vehicle/ Pedestrian	Pedestrian	Not Stated	Dark - Street Lights
190101215	02/10/2019	03:20	Sunday	MISSION ST	11TH ST	0	Not Stated	Driver	North	Proceeding Straight	Driver	West	Proceeding Straight	CVC 21453(a)	Injury (Complaint of Pain)	Not Stated	Other Motor Vehicle	Raining	Dark - Street Lights
190002839	01/02/2019	08:14	Wednesday	MISSION ST	11TH ST	0	Not Stated	Bicyclist	West	Traveling Wrong Way	Driver	North	Making Right Turn	CVC 21453(a)	Injury (Complaint of Pain)	Broadside	Bicycle	Clear	Daylight
161059425	11/30/2016	12:42	Wednesday	11TH ST	MISSION ST	0	Not Stated	Driver	North	Stopped In Road	Driver	West	Making Left Turn	CVC 22101(d)	Injury (Complaint of Pain)	Sideswipe	Other Motor Vehicle	Clear	Daylight

TransBASE Internal Dashboard

Geographic Extent: 24421000: 11TH ST at MISSION ST

Spatial Intersect: SFMTA Intersection Related (<=20ft or <=150ft if Rear End)

Data Range: 07/01/2016 to 06/30/2021

Pull Date: 8/10/2021

Metadata Information

Collision Filters

Database Source: TransBASESF.org
Database Pull Date: 8/10/2021
Collision Level: Injury Collisions
Boundary: 24421000: 11TH ST at MISSION ST
Collision Dates: 07/01/2016 to 06/30/2021
Collision Dates: 07/01/2016 to 06/30/2021
Collision Distance: Any Distance
Collision Distance: Any Distance
Collision Severity Filter(s): No Restrictions
Primary Collision Factor Filter(s): No Restrictions
Collision Type Filter(s): No Restrictions
Intersection/ Midblock: SFMTA Intersection Related (<=20ft or <=150ft if Rear End)

Party Filters

Party Involved Type: No Restrictions
Party Involved Gender: No Restrictions
Party Involved Gender: No Restrictions
Party Involved Age: No Restrictions
Party Involved Sobriety: No Restrictions
Party Involved Condition: No Restrictions
Party Involved Direction of Travel: No Restrictions
Party Involved Safety Equipment 1: No Restrictions
Party Involved Safety Equipment 2: No Restrictions
Party Involved Safety Equipment 2: No Restrictions
Party Involved Other Associated Eactors: No Restrictions

Party Involved Other Associated Factors : No Restrictions
Party Involved Movement Preceding Collision: No Restrictions

Party Involved Vehicle Type: No Restrictions Party Involved Race: No Restrictions Party Involved Special Info: No Restrictions

Victim Filters

Victim Involved Role: No Restrictions
Victim Involved Degree of Injury: No Restrictions
Victim Involved Age: No Restriction
Victim Involved Seating Position: No Restrictions
Victim Involved Safety Equipment: No Restrictions
Victim Involved Ejected: No Restrictions

Environmental Filters

Neaest Traffic Control: No Restriction Intersecting Speed Limit: No Restriction Intersecting Network: No Restriction Intersecting Street Class: No Restriction Weather Description: No Restrictions Lighting Description: No Restrictions