SFMTA - TASC SUMMARY SHEET

| PreStaff_Date: 7/22/2021 | Public Hearing | Consent | No objections: | | | | | | | | | |
|---|--|------------|--|--|--|--|--|--|--|--|--|--|
| Requested_by: SFPW-BSM Handled: Larry Yee | Public Hearing | Regular | Item Held: | | | | | | | | | |
| Section Head BW | Informational / PH - Regular | Other | Other: | | | | | | | | | |
| Location: 9th Street, between Howard Street and Natoma Street | | | | | | | | | | | | |
| Subject: Street Improvements | | | | | | | | | | | | |
| PROPOSAL / REQUEST: RESCIND – TOW-AWAY, NO STOPPING, 4PM TO 7PM, MONDAY THROUGH FRIDAY 9th Street, east side, between Howard Street and Natoma Street | | | | | | | | | | | | |
| ESTABLISH – RED ZONE 9th Street, east side, from Howard Street to 32 feet northerly (removes 2 metered spaces) | | | | | | | | | | | | |
| (Supervisor District 6) | | | | | | | | | | | | |
| Proposal to modify parking regulations due to sidewalk improvements for the new 1288-1298 Howard Street development. | | | | | | | | | | | | |
| Larry Yee; Larry,Yee@sfmta.com | | | | | | | | | | | | |
| | | | | | | | | | | | | |
| | | | | | | | | | | | | |
| BACKGROUND INFORMATION / CO | MMENTS | | | | | | | | | | | |
| BACKGROUND IN ORWIATION / CC | NAME OF THE PROPERTY OF THE PR | | | | | | | | | | | |
| | | | | | | | | | | | | |
| | | | | | | | | | | | | |
| | | | | | | | | | | | | |
| | | | | | | | | | | | | |
| | | | | | | | | | | | | |
| | | | | | | | | | | | | |
| | | | | | | | | | | | | |
| UEADINO NOTICIO ATIONI AND TO | 20500110 110555 | EAN (150:: | MENTAL OF FARMOR BY | | | | | | | | | |
| HEARING NOTIFICATION AND PRO | JUESSING NOTES: | | MENTAL CLEARANCE BY: □ Attached □ Pending | | | | | | | | | |

Tom, Jeffrey

From: Abella, Michael (DPW) <michael.abella@sfdpw.org>

Sent: Monday, September 18, 2017 2:53 PM

To: Balmy, Alec (FIR); Bhat, Mabal (PRT); Brown, Richard (FIR); Calleros, Deanna (DPW); Capt. Micki Jones;

Chee, Maurice (DPW); Cisneros, Fernando (DPW); City Distribution Division; Cushing, Stephanie (DPH); DPW, Urbanforestry (DPW); Dusseault, Brian; Elisaia, Terry; Fedigan, Ketty (FIR); Flynn, Jeffrey; Folks, Tom; Fong, Lynn (DPW); Froehlich, David (DPW); Galli, Phil (DPW); Geller Diamant, Shari (PUC); Guzman, Raymond (FIR); Henderson, Brian (PUC); Ho, Edward (PUC); Hoblitzelle, Win; Jensen, Kevin (DPW); Kam, Hayden (PUC); Kjelsberg, Eric (DPW); Kong, Ramon (DPW); Kwong, Kenneth; Kyaw, Matt (PUC); Lam, Samuel; Langit, Neville (PUC); Lee, Richard (DPW); Lee-Robbins, Linda (DPW); Lipps, Tim; Lui, Raymond (DPW); Mar, Eric (DPH); McDaniels, Chris (PUC); Muros, Roman (PUC); Olea, Ricardo; patricia.maurice@dot.ca.gov; Ramirez, Jannette P@DOT; Rivera, Anthony (FIR); Russell, Rosanna (PUC); Shahamiri, James; Sherie George; streetlights@sfwater.org; Stringer, Larry (DPW); Tabajonda, Will; Tran, Michael (PUC); Tse, Bernie (DPW); Weden, Martita Lee (DPH); Williams, Maurice (DPW);

Wong, Cliff (DPW); Wong, Lesley (DPW); Wong, Norman

Cc: BART Investigations; Bill Hoover; Brad Enea; Bryan Lantz; Carolina Soria; Chad Auchey; Daniel Grow;

Dave Womack; David Scott; Dean Boyers; Diana Abiinante; Eric Alm; ExteNET System; General ATT; Huan Huynh; Jeff Castaneda; Jesse Schofield; Jim Penney; John Klavdianos; Joseph Nicholas; Joshua Fredriksson; Karen MCKean; Ken Booker; Level 3; Luis Garcia; Lynn Sousa; Maria Guzman; Maria Torres; Michael Romero; Olaf Maass; Pam Brown; Pamela Connelly; Patricia Schuchardt; Paul O'Leary;

Robert Salazar; Russell Mix; steve leohner; Steven Ray; Verizon/MCI; Wave SF Utility Requests

Subject: Proposed sidewalk changes located at 1298 Howard Street, fronting AB 3728 Lots 019, 024, 025, 086,

& 087

Attachments: Cover Letter.pdf; Sidewalk Legislation Application.pdf; Plans.PDF; SFFD Turning Exhibits.PDF; Site

Plan.PDF; Photos.PDF; Circulation Letter.pdf

The Office of the City and County Surveyor has received a request from Bruce Baumann & Associates, to change the official sidewalk width along the northeasterly side of 9th Street between Howard Street and Natoma Street, at the northerly corner of intersection of 9th Street and Howard Street, and along the northwesterly side of Howard Street between 8th Street and 9th Street, fronting AB 3728 Lots 019, 024, 025, 086, & 087. The attached plans show the specific location.

The proposed sidewalk changes are in conjunction with the proposed construction of 6-story, mixed-use building. The proposed sidewalk widening and narrowing were requested by the Streetscape Design Advisory Team (SDAT). In addition, the proposed sidewalk width changes are intended to be consistent with the Better Streets Plan.

Special notes for the Project:

- 1. An existing catch basin and low pressure fire hydrant within the extent of project limits.
- 2. A proposed tree wells and transformer vault within the extent of project limits.
- 3. A lot of existing utility structures or facilities within the extent of project limits will be protected in-place, adjusted to finish grade, and to be removed.
- 4. A proposed 1 parking spot will be removed.

For questions regarding the design, please contact Joseph McCue at (510) 724-3388 or joseph.mccue@lukassociates.com.

Please inform us within 30 days, whether or not you have any objections to this proposal or if you need additional time/information for review. In the event that you must refer the documents to a public hearing, or a departmental committee, please notify us with the date and time of the scheduled hearing.

Should you have any objections, please state them in writing and include any pertinent maps or other documentation. If you have no objections, please state so by return letter or email.

Your prompt response to this request is appreciated. If you have any questions, please call or email me at (415) 554-5794 or michael.abella@sfdpw.org.

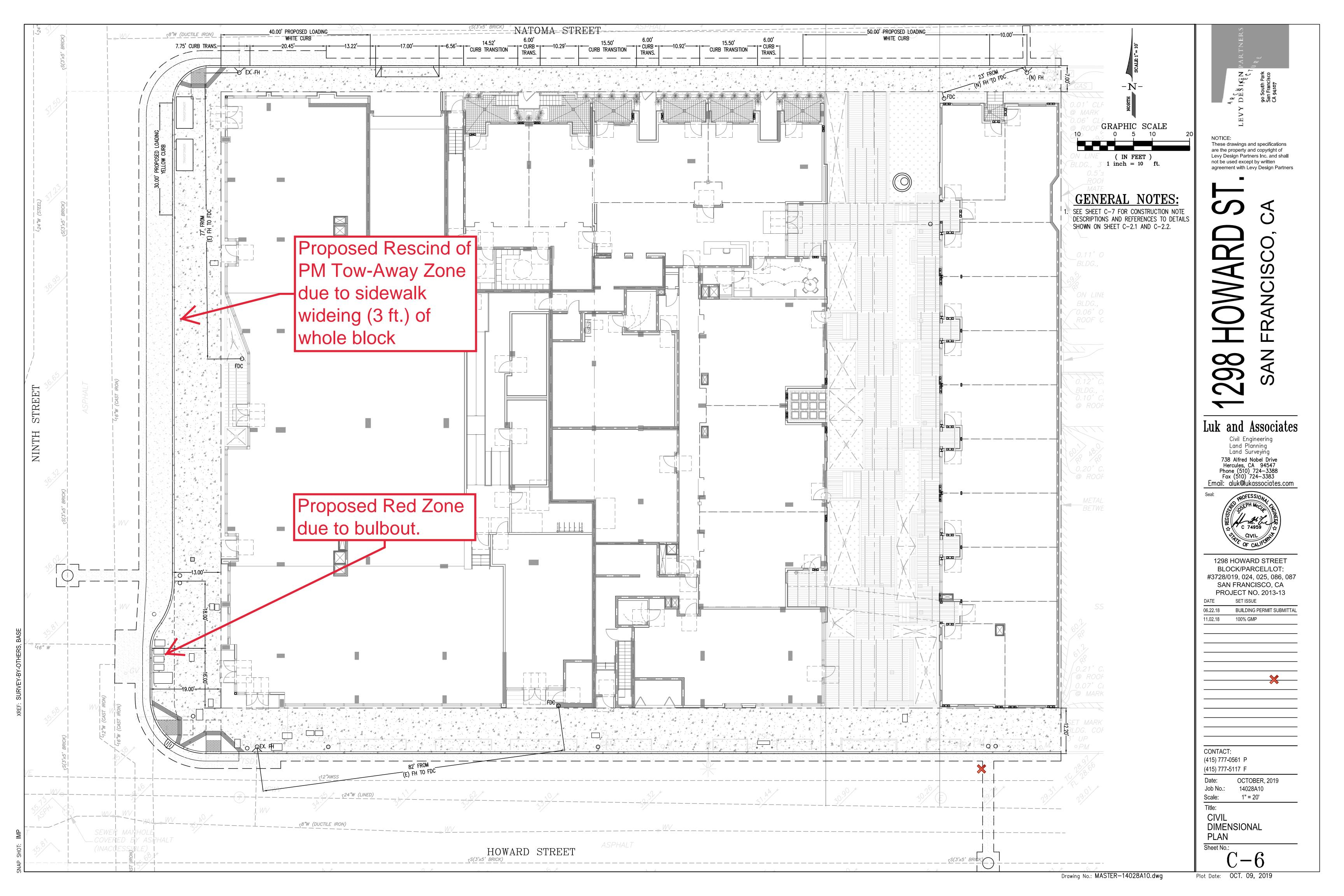
Attachments: Applicant Cover Letter, Sidewalk Legislation Application, Plans, SFFD Turning Exhibits, Site Plan, Photos, and Circulation Letter

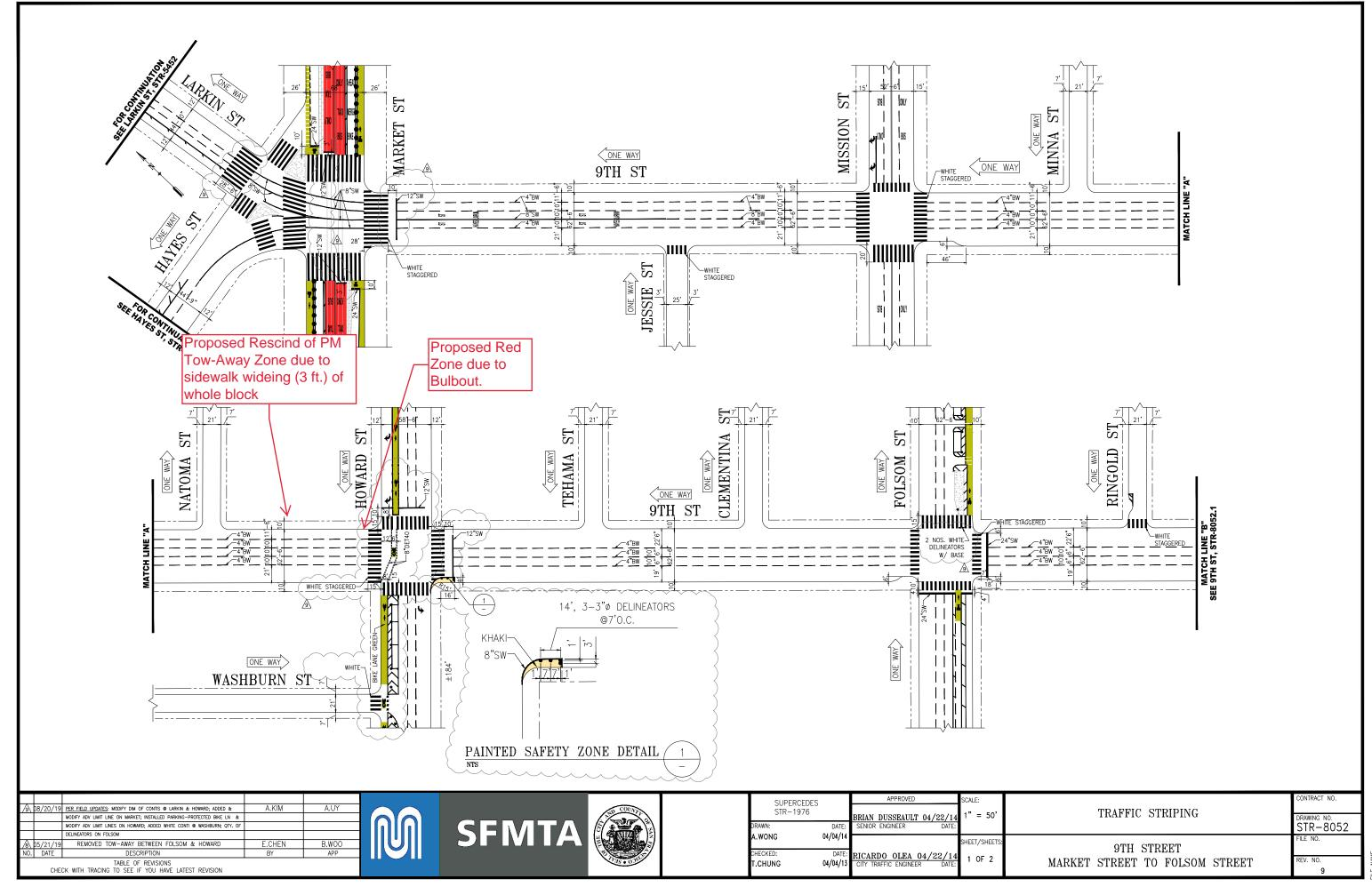
Thank you very much.

Sincerely,

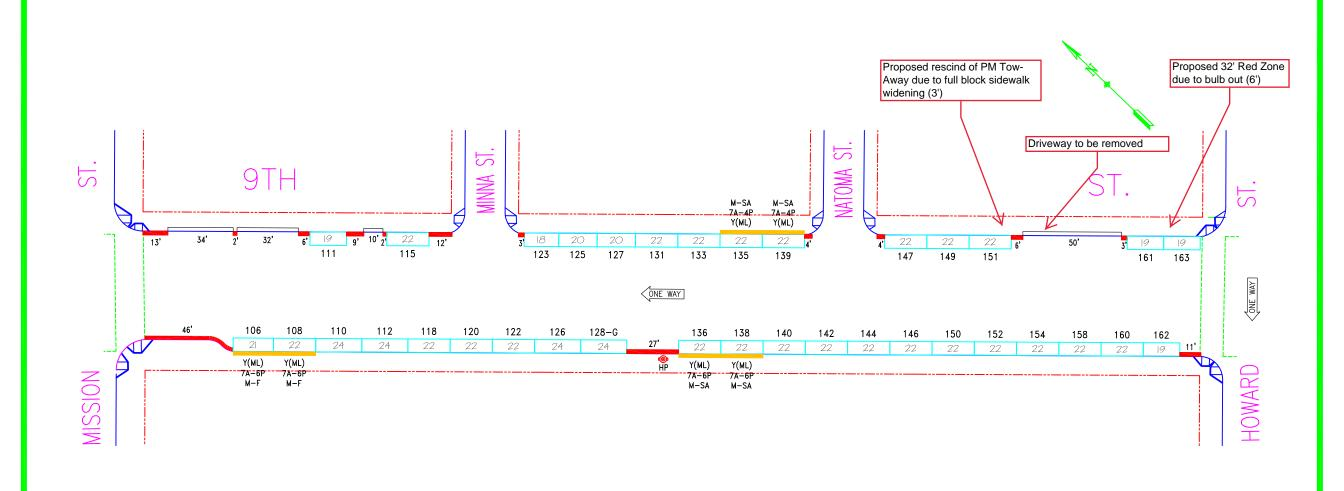


Bureau of Street Use and Mapping | San Francisco Public Works | City and County of San Francisco 1155 Market Street, 3rd Floor | San Francisco, CA 94103 | (415) 554-5794 | sfpublicworks.org · twitter.com/sfpublicworks





LE NAME: VTE: --/--/



| NO. | Establish RZ - W/S, MOS #102 JB 7/30/13 5124 | | | | | | | | | | | | | | | | | | COUNTY OF SERVICE SERV | | NCISCO MUNICIPAL TRA CITY AND COUNTY OF S PARKING METER S | SAN FRANCI | |
|------|--|-------|----|----|-----|----|-----------------|-----------|----|------|-----|----------|--------|---------------|------|-------|--|-------|--|----------|---|------------|---|
| 5 | 5 Establish ML#106,8-W/S(post const. TOW-AWAY METER CT. (| | | | | | 6/24/15 FRAL | 5416 | LO | ADI1 | ۱G | | MET | ETERED SPACES | | | | | 9TH ST. (09S - 209) (100) BLOCK | | | | |
| SIDE | AM | PM | SS | MS | GMP | МС | TIMES | DAYS | ML | MTL | 6-W | 15 MIN 3 | 30 MIN | 1 HR | 2 HR | 10 HR | | TOTAL | | AREA | | | |
| ODD | | 4P-7P | 12 | | 12 | | 7A-4P 7A-6P | M-F SA | 2 | | | | 2 | | 12 | | | 14 | M | ISSION S | ST. TO HOWARD ST. | | 2 |
| EVEN | | | 21 | | 17 | | 7A-6P | M-SA | 4 | | | | 5 | | 16 | | | 21 | scale: 1" = | 50' | DATE: 7/30/31 | ву: ЈВ | |

SF Fire approval of sidewalk legislation

risk' letter? If so, could you describe this process and provide a sample of the documentation required to proceed in this direction?

Joey

Joseph McCue, PE Luk and Associates 738 Alfred Nobel Drive Hercules, CA 94547 Ph: 510.724.3388

Fax: 510.724.3383

PTO: 10/30 through 11/17

From: Law, Chad (FIR) [mailto:chad.law@sfgov.org]

Sent: Friday, October 25, 2019 8:00 AM

To: Joseph McCue

Cc: Wong, Jason (DPW); Eduardo Sagues; yola@homesbyyola.com; hrbora@gmail.com; franco@levydesignpartners.com;

franco@ldparchitecture.com; Bruce Baumann; Jackie Luk

Subject: RE: 1298 Howard GPR

Hi Joey,

SFFD general comments regarding the proposed building height, type, hydrant and FDC locations were provided to DPW Tentative Mapping in May 2019. The SFFD has no objections to the 1298 Howard St Sidewalk Legislation regarding the streetscape dimensions.

Good day,

Chad

Captain Chad Law

San Francisco Fire Department Bureau of Fire Prevention & Investigation 698 Second Street, Room 109 San Francisco, CA 94107 415-558-3300 (Main) 415-558-3306 (Direct) 415-558-3323 (Fax)

415-238-5319 (Cell)

chad.law@sfgov.org



POSTED

Environmental Review

2017-24

SAN FRANCISCO PLANNING DEPARTMENT



APR 07, 2017

Deputy County Clerk

410.000.0016

415.558.6409

415.558.6377

Planning Information:

Notice of Exemption

by: MARIBEL JALDON

Approval Date:

March 2, 2017

Case No.:

2014.0011E

Project Title:

1298 Howard Street

Zoning:

RCD (Regional Commercial), WMUG (West SOMA Mixed Use-General),

and RED-MX (Residential Enclave-Mixed)

55-X and 45-X Height and Bulk Districts

Block/Lots:

3728/019, 024, 025, 086, and 087

Lot Size:

37,125 square feet

Lead Agency:

San Francisco Planning Department

Project Sponsor:

John Kevlin, 1298 Howard LP, 415-567-9000, jkevlin@reubenlaw.com

Staff Contact:

Timothy Johnston, 415-575-9035, timothy.johnston@sfgov.org

County Clerk, City and County of San Francisco

City Hall Room 168

1 Dr. Carlton B. Goodlett Place

San Francisco, CA 94102

Pursuant to the California Environmental Quality Act (CEQA), the Guidelines of the Secretary for Resources, and San Francisco requirements, this Notice of Exemption is transmitted to you for filing. At the end of the posting period, please return this Notice to the Staff Contact with a notation of the period it was posted.

Attached fee:

\$62 filing fee

PROJECT DESCRIPTION:

The project site, consisting of five parcels, is located between Howard and Natoma Streets, along Ninth Street, in the South of Market Neighborhood. The proposed project includes the following: 1) demolition of the existing gas station, fast food restaurant, car wash, and all other improvements onsite; 2) construction of asix-story, 122,900-square-foot mixed use building consisting of 104 dwelling units (19 studios, 36 one-bedroom units, and 49 two-bedroom units), as well as office (12,600 square feet) and restaurant/retail (1,250 square feet) uses; 3) construction of afour-story, 19,600—square-foot residential building consisting of 20 dwelling units (10 studios and 10 two-bedroom townhomes); and 4) construction of two pedestrian bridges that would connect the two buildings at the second floor. The two buildings would be separated by a 30-foot-wide pedestrian alley that would connect with Natoma & Howard Streets.

The 12,600 square feet of office space and 1,250 square feet of the proposed retail space would share a large ground floor space in the main building with frontage on both Howard Street and Ninth Street, but the 1,250 square feet of retail space would be located in a separate portion of the main building fronting Howard Street, with access provided via the pedestrian through-alley. The larger building that would

include the ground-floor commercial space would have six stories and would be 55-feet in height at its tallest point, while the smaller building along the eastern boundary that would only include dwelling units would have four stories and would be 45-feet in height. Common area open space for residents of the project would total 9,520 sq. ft. The project's residential lobby entrance would be located at the pedestrian alley between the two buildings that provide access to the units within the larger building and the upper floors of the smaller building via two bridges at the second floor. The ground floor units within the smaller building would have private stoop entrances that also face onto the pedestrian alley.

The proposed project would include a basement-level parking garage with 71 vehicle parking spaces, eight car-share spaces, and three service vehicle spaces. The proposed project would also provide a total of 188 Class 1 bicycle parking spaces, 31 Class 2 bicycle parking spaces, two showers, and 14 lockers. Subject to review and approval by the San Francisco Municipal Transportation Agency (SFMTA), the proposed project would also include sidewalk widening, a bulb-out, and a raised crosswalk.

Construction of the proposed project would occur over approximately 21 months. Construction equipment to be used would include backhoes, excavators, and construction cranes. The entire project site would be excavated to a depth of 15 feet to accommodate the foundation and the basement level. The total amount of excavation for the project would be approximately 20,000 cubic yards (cy) of soil.

DETERMINATION:

The City and County of San Francisco decided to carry out or approve the project on March 2, 2017, when the San Francisco Planning Commission granted a Conditional Use Authorization of a Planned Unit Development and a Large Project Authorization to the 1298 Howard Street, LP. A copy of the document(s) may be examined at 1650 Mission Street, Suite 400, San Francisco, CA, 94103 in file nos. 2014.0011C, 2014.0011X, and 2014.0011E.

- 1. An Exemption from Environmental Review has been prepared pursuant to the provisions of CEQA under Sec. 21083.3; 15183 (Community Plan Exemption)
- 2. This project in its approved form has been determined to be exempt from environmental review because it is consistent with the Western SoMa Community Plan Area.

John Rahaim Planning Director

By Lisa Gibson

Date

Acting Environmental Review Officer

cc: John Kevlin

[other interested parties]

Rich Coys, for