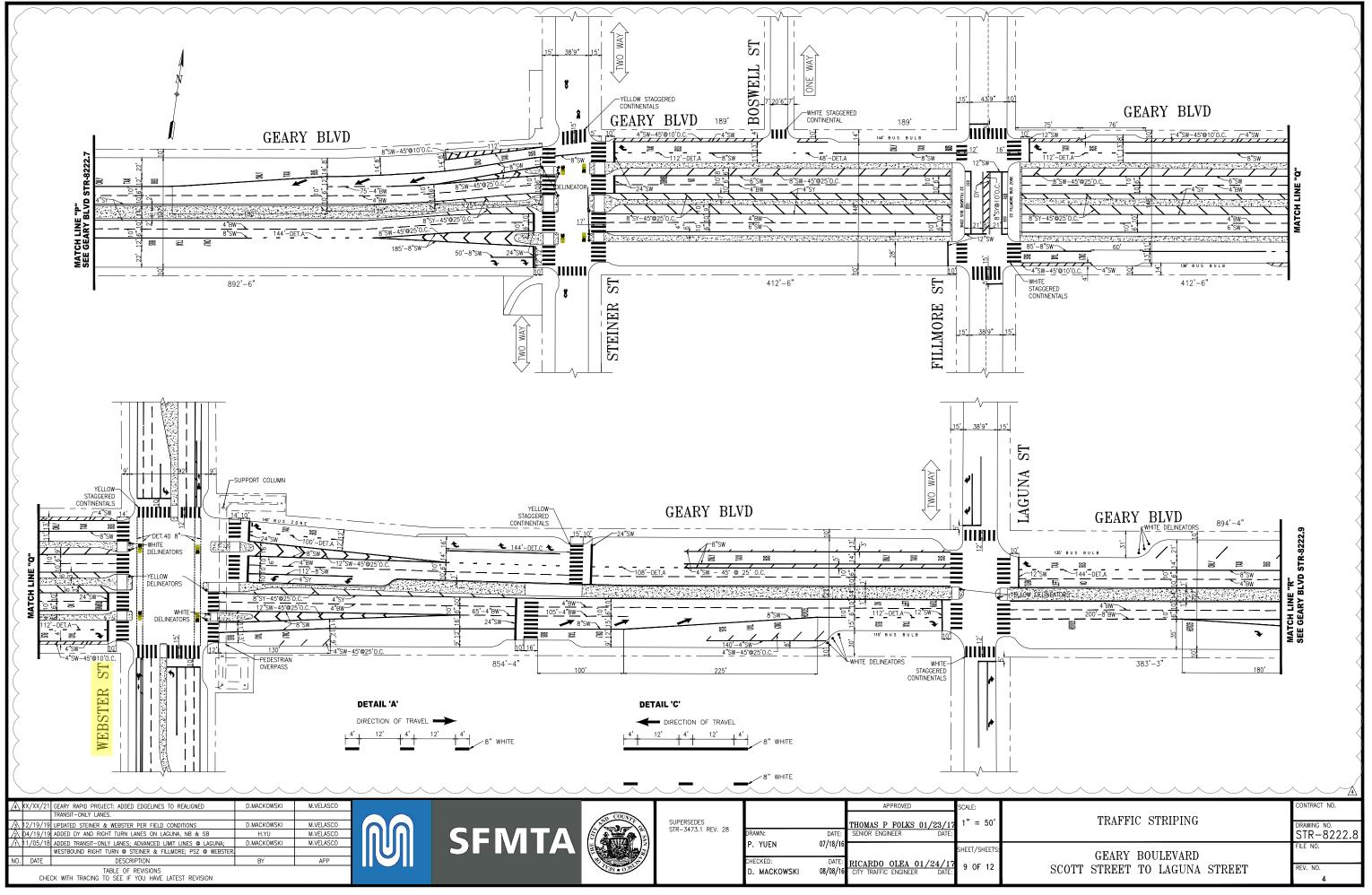
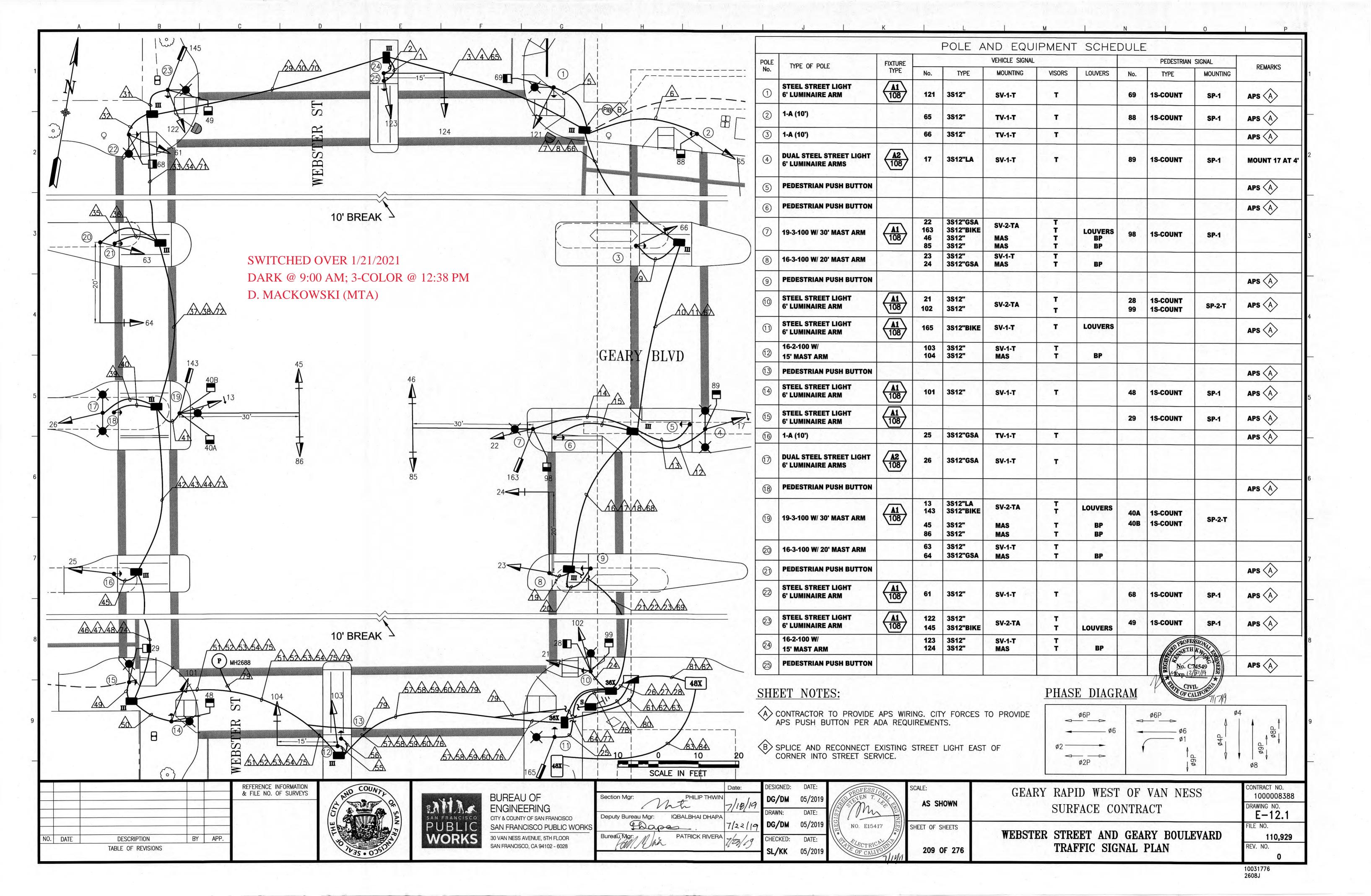
SFMTA - TASC SUMMARY SHEET

PreStaff_Date: 6/10/2021	Public Hearing Cor	nsent No objections:
Requested_by: SFMTA	X Public Hearing Reg	gular Item Held:
Handled: Daniel Mackowski	☐ Informational / Oth	er Other:
Section Head: CL MV for CL	PH - Regular	o
Location: Webster Street at Gear	y Boulevard	
Subject: No Turn on Red		
PROPOSAL / REQUEST: ESTABLISH - NO TURN ON RED Webster Street, northbound and southb (Supervisor District 5)	ound, at Geary Boulevard	
Daniel Mackowski, daniel.mackowski@	sfmta.com	
BACKGROUND INFORMATION / CO		to the term of the second seco
Proposal to restrict turns on red due to p	resence of pedestrians and i	Dicyclists with a leading signal interval.
The Geary Rapid Project installed new s well as cross-bike markings to guide bict start to proceed through the intersection member of the community, would help in into the intersection on red. There have signal system was activated on January	clists through this intersection by the traffic signal. These comprove safety for pedestrian been no recorded collisions	on on Webster. Both users receive a head vehicle turn restrictions, suggested by a and bicyclists from vehicles encroaching at this intersection since the new traffic
HEARING NOTIFICATION AND PR	OCESSING NOTES:	VIRONMENTAL CLEARANCE BY: SFMTA Attached Pending



FILE NAME: DATE: --/--



SECTION 2: BASE TIMING, ACTUATION, COORDINATION SETTINGS

Page 2 of 10

10/29/2020

Geary and Webster

Geary and Webster
PHASE DIAGRAM

Φ6P ←----Φ6 ←-----

Ф2Р ◆-----▶

Geary Blvd EB / WB

Ф2 -

Φ6P ←····• Φ6 ← Φ1 ← Φ9F Geary Blvd WBLT Φ8
Φ16
Φ8P
Bike
Φ9P
Φ4

Webster St

Are there conflicting protected left turn phases?

n/a

BASE TIMINGS:

1	2	3	4	6	7	8	9P	14	16
WEIT	ED		CD	MB		ND	ESP	SB	NB
WBLI	LD		36	VVB		IND	South	Bike	Bike
4	21		37	22		37		39	39
			3			3		_	-
4.0	4.5		4.0	4.5		4.0	4.0	3.0	3.0
3.0	2.5		4.0	2.5		4.0	4.0	6.0	6.0
	7		4	7	HX.	4	5		
	21		40	22		13	17		
	4.0 3.0	WBLT EB 4 21 4.0 4.5 3.0 2.5 7	WBLT EB 4 21 4.0 4.5 3.0 2.5 7	WBLT EB SB 4 21 37 3 4.0 4.5 4.0 3.0 2.5 4.0 7 4	WBLT EB SB WB 4 21 37 22 3 4.0 4.5 4.0 4.5 3.0 2.5 4.0 2.5 7 4 7	WBLT EB SB WB 4 21 37 22 3 4.0 4.5 4.0 4.5 3.0 2.5 4.0 2.5 7 4 7	WBLT EB SB WB NB 4 21 37 22 37 3 3 3 3 4.0 4.5 4.0 4.5 4.0 3.0 2.5 4.0 2.5 4.0 7 4 7 4	WBLT EB SB WB NB ESP South 4 21 37 22 37 3 3 3 3 4.0 4.5 4.0 4.5 4.0 4.0 3.0 2.5 4.0 2.5 4.0 4.0 7 4 7 4 5	WBLT EB SB WB NB ESP South Bike SB Bike 4 21 37 22 37 39 3 3 3 4.0 4.5 4.0 4.0 3.0 3.0 2.5 4.0 2.5 4.0 4.0 6.0 7 4 7 4 5

ACTUATION: ** if Actuation setting vary by plan, use special comments.

ACTUATION.	ii Actuation setting v	uly by	piari, us	c spcc	iui ooiii	mento.					
	Phase	1	2	3	4	6	7	8	9P	14	16
	Vehicle Det Type	NONE	NONE		NONE	NONE		NONE		NONE	NONE
	Ped Detection		NONE		NONE	NONE		NONE	NONE		
Vehicle Recal	II (Max, Min, Soft or None)	MAX	MAX		MAX	MAX	Bernil	MAX		MAX	MAX
Absolute Min	Green (same as above)	4	21		37	22	To A last	37		39	39
Vehic	cle Extension (seconds)										
Max Gree	en (only used for FREE)	6	33	- 3	41	46		41		43	43
Pedes	trian Recall (Yes or No)		YES		YES	YES		YES	YES		
P	ed Recycle (Yes or No)		YES		YES	YES	4 3	YES	YES		
W	alk Expand (Yes or No)		YES		YES	YES		YES	YES		

COORDINATION (phase splits = Max G + Y + R Clearance)

Phase	Cycle length	1	2	3	4	6	7	8	9P	14	16	Offset (from page 1)
Dial 1 Splits	105	13	40		52	53		52	65	52	52	86
Min Transition	99	11	36		52	47		52	63	52	52	100
Max Transition	141	20	69		52	89		52	72	52	52	
Dial 2 Split	105	11	42		52	53		52	63	52	52	98
Min Transition	99	11	36		52	47		52	63	52	52	
Max Transition	141	20	69		52	89		52	72	52	52	
Dial 3 Splits	105	18	35	1-5	52	53		52	70	52	52	54
Min Transition	99	12	35		52	47		52	64	52	52	
Max Transition	141	20	69		52	89		52	72	52	52	
Coordinated Phases			X			X						

Special Comments

startup all-red = 6 seconds

Geographic Extent: 26587000: GEARY BLVD at WEBSTER ST

Spatial Intersect: SFMTA Intersection Related (<=20ft or <=150ft if Rear End)
Data Range: 04/01/2020 to 03/31/2021 after March not currently available

Pull Date: 5/21/2021

Collision/Party/Victim Table

Showing 1 to 4 of 4 entries All four recorded collisions are before the traffic signal switchover 1/21/2021, and none were related to right-turns on red.

Count of Fatal Collisions: 0

Count of Non-Fatal Injury Collisions: 4

Total Count of Fatal/Non-Fatal Injury Collisions: 4

Case ID	Collision Date	Collision Time	Day of Week	Primary Road	Secondary Road	Distar	ice	Direction	Party 1 Type	Party 1 Direction of Travel	Мо	ovement eceeding	Party 2 Type	Party 2 Direction of Trave	on el	Party 2 Movement Preceeding Crash	(Vehicle Code Violation	Highest Degree of Injury	Type of Collision	Motor Vehicle Involve With		er Lighting
200718639	11/28/2020	15:24	Saturday	GEARY BLVD	WEBSTER ST	0		Not Stated	Driver	iver East		oceeding raight	Driver	South		Proceeding Straight		CVC 21453(a)	Injury (Complaint of Pain)	Broadside	Other Motor Vehicle	Clear	Daylight
Party Number			Street of Travel	Movement Preceding Collision	Party Gender	At Fault	Party Age	/ Party Sobriet	Party Drug		ent	Safety Equipment 2		rance	Spec	ial Other Assor	ciated	Party Number Killed	Party Number Injured	Vehicle Year	Vehicle Make	Vehicle Type	Party Race
1	Driver I		GEARY BLVD	Proceeding Straight	Male	Yes	63	Had No Been Drinkin	State	Air Bag Deployed	d	Lap/ Shoulder Harness Used		Proof of rance ined	Not State	None Appa		0	1	2009	Honda / Pilot / Gre	Passenge Car	er Asian
2	Driver S		WEBSTER ST	Proceeding Straight	Female	No	17	Had No Been Drinkin	State	Air Bag N Deployed		Lap/ Shoulder Harness Used		Proof of rance ined	Not State	None Appa		0	1	2010	Lexus / HS250h / Grey	Passenge Car	er White
200584509	09/28/2020	16:24	Monday	GEARY BLVD	WEBSTER ST	0		Not Stated	Driver	South	Ma Tur	aking Left rn	Driver	East		Proceeding Straight		CVC 21453(c)	Injury (Other Visible)	Broadside	Other Motor Vehicle	Clear	Daylight
Party Number			Street of Travel	Movement Preceding Collision	Party Gender		Party Age	Party Sobriety	Party Drugs	Safety Equipm 1	ent	Safety Equipment 2		rance	Spec Info	ial Other Assoc Facto	ciated	Party Number Killed	Party Number Injured	Vehicle Year	Vehicle Make	Vehicle Type	Party Race
1	Driver S		WEBSTER ST	Making Left Turn	Male	Yes	27	Not Stated	Not Applical	Air Bag Deploye		Lap/ Shoulder Harness Used		Proof of rance ined	Not State	None Appar		0	0	2011	Black/ Dodge/ Durango	Passenger Car	Hispanic
2	Driver E	East	GEARY ST	Proceeding Straight	Male	No	36	Not Stated	Not Applical	Air Bag Deploye		Lap/ Shoulder Harness Used	Insu	Proof of rance ined	Not State	None Appar		0	2	2020	Nissan/ Versa/ Silver	Passenger Car	Black
200347733	06/09/2020	08:13	Tuesday	GEARY BLVD	WEBSTER ST	43	,	West	Driver	East	Cha Lar	anging nes	Driver	East		Changing Lanes		CVC 22350	Injury (Complaint of Pain)	Rear End	Other Motor Vehicle	Clear	Daylight

Geographic Extent: 26587000: GEARY BLVD at WEBSTER ST Spatial Intersect: SFMTA Intersection Related (<=20ft or <=150ft if Rear End)

Data Range: 04/01/2020 to 03/31/2021

Pull Date: 5/21/2021

Ca	se ID	Collision Date	Collision Time	Day of Week	Primary Road	Secondary Road	Distanc	e Direction	Party Type	Dire	ection ravel	Party 1 Movement Preceeding Crash	Party 2 Type	Party 2 Direction of Trave	n M	arty 2 lovement receeding rash	Vehicle Code Violation	Highest Degree of Injury	Type of Collision		Weather	Lighting
	Party Number		Direction of Travel	of	Movement Preceding Collision	Party A Gender F	t Par ault Age		Part ty Drug		ety ipment			Insurance S _I		Other Associated Factor	Party Number Killed	Party Number Injured	Vehicle Year	Vehicle Make	Vehicle Type	Party Race
	1	Driver		GEARY BLVD	Changing Lanes	Male Y	es 25	Had N Been Drinkii	State		Bag Not loyed	Lap/ Shoulder Harness Used				None Apparent	0	0		DODG CHALLENGER BLK	Passenger Car	Black
	2	Driver		GEARY BLVD	Changing Lanes	Female N	lo 47	Had N Been Drinkir	State		Bag Not loyed	Lap/ Shoulder Harness Used	Yes Proo Insuranc Obtained	rance State		None Apparent	0	1		HONDA ODYSSEY BLUE	Passenger Car	White
20	0334423	06/02/2020	13:23	Tuesday	WEBSTER ST	GEARY BLVD	0	Not Stated	Bicycli	st Sou		Proceeding Straight					CVC Other Than Driver	Injury (Othe Visible)	Other	Non- Collision	Clear	Daylight
	Party Number	Party Type	Direction of Travel	Street of Travel	Movement Preceding Collision		At Fault		Party Sobriety	Party Drugs	Safety Equipme 1	Safety ent Equipme		urance	Special Info	Other Associated Factor	Party Number Killed	Party Number Injured	Vehicle Year	Vehicle Ma	ke Vehicle Type	Party Race
	1	Bicyclist	South	WEBSTE ST	R Proceedin Straight	g Male	No		Had Not Been Drinking	Not Stated	Not Required	M/C Helr Driver - Y		: olicable	Not Stated	Other	0	1		Specialized FSR/Black	/ Bicycle	White

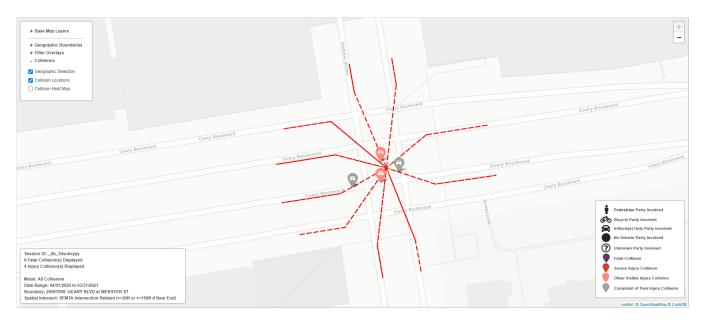
Geographic Extent: 26587000: GEARY BLVD at WEBSTER ST

Spatial Intersect: SFMTA Intersection Related (<=20ft or <=150ft if Rear End)

Data Range: 04/01/2020 to 03/31/2021

Pull Date: 5/21/2021

Geographic Extent



Geographic Extent: 26587000: GEARY BLVD at WEBSTER ST

Spatial Intersect: SFMTA Intersection Related (<=20ft or <=150ft if Rear End)

Data Range: 04/01/2020 to 03/31/2021

Pull Date: 5/21/2021

Metadata Information

Collision Filters

Database Source: TransBASESF.org
Database Pull Date: 5/21/2021
Collision Level: Injury Collisions
Boundary: 26587000: GEARY BLVD at WEBSTER ST
Collision Dates: 04/01/2020 to 03/31/2021
Collision Dates: 04/01/2020 to 03/31/2021
Collision Distance: Any Distance
Collision Distance: Any Distance
Collision Severity Filter(s): No Restrictions
Primary Collision Factor Filter(s): No Restrictions
Collision Type Filter(s): No Restrictions
Intersection/ Midblock: SFMTA Intersection Related (<=20ft or <=150ft if Rear End)

Party Filters

Party Involved Type: No Restrictions
Party Involved Gender: No Restrictions
Party Involved Gender: No Restrictions
Party Involved Age: No Restrictions
Party Involved Age: No Restriction
Party Involved Sobriety: No Restrictions
Party Involved Direction of Travel: No Restrictions
Party Involved Direction of Travel: No Restrictions
Party Involved Safety Equipment 1: No Restrictions
Party Involved Safety Equipment 2: No Restrictions
Party Involved Insurance: No Restrictions
Party Involved Other Associated Factors: No Restrictions

Party Involved Movement Preceding Collision: No Restrictions
Party Involved Vehicle Type: No Restrictions
Party Involved Page: No Restrictions

Party Involved Race: No Restrictions
Party Involved Special Info: No Restrictions

Victim Filters

Victim Involved Role: No Restrictions
Victim Involved Degree of Injury: No Restrictions
Victim Involved Age: No Restriction
Victim Involved Seating Position: No Restrictions
Victim Involved Safety Equipment: No Restrictions
Victim Involved Ejected: No Restrictions

Environmental Filters

Neaest Traffic Control: No Restriction Intersecting Speed Limit: No Restriction Intersecting Network: No Restriction Intersecting Street Class: No Restriction Weather Description: No Restrictions Lighting Description: No Restrictions