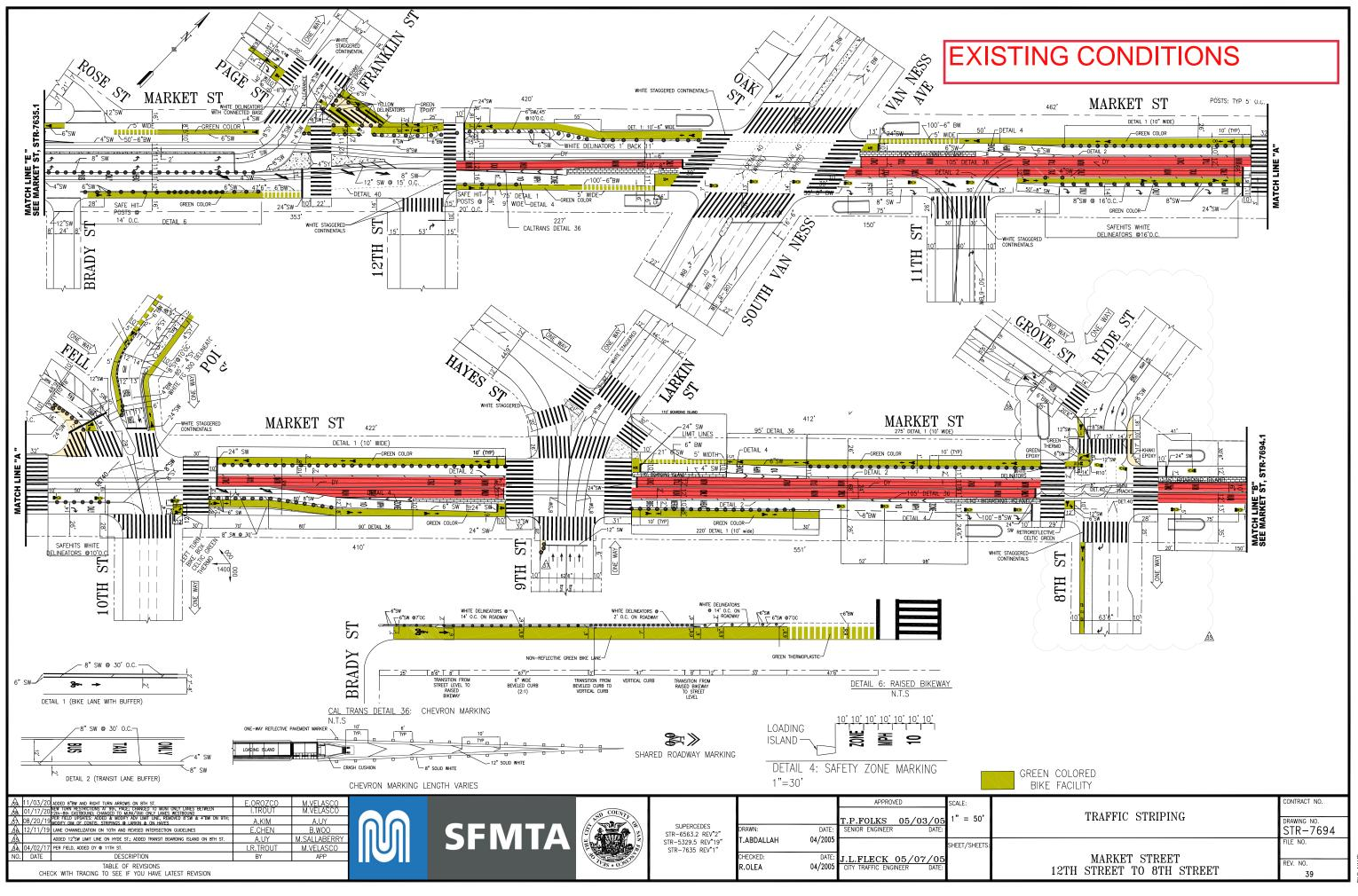
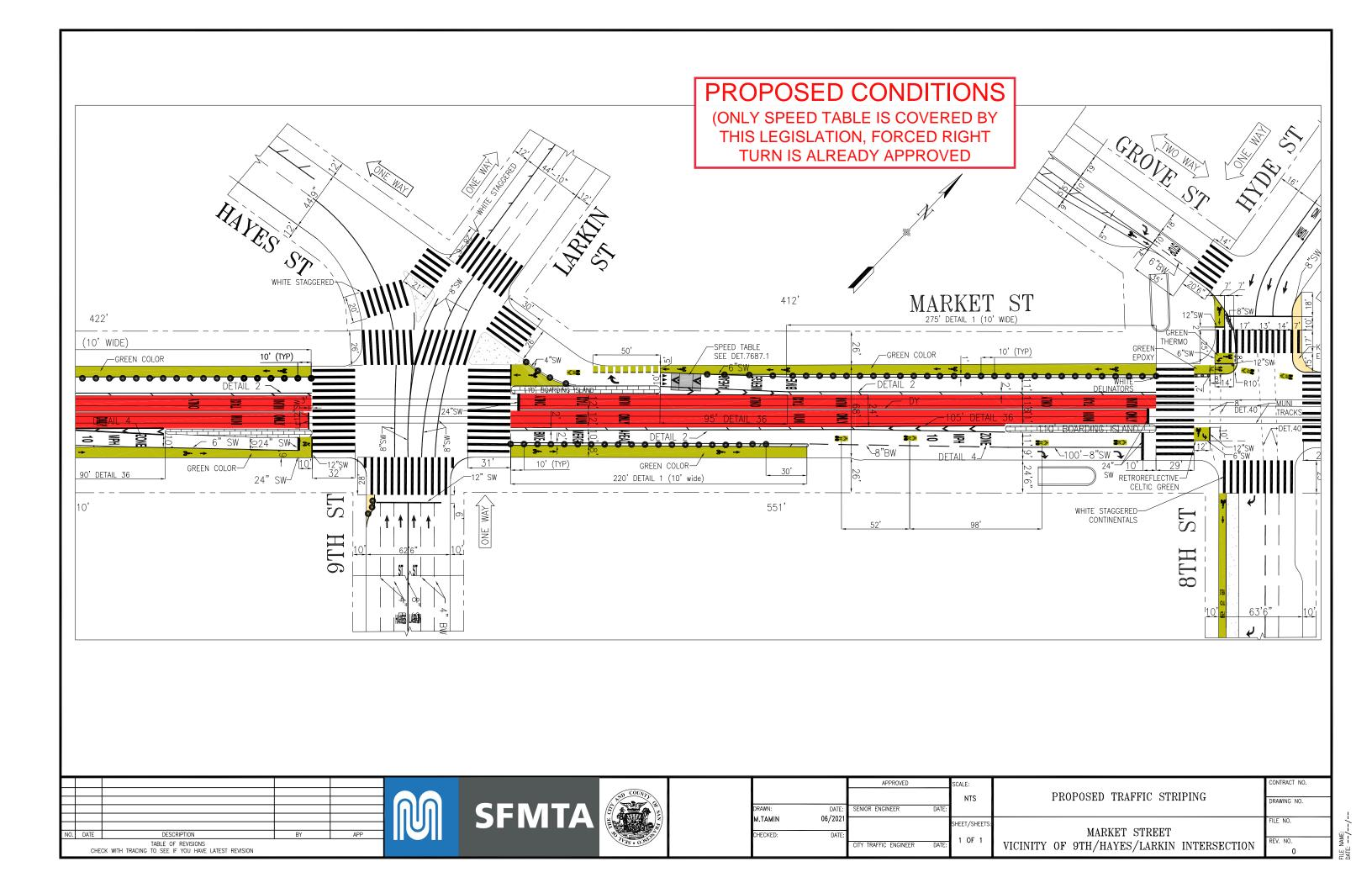
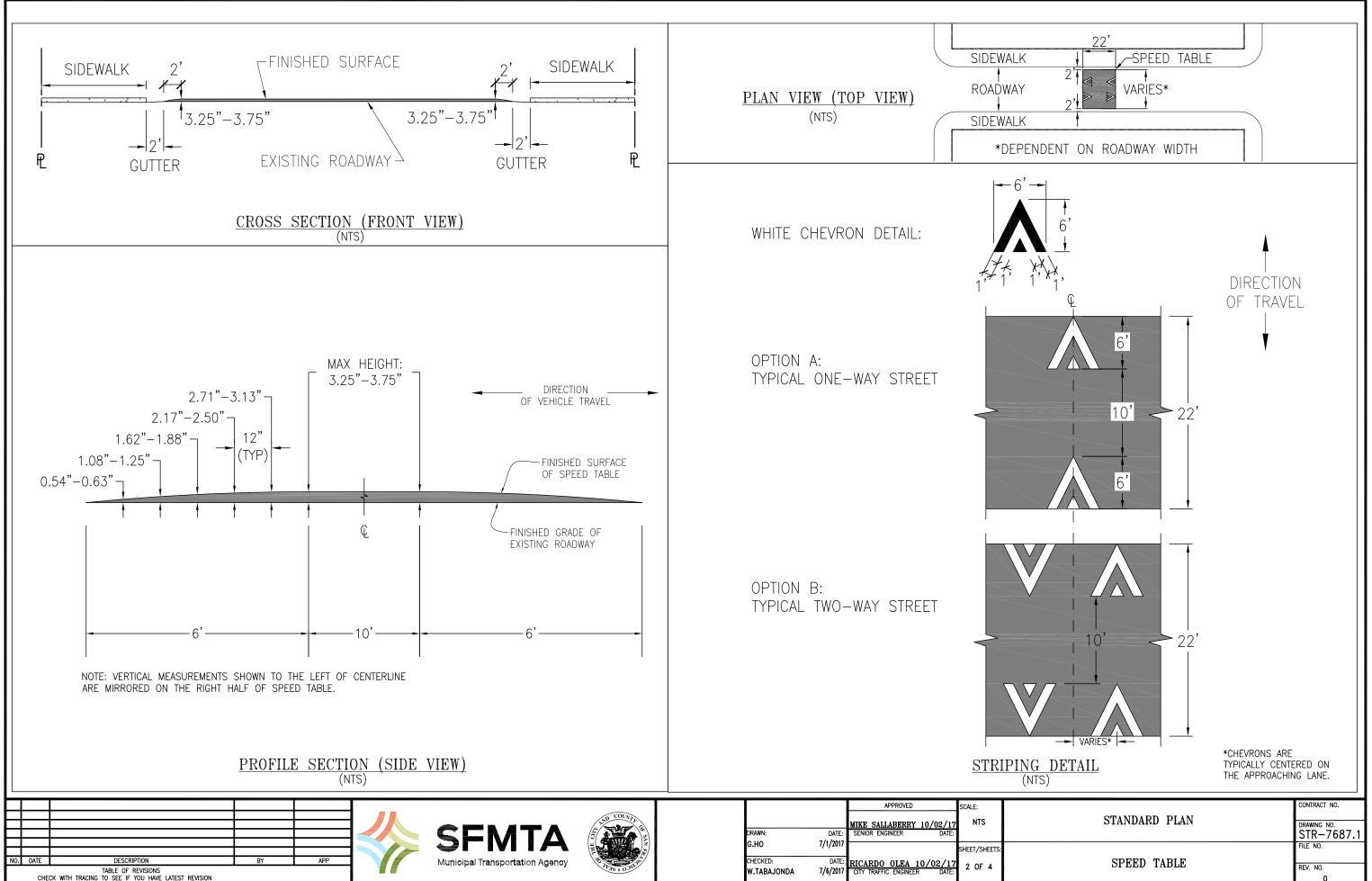
# SFMTA - TASC SUMMARY SHEET

PreStaff_Date: 7/8/2021 Public Hearing Consent	No objections:
Requested_by: SFMTA Public Hearing Regular	Item Held:
Handled: Michael Tamin	Other:
Section Head: CL Charyl Line PH - Regular	other
<b>Location:</b> Market Street, between Larkin Street and Hyde Street	
Subject: Speed Table	
PROPOSAL / REQUEST: ESTABLISH - SPEED TABLE Market Street, westbound, between Larkin Street and Hyde Street	
(Supervisor District 6)	
Michael Tamin, michael.tamin@sfmta.com	
This proposal would implement a speed table to enhance the future installat	ion of an already-approved traffic
restriction for westbound Market Street at the Larkin/Hayes intersection。	, ,,
BACKGROUND INFORMATION / COMMENTS	
As part of the approved Better Market Street Project (Res. 191015-131), two removed from Market Street between 12th and 9th streets, leaving two Muni/cycle tracks. To facilitate the transition to this new configuration, the approve all non-Muni/taxi/bicycle traffic, westbound on Market St onto Hayes.	taxi-only lanes and two widened
While construction of the full project has been deferred, some of these restrict aforementioned forced right turn) are planned to be implemented later this year management and circulation goals of the Market & Octavia Area Plan Amme as well as the overall safety and sustainability goals of the SFMTA and the C	ear to support the traffic ndment (formerly "The Hub" Plan),
This legislation seeks to add a speed table to enhance safety at the westbou approaching the Hayes/Larkin intersection, which exists today but may see a volumes due to the new restriction. The speed table would reduce speeds fo the yield condition to bicycle traffic. A similar layout with a speed hump was ron westbound Howard approaching 5th St, which serves as the basis for this	in increase in conflicting traffic r right-turning traffic and emphasize ecently installed at the mixing zone
Transit impacts: This proposal would impact the inbound 19 Polk which turns service were to be restored, this proposal would also impact the outbound 21	
	IMENTAL CLEARANCE BY: TA Attached Pending

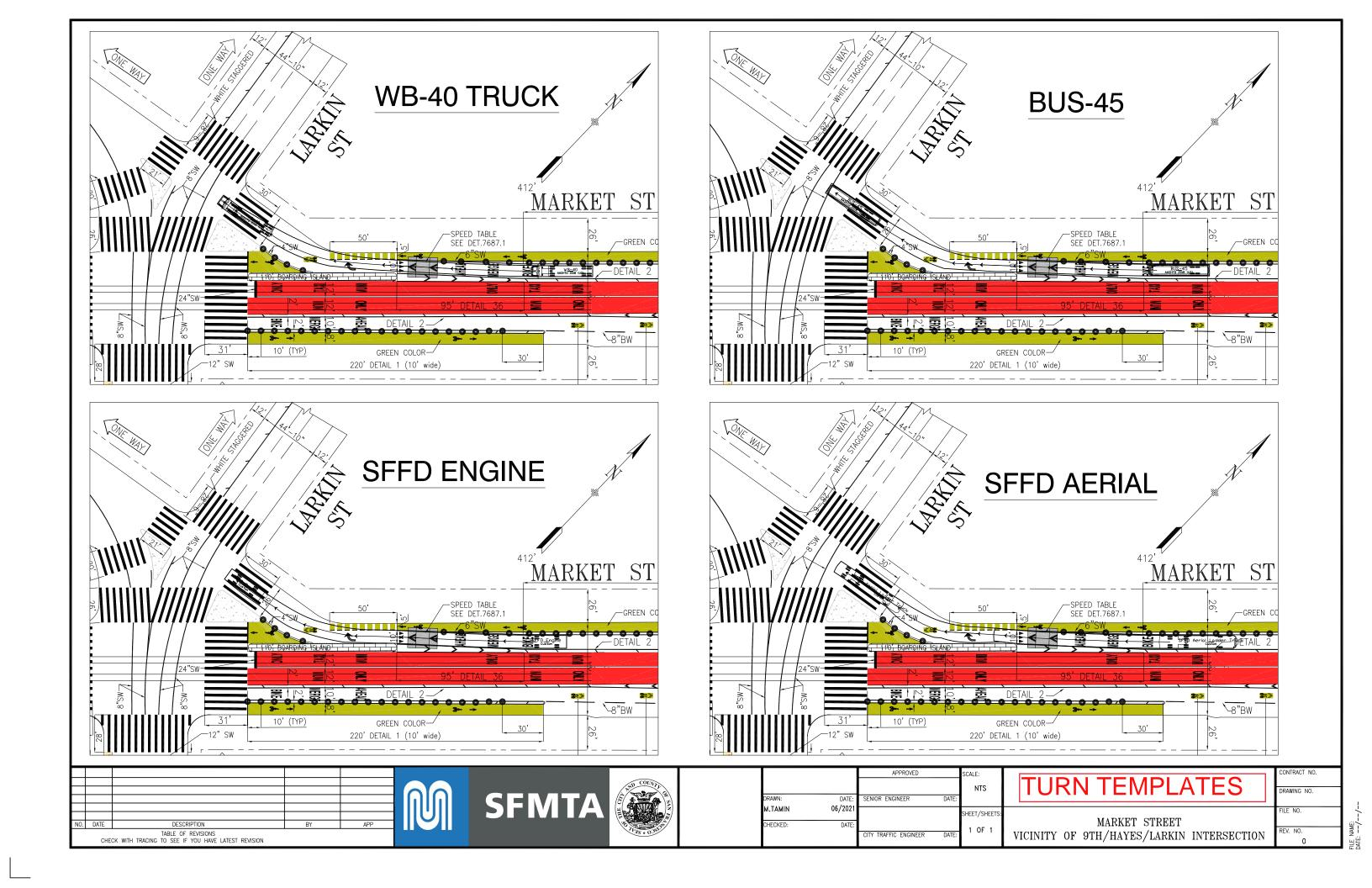


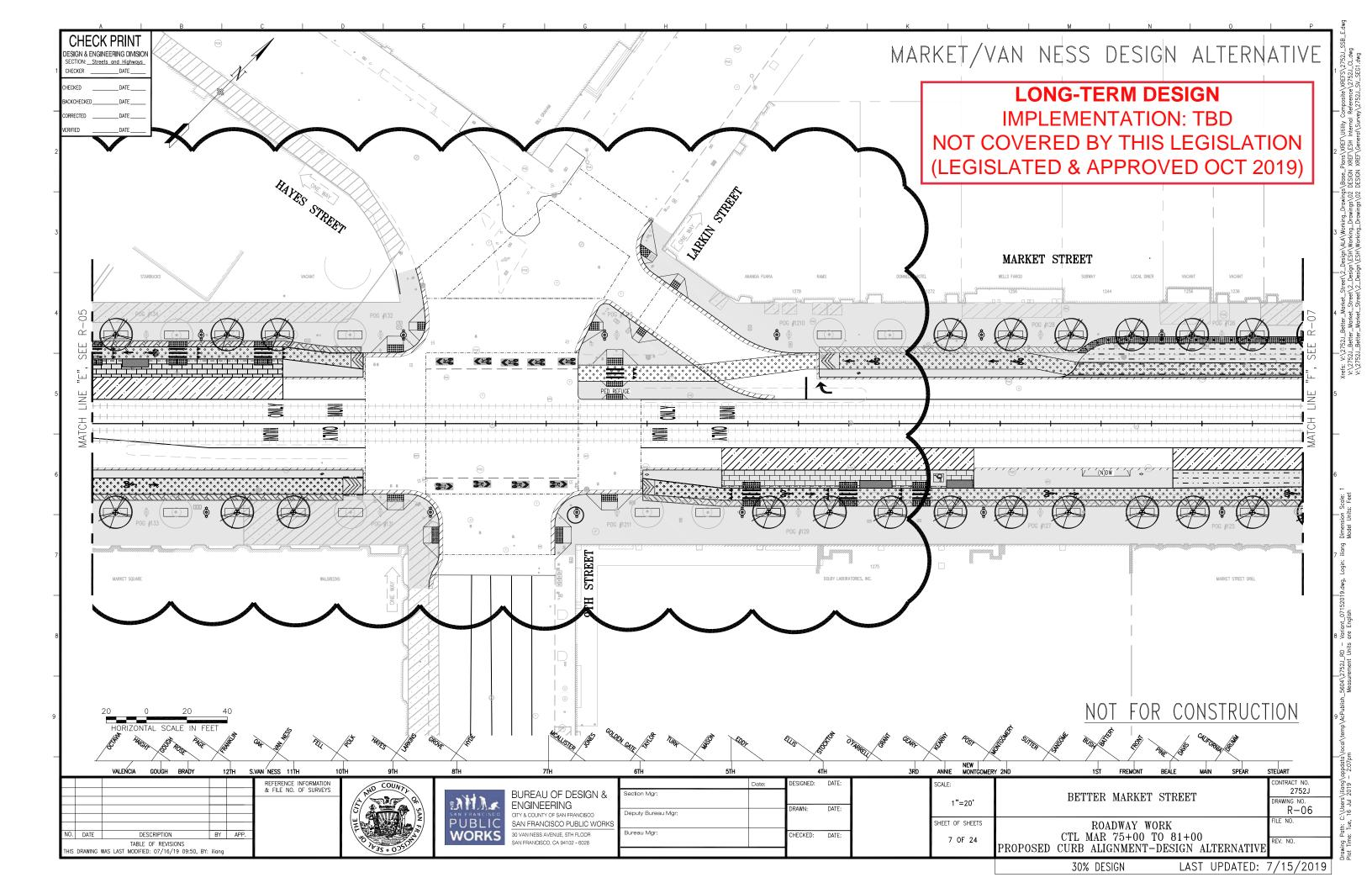
FILE NAME: DATE: --/--





LE NAME: ATE: --/--





## SAN FRANCISCO MUNICIPAL TRANSPORTATION AGENCY BOARD OF DIRECTORS

#### RESOLUTION No. 191015-131

WHEREAS, Market Street is San Francisco's busiest street for people walking, cycling, and riding public transit including taxis; approximately 500,000 people walk along Market Street on a given day, there are over 200 Muni vehicles per hour during peak hours and there are 650 bicyclists in the peak direction during rush hour; and

WHEREAS, Market Street has several key transportation needs including a need to improve safety for all modes, transit performance challenges, accessibility challenges, a discontinuous bike facility, and aging infrastructure; and

WHEREAS, The Better Market Street (BMS) Project is a proposed, major capital investment to address these key transportation needs and to beautify the public realm along 2.2 miles of Market Street between Octavia Boulevard and Steuart Street; and

WHEREAS, San Francisco Public Works is the sponsor agency for the BMS Project in partnership with the San Francisco Municipal Transportation Agency (SFMTA) and other city agencies; and

WHEREAS, The Planning Department has determined that prohibiting the entry of vehicles on Market Street between Steuart and 9<sup>th</sup> streets, in the westbound direction, and Market Street between 10<sup>th</sup> and Main streets, in the eastbound direction, except for buses, taxis, bicycles, commercial vehicles, and emergency vehicles and on Market Street between 9<sup>th</sup> and 12<sup>th</sup> streets, in the westbound direction, and between 12<sup>th</sup> and 11<sup>th</sup> streets, in the eastbound direction, except for Muni, AC transit, taxis, bicycles, and emergency vehicles, and other vehicular circulation changes are designed to implement Objective 18 of the City's General Plan's Transportation Element pursuant to California Vehicle Code section 21101(f) in order to allow the right-of-way to be allocated for other users of the street, thereby improving safety, prioritizing sustainable transportation modes, providing for loading to support adjacent land uses, and improving Market Street as a civic space; and

WHEREAS, The SFMTA has determined that prohibiting the entry of vehicles on Market Street between Steuart and 9<sup>th</sup> streets, in the westbound direction, and Market Street between 10<sup>th</sup> and Main streets, in the eastbound direction, except for buses, taxis, bicycles, commercial vehicles, and emergency vehicles provides for the health and safety of citizens pursuant to California Vehicle Code section 21101(f) because collisions on Market Street are of significant concern because they involve a high number of vulnerable roadway users and Market Street has four of the top 10 intersections for pedestrian- and bicycle-involved collisions in the past five years; and

WHEREAS, SFMTA staff have determined that permanently closing Bush/Battery Street, southbound, between Bush and Market streets and Page Street between Franklin and Market streets to vehicular traffic, except for bicycles and emergency vehicles, is necessary in order to enhance safety and comfort for vulnerable street users and to improve traffic and transit operations in the vicinity since SFMTA staff have determined that the above referenced street segments are no longer needed for vehicular traffic, given the closure of Market Street and associated turn restrictions, pursuant to California Vehicle Code section 21101(a); and

WHEREAS, Section 891 of the Streets and Highways Code provides that agencies responsible for the development or operation of bikeways or roadways where bicycle travel is permitted may utilize minimum safety design criteria other than those established by Section 890.6 if the following conditions are met: the alternative criteria are reviewed and approved by a qualified engineer, the alternative criteria is adopted by resolution at a public meeting after public comment and proper notice, and the alternative criteria adheres to the guidelines established by a national association of public agency transportation officials; and

WHEREAS, The protected bikeway proposed as part of the project meets these three requirements; and

WHEREAS, The protected bikeway has been reviewed and approved by a qualified engineer prior to installation; and

WHEREAS, The alternative criteria for the project are to discourage motor vehicles from encroaching or double parking in the bicycle facility, provide a more inviting and greater sense of comfort for bicyclists, and to provide a greater perception of safety for bicyclists; and

WHEREAS, The project's alternative criteria adhere to guidelines set by the National Association of City Transportation Officials; and

WHEREAS, The SFMTA has proposed the installation of parking and traffic modifications as a part of the BMS Project as follows:

- A. PROHIBITING ENTRY EXCEPT BUSES, TAXIS, BICYCLES, COMMERICAL VEHICLES, AND EMERGENCY VEHICLES Market Street between Steuart and 9th streets, (westbound roadway); Market Street between 10th and Main streets (eastbound roadway)
- B. PROHIBITING ENTRY EXCEPT MUNI, AC TRANSIT, TAXIS, BICYCLES, AND EMERGENCY VEHICLES Market Street, between 12<sup>th</sup> and 11<sup>th</sup> streets (eastbound roadway); Market Street, between 9<sup>th</sup> and 12<sup>th</sup> streets (westbound roadway)
- C. ESTABLISH RIGHT/LEFT TURN ONLY, EXCEPT BUSES, TAXIS, BICYCLES, COMMERCIAL VEHICLES, and EMERGENCY VEHICLES 2<sup>nd</sup> Street, northbound, at Stevenson Street
- D. ESTABLISH ROAD CLOSURE, EXCEPT BICYCLES, and EMERGENCY VEHICLES Page Street between Market and Franklin (eastbound and westbound roadways); Bush/Battery Street between Bush and Market streets (southbound roadway)
- E. ESTABLISH MUNI ONLY LANE Market Street, eastbound, between 10th Street

- and Main Street; Market Street, westbound, between Beale Street and 8th Street
- F. ESTABLISH MUNI, AC TRANSIT, AND TAXI ONLY LANE Market Street, eastbound, between Gough Street and 10th Street; Market Street, westbound, between 8th Street and 12th Street;
- G. RESCIND BUS AND TAXI ONLY LANE Market Street, eastbound, between 12th Street and 3rd Street; Market Street, westbound, between South Van Ness Avenue and 3rd Street
- H. ESTABLISH TOW-AWAY, NO STOPPING ANYTIME Drumm Street, west side, from California to Market streets; 4th Street, east side, from Market Street to 17 feet southerly; Fell Street, south side, from Market Street to 56 feet westerly; 12th Street, west side, from Market Street to 30 feet southerly; 12th Street, east side, from Market Street to 26 feet southerly; Hayes Street, south side, from Polk Street to 28 feet easterly
- I. RESCIND –METERED TRUCK LOADING ZONE and ESTABLISH TOW-AWAY, NO STOPPING ANYTIME – 9th Street, west side, from Market Street to 16 feet southerly
- J. RESCIND YELLOW COMMERCIAL METERED SPACE and ESTABLISH TOW-AWAY, NO STOPPING ANYTIME – Main Street, west side, from Market Street to 30 feet southerly; Beale Street, west side, from Market Street to 22 feet southerly; 1st Street, east side, from Market Street to 22 feet southerly; Ellis Street, both sides, from Stockton Street to 38 feet westerly; 11<sup>th</sup> Street, east side, from 60 feet to 126 feet south of Market Street
- K. RESCIND WHITE PASSENGER ZONE and ESTABLISH TOW-AWAY, NO STOPPING ANYTIME 5th Street, east side, from Market Street to 24 feet southerly; 11<sup>th</sup> Street, east side, from 126 feet to 227 feet south of Market Street
- L. RESCIND METERED MOTORCYCLE SPACES and ESTABLISH TOW-AWAY, NO STOPPING ANYTIME 11<sup>th</sup> Street, east side, from Market Street to 57 feet southerly
- M. ESTABLISH NO STOPPING EXCEPT BICYCLES and ESTABLISH BIKE SHARE STATION Market Street, north side, at Steuart Street
- N. ESTABLISH TWO-WAY STREET Spear Street, between Market Street and Mission Street
- O. ESTABLISH ONE-WAY STREET WESTBOUND Ellis Street, between Market Street and Cyril Magnin Street
- P. ESTABLISH NO LEFT TURN EXCEPT MUNI AND BICYCLES Davis Street, southbound, at Market Street; Market Street, eastbound, at Sansome/Sutter Streets; Market Street, westbound, at 6th Street; Sansome Street, southbound, at Market Street
- Q. ESTABLISH NO RIGHT TURN EXCEPT BICYCLES, BUSES, TAXIS, AND COMMERCIAL VEHICLES Mission Street, westbound, at Steuart Street; Main Street, northbound, at Market Street; Drumm Street, southbound, at Market Street; Davis Street, southbound, at Market Street; Fremont Street, northbound, at Market Street; Montgomery/Post Streets, southbound, at Market Street; Hyde/Grove Streets, southbound, at Market Street: 9th Street, northbound, at Market Street
- R. ESTABLISH NO LEFT TURN EXCEPT BUSES AND TAXIS Fremont Street, northbound, at Market Street
- S. ESTABLISH RIGHT TURN ONLY EXCEPT BICYCLES, BUSES, TAXIS, AND COMMERCIAL VEHICLES– Jones Street, southbound, at Market/McAllister Streets;

- Market Street, westbound, at Sansome/Sutter Streets
- T. ESTABLISH RIGHT TURN ONLY EXCEPT MUNI– Spear Street, northbound, at Market Street
- U. ESTABLISH NO LEFT TURN EXCEPT BICYCLES, BUSES, TAXIS, AND COMMERCIAL VEHICLES— Mission Street, eastbound, at Steuart Street; Main Street, northbound, at Market Street; Battery/Bush Streets, southbound, at Market Street; Montgomery/Post Streets, southbound, at Market Street
- V. ESTABLISH BICYCLES, BUSES, TAXIS, AND COMMERCIAL VEHICLES ONLY LANE– 2nd Street, northbound, between Stevenson Street and Market Street; Main Street, northbound, from Market Street to 180 feet southerly
- W. ESTABLISH LEFT TURN ONLY EXCEPT MUNI– O'Farrell Street, eastbound, at Market Street
- X. ESTABLISH NO RIGHT TURN EXCEPT BICYCLES Market Street, westbound, at 8th Street; Market Street, eastbound, at Valencia Street; Market Street, westbound, at Page/Franklin Streets
- Y. ESTABLISH NO RIGHT TURN EXCEPT MUNI, SAMTRANS, AC TRANSIT, AND BICYCLES– Van Ness Avenue, northbound, at Market Street
- Z. ESTABLISH NO RIGHT TURN EXCEPT BICYCLES, MUNI, AND TAXIS Fell Street, southbound, at Market Street
- AA. ESTABLISH RIGHT LANE MUST TURN RIGHT– Page Street, eastbound, at Franklin Street
- BB. ESTABLISH NO LEFT TURN EXCEPT BICYCLES, MUNI, AND TAXIS 9th Street, northbound, at Market Street; Polk Street, southbound, at Market Street
- CC. ESTABLISH RIGHT TURN ONLY EXCEPT BICYCLES, TAXIS, AND MUNI–Market Street, westbound, at 9th Street
- DD. RESCIND YELLOW COMMERCIAL METERED SPACES and ESTABLISH TOW-AWAY, NO STOPPING, EXCEPT METERED TRUCK LOADING ZONE, 7 AM TO 6 PM, MONDAY THROUGH SATURDAY Hayes Street, south side, from 100 feet to 157 feet west of Larkin Street
- EE. ESTABLISH TOW-AWAY NO STOPPING, EXCEPT TRUCK LOADING ZONE, 7 AM TO 6 PM, MONDAY THROUGH SATURDAY 30-MINUTE LIMIT Stevenson Street, south side, from 295 feet to 351 feet west of 6th Street
- FF. ESTABLISH TOW-AWAY NO STOPPING, EXCEPT METERED TRUCK LOADING ZONE, 7 AM TO 6 PM, MONDAY THROUGH FRIDAY Main Street, west side, from Mission Street to 47 feet northerly
- GG. RESCIND WHITE PASSENGER ZONE and ESTABLISH TOW-AWAY NO STOPPING, EXCEPT METERED TRUCK LOADING ZONE, 7 AM TO 3 PM, MONDAY THROUGH FRIDAY 4th Street, east side, from 22 to 42 feet south of Market Street
- HH. RESCIND TOW-AWAY NO PARKING ANYTIME and ESTABLISH TOW-AWAY NO STOPPING, EXCEPT YELLOW COMMERCIAL ZONE, 30-MINUTE LIMIT, 7 AM TO 6 PM, MONDAY THROUGH FRIDAY Annie Street, east side, from 22 feet to 88 feet north of Jessie Street; Stevenson Street, south side, from 616 feet to 657 feet west of 5th Street
- II. RESCIND TOW-AWAY NO PARKING ANYTIME and ESTABLISH TOW-AWAY NO STOPPING, EXCEPT YELLOW COMMERCIAL ZONE, 30-MINUTE

- LIMIT, 7 AM TO 6 PM, MONDAY THROUGH SATURDAY Stevenson Street, south side, from 253 feet to 308 feet west of 5th Street
- JJ. ESTABLISH YELLOW COMMERCIAL ZONE, 30-MINUTE LIMIT, 9 AM TO 6 PM, MONDAY THROUGH SATURDAY – Stevenson Street, south side, from 245 feet to 280 feet west of 6th Street
- KK. ESTABLISH YELLOW COMMERCIAL ZONE, 30-MINUTE LIMIT, 7 AM TO 6 PM, MONDAY THROUGH FRIDAY Stevenson Street, south side, from 351 feet to 451 feet west of 6th Street; Stevenson Street, north side, from 34 feet to 149 feet east of 7th Street; Stevenson Street, north side, from 193 feet to 253 feet east of 7th Street
- LL. ESTABLISH YELLOW COMMERCIAL METERED ZONE, 7 AM TO 6 PM, MONDAY THROUGH FRIDAY Steuart Street, west side, from 124 feet to 149 feet south of Market Street; Drumm Street, west side, from 13 feet to 71 feet south of Sacramento Street; California Street, south side, from 14 feet to 174 feet west of Drumm Street; Taylor Street, east side, from 93 feet to 137 feet north of Golden Gate Avenue; Golden Gate Avenue, south side, from 93 feet to 143 feet west of Market Street; Brady Street, east side, from 10 feet to 70 feet south of Market Street; Gough Street, west side, from 40 feet to 80 feet north of Haight Street; Gough Street, east side, from Market Street to 60 feet southerly
- MM. RESCIND TOW-AWAY NO STOPPING, 7 AM TO 7 PM EVERYDAY and ESTABLISH YELLOW COMMERCIAL METERED ZONE, 7 AM TO 6 PM, MONDAY THROUGH FRIDAY Montgomery Street, east side, from 20 feet to 204 feet south of Sutter Street
- NN. RESCIND TOW AWAY NO STOPPING, 7 AM TO 7 PM MONDAY THRU FRIDAY & 11 AM TO 7 PM SATURDAY AND SUNDAY and ESTABLISH YELLOW COMMERCIAL METERED ZONE, 7 AM TO 6 PM, MONDAY THROUGH FRIDAY Montgomery Street, east side, from 10 feet to 252 feet south of Bush Street
- OO. RESCIND PART TIME GENERAL METERED PARKING SPACES and ESTABLISH YELLOW COMMERCIAL METERED ZONE, 7 AM TO 6 PM, MONDAY THRGOUH FRIDAY Hyde Street, west side, from 29 feet to 109 feet north of Grove Street; Hyde Street, east side, from 4 feet to 48 feet south of Fulton Street; Hyde Street, east side, from 79 feet to 123 feet south of Fulton Street
- PP. RESCIND BLUE ZONE and ESTABLISH YELLLOW COMMERCIAL METERED ZONE, 7 AM TO 6 PM, MONDAY THROUGH FRIDAY Gough Street, west side, from Market Street to 26 feet southerly
- QQ. RESCIND GENERAL METERED PARKING and ESTABLISH YELLLOW COMMERCIAL METERED ZONE, 7 AM TO 6 PM, MONDAY THROUGH FRIDAY Gough Street, west side, from 26 feet to 76 feet south of Market Street
- RR. ESTABLISH YELLOW COMMERCIAL METERED ZONE, 7 AM TO 1 PM, MONDAY THROUGH FRIDAY Grant Avenue, east side, from 120 feet to 162 feet south of Geary Street; Golden Gate Avenue, north side, from 39 feet to 78 feet east of Jones Street; Jones Street, west side, from 70 feet to 133 feet south of Golden Gate Avenue; Grove Street, north side, from 32 feet to 72 feet west of Hyde Street
- SS. ESTABLISH YELLOW COMMERCIAL METERED ZONE, 7 AM TO 6 PM, MONDAY THROUGH SATURDAY Stevenson Street, north side, from 33 feet to 77 feet east of 3rd Street; Hayes Street, south side, from 157 feet to 179 feet west of Larkin

- Street; Fell Street, north side, from 61 feet to 165 feet west of Market Street; Page Street, south side, from 90 feet to 132 feet west of Franklin Street; Franklin Street, west side, from 45 feet to 111 feet north of Page Street
- TT. RESCINDS TOW-AWAY NOT STOPPING ANYTIME and ESTABLISH YELLOW COMMERCIAL METERED ZONE, 7 AM TO 6 PM, MONDAY THROUGH SATURDAY Cyril Magnin Street, east side, from 22 feet to 88 feet south of Ellis Street
- UU. ESTABLISH YELLOW COMMERCIAL METERED ZONE, 9 AM TO 3 PM, MONDAY THROUGH FRIDAY Davis Street, west side, from 23 feet to 91 feet north of Pine Street
- VV. ESTABLISH YELLOW COMMERCIAL METERED ZONE, 10 AM TO 6 PM, MONDAY THROUGH SATURDAY Jessie Street, south side, from 4 feet to 78 feet east of 5th Street
- WW.RESCIND TOW-AWAY NO PARKING ANYTIME EXCEPT LAW ENFORCEMENT VEHICLES and ESTABLISH TOW-AWAY, NO PARKING ANYTIME Stevenson Street, south side, from 7th Street to 375 feet easterly
- XX.ESTABLISH RED ZONE Steuart Street, west side, from Market Street to 14 feet southerly
- YY. RESCIND –YELLOW COMMERCIAL METERED ZONE and ESTABLISH –RED ZONE Spear Street, east side, from 31 feet to 43 feet south of Market Street; Pine Street, south side, from Market Street to 21 feet westerly; Pine Street, north side, from Market Street to 24 feet westerly
- ZZ. RESCIND –TOW-AWAY NO STOPPING 7 AM TO 7 PM EVERYDAY and ESTABLISH –RED ZONE Montgomery Street, east side, from Sutter Street to 20 feet southerly; Montgomery Street, east side, from Post Street to 20 feet northerly
- AAA. RESCIND –TOW-AWAY NO STOPPING 7 AM TO 7 PM, MONDAY THROUGH FRIDAY & 11 AM TO 7 PM, SATURDAY AND SUNDAY and ESTABLISH –RED ZONE Montgomery Street, east side, from Bush Street to 10 feet southerly; Montgomery Street, east side, from Sutter Street to 20 feet northerly
- BBB. ESTABLISH BLUE ZONE Page Street, south side, from Gough Street to 20 feet easterly; Gough Street, west side, from Stevenson Street to 20 feet southerly
- CCC. RESCIND –GREEN METERED SPACE and ESTABLISH –BLUE ZONE 9th Street, east side, from Mission Street to 21 feet northerly
- DDD. ESTABLISH WHITE PASSENGER LOADING ZONE AT ALL TIMES Larkin Street, west side, from 25 feet to 69 feet north of Hayes Street; Franklin Street, west side, from Page Street to 45 feet northerly
- EEE. RESCIND BIKE SHARE STATION and ESTABLISH WHITE PASSENGER LOADING ZONE AT ALL TIMES Steuart Street, west side, from 77 feet to 124 feet south of Market Street
- FFF. RESCIND –PART-TIME WHITE ZONES and ESTABLISH WHITE PASSENGER LOADING ZONE AT ALL TIMES Steuart Street, west side, from 14 feet to 77 feet south of Market Street
- GGG. RESCIND YELLOW COMMERCIAL METERED SPACES and ESTABLISH WHITE PASSNEGER LOADING ZONE AT ALL TIMES Drumm Street, west side, from 6 feet to 68 feet north of California Street; 1st Street, west side, from 19 feet to 59 feet south of Market Street; Ellis Street, north side, from 44 feet to 110 feet west of

- Stockton Street; Eddy Street, south side, from 20 feet to 59 feet west of Cyril Magnin Street
- HHH. RESCIND TOW-AWAY NO STOPPING, 7 AM TO 7 PM EVERYDAY and ESTABLISH WHITE PASSENGER LOADING ZONE AT ALL TIMES Montgomery Street, east side, from 20 feet to 65 feet north of Post Street
- III. RESCIND TOW-AWAY NO STOPPING ANYTIME and ESTABLISH –WHITE PASSENGER LOADING ZONE AT ALL TIMES Stevenson Street, north side, from 2nd Street to 20 feet westerly
- JJJ. RESCIND BLUE ZONE and ESTABLISH WHITE PASSENGER LOADING ZONE AT ALL TIMES Ellis Street, south side, from Cyril Magnin to 80 feet easterly
- KKK. RESCIND GREEN METERED SPACE and ESTABLISH WHITE PASSENGER LOADING ZONE AT ALL TIMES Hayes Street, south side, from 80 feet to 100 feet west of Larkin Street
- LLL. ESTABLISH GREEN METERED PARKING, 30-MINUTE LIMIT, 9 AM TO 6 PM, MONDAY THROUGH FRIDAY Hayes Street, south side, from 179 feet to 223 feet west of Larkin Street
- MMM.RESCIND TOW-AWAY, NO STOPPING, 7 AM TO 9 AM AND 3 PM TO 7 PM, MONDAY THROUGH FRIDAY Montgomery Street, west side, from Sutter Street to Post Street (converts 12 part-time yellow commercial metered spaces to full time)
- NNN. RESCIND TOW-AWAY, NO STOPPING, 3 PM TO 6 PM, MONDAY THROUGH FRIDAY Eddy Street, south side, from Mason Street to Cyril Magnin Street
- OOO. ESTABLISH MUNI ONLY LANE 11th Street, northbound, from Market Street to 134 feet southerly; Charles J Brenham Place, southbound, from McAllister to Market Street
- PPP. ESTABLISH CLASS IV CYCLETRACK (ROADWAY LEVEL) 11th Street, northbound, from Market Street to 222 feet southerly; Valencia Street, northbound, between Market Street and McCoppin Street; Market Street, eastbound, between 11th Street and 10th Street; Market Street, westbound, between Rose Street and Valencia Street
- QQQ. ESTABLISH NO RIGHT TURN EXCEPT MUNI, SAMTRANS, AC TRANSIT, AND BICYCLES Van Ness Avenue, southbound, at Market Street; Market Street, both directions, at Van Ness Avenue
- RRR. ESTABLISH RIGHT LANE MUST TURN RIGHT Market Street, eastbound, between Valencia Street and Gough Street
- SSS. ESTABLISH LEFT TURN ONLY ONTO MARKET STREET 12th Street, northbound, at Market Street
- TTT. ESTABLISH RIGHT TURN ONLY EXCEPT BICYCLES, TAXIS, AC TRANSIT, AND MUNI Market Street, eastbound, at 12th Street
- UUU. ESTABLISH LEFT TURN ONLY EXCEPT BICYCLES, BUSES, TAXIS, AND COMMERCIAL VEHICLES McAllister Street, eastbound, at Jones/Market Streets
- VVV. ESTABLISH TWO-WAY STREET Jones Street, between Market Street and Golden Gate Avenue
- WWW. ESTABLISH YELLOW COMMERCIAL METERED ZONE, 7 AM TO 6 PM, MONDAY THROUGH SATURDAY Van Ness Avenue, west side, from 20 feet to 64 feet south of Hickory Street
  - XXX. ESTABLISH BLUE ZONE Van Ness Avenue, west side, from Hickory Street to 20

- feet southerly
- YYY. RESCIND –YELLOW COMMERCIAL METERED ZONE and ESTABLISH –BLUE ZONE Ellis Street, north side, from 9 feet to 30 feet west of Powell Street
- ZZZ. RESCIND –RED ZONE and ESTABLISH –BLUE ZONE Jones Street, east side, from 25 feet to 46 feet north of McAllister Street
- AAAA. ESTABLISH RIGHT TURN ONLY, EXCEPT MUNI AND BICYCLES Market Street, eastbound, at Beale Street intersection
- BBBB. ESTABLISH CLASS IV CYCLETRACK (SIDEWALK LEVEL) Market Street, eastbound, between 8th Street and Steuart Street; Market Street, westbound, between Steuart Street and Hyde Street; Market Street, eastbound, between Octavia Street and Van Ness Avenue; Market Street, eastbound, between 10th Street and 8th Street; Market Street, westbound, between Hyde Street and Rose Street; Market Street, westbound, between Valencia Street and Octavia Street
- CCCC. ESTABLISH CLASS IV CYCLETRACK (ROADWAY LEVEL) McAllister Street, westbound, between Market Street and Charles J Brenham Place; Charles J Brenham Place, northbound, between Market Street and McAllister Street
- DDDD. ESTABLISH TOW-AWAY, NO STOPPING ANYTIME Market Street, south side, from Steuart Street to 66 feet westerly; Market Street, south side, from Beale Street to Main Street; Market Street, north side, from Front Street to 128 feet easterly; Market Street, south side, from 1st Street to 157 feet westerly; Market Street, south side, from Sansome Street to 145 feet westerly; Market Street, north side, from 2nd Street to 172 feet easterly; Market Street, north side, from 90 feet to 215 feet west of Montgomery Street; Market Street, south side, from 130 feet to 320 feet west of Montgomery Street; Market Street, south side, from 3rd Street to 235 feet westerly; Market Street, south side, from O'Farrell Street to 197 feet westerly; Market Street, north side, from 45 feet to 170 feet west of O'Farrell Street; Market Street, south side, from Powell Street to 277 feet easterly; Market Street, north side, from Powell Street to 5th Street; Market Street, north side, from 62 feet to 187 feet east of Mason Street; Market Street, south side, from Mason Street to 212 feet westerly; Market Street, north side, from 72 feet to 197 feet west of 6th Street; Market Street, south side, from 118 feet to 308 west of 6th Street; Market Street, north side, from UN Plaza mid-block crossing to 175 feet easterly; Market Street, north side, from 87 feet to 227 feet east of UN Plaza mid-block crossing; Market Street, south side, from 167 feet to 292 feet east of UN Plaza mid-block crossing; Market Street, south side, from UN Plaza mid-block crossing to 170 feet westerly (near side center lane boarding island); Market Street, south side, from Gough Street to 107 feet easterly; Market Street, north side, from Gough Street to 107 feet easterly; Market Street, both sides, from Van Ness Avenue to 190 feet; 11th Street, east side, from 154 feet to 222 feet south of Market Street; Market Street, north side, from 40 feet to 160 feet west of 9th Street; Market Street, south side, from 40 feet to 165 feet east of 9th Street
- EEEE. ESTABLISH TOW-AWAY, NO STOPPING ANYTIME Mason Street, west side, between Turk and Mason streets; 6th Street, both sides, from Market Street to 10 feet southerly
- FFFF. ESTABLISH TOW-AWAY, NO STOPPING ANYTIME Market Street, between Octavia Street and Steuart Street, except where there are designated truck loading zones; McAllister Street, north side, from Jones Street to Charles J Brenham Place

- GGGG. RESCIND -YELLOW COMMERCIAL METERED SPACES and ESTABLISH TOW-AWAY, NO STOPPING ANYTIME EXCEPT MUNI, Spear Street, east side, from Mission Street to 137 feet northerly
- HHHH. ESTABLISH NO RIGHT TURN ON RED Market Street, westbound, at McAllister/Jones/Market Streets intersection
- IIII. ESTABLISH NO LEFT TURN EXCEPT MUNI AND BICYCLES Market Street, westbound, at 2nd Street
- JJJJ. ESTABLISH NO LEFT TURN EXCEPT MUNI McAllister Street, westbound, at Charles J Brenham Place
- KKKK. RESCIND RIGHT TURN ONLY Charles J Brenham Place, southbound, at Market Street
- LLLL. ESTABLISH TRAFFIC SIGNAL Market Street at Steuart Street; Market Street, between Powell Street and 4th Street; Grove Street, at Hyde Street
- MMMM. ESTABLISH CROSSWALK Market Street at Main Street, east crossing; Market Street at McAllister Street, east crossing; Hyde Street at Grove Street, north crossing; Fell Street at Polk Street; Market Street, between Gough Street and Brady Street, from south sidewalk to curbside transit stop; Market Street, between 12th Street and South Van Ness Avenue, from south sidewalk to curbside transit stop; Market Street, between Franklin Street and Van Ness Avenue, from north sidewalk to paratransit/taxi loading area; Market Street, between Franklin Street and Van Ness Avenue, from north sidewalk to curbside transit stop; Market Street, between Fell Street and Van Ness Avenue, from north sidewalk to paratransit/taxi loading area; Market Street, between Polk Street and Hayes Street, from north sidewalk to paratransit/taxi loading area and curbside transit stop; Market Street, between 9th Street and 8th Street, from south sidewalk to curbside transit stop and tour bus loading area; Market Street, between UN Plaza midblock and 7th Street, from south sidewalk to curbside transit stop; Market Street, between UN Plaza midblock and Charles J Brenham Place, from north sidewalk to curbside transit stop; McAllister Street, between Jones Street and Leavenworth Street, from north sidewalk to curbside transit stop; Market Street, between 7th Street and 6th Street, from south sidewalk to curbside transit stop; Market Street, between Jones Street and Golden Gate Avenue, from north sidewalk to curbside transit stop; Market Street, between 6th Street and 5th Street, from south sidewalk to curbside transit stop; Market Street, between Mason Street and Cyril Magnin Street, from north sidewalk to curbside transit stop; Market Street, between 4th Street and 3rd Street, from south sidewalk to curbside transit stop; Market Street, between Stockton Street and O'Farrell Street, from north sidewalk to curbside transit stop; Market Street, between 3rd Street and New Montgomery Street, from south sidewalk to curbside transit stop; Market Street, between Kearny Street and Montgomery Street, from north sidewalk to curbside transit stop; Market Street, between 2nd Street and 1st Street, from south sidewalk to curbside transit stop; Market Street, between Sansome Street and Battery Street, from north sidewalk to curbside transit stop; Market Street, between Front Street and Pine Street, from north sidewalk to curbside transit stop; Market Street, between Spear Street and Steuart Street, from south sidewalk to curbside transit stop
  - NNNN. ESTABLISH RAISED CROSSWALK Brady Street at Market Street; Rose Street at Market Street
  - OOOO. ESTABLISH GENERAL METERED PARKING Valencia Street, east side, between

- 111 and 133 feet south of Market Street; Valencia Street, east side, McCoppin Street and 26 feet northerly
- PPPP. ESTABLISH WHITE PASSENGER LOADING ZONE AT ALL TIMES Valencia Street, east side, between 16 to 62 feet south of Market Street
- QQQQ. ESTABLISH TOUR BUS LOADING ZONE ONLY, 5-MINUTE TIME LIMIT Market Street, south side, from 154 feet to 254 feet west of 8th street
- RRRR. ESTABLISH TOW-AWAY, NO STOPPING, EXCEPT TRUCK LOADING ZONE, 12 AM TO 3 PM AND 7:30 PM TO MIDNIGHT, 30-MINUTE LIMIT Market Street, north side, from 30 feet to 170 feet west of Steuart Street; Market Street, north side, from 46 feet to 191 feet west of Fremont Street; Market Street, north side, from 101 feet to 250 feet east of O'Farrell Street; Market Street, north side, from 273 feet to 419 feet west of Stockton Street; Market Street, north side, from 91 feet to 238 feet east of 6th Street; Market Street, north side, from 43 feet to 156 feet east of McAllister Street; Market Street, north side, from 105 feet to 225 feet east of 8th Street; Market Street, north side, from 210 feet to 361 feet east of 9th Street
- SSSS. ESTABLISH TOW-AWAY, NO STOPPING, EXCEPT TRUCK LOADING ZONE, 12 AM TO 6 AM AND 9:30 AM TO MIDNIGHT, 30-MINUTE LIMIT Market Street, south side, from 95 feet to 235 west of Steuart Street; Market Street, south side, from Fremont Street to 121 feet easterly; Market Street, south side, from 46 feet to 191 feet west of Fremont Street; Market Street, south side, from 93 feet to 237 feet east of 2nd Street; Market Street, south side, from Grant Avenue to 108 feet easterly; Market Street, south side, from 165 feet to 311 feet east of 6th Street; Market Street, south side, from 26 feet to 109 feet east of 7th Street; Market Street, south side, from 174 feet to 288 feet east of 8th Street
- TTTT. ESTABLISH PARATRANSIT/TAXI ZONE Market Street, north side, from 47 feet to 221 feet west of Fell Street; Market Street, north side, from 20 feet to 88 feet east of 12th Street; Market Street, north side, from 27 feet to 161 feet east of 10th Street
- UUUU. ESTABLISH YELLOW COMMERCIAL ZONE, 30-MINUTE LIMIT, AT ALL TIMES Market Street, north side, from Kearny Street to 40 feet easterly
- VVVV. ESTABLISH WHITE PASSENGER LOADING ZONE AT ALL TIMES Market Street, south side, from 129 feet to 240 feet east of 11th Street; and

WHEREAS, Final SFMTA decisions, whether made by the City Traffic Engineer or the SFMTA Board, can be reviewed by the Board of Supervisors pursuant to Ordinance 127-18; however, the proposed project is not subject to the Board of Supervisors review because the project is a large capital project that is over \$600M; and

WHEREAS, In accordance with CEQA, the CEQA Guidelines and Chapter 31 of the San Francisco Administrative Code, the San Francisco Planning Department determined that an Environmental Impact Report (EIR) was required for the Better Market Street project and published a Notice of Preparation (NOP) for an Environmental Impact Report (EIR) on January 14, 2015; and

WHEREAS, The Planning Department published the Initial Study and provided public notice of the availability of the Initial Study on March 30, 2016; and

WHEREAS, The Planning Department published the Draft EIR for the proposed project and western variant and provided public notice of the availability of the Draft EIR for public review and comment on February 27, 2019; and

WHEREAS, The San Francisco Planning Commission held a duly noticed public hearing on the Draft EIR on April 4, 2019, and accepted written comments until April 15, 2019; and

WHEREAS, The Planning Department prepared a response to comments received on environmental issues, and made minor text changes to the Draft EIR in a Responses to Comments document published on September 23, 2019; and

WHEREAS, The San Francisco Planning Commission, on October 10, 2019, certified the Final EIR and found that the contents of said report and the procedures through which the report was prepared, publicized, and reviewed complied with the provisions of CEQA, the CEQA Guidelines and Chapter 31 of the San Francisco Administrative Code, and found that the Final EIR was adequate, accurate and objective, and that the Responses to Comments document contains no significant revisions to the Draft EIR; and

WHEREAS, A copy of the Better Market Street FEIR is on file with the Secretary to the SFMTA Board of Directors, and may be found in the records of the Planning Department at 1650 Mission Street in San Francisco, and are incorporated herein by reference; and

WHEREAS, Public Works, the sponsor agency, approved the proposed project with the western variant and adopted the CEQA Findings, including a statement of overriding considerations, and the Mitigation Measure and Reporting Program (MMRP) on October 11, 2019; and

WHEREAS, The public has been notified about the proposed modifications and has been given the opportunity to comment on those modifications through the public hearing process; and, now, therefore, be it

RESOLVED, That Final SFMTA decisions, whether made by the City Traffic Engineer or the SFMTA Board, can be reviewed by the Board of Supervisors pursuant to Ordinance 127-18; however, the proposed project is not subject to the Board of Supervisors review because the project is a large capital project that is over \$600M; and be it further

RESOLVED, The SFMTA Board of Directors has reviewed and considered the Better Market Street Final EIR and record as a whole, and finds that the Better Market Street Final EIR is adequate for the Board's use as the decision-making body for the actions taken herein; and, be it further

RESOLVED, The SFMTA Board of Directors adopts the Better Market Street Final EIR CEQA findings as its own, including the mitigation measures applicable to the Better Market Street Project and western variant, M-TR-1: Construction Management Plan – Additional Measures; M-CP-1a: Prepare and Submit Additional Documentation for the Market Street Cultural Landscape District; M-CP-1b: Develop and Implement an Interpretive Program; M-CP-1c: Hold Public Commemorative and Educational Program Series; M-CP-4: Tribal Cultural

Resources Interpretive Program; M-NO-1: Prepare and Implement a Construction Noise Control Plan to Reduce Construction Noise at Noise-Sensitive Land Uses; M-NO-3: Nighttime Construction Vibration Control Measures – Annoyance; and M-AQ-1: Off-Road Construction Equipment Emissions Minimization; the SFMTA Board of Directors adopts these mitigation measures as a condition of this approval; a copy of the CEQA findings and MMRP are on file with the Secretary to the SFMTA Board of Directors; and, be it further

RESOLVED, That the SFMTA Board of Directors adopts the BMS Project, including the western variant, which consists of a separate bikeway, private vehicle restrictions, Muni only lanes, Muni service and stop changes, a new F line loop, and parking and loading changes; and, be it further

RESOLVED, That the SFMTA Board of Directors concurs with the Planning Department's determination that prohibiting the entry of vehicles on Market Street between Steuart and 9<sup>th</sup> streets, in the westbound direction, and Market Street between 10<sup>th</sup> and Main streets, in the eastbound direction, except for buses, taxis, bicycles, commercial vehicles, and emergency vehicles and on Market Street between 9<sup>th</sup> and 12<sup>th</sup> streets, in the westbound direction, and between 12<sup>th</sup> and 11<sup>th</sup> streets, in the eastbound direction, except for Muni, AC transit, taxis, bicycles, and emergency vehicles, and other vehicular circulation changes are designed to implement Objective 18 of the City's General Plan's Transportation Element pursuant to California Vehicle Code section 21101(f) in order to allow the right-of-way to be allocated for other users of the street, thereby improving safety, prioritizing sustainable transportation modes, providing for loading to support adjacent land uses, and improving Market Street as a civic space; and, be it further

RESOLVED, That the SFMTA Board of Directors finds that prohibiting the entry of vehicles on Market Street between Steuart and 9<sup>th</sup> streets, in the westbound direction, and Market Street between 10<sup>th</sup> and Main streets, in the eastbound direction, except for buses, taxis, bicycles, commercial vehicles, and emergency vehicles provides for the health and safety of citizens pursuant to California Vehicle Code section 21101(f) because collisions on Market Street are of significant concern because they involve a high number of vulnerable roadway users and Market Street has four of the top 10 intersections for pedestrian- and bicycle-involved collisions in the past five years; and, be it further

RESOLVED, That the SFMTA Board of Directors finds that permanently closing Bush/Battery Street, southbound, between Bush and Market streets and Page Street between Franklin and Market streets to vehicular traffic, except for bicycles and emergency vehicles, is necessary in order to enhance safety and comfort for vulnerable street users and to improve traffic and transit operations in the vicinity since SFMTA staff have determined that the above referenced street segments are no longer needed for vehicular traffic, given the closure of Market Street and associated turn restrictions, pursuant to California Vehicle Code section 21101(a); and, be it further

RESOLVED, That the SFMTA Board of Directors approves the parking and traffic modifications, as set forth in Items A through VVVV above, as a part of the BMS Project; and be it further

RESOLVED, That the SFMTA Board amends Transportation Code Division II to designate transit-only areas at the following locations: Market Street, eastbound, between 10<sup>th</sup> and Main streets; Market Street, westbound, between Beale and 8<sup>th</sup> streets; Market Street, eastbound, between Gough and 10<sup>th</sup> streets; Market Street, westbound, between 8<sup>th</sup> and 12<sup>th</sup> streets; 11<sup>th</sup> Street, northbound, from Market Street to 134 feet south of Market Street (in F trackway area); 2<sup>nd</sup> Street, northbound, from Market and Stevenson streets; Main Street, northbound, from Market Street to 180 feet southerly; Charles J Brenham Place, southbound, from McAllister to Market Street; and to rescind transit-only areas on Market Street, eastbound, between 12<sup>th</sup> and 3<sup>rd</sup> streets; and Market Street, westbound, between South Van Ness Avenue and 3<sup>rd</sup> Street.

I certify that the foregoing resolution was adopted by the San Francisco Municipal Transportation Agency Board of Directors at its meeting of October 15, 2019.

R. Brower
Secretary to the Board of Directors

Secretary to the Board of Directors San Francisco Municipal Transportation Agency [Transportation Code - Transit Only Lanes]

Resolution amending Division II of the Transportation Code to designate new Transit-only lanes on 2nd Street, 11th Street, Charles J. Brenham Place, Main Street, and Market Street, and eliminate an existing Transit-only lane on Market Street.

NOTE: Additions are <u>single-underline Times New Roman</u>; deletions are <u>strike-through Times New Roman</u>.

The Municipal Transportation Agency Board of Directors of the City and County of San Francisco enacts the following regulations:

Section 1. Article 600 of Division II of the Transportation Code is hereby amended by revising Section 601, to read as follows:

## SEC. 601. DESIGNATED TRANSIT-ONLY AREAS.

(a) The locations listed in this Section 601 are designated as Transit-only Areas. Any vehicle operating within a Transit-only Area during times that the Transit-only Area is enforced is in violation of Transportation Code, Division I, Section 7.2.72 (Driving in Transit-only Area).

\* \* \* \*

Street, and Market Street, westbound, between Beale Street and 8th Street. Except as to

Municipal Railway vehicles, and authorized emergency vehicles, no vehicle may operate within

Transit-only Areas on Market Street, eastbound, between 10th Street and Main Street and Market

Street, westbound, between Beale Street and 8th Street.

(25) Market Street, eastbound, between Gough Street and 10th

Street, and Market Street, westbound, between 8th Street and 12th Street. Except as to

Municipal Railway and AC Transit vehicles, taxis, and authorized emergency vehicles, no

vehicle may operate within Transit-only Areas on Market Street, eastbound, between Gough Street and 10th Street and Market Street, westbound, between 8th Street and 12th Street.

(26) 11th Street, northbound, from Market Street to 134 feet south **of Market Street.** Except as to Municipal Railway vehicles, and authorized emergency vehicles, no vehicle may operate within Transit-only Areas on 11th Street, northbound, from Market Street to 134 feet south of Market Street.

Charles J. Brenham Place, southbound, from McAllister Street to Market Street. Except as to Municipal Railway vehicles, and authorized emergency vehicles, no vehicle may operate within Transit-only Areas on Charles J. Brenham Place, southbound, from McAllister Street to Market Street.

2<sup>nd</sup> Street, northbound, from Market Street to Stevenson **Street.** Except as to buses, taxicabs, authorized emergency vehicles, bicycles, and commercial vehicles, no vehicle may operate within Transit-only Areas on 2<sup>nd</sup> Street, northbound, from Market Street to Stevenson Street.

(28)

Main Street, northbound, from Market Street to 180 feet south of Market Street. Except as to buses, taxis, authorized emergency vehicles, bicycles, and commercial vehicles, no vehicle may operate within Transit-only Areas on Main Street, northbound, from Market Street to 180 feet south of Market Street.

(2430) Other Transit-Only Areas. Except for buses, taxicabs, vehicles preparing to make a turn, vehicles entering into or exiting from a stopped position at the curb, and vehicles entering into or exiting from a driveway, no vehicle may operate in the following Transit-only Areas during the times indicated:

Hours of Operation	Street	From	То
All Times	1st St.	Market St.	Howard St.
	3rd St.	Townsend St.	Market St.
	4th St.	Market St.	Folsom St.
	16th St. (Westbound)	Third St.	Church St.
	16th St. (Eastbound)	Bryant St.	Potrero Ave.

	16th St. (Eastbound)	Vermont St.	Third St.		
	Bush St. (Eastbound)	151 feet east of Sansome St.	Battery St.		
	Church St.	16th St.	Duboce Ave.		
	Clay St.	Sansome St.	Davis St.		
	Fremont St.	Mission St.	Market St.		
	Fremont St. (Northbound)	Harrison St.	Folsom St.		
l T	Geary St.	Market St.	Gough St.		
	Geary Blvd. (Westbound)	Gough St.	Baker St.		
	Geary Blvd. (Eastbound)	Fillmore St.	Gough St.		
	Geary Blvd. (Eastbound)	Baker St.	Steiner St.		
	Geary Blvd. (Eastbound)	Masonic Ave.	Presidio Ave.		
	Geary Blvd.	Stanyan St.	Collins St.		
	Geneva Ave. (Outbound)	Delano Ave.	280 Freeway Overpass		
l	Judah St.	20th Ave.	La Playa St.		
	Market St. (Eastbound)	12th St.	<del>3rd St.</del>		
	Market St. (Westbound)	So. Van Ness Ave.	<del>3rd St.</del>		
	Mission St <del>reet</del> . (Northbound)	Randall St.	Cesar Chavez St.		
	Mission St <del>reet</del> . (Eastbound)	1st St <del>reet</del> .	Beale St <del>reet</del> .		
	Mission St. (Westbound)	Main St.	1st St <del>reet</del> .		
	Mission St. (Westbound)	11th St.	South Van Ness Ave.		
	Mission St. (Southbound)	Duboce Ave.	Randall St.		
	O'Farrell St.	Stockton St.	Grant St.		
	O'Farrell St.	Franklin St.	Powell St.		
	Otis St. (Outbound)	South Van Ness Ave.	Duboce Ave.		
	Post St.	Gough St.	Grant St.		
	Potrero Ave. (Southbound)	25th St.	18th St.		
	Sacramento St., (Westbound)	Drumm St.	Front St.		
l [	Starr King Way	Gough St.	Franklin St.		
Ι Γ	Stockton St.	Bush St.	Market St.		
	Sutter St.	Gough St.	Kearny St.		

PAGE 4

	Taraval St. (Eastbound)	46th Ave.	17th Ave.		
	Taraval St. (Westbound)	15th Ave.	46th Ave.		
6:00 AM – 10:00 AM,	Bush St. (Eastbound)	Montgomery St.	Sansome St.		
Monday – Friday	Bush St. (Eastbound)	Sansome St.	151 Feet Easterly		
7:00 AM – 9:00 AM,	Mission St. (Eastbound)	11th St.	5th St.		
Monday – Friday	Clay St. (Eastbound)	Powell St.	Sansome St.		
Worlday – Friday	Sacramento St. (Westbound)	Kearny St.	Grant Ave.		
7:00 AM-7:00 PM, Monday-Friday	Sacramento St.	Front St.	Kearny St.		
7:00 AM-6:00 PM,	Mission St. (Eastbound)	5th St.	1st St.		
Monday-Friday	Mission St. (Westbound)	1st St.	4th St.		
3:00 PM – 8:00 PM, Monday – Friday	Bush St. (Eastbound)	Montgomery St.	Sansome St.		
3:30 PM – 7:00 PM, Monday – Friday	Sacramento St. (Westbound)	Kearny St.	Larkin St.		
4:00 PM-6:00 PM,	Mission St. (Eastbound)	11th St.	5th St.		
Monday-Friday	Mission St. (Westbound)	4th St.	11th St.		
3:00 PM-6:00 PM,	Sutter St.	Sansome St.	Kearny St.		
Monday-Friday	Clay St. (Eastbound)	Grant Ave.	Sansome St.		
3:00 PM-7:00 PM, Monday-Friday	Bush St. (Eastbound)	Sansome St.	151 feet Easterly		

Section 2. Effective Date. This ordinance shall become effective 31 days after enactment. Enactment occurs when the San Francisco Municipal Transportation Agency Board of Directors approves this ordinance.

Section 3. Scope of Ordinance. In enacting this ordinance, the San Francisco Municipal Transportation Agency Board of Directors intends to amend only those words, phrases, paragraphs, subsections, sections, articles, numbers, letters, punctuation marks, charts, diagrams, or any other constituent parts of the Transportation Code that

are explicitly shown in this ordinance as additions or deletions in accordance with the "Note" that appears under the official title of the ordinance.

APPROVED AS TO FORM: DENNIS J. HERRERA, City Attorney

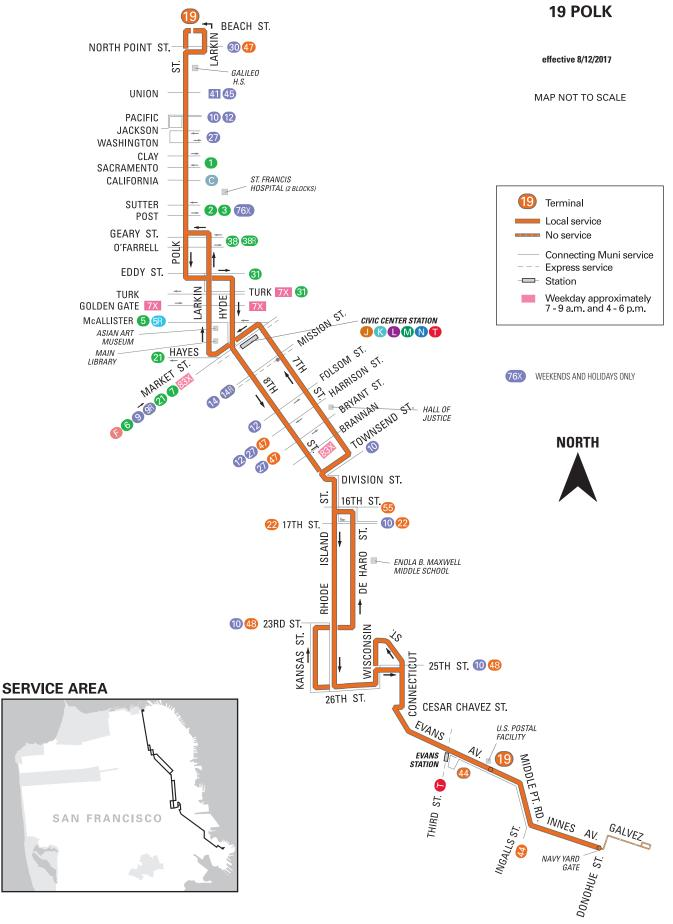
By: JOHN I. KENNEDY **Deputy City Attorney** 

n:\legana\as2019\2000080\01390781.docx

I certify that the foregoing resolution was adopted by the San Francisco Municipal Transportation Agency Board of Directors at its meeting of October 15, 2019.

R.Coomer Secretary to the Board of Directors San Francisco Municipal Transportation Agency





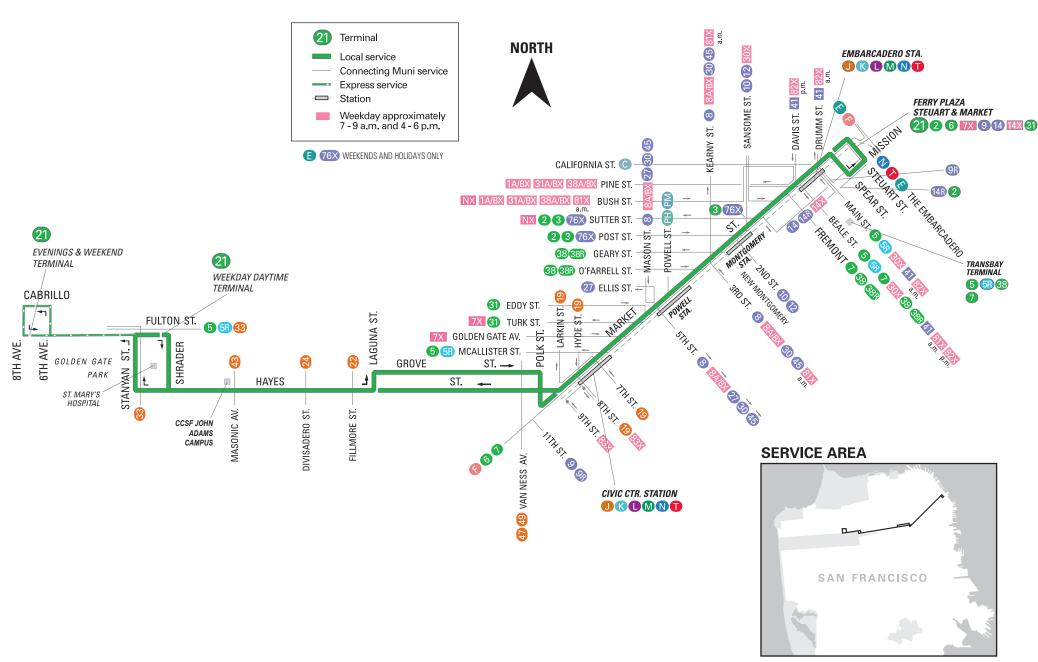




## 21 HAYES

effective 8/18/2018

MAP NOT TO SCALE



Geographic Extent: MARKET ST from 09TH ST/LARKIN ST to 08TH ST/GROVE ST/HYDE ST (0.22 miles/1141.47 feet)

Spatial Intersect: No Restriction (SFMTA 20ft/150ft Buffer)
Data Range: 04/01/2016 to 03/31/2021

Pull Date: 6/23/2021

## **Geographic Extent**



Geographic Extent: MARKET ST from 09TH ST/LARKIN ST to 08TH ST/GROVE ST/HYDE ST (0.22 miles/1141.47 feet)

Spatial Intersect: No Restriction (SFMTA 20ft/150ft Buffer)

Data Range: 04/01/2016 to 03/31/2021

Pull Date: 6/23/2021

## Collision/Party/Victim Table Showing 1 to 42 of 42 entries

Count of Fatal Collisions: 0

Count of Non-Fatal Injury Collisions: 42

Total Count of Fatal/Non-Fatal Injury Collisions: 42

Case ID	Collision Date	Collision Time	Day of Week	Primary Road	Secondary Road	Distance	Direction	Party 1 Type	Party 1 Direction of Travel	Party 1 Movement Preceeding Crash	Party 2 Type	Party 2 Direction of Travel	Party 2 Movement Preceeding Crash	Vehicle Code Violation	Highest Degree of Injury	Type of Collision	Motor Vehicle Involved With	Weather	Lighting
210120626	02/21/2021	17:10	Sunday	MARKET ST	09TH ST	0	Not Stated	Bicyclist	East	Proceeding Straight				CVC 22350	Injury (Complaint of Pain)	Not Stated	Not Stated	Clear	Not Stated
210022351	01/11/2021	07:50	Monday	MARKET ST	LARKIN ST	0	Not Stated	Driver	West	Proceeding Straight	Driver	North	Proceeding Straight	CVC 21453(a)	Injury (Complaint of Pain)	Broadside	Other Motor Vehicle	Cloudy	Daylight
200712960	11/25/2020	15:17	Wednesday	LARKIN ST	HAYES ST	0	Not Stated	Driver	North	Stopped	Driver	North	Proceeding Straight	CVC 21703	Injury (Complaint of Pain)	Rear End	Other Motor Vehicle	Clear	Daylight
200608159	10/08/2020	23:06	Thursday	MARKET ST	09TH ST	0	Not Stated	Pedestrian	East	Not Stated	Driver	West	Slowing/ Stopping	CVC 21955	Injury (Other Visible)	Vehicle/ Pedestrian	Pedestrian	Clear	Dark - Street Lights
200553952	09/14/2020	18:24	Monday	MARKET ST	HAYES ST	55	East	Pedestrian	South	Other	Bicyclist	West	Proceeding Straight	CVC 21954(a)	Injury (Other Visible)	Sideswipe	Not Stated	Clear	Daylight
200480521	08/11/2020	04:42	Tuesday	MARKET ST	HYDE ST	0	Not Stated	Pedestrian	North	Proceeding Straight	Driver	West	Proceeding Straight	CVC 21954(a)	Injury (Severe)	Head-On	Pedestrian	Clear	Dark - Street Lights
200459946	08/01/2020	10:25	Saturday	MARKET ST	HAYES ST	324	East	Bicyclist	West	Proceeding Straight				CVC Unknown	Injury (Other Visible)	Other	Other Object	Clear	Daylight
200118277	02/16/2020	15:24	Sunday	HYDE ST	GROVE ST	0	Not Stated	Bicyclist	West	Traveling Wrong Way	Bicyclist	South	Proceeding Straight	CVC 21650.1	Injury (Other Visible)	Other	Bicycle	Clear	Daylight
200013821	01/06/2020	13:59	Monday	HYDE ST	GROVE ST	0	Not Stated	Pedestrian	East	Proceeding Straight	Driver	South	Proceeding Straight	CVC 21955	Injury (Complaint of Pain)	Vehicle/ Pedestrian	Pedestrian	Clear	Daylight
190966592	12/25/2019	01:10	Wednesday	MARKET ST	HYDE ST	0	Not Stated	Driver	West	Proceeding Straight	Pedestrian	West	Proceeding Straight	CVC 21955	Injury (Complaint of Pain)	Vehicle/ Pedestrian	Pedestrian	Raining	Dark - Street Lights
190791361	10/20/2019	15:05	Sunday	MARKET ST	09TH ST	0	Not Stated	Driver	North	Proceeding Straight	Driver	East	Proceeding Straight	CVC 23152(f)	Injury (Complaint of Pain)	Broadside	Other Motor Vehicle	Clear	Daylight
190706053	09/20/2019	23:20	Friday	HYDE ST	MARKET ST	0	Not Stated	Driver	South	Proceeding Straight	Driver	South	Stopped	CVC 21703	Injury (Other Visible)	Other	Other Motor Vehicle	Clear	Dark - Street Lights
190683570	09/13/2019	10:13	Friday	MARKET ST	09TH ST	0	Not Stated	Driver	East	Making Right Turn	Driver	North	Proceeding Straight	CVC 22107	Injury (Complaint of Pain)	Broadside	Other Motor Vehicle	Clear	Daylight

Geographic Extent: MARKET ST from 09TH ST/LARKIN ST to 08TH ST/GROVE ST/HYDE ST (0.22 miles/1141.47 feet) Spatial Intersect: No Restriction (SFMTA 20ft/150ft Buffer)

Data Range: 04/01/2016 to 03/31/2021

Pull Date: 6/23/2021

Case ID	Collision Date	Collision Time	Day of Week	Primary Road	Secondary Road	Distance	Direction	Party 1 Type	Party 1 Direction of Travel	Party 1 Movement Preceeding Crash	Party 2 Type	Party 2 Direction of Travel	Party 2 Movement Preceeding Crash	Vehicle Code Violation	Highest Degree of Injury	Type of Collision	Motor Vehicle Involved With	Weather	Lighting
190240299	04/05/2019	01:00	Friday	MARKET ST	HYDE ST	0	Not Stated	Driver	South	Proceeding Straight	Other	East	Proceeding Straight	CVC 21453(a)	Injury (Complaint of Pain)	Broadside	Other Motor Vehicle	Clear	Dark - Street Lights
190231862	04/02/2019	10:43	Tuesday	MARKET ST	08TH ST	187	West	Driver	West	Passing Other Vehicle	Driver	West	Proceeding Straight	CVC 21750	Injury (Complaint of Pain)	Sideswipe	Other Motor Vehicle	Raining	Daylight
190081764	02/02/2019	05:18	Saturday	MARKET ST	08TH ST	110	West	Driver	West	Crossed Into Opposing Lane				CVC 22350	Injury (Complaint of Pain)	Hit Object	Fixed Object	Raining	Dark - Street Lights
190039638	01/16/2019	17:51	Wednesday	MARKET ST	HYDE ST	300	West	Driver	West	Changing Lanes	Driver	West	Making Left Turn	CVC 22350	Injury (Complaint of Pain)	Sideswipe	Other Motor Vehicle	Raining	Dark - Street Lights
180860227	11/12/2018	16:41	Monday	MARKET ST	HYDE ST	5	East	Other	West	Stopped In Road	Bicyclist	West	Proceeding Straight	CVC 22517	Injury (Complaint of Pain)	Other	Bicycle	Clear	Daylight
180842617	11/06/2018	08:56	Tuesday	MARKET ST	08TH ST	0	Not Stated	Bicyclist	East	Changing Lanes				CVC Unknown	Injury (Complaint of Pain)	Other	Not Stated	Clear	Daylight
180832527	11/02/2018	12:53	Friday	MARKET ST	HYDE ST	0	Not Stated	Bicyclist	South	Proceeding Straight	Driver	West	Proceeding Straight	CVC 21453(a)	Injury (Complaint of Pain)	Broadside	Bicycle	Clear	Daylight
180706160	09/17/2018	21:02	Monday	MARKET ST	HYDE ST	198	West	Pedestrian	North	Other	Bicyclist	West	Proceeding Straight	CVC 21955	Injury (Other Visible)	Vehicle/ Pedestrian	Pedestrian	Clear	Dark - Street Lights
180682902	09/09/2018	16:44	Sunday	MARKET ST	HYDE ST	0	Not Stated	Driver	West	Proceeding Straight	Pedestrian	South	Proceeding Straight	CVC 21453(a)	Injury (Complaint of Pain)	Vehicle/ Pedestrian	Pedestrian	Clear	Daylight
180652109	08/29/2018	12:45	Wednesday	MARKET ST	09TH ST	0	Not Stated	Driver	North	Proceeding Straight	Driver	Not Stated	Making Left Turn	CVC 21750	Injury (Severe)	Sideswipe	Other Motor Vehicle	Clear	Daylight
180432547	06/11/2018	10:13	Monday	MARKET ST	09TH ST	0	Not Stated	Driver	East	Stopped In Road	Bicyclist	East	Stopped In Road	CVC 22107	Injury (Other Visible)	Sideswipe	Bicycle	Clear	Daylight
180426324	06/05/2018		Tuesday	09TH ST	MARKET ST	0	Not Stated	Other	North	Other	Bicyclist	North	Proceeding Straight	CVC 22517	Injury (Complaint of Pain)	Sideswipe	Bicycle	Clear	Daylight
180399652	05/29/2018	14:52	Tuesday	MARKET ST	08TH ST	81	West	Bicyclist	East	Proceeding Straight				CVC 22350	Injury (Complaint of Pain)	Other	Non- Collision	Clear	Daylight
180365528	05/16/2018	16:37	Wednesday	MARKET ST	08TH ST	50	West	Pedestrian	North	Proceeding Straight	Driver	East	Proceeding Straight	CVC 21954(a)	Injury (Other Visible)	Vehicle/ Pedestrian	Pedestrian	Clear	Daylight
180290931	04/19/2018	20:00	Thursday	MARKET ST	08TH ST	20	East	Driver	East	Stopped In Road	Bicyclist	West	Proceeding Straight	CVC 22517	Injury (Complaint of Pain)	Sideswipe	Bicycle	Clear	Dark - Street Lights
180181910	03/09/2018	15:56	Friday	MARKET ST	09TH ST	72	East	Pedestrian	North	Proceeding Straight	Driver	West	Proceeding Straight	CVC 21955	Injury (Complaint of Pain)	Vehicle/ Pedestrian	Pedestrian	Clear	Daylight

Geographic Extent: MARKET ST from 09TH ST/LARKIN ST to 08TH ST/GROVE ST/HYDE ST (0.22 miles/1141.47 feet) Spatial Intersect: No Restriction (SFMTA 20ft/150ft Buffer)
Data Range: 04/01/2016 to 03/31/2021

Pull Date: 6/23/2021

Case ID	Collision Date	Collision Time	Day of Week	Primary Road	Secondary Road	Distance	Direction	Party 1 Type	Party 1 Direction of Travel	Party 1 Movement Preceeding Crash	Party 2 Type	Party 2 Direction of Travel	Party 2 Movement Preceeding Crash	Vehicle Code Violation	Highest Degree of Injury	Type of Collision	Motor Vehicle Involved With	Weather	Lighting
180137270	02/20/2018	19:40	Tuesday	09TH ST	MARKET ST	0	Not Stated	Driver	North	Proceeding Straight	Driver	North	Changing Lanes	CVC Unknown	Injury (Complaint of Pain)	Sideswipe	Other Motor Vehicle	Clear	Dark - Street Lights
171038334	12/23/2017	17:35	Saturday	MARKET ST	HYDE ST	0	Not Stated	Driver	South	Making Left Turn	Pedestrian	North	Proceeding Straight	CVC 21950(a)	Injury (Complaint of Pain)	Vehicle/ Pedestrian	Not Stated	Cloudy	Dusk - Dawn
170987552	12/07/2017	13:56	Thursday	MARKET ST	08TH ST	96	West	Other	East	Other	Driver	Not Stated	Stopped In Road	CVC Unknown	Injury (Complaint of Pain)	Rear End	Train	Clear	Daylight
170975212	12/01/2017	18:51	Friday	MARKET ST	08TH ST	0	Not Stated	Pedestrian	Not Stated	Not Stated	Driver	West	Proceeding Straight	CVC 21954(a)	Injury (Complaint of Pain)	Not Stated	Pedestrian	Clear	Dark - Street Lights
170926538	11/13/2017	20:20	Monday	MARKET ST	08TH ST	125	West	Driver	East	Parked	Bicyclist	East	Proceeding Straight	CVC 22517	Injury (Other Visible)	Sideswipe	Bicycle	Clear	Dark - Street Lights
170635494	08/05/2017	05:06	Saturday	HAYES ST	LARKIN ST	0	Not Stated	Driver	West	Making Left Turn				CVC 22350	Injury (Other Visible)	Other	Fixed Object	Clear	Dark - Street Lights
170566849	07/11/2017	19:15	Tuesday	09TH ST	MARKET ST	0	Not Stated	Driver	North	Parked	Bicyclist	North	Proceeding Straight	CVC 22517	Injury (Other Visible)	Sideswipe	Bicycle	Clear	Daylight
170376466	05/08/2017	08:15	Monday	MARKET ST	08TH ST	168	West	Other	East	Changing Lanes	Bicyclist	East	Proceeding Straight	CVC 22107	Injury (Complaint of Pain)	Other	Bicycle	Clear	Daylight
170218040	03/16/2017	19:26	Thursday	MARKET ST	08TH ST	0	Not Stated	Bicyclist	West	Proceeding Straight				CVC 22350	Injury (Other Visible)	Hit Object	Other Object	Wind	Dusk - Dawn
170164982	02/27/2017	08:14	Monday	MARKET ST	09TH ST	0	Not Stated	Bicyclist	East	Stopped In Road	Pedestrian	North	Stopped In Road	CVC 21453(a)	Injury (Complaint of Pain)	Not Stated	Pedestrian	Clear	Daylight
160508475	06/23/2016	08:18	Thursday	MARKET ST	09TH ST	0	Not Stated	Pedestrian	North	Not Stated	Driver	East	Proceeding Straight	CVC 21456(b)	Injury (Other Visible)	Vehicle/ Pedestrian	Pedestrian	Clear	Daylight
160481122	06/13/2016	17:15	Monday	MARKET ST	08TH ST	26	West	Pedestrian	South	Other	Driver	West	Making Right Turn	CVC 21955	Injury (Severe)	Vehicle/ Pedestrian	Pedestrian	Clear	Daylight
160312925	04/16/2016	13:34	Saturday	09TH ST	MARKET ST	100	South	Driver	West	Changing Lanes	Driver	West	Stopped In Road	CVC 22107	Injury (Complaint of Pain)	Rear End	Other Motor Vehicle	Clear	Daylight

Geographic Extent: MARKET ST from 09TH ST/LARKIN ST to 08TH ST/GROVE ST/HYDE ST (0.22 miles/1141.47 feet)

Spatial Intersect: No Restriction (SFMTA 20ft/150ft Buffer)

Data Range: 04/01/2016 to 03/31/2021

Pull Date: 6/23/2021

## Metadata Information

#### **Collision Filters**

Database Source: TransBASESF.org Database Pull Date: 6/23/2021 Collision Level: Injury Collisions Boundary: MARKET ST from 09TH ST/LARKIN ST to 08TH ST/ GROVE ST/HYDE ST (0.22 miles/1141.47 feet) Collision Dates: 04/01/2016 to 03/31/2021 Collision Month Filter(s): No Restrictions Collision Distance: Any Distance Collision Severity Filter(s): No Restrictions Primary Collision Factor Filter(s): No Restrictions Collision Type Filter(s): No Restrictions Intersection/Midblock: No Restriction (SFMTA 20ft/150ft Buffer)

#### Party Filters

Party Involved Type: No Restrictions Party Involved Gender: No Restrictions Party Involved at Fault: No Restrictions Party Involved Age: No Restriction Party Involved Sobriety: No Restrictions Party Involved Condition: No Restrictions Party Involved Direction of Travel: No Restrictions Party Involved Safety Equipment 1: No Restrictions Party Involved Safety Equipment 2: No Restrictions Party Involved Insurance: No Restrictions Party Involved Other Associated Factors: No Restrictions

Party Involved Movement Preceding Collision: No Restrictions Party Involved Vehicle Type: No Restrictions Party Involved Race: No Restrictions Party Involved Special Info: No Restrictions

#### Victim Filters

Victim Involved Role: No Restrictions Victim Involved Degree of Injury: No Restrictions Victim Involved Age: No Restriction Victim Involved Seating Position: No Restrictions Victim Involved Safety Equipment: No Restrictions Victim Involved Ejected: No Restrictions

#### **Environmental Filters**

Neaest Traffic Control: No Restriction Intersecting Speed Limit: No Restriction Intersecting Network: No Restriction Intersecting Street Class: No Restriction Weather Description: No Restrictions Lighting Description: No Restrictions