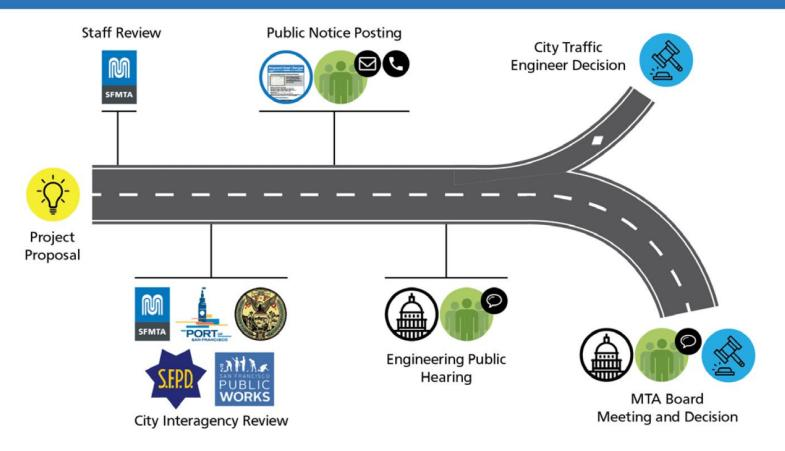


July 30, 2021 Engineering Public Hearing

https://sfmta.com/enghearing Conference Line: 888-398-2342 Participation Code: 8647385#

Proposed Street Changes

How does a proposed street change get approved?



https://www.sfmta.com/committees/engineering-public-hearings



Public Hearing Decision Posting

Results will be posted by 5 PM next Friday

https://www.sfmta.com/calendar/engineering-public-hearing-meeting-july-30-2021

Referenced Materials

Engineering Public Hearing Agenda, July 17, 2020 Engineering Public Hearing Agenda, July 17, 2020

Engineering Public Hearing Results, July 17, 2020 Public Hearing Results, July 17, 2020



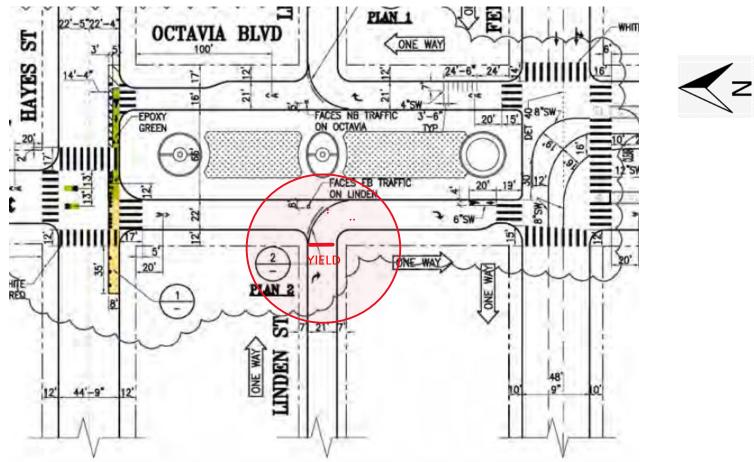


July 30, 2021 Engineering Public Hearing

https://sfmta.com/enghearing Conference Line: 888-398-2342 Participation Code: 8647385#

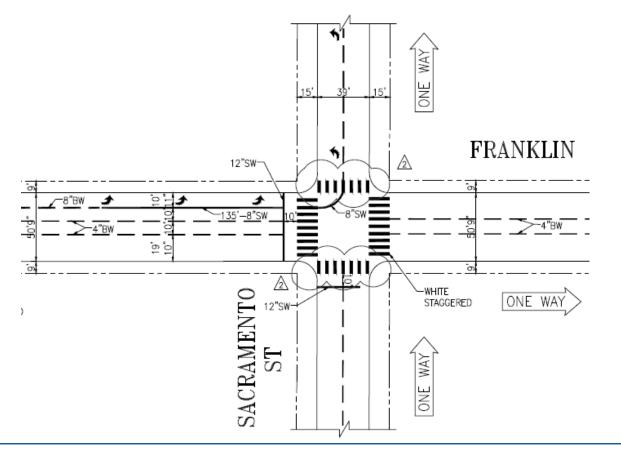
1. ESTABLISH – YIELD SIGN

Linden Street, eastbound, at Octavia Boulevard (Supervisor District 5) (Approvable by the City Traffic Engineer) Jeffrey Tom, jeffrey.tom@sfmta.com





2. ESTABLISH – NO TURN ON RED Sacramento Street, westbound, at Franklin Street Franklin Street, northbound, at Sacramento Street (Supervisor District 2) (Approvable by the City Traffic Engineer) Jeffrey Tom, jeffrey.tom@sfmta.com



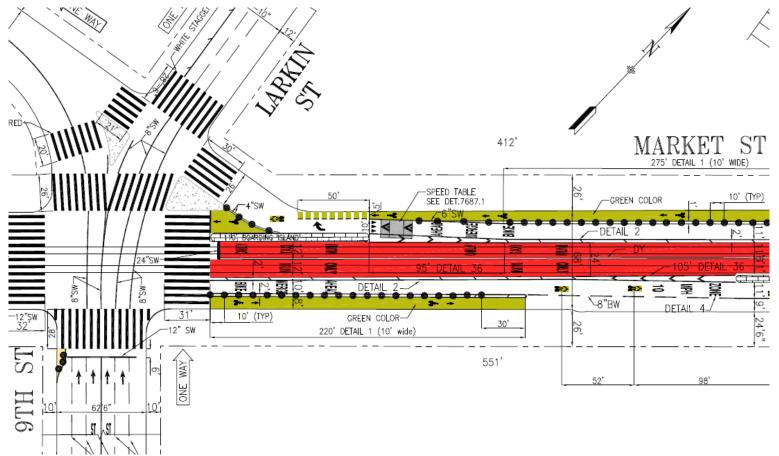


Conference Line: 1-888-398-2342 (use participation code: 8647385)



3. ESTABLISH - SPEED TABLE

Market Street, westbound, between Larkin Street and Hyde Street (Supervisor District 6) (Approvable by the City Traffic Engineer) Michael Tamin, michael.tamin@sfmta.com

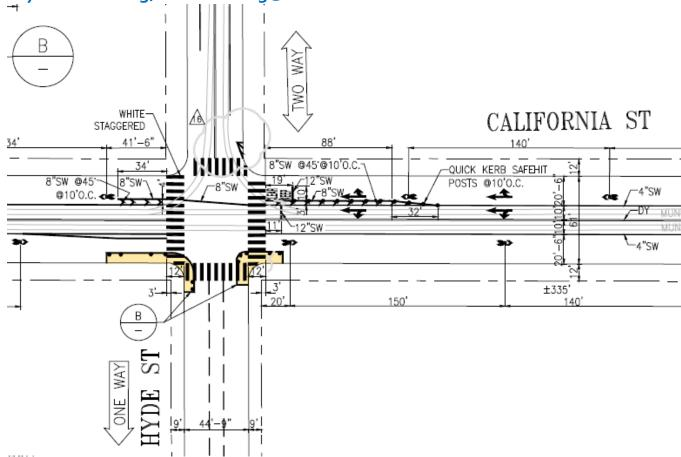


Conference Line: 1-888-398-2342 (use participation code: 8647385)



4. ESTABLISH – NO TURN ON RED

California Street, westbound, approaching Hyde Street (Supervisor District 3) (Approvable by the City Traffic Engineer) Edward Tang, edward.tang@sfmta.com



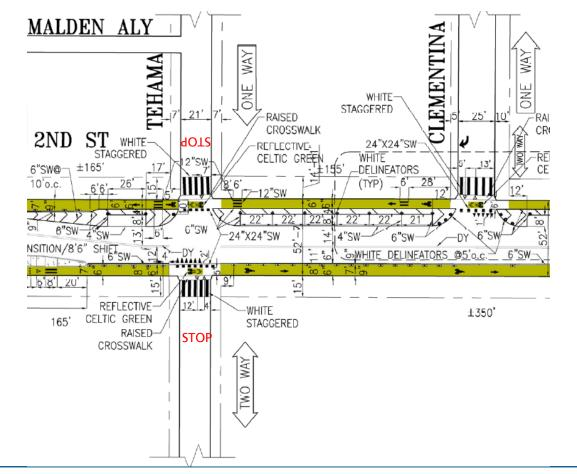
Conference Line: 1-888-398-2342 (use participation code: 8647385)





5. ESTABLISH - STOP SIGNS

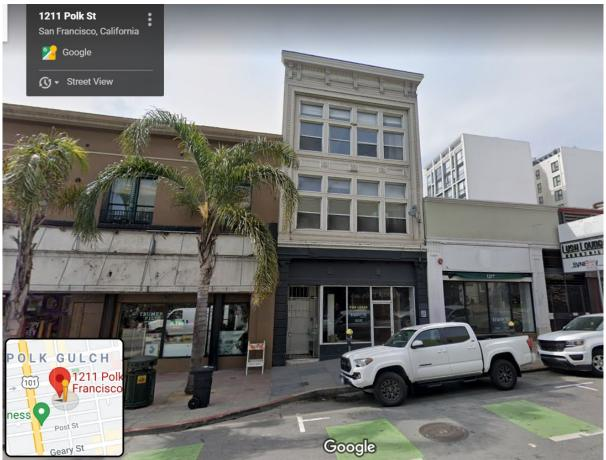
Tehama Street, eastbound and westbound at 2nd Street (Supervisor District 6) (Approvable by the City Traffic Engineer) Maurice Growney, maurice.growney@sfmta.com



Conference Line: 1-888-398-2342 (use participation code: 8647385)



6. ESTABLISH–RESIDENTIAL PERMIT PARKING AREA C (Eligibility only, no signs) 1211 Polk Street eligibility for residents (Supervisor District 3) (Requires approval by the SFMTA Board) Gerry Porras, gerry.porras@sfmta.com



Conference Line: 1-888-398-2342 (use participation code: 8647385)




7. ESTABLISH–RESIDENTIAL PERMIT PARKING AREA I (Eligibility only, no signs) 1-11 Lilac Street eligibility for residents (Supervisor District 9) (Requires approval by the SFMTA Board) Gerry Porras, gerry.porras@sfmta.com





8. ESTABLISH–RESIDENTIAL PERMIT PARKING AREA U (Eligibility only, no signs) 5 Hallam Street eligibility for residents (Supervisor District 6) (Requires approval by the SFMTA Board) Gerry Porras, gerry.porras@sfmta.com



Conference Line: 1-888-398-2342 (use participation code: 8647385)




9. ESTABLISH - RESIDENTIAL PERMIT PARKING AREA X (Eligibility only, no signs) 655 Kansas Street (Supervisor District 10) (Requires approval by the SFMTA Board) Raynell Cooper, raynell.cooper@sfmta.com






10. ESTABLISH–RESIDENTIAL PERMIT PARKING AREA U (Eligibility only, no signs) 766 Harrison Street eligibility for residents (Supervisor District 6) (Requires approval by the SFMTA Board) Gerry Porras, gerry.porras@sfmta.com






11. ESTABLISH - RESIDENTIAL PERMIT PARKING AREA S (Eligibility only, no signs) 11 Franklin Street (Supervisor District 5) (Requires approval by the SFMTA Board) Raynell Cooper, raynell.cooper@SFMTA.com






12. ESTABLISH - RESIDENTIAL PERMIT PARKING AREA S (Eligibility only, no signs) Unit block of Rose Street, south side (Supervisor District 5) (Requires approval by the SFMTA Board) Raynell Cooper, raynell.cooper@sfmta.com






13. ESTABLISH - RESIDENTIAL PERMIT PARKING AREA Y (Eligibility only, no signs) 88 Townsend Street (Supervisor District 6) (Requires approval by the SFMTA Board) Raynell Cooper, raynell.cooper@sfmta.com



Conference Line: 1-888-398-2342 (use participation code: 8647385)




14. ESTABLISH - RESIDENTIAL PERMIT PARKING AREA C (Eligibility only, no signs) 536 Leavenworth (Supervisor District 6) (Requires approval by the SFMTA Board) Raynell Cooper, raynell.cooper@sfmta.com






15. ESTABLISH - RESIDENTIAL PERMIT PARKING AREA U (Eligibility only, no signs) 785 Brannan Street (Supervisor District 6) (Requires approval by the SFMTA Board) Gerry Porras, gerry.porras@sfmta.com






16. ESTABLISH - RESIDENTIAL PERMIT PARKING AREA S (Eligibility only, no signs) 800 block of Buchanan Street, both sides, between Grove Street and Fulton Street (Supervisor District 5) (Requires approval by the SFMTA Board) Raynell Cooper, raynell.cooper@sfmta.com



Conference Line: 1-888-398-2342 (use participation code: 8647385)




17. ESTABLISH - RESIDENTIAL PERMIT PARKING AREA U (Eligibility only, no signs) 911 Bryant Street and 500 7th Street (Supervisor District 6) (Requires approval by the SFMTA Board) Raynell Cooper, raynell.cooper@sfmta.com



Conference Line: 1-888-398-2342 (use participation code: 8647385)



18. ESTABLISH - RESIDENTIAL PERMIT PARKING AREA C (Eligibility only, no signs) 921-925 Post Street (Supervisor District 6) (Requires approval by the SFMTA Board) Raynell Cooper, raynell.cooper@sfmta.com





19. ESTABLISH - RESIDENTIAL PERMIT PARKING AREA R (Eligibility only, no signs) 1075 O'Farrell Street (Supervisor District 5) (Requires approval by the SFMTA Board) Raynell Cooper, raynell.cooper@sfmta.com





20. ESTABLISH - RESIDENTIAL PERMIT PARKING AREA S (Eligibility only, no signs) 3623-3649 18th Street, south side (Supervisor District 8) (Requires approval by the SFMTA Board) Raynell Cooper, raynell.cooper@sfmta.com



Conference Line: 1-888-398-2342 (use participation code: 8647385)

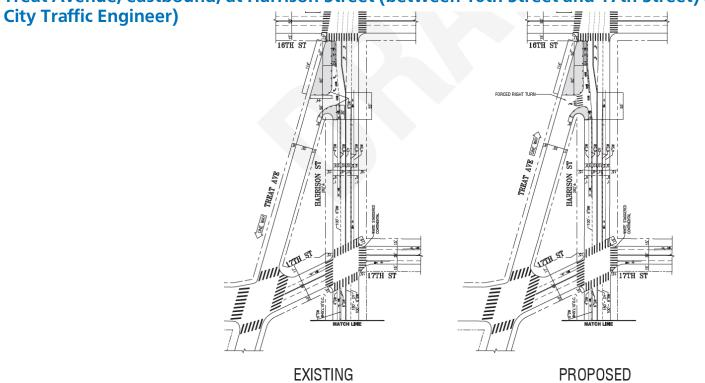


21. ESTABLISH – STOP SIGN Rockwood Court, northbound, at Rockaway Avenue (Supervisor District 7) (Approvable by the City Traffic Engineer) Amy Chun, amy.chun@sfmta.com





22(a). RESCIND – ONE-WAY STREET
Treat Avenue, southbound, from Harrison Street to 17th Street
22(b). ESTABLISH – ONE-WAY STREET
Treat Avenue, northbound, from 17th Street to Harrison Street (reverses this existing one-way street)
(Requires approval by the SFMTA Board)
22(c). ESTABLISH – RIGHT TURN ONLY
Treat Avenue, eastbound, at Harrison Street (between 16th Street and 17th Street) (Approvable by the





Conference Line: 1-888-398-2342 (use participation code: 8647385)

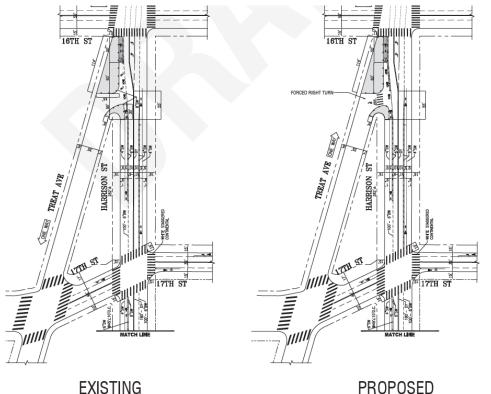


22(d). RESCIND – STOP SIGN Treat Avenue, southbound, at 17th Street (removes existing stop) (Approvable by the City Traffic Engineer)

22(e). ESTABLISH – STOP SIGN

Treat Avenue, eastbound, at Harrison Street (between 16th Street and 17th Street)

(Supervisor District 9) (Approvable by the City Traffic Engineer) Amy Chun, amy.chun@sfmta.com





Conference Line: 1-888-398-2342 (use participation code: 8647385)



23(a). RESCIND – GENERAL METERED PARKING, 2-HOUR TIME LIMIT, 7 AM TO 6 PM, MONDAY THROUGH SATURDAY

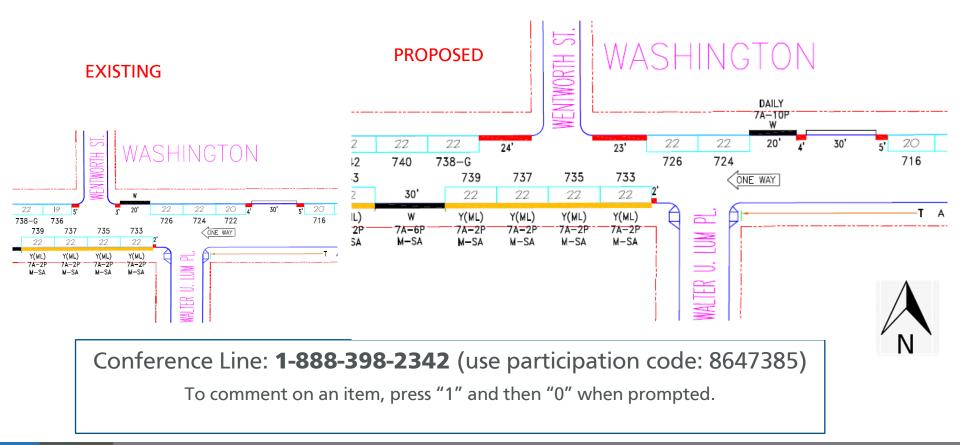
ESTABLISH – RED ZONE

Washington Street, north side, at 5 feet to 24 feet west of Wentworth Place (19-foot zone, replaces meter 736) (Approvable by the City Traffic Engineer)

23(b). RESCIND - PASSENGER LOADING ZONE, 7 AM TO 10 PM, DAILY

ESTABLISH – RED ZONE

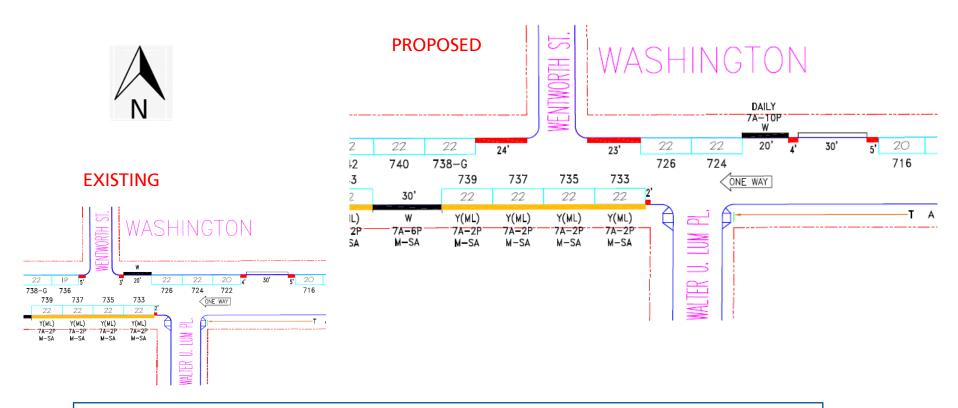
Washington Street, north side, at 3 feet to 23 feet east of Wentworth Place (20-foot zone, replaces passenger loading zone) (Approvable by the City Traffic Engineer)



23(c). RESCIND – GENERAL METERED PARKING, 2-HOUR TIME LIMIT, 7 AM TO 6 PM, MONDAY THROUGH SATURDAY

ESTABLISH - PASSENGER LOADING ZONE, 7 AM TO 10 PM, DAILY

Washington Street, north side, at 67 feet to 87 feet east of Wentworth Place (replaces meter 722) (Supervisor District 3) (Approvable by the City Traffic Engineer) Amy Chun, amy.chun@sfmta.com)



Conference Line: 1-888-398-2342 (use participation code: 8647385)



24(a). RESCIND – METERED YELLOW ZONE, COMMERCIAL LOADING, 30-MINUTE TIME LIMIT, 7 AM TO 6 PM, MONDAY THROUGH SATURDAY

ESTABLISH – RED ZONE

Jackson Street, south side, from Davis Street to 23 feet westerly (replaces 23-foot yellow zone, meter 101) (Approvable by the City Traffic Engineer)

24(b). RESCIND – GENERAL METERED PARKING, 2-HOUR TIME LIMIT, 9 AM TO 6 PM, MONDAY THROUGH SATURDAY

ESTABLISH – METERED YELLOW ZONE, COMMERCIAL LOADING, 30-MINUTE TIME LIMIT, 7 AM TO 6 PM, MONDAY THROUGH SATURDAY

Jackson Street, south side, from 46 feet to 68 feet west of Davis Street (22-foot space, relocates yellow zone from meter 101 to 105) (Supervisor District 3) (Approvable by the City Traffic Engineer) Amy Chun, amy.chun@sfmta.com

		TA-OP Y(ML)	M-SAT Y (Mb)			and the second			Sec. 16		
22	22	22	. 22	22	22	22	22	22	22	22 4 2	
122	120	118	116 1	114	112	110	108	100 E	XISTIN	TING	
	119	117	115	113	111	109	107	105	103	101	
30'	22	22	22	22	22	22	2.2	22	23.	23	
BW	0	0 0	74- NO		Y(MTOL) JA- NOON	Y DUMT	-7 0	0	0 7 (ML)1 74-6 P	Y (M- 5 AT.	
		Sec. 1				ROPO	SED		tan ing pa		

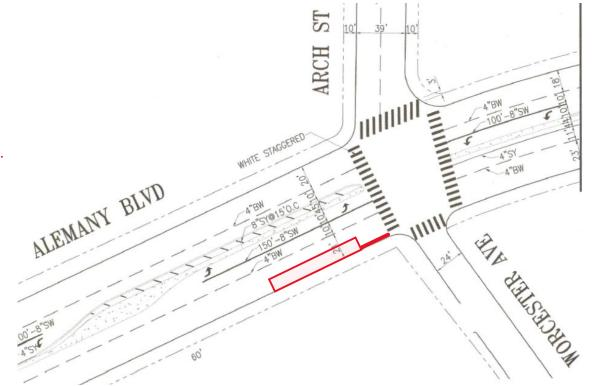
Conference Line: 1-888-398-2342 (use participation code: 8647385)



25(a). ESTABLISH - BUS ZONE Alemany Boulevard, south side, from 20 feet to 112 feet west of Worcester Avenue (Requires approval by the SFMTA Board) 25(b). ESTABLISH - RED ZONE

Alemany Boulevard, south side, Worcester Avenue to 20 feet westerly

(Supervisor District 7) (Approvable by the City Traffic Engineer) Edgar Orozco, edgar.orozco@sfmta.com





26(a). ESTABLISH – SPEED CUSHION A. Williams Avenue, between Ceres Street and Mendell Street B. Williams Avenue, between Lucy Street and Ceres Street C. Williams Avenue, between Apollo Street and Venus Street (Approvable by the City Traffic Engineer)





26(b). ESTABLISH – RED ZONE

- A. Williams Avenue, south side, from Phelps Street to 50 feet easterly
- B. Williams Avenue, north side, from Vesta Street to 30 feet easterly

C. Williams Avenue, south side, from 60 feet west of Apollo Street to 30 feet east of the west side crosswalk (painted safety zone)

- D. Apollo Street, west side from Williams Avenue to 10 feet northerly
- E. Williams Avenue, north side, from Venus Street to 22 feet easterly
- F. Williams Avenue, north side, from Neptune Street to 31 feet westerly (painted safety zone)
- G. Williams Avenue, north side, from Neptune Street to 20 feet easterly
- H. Neptune Street, west side from Williams Avenue to 10 feet northerly (painted safety zone)
- I. Williams Avenue, south side, from Newhall Street to 28 feet easterly (painted safety zone)
- J. Newhall Street, east side from Williams Avenue to 10 feet southerly (painted safety zone)
- K. Williams Avenue, south side, from west side crosswalk of Reddy Street to 20 feet westerly
- L. Reddy Street, east side, from Williams Avenue to 20 feet northerly
- M. Williams Avenue, south side, from Mendell Street to 30 feet westerly
- N. Williams Avenue, south side, from Mendell Street to 20 feet easterly
- O. Williams Avenue, north side, from east side crosswalk of Mendell Street to 20 feet westerly
- P. Ceres Street, west side from Williams Avenue to 10 feet northerly
- Q. Williams Avenue, north side, from Ceres Street to 25 feet easterly
- R. Williams Avenue, north side, from Ceres Street to 10 feet westerly
- S. Williams Avenue, north side, from Lucy Street to 20 feet easterly
- T. Lucy Street, west side from Williams Avenue to 10 feet northerly
- (Approvable by the City Traffic Engineer)

26(c). ESTABLISH – NO PARKING ANYTIME

A. Williams Avenue, north side from Diana Street to 50 feet west of Reddy Street B. Williams Avenue, south side from 48 feet to 260 feet west of Reddy Street (Requires approval by the SFMTA Board)

Conference Line: 1-888-398-2342 (use participation code: 8647385)



26(d). ESTABLISH – STOP SIGN A. Ceres Street, southbound, at Williams Avenue B. Lucy Street, southbound, at Williams Avenue (Approvable by the City Traffic Engineer)

26(e). ESTABLISH – PERPENDICULAR PARKING A. Williams Avenue, south side, from Apollo Street to 55 feet west of Venus Street B. Williams Avenue, north side, from Reddy Street to Mendell Street C. Williams Avenue, north side, from Ceres Street to Lucy Street D. Williams Avenue, south side, from Newhall Street to 50 feet west of Diana Street (Requires approval by the SFMTA Board)

26(f). RESCIND – NO PARKING EXCEPT BICYCLES RESCIND – BIKE SHARE STATION Williams Avenue, south side, from Apollo Street to 53 feet easterly (Approvable by the City Traffic Engineer)

26(g). ESTABLISH – NO PARKING EXCEPT BICYCLES ESTABLISH – BIKE SHARE STATION Williams Avenue, south side, from 30 feet to 83 feet easterly of west leg of Apollo Street (shifts an existing 42'-7" bike share station with a 3-foot red zone on the east side of the station and a 5-foot red zone on the west side of the station) (Approvable by the City Traffic Engineer)

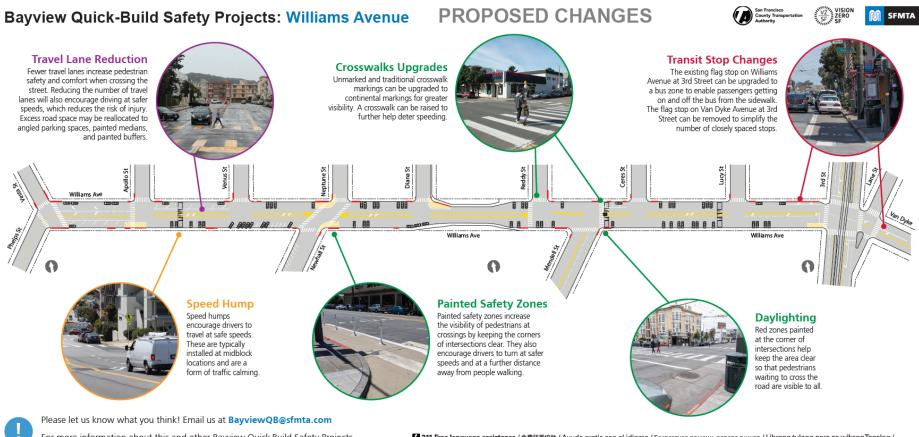
26(h). ESTABLISH – BUS ZONE Williams Avenue, north side, from 3rd Street to 100 feet westerly (converts flag-stop to bus zone for 54-Felton) (Requires approval by the SFMTA Board)

26(i). RESCIND – FLAG STOP Van Dyke Avenue, north side, east of Lane Street (removes flag-stop for 54-Felton) (Supervisor District 10) (Requires approval by the SFMTA Board) Jen Wong, jennifer.wong@sfmta.com

Conference Line: 1-888-398-2342 (use participation code: 8647385)



26(a through i)



For more information about this and other Bayview Quick-Build Safety Projects, we invite you to visit: www.sfmta.com/BayviewQuickBuild

Conference Line: 1-888-398-2342 (use participation code: 8647385)



Public Hearing Decision Posting

Results will be posted by 5 PM next Friday

https://www.sfmta.com/calendar/engineering-public-hearing-meeting-july-30-2021

Referenced Materials

Engineering Public Hearing Agenda, July 17, 2020 Engineering Public Hearing Agenda, July 17, 2020

Engineering Public Hearing Results, July 17, 2020 Public Hearing Results, July 17, 2020





Next Engineering Public Hearing August 13, 2021

https://sfmta.com/enghearing Conference Line: 888-398-2342 Participation Code: 8647385#