SFMTA - TASC SUMMARY SHEET

PreStaff_Date: 6/24/2021 Requested_by: SFMTA Handled: Eddie Tsui	☐ Public Hearing ☐ Public Hearing		No objections:
Section Head : TF 7F	Informational / PH - Regular	Other	Other:
Location: Diamond Heights Boule	evard, between Clippe	r Street and	Sussex Street
Subject: Speed Limit			
PROPOSAL / REQUEST: RESCIND30 MPH SPEED LIMIT ESTABLISH25 MPH SPEED LIMIT Diamond Heights Boulevard, between C Eddie Tsui, eddie.tsui@sfmta.com (Supe		x Street	
The proposed reduction in the speed lim survey.	nit is being recommende	ed by the SFM	ITA based on an updated speed
BACKGROUND INFORMATION / CO			
A revised speed survey for this section of 31.84 mph.		levard finds a	n average 85th percentile speed
The closest 5 mph increment is 30 mph; reduction for special conditions, including			
Section 702 of the Transportation Code v	would need to be revise	d to enact this	s new speed limit.
HEARING NOTIFICATION AND PRO	OCESSING NOTES:		MENTAL CLEARANCE BY: □ Attached □ Pending



ENGINEERING AND TRAFFIC SURVEY

I. LOCATION: Diamond Heights Boulevard, between Clipper Street and Sussex Street

Street width is more than 40 feet:

yes no

This Engineering and Traffic Survey was prepared according to the regulations and procedures in Part 2, Section 2B.13 of the California Manual on Uniform Traffic Control Devices.

This survey was performed on the 26th day of April and the 8th day of June 2021 at my direction by qualified engineering personnel. The results of the survey are presented in the following synopsis.

II. SPEED SURVEY RESULTS

Date Conducted: Monday, April 26, 2021

Tuesday, June 8, 2021

Time of Day: 3:20 to 4:20 PM on April 26, 2021

2:25 to 5:00 PM on June 8, 2021

Weather Conditions: Clear Traffic Conditions: Free Flow

85th Percentile Speed

Location 1: Diamond Heights Boulevard, between Sussex and Berkeley Way

Northbound: 33.7 mph Southbound: 32.0 mph

Location 2: Diamond Heights Boulevard, between Berkeley Way and Addison Street

Northbound: 30.3 mph Southbound: 31.9 mph

Location 3: Diamond Heights Boulevard, between Diamond Street and Gold Mine Drive

Northbound: 35.1 mph Southbound: 33.1 mph

Location 4: Diamond Heights Boulevard, between Carnelian Way and Duncan Street

Northbound: 27.0 mph Southbound: 31.6 mph

III. COLLISION RATE

(A) Coverage (5-years): 4/1/2016-3/31/2021

(B) Number of Collisions: 22

(C) 24-Hour Volume: 12,060 vehicles

(D) Length of Section: 6,365 feet or 1.21 miles

San Francisco Municipal Transportation Agency

1 South Van Ness Avenue, 7th Floor

San Francisco, CA 94103

SFMTA.com



Collision rate = $[(B) \times 10^{6}] / [(A) \times 365 \times (C) \times (D)] = 0.83 \text{ collisions/MVM}$

IV. SPECIAL CONDITIONS

Bicycle and pedestrian safety; uncontrolled crosswalks.

- V. This survey justifies a speed limit of 25 mph for *Diamond Heights Boulevard, between Clipper Street and Sussex Street*. as adjusted by applicable provisions of the California Manual on Uniform Traffic Control Devices. The existing speed limit is 30 mph.
- VI. I certify that this document is a true and accurate copy of the original on file with the San Francisco Municipal Transportation Agency.

	Date	
Ricardo A. Olea		
City Traffic Engineer		



24-Hour Volume Calculation

LOCATION:

Diamond Heights Boulevard between Sussex and Clipper Street's

DAY:

Tuesday

DATE:

10-18-2016

TIME OF 10 MIN

COUNT:

11:30 A.M.-11:40 A.M. (location #1 below)

12:50 P.M.- 1:00 P.M. (location #2 below)

WEATHER:

Clear

AREA TYPE:

Residential

TRAFFIC

CONDITIONS:

Normal

RECORDED BY:

J. Calderon

10 Minute Counts:

Location 1: Diamond Heights between Berkeley Way and Sussex Street

Northbound: 33

Southbound: 33

Location 2: Diamond Heights between Diamond Street and Gold Mine Dr.

Northbound: 55

Southbound: 80

24 Hour Volume:

(A) Location 1 Total Volume = 66

(B) Location 2 Total Volume = 135

(C) Average Volume of All Locations = 100.5

24 Hour Volume = (C) x 6 x 20 = 12,060 vehicles / day

LOCATION Diamond Heights Blvd., between Berkeley Way & Sussex St.

DAY Tuesday DATE 6-8-2021 TIME: START 4:08 PM STOP 5:00 PM

WEATHER Clear NO. LANES Z RECORDED BY Tom Folks

COMMENTS_

	ION North bo			DIREC	ITION South	DOUNGE	
H	TALLY	NO.	9	MPH	TALLY	NÒ.	
ER				OVER			
9			September 1	49	1		-
8	the state of the s			48			tenenatral
7	dynagod ny y y nagogo attend o hi hi na ni hi na nagogo i nagogo pa de mandestratemente. 		windowin-land-up-	47	The state of the s		deposition
6	dragogi ne jejene jejeneje meje i meje drije menemente jejemente promotorio i meneme je je i meneme je je je i	The second secon	-philippine representation	45	Capadiglicaniang/M-infe/myna-myna-at-hannya		tesimp#5-741/4
5		Austrianiyaniyaniya yada saqayaniy	· designation of the state of t	45			Adjusting (Co.)
4		Security of the second second second		44		,	-parameter
3				43	Control to the control of the contro	The State of the S	tankin (kangan)
2		- Andrew Opposite Commission of the Commission o	Nation/mentalphysical	42	adm-h-u-gip-i	n-is appeliant	print install
			- consistent contracting	41		man in a state of the state of	dantourfe
0		ağınakili kunlığı dışı meşiyeseliyes		40			athreshopies
9		100		39	· programmentale-photography from only the extended bits brokenture		***********
8	and the state of t			38		Nata	
7		99	Supplement of the Particular o	37	//	100	design designed
6		97	Contraditions	36		the state of the s	mpa-trace
W 4 1/2	4 / 1	92		35	Wh.	98	
4 7		87	-	34	7/1	9.3	therefore
78 E.E.	417	90		33	Sand from the contract of the sand		******
$\frac{3}{2}$		8.0 74		32	Hip	89 85	
4	Hrin	.69		31	TUTUT	80	3
4		60	internated	30	# H H H	68	
V	H HOME.	52	-	29	THE LETT THE	53	-
The same of the same		20		20	THEFT		-
Testenatural T Amil		39		28	UN JA	39.	40-40-4
	HHIII	3). 18	hayaddhadayaharahasaan	27	HIIII		programme,
The same of the	H.	- annough on the continuent	Anderson and the second	26	, and a first of the second se		
annual design of pro-		14		25	411	2	*******
4			- philosophic desired and the second	24	//		-
3 /	1/1/11			23	·		
2		3		22	And the second s	anticological an	-
1		2		21			*********
0	I produce the state of the stat		,,,,,,,,,,,,,,,,,,,,,,,,,,,,,,,,,,,,,,,	20	productive and a second	façılır diştindir yarındı diştindir diştingi direktinin ili	
9			Appropriate property and a second	19			annatoje
8				18			
7				17			
6		caseasing market dispersion	-	16			
5	, , , , , , , , , , , , , , , , , , , ,			15			
DER				UNDER			

85th %

85% 32.0

LOCATION Diamond Heights Blvd., between Berkeley Way & Addison St.,

DAY Monday DATE 4/26/21 TIME: START 3:20 PM STOP 14:20 PM

WEATHER Clear NO. LANES 2 RECORDED BY Tom Folks

COMMENTS

DIRECT	ION Norths	ound	-	DIRECTION Southbound								
PH	TALLY	NO.	8	MPH	TALLY	NO.	T					
VER	at water as a			OVER	THULL	- NO.						
49	de de la companya del la companya de		and the state of t	49		-						
48		-	-		-	-	ļ					
47	Acted to Company of the State o	-		48	Control of the Contro	tra de servicio de la companya del companya del companya de la com						
46	And the state of t	*	-philopint-opensus			-						
45		-	-	45		-						
43	and the fifty of the first the first the same of the s		Noncommittellesity	45		n delectricides de la companya de la						
44	the state of the s	100	erreptifungialbydyna	44		-	1					
43	-	-	-	43_		-						
12	·		dynamicantes	42			-					
41		-	-	41		-						
10		-		40								
39			Control of the Control	39								
8		99	-	38								
37				37.		100						
36		98		36	A TOTAL PARTY OF THE PARTY OF T	99	-					
15		96	antinomorpholyto (to	35	atesting of the state of the st	97						
14	kitatifuntavonlinturarjino indunnikoonninturitrasilaatingaapaantai	95	Synthetic (Statement Street)	34	//	24						
33		94		33	imi	92						
12	***************************************	93		32	ii	86						
1	1	90		31	THE THE THE THE	77						
30		83	inflamentament		MI WILLIAM							
20 11	H. I.	75	-	30	WI WI II	57						
19 <u>D</u>	711		mulpaipened depletes	29	140 141 1 1 1 1 1 1 1 1 1 1 1 1 1 1 1 1	45	4-					
	ri LA	69			MIMMIII	35	40					
7 1		59	heraldistration planes	27	M HI	18						
16 V	KI KI KI KI I	4-7		26	// []	8						
5	the state of the s	25		.25	//	4						
4 4	AIII ,	20		24		2						
		13		23		/	-					
12		5		22		1 Spinistration of the second						
1		3	,	21	Annual State of the State of th		-					
20 1		2	The second secon	20	ooptakannakkeenteen ookstational uurapenteen opakaileen, oo		-					
9	enformet med an extreme community and discovered in health and placed on the proof of the proof or many		planted-branche	19	- part-stamolimaturapeteristriciscostavanenenenestrictent	· Standardiningindent	*******					
8	ty an any other property that the street of the party and the street of		-	18	to-defermination description of the contract of the state		***************************************					
7	trational for an amount for have a summary and so victim and any or a summary or a		appletoperatures.	17								
6				16	annun annun annun der der eine eine eine eine eine eine eine ei							
5	iyo aniyosa ataqay iirda iiraasiyaani aqqaa aaaana aqibaaya, bala		Indepters to our sent	4 45			-					
DER				15 UNDER	din general conseques popular proposal a consequente consequente de la consequencia de la							

30.3 MPH 31.9 MPH

	MEANN	THER Clear NO. LANES 2 RECORDED BY Tom Folks												
	COMME	NTS			alde die									
	DIRE	CITION Eastbou	nd, (SB)		DIRECTION Westbound (NB)									
	MPH	TALLY	NO.	8	MPH	TALLY	NO.	ક						
	OVER			-	OVER									
	49		-		49	-								
	48	apologia pio rapo dalegado de se proposado que de la compansión de la comp			48									
	47	and the state of the same of t	~ ~~~~		47									
	46		-		46									
	45	· · · · · · · · · · · · · · · · · · ·	-	-	45	***************************************								
	44	-	-		44		100	ampatration region						
	42	-		-	43									
	41		-	-	42		ministrative and the second	destinate for friends						
	40	}	-		41		98							
	39		700		39	1//	70							
	38		-		38	- marine and the same and the s	96 93							
	37		- [37	**************************************								
	36	141	99		36	1/12/11	97	8						
	35		93-		35		34							
1%	36 35 34	THII!	97	************	34			3.						
and the same of th	33	141 411	9.4		33	THITH	75	M						
	32	HHIM	73		32	WITH		jan-to-deposited						
	31	44411	63		31	HILL	55							
	30	MMIII	52	interpretation	30	ild iti	45 36							
	29	44 41 1	39		29	IH IH	36	ppinosebminists.						
	28	HTIH	28		28	41111	26	4-1-1-1-1-1-1-1-1-1-1-1-1-1-1-1-1-1-1-1						
	27	7/1	18		27	471)111		***************************************						
	25	411	15		26	140.111	9	programme and programs						
	25				25			Aprilantina di Inna da						
	24	///	9	Approximation .	24	/	/							
	23		5		23									
	22		4		22									
	21	the safe of the sa			21									
	20	pri nanjunkalanganamakalahamakalangkal _a mangankanganguna			20	Pringenolisasin dash papatulan daharan dahar V								
	19	-			19	and discussion improves a particular and a superior								
	18		-[18	angles processes and processes and a second constitution of the second cons								
	17				17	annungaturahyd quidglynnal muskika ay at yat a ladd	Attention to the later of the l							
	16		1	1	16									
	15	- Agraphonian de justification de la faction	A Capture-streets-streets-ballets [1	independent/enquelle [to	15	mental processing and department of the resemble of the state of	and f- grantempharmopathogulaucum	- Action of the Contract of th						

DIREC	119						
	TION Eastbo	und SB	enderen de en de de de en de e	DIREC	ITION Westboo	ind (NB)	
MPH.	TALLY	NO.	olo Olo	MPH	TALLY	NO.	ક
OVER	man de de la companya del companya de la companya del companya de la companya de			OVER	and the second second second second	-	
49			dependent and property.	49	and other property and the same of the sam		-
48 47	all the state of t	100		48	· Annual de anti-principle de la commune de anti-principle de la commune	mines elektronythyterickythytericky pater	-
47	apode property to a property and a state of the same o			47			
46 45	-		· empressoritateden.	46	military to the state of the second state of the second		
45			timen and the star	45	add-representation for more referenced at the second representation of the	****	-
44	**************************************			44	programming and lighter from the formation of the formation of the first of the fir	-	-
43	· ofersal appointment of the state of the st		Spanny majorphy	43			
42	· contraction of the second		-	42	named and the state of the stat		
41			-	41	Dresmont didgenomy (she to be do - h Asia) by the greatest	and and a special control of the state of th	
40	- and the state of			40	. Annial annial property of special and by the special and the special annial and the special annial		
39	and the second s			39			
38	-		-	38	Appetration of the region of the state of th		
37	- Andready and the second seco	99		37.	-	ujta pipijajajajajanininininininin una	-terudritatura
36		97		36	at the same of the		
35]	anging partition and a state of the state of		Spatistical consistences	35	And the second s		-
36 35 34 33 32	and marketine and an	95	g-spengerbury-spengerbury-	34	·	angematicales-colored marks	
33	111/	93.	e-estinjaherystein	33			-drafeparantile
32		80	* Affermionship (descript)	32		100	
31	MIN	Accompany of Advantable Company of the Company of t	-	31		99	
30	WHIT.	76 66	-	30		96	
29	THE PARTY OF THE P	55		29	14111	94	
28	THE CHILD	45		28	THILAT	85	8
27	THE PARTY OF	70	terni@hdepherejesent	27	THE THE	73	2
25 25	WH W	24	dulashiranistanis	26 25	7111111	- 60	
25	man files manager of the same and the same a	14		110	MILHAM	52	
24			- interestante de la constitución de la constitució	24 23	The Thirt	35	adjudy to the same
23"	1111		-	22		35 23	
22	And the second s			21	TOM	77	- descentation of the second
21	1)	3	-	21 20	Till	9	
20			plantaph de suda	10		5	
19 18 17	Andreas and the complete and the complet			19 18	The same of the sa	2	
18			4	10	and approximately and a desired and a desire		-titominganitore
1/			-	17		**]	
16	topolo minoral disconnected pro-		to de la participa de la parti	15 UNDER			mdpij-dudjebyte
15							

85th % 31.6 MPH

Geographic Extent: DIAMOND HEIGHTS BLVD from DUNCAN ST to ELK ST/SUSSEX ST (1.11 miles/5862.64 feet)

Spatial Intersect: No Restriction (SFMTA 20ft/150ft Buffer)

Data Range: 04/01/2016 to 03/31/2021

Pull Date: 6/10/2021

Geographic Extent



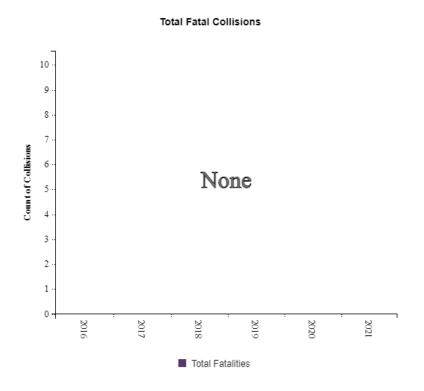
Geographic Extent: DIAMOND HEIGHTS BLVD from DUNCAN ST to ELK ST/SUSSEX ST (1.11 miles/5862.64 feet)

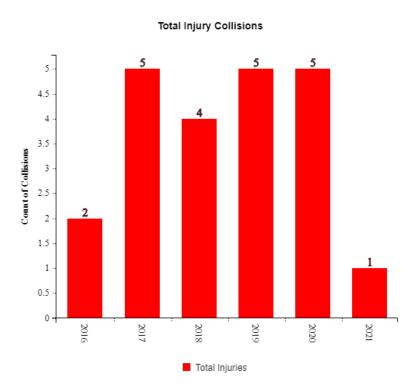
Spatial Intersect: No Restriction (SFMTA 20ft/150ft Buffer)

Data Range: 04/01/2016 to 03/31/2021

Pull Date: 6/10/2021

Graphs and Trends



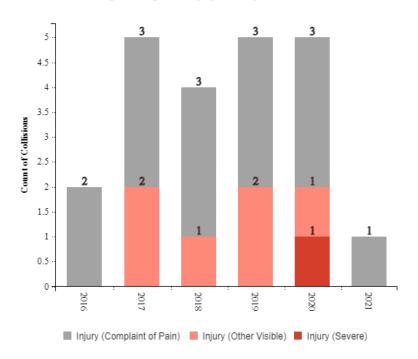


Geographic Extent: DIAMOND HEIGHTS BLVD from DUNCAN ST to ELK ST/SUSSEX ST (1.11 miles/5862.64 feet)

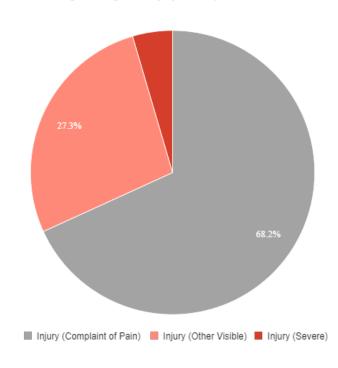
Spatial Intersect: No Restriction (SFMTA 20ft/150ft Buffer)

Data Range: 04/01/2016 to 03/31/2021

Highest Degree of Injury Severity in Collision



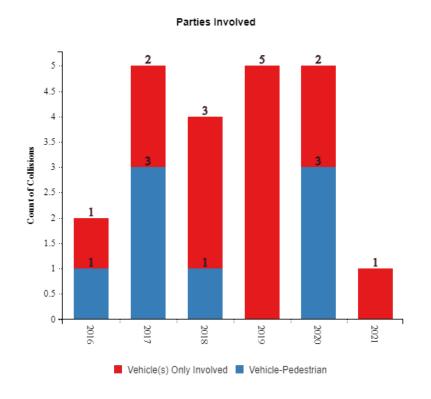
Highest Degree of Injury Severity in Collision

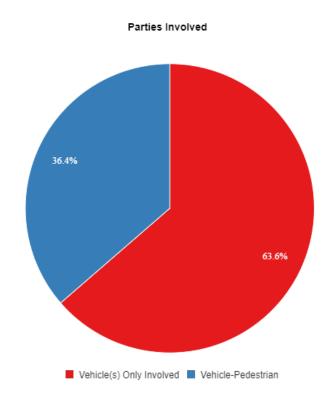


Geographic Extent: DIAMOND HEIGHTS BLVD from DUNCAN ST to ELK ST/SUSSEX ST (1.11 miles/5862.64 feet)

Spatial Intersect: No Restriction (SFMTA 20ft/150ft Buffer)

Data Range: 04/01/2016 to 03/31/2021

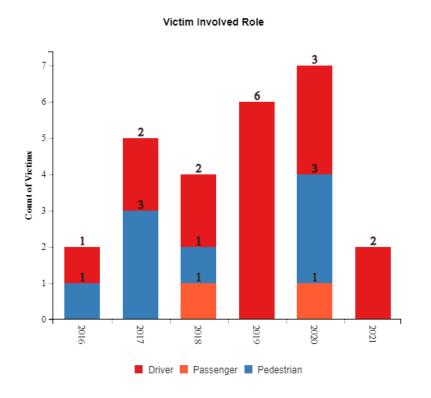


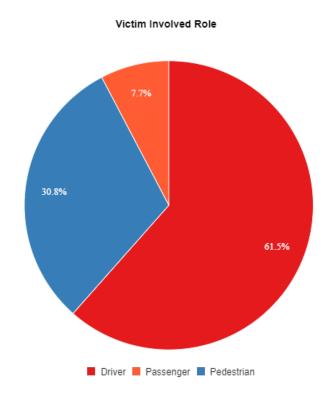


Geographic Extent: DIAMOND HEIGHTS BLVD from DUNCAN ST to ELK ST/SUSSEX ST (1.11 miles/5862.64 feet)

Spatial Intersect: No Restriction (SFMTA 20ft/150ft Buffer)

Data Range: 04/01/2016 to 03/31/2021

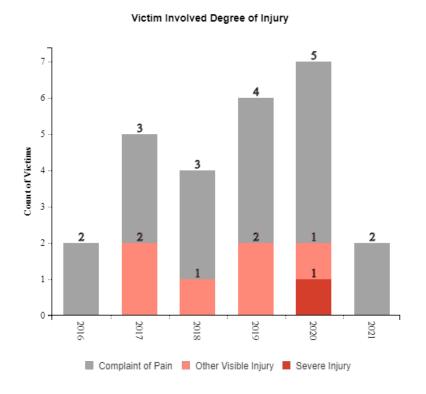


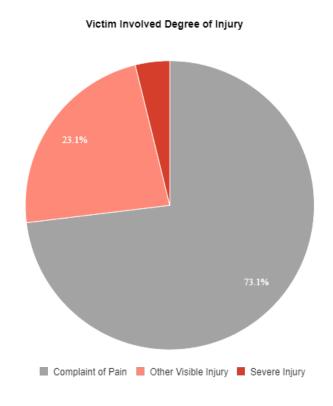


Geographic Extent: DIAMOND HEIGHTS BLVD from DUNCAN ST to ELK ST/SUSSEX ST (1.11 miles/5862.64 feet)

Spatial Intersect: No Restriction (SFMTA 20ft/150ft Buffer)

Data Range: 04/01/2016 to 03/31/2021





Geographic Extent: DIAMOND HEIGHTS BLVD from DUNCAN ST to ELK ST/SUSSEX ST (1.11 miles/5862.64 feet)

Spatial Intersect: No Restriction (SFMTA 20ft/150ft Buffer)

Data Range: 04/01/2016 to 03/31/2021

Pull Date: 6/10/2021

Collision/Party/Victim Table Showing 1 to 22 of 22 entries

Count of Fatal Collisions: 0

Count of Non-Fatal Injury Collisions: 22

Total Count of Fatal/Non-Fatal Injury Collisions: 22

Case ID	Collision Date	Collision Time	Day of Week	Primary Road	Secondary Road	Distance	Direction	Party 1 Type	Party 1 Direction of Travel	Party 1 Movement Preceeding Crash	Party 2 Type	Party 2 Direction of Travel	Party 2 Movement Preceeding Crash	Vehicle Code Violation	Highest Degree of Injury	Type of Collision	Motor Vehicle Involved With	Weather	Lighting
210121919	02/23/2021	12:40	Tuesday	DIAMOND HEIGHTS BLVD	GOLD MINE DR	520	East	Driver	North	Entering Traffic	Driver	East	Proceeding Straight	CVC 21802(a)	Injury (Complaint of Pain)	Broadside	Other Motor Vehicle	Clear	Daylight
200681707	11/11/2020	15:12	Wednesday	DIAMOND HEIGHTS BLVD	DUNCAN ST	18	West	Driver	East	Proceeding Straight	Pedestrian	North	Other	CVC 21950(a)	Injury (Severe)	Sideswipe	Pedestrian	Clear	Daylight
200621377	10/15/2020	07:45	Thursday	DUNCAN ST	DIAMOND HEIGHTS BLVD	0	Not Stated	Driver	East	Proceeding Straight	Pedestrian	North	Not Stated	CVC 22350	Injury (Complaint of Pain)	Head-On	Pedestrian	Clear	Daylight
200620426	10/14/2020	17:06	Wednesday	DIAMOND HEIGHTS BLVD	CARNELIAN WAY	60	South	Driver	East	Proceeding Straight	Parked Vehicle	East	Parked	CVC 22107	Injury (Other Visible)	Sideswipe	Parked Motor Vehicle	Clear	Daylight
200151205	02/28/2020	19:21	Friday	DIAMOND HEIGHTS BLVD	CLIPPER ST	0	Not Stated	Driver	South	Making Left Turn	Driver	East	Proceeding Straight	CVC 21801(a)	Injury (Complaint of Pain)	Broadside	Other Motor Vehicle	Clear	Dark - Street Lights
200118205	02/16/2020	14:45	Sunday	DIAMOND HEIGHTS BLVD	DIAMOND ST	0	Not Stated	Driver	North	Making Right Turn	Pedestrian	South	Proceeding Straight	CVC 21950(a)	Injury (Complaint of Pain)	Vehicle/ Pedestrian	Pedestrian	Clear	Not Stated
190763940	10/10/2019	14:30	Thursday	DIAMOND HEIGHTS BLVD	CLIPPER ST	0	Not Stated	Driver	North	Proceeding Straight	Driver	North	Stopped	CVC 22350	Injury (Complaint of Pain)	Rear End	Other Motor Vehicle	Clear	Daylight
190668340	09/07/2019	17:32	Saturday	DIAMOND HEIGHTS BLVD	DUNCAN ST	0	Not Stated	Driver	East	Making Left Turn	Driver	East	Proceeding Straight	CVC 22107	Injury (Other Visible)	Broadside	Other Motor Vehicle	Clear	Daylight
190556789	07/31/2019	10:30	Wednesday	DIAMOND HEIGHTS BLVD	DUNCAN ST	138	East	Driver	East	Crossed Into Opposing Lane	Driver	South	Proceeding Straight	CVC 21804(a)	Injury (Complaint of Pain)	Broadside	Other Motor Vehicle	Clear	Daylight
190372626	05/24/2019	18:42	Friday	DIAMOND HEIGHTS BLVD	BERKELEY WAY	39	South	Driver	South	Making Right Turn				CVC 22350	Injury (Complaint of Pain)	Hit Object	Fixed Object	Clear	Daylight
190041423	01/17/2019	15:05	Thursday	DIAMOND HEIGHTS BLVD	DUNCAN ST	88	North	Driver	South	Proceeding Straight				CVC 23123(a)	Injury (Other Visible)	Hit Object	Fixed Object	Cloudy	Daylight
180911206	12/03/2018	09:21	Monday	GOLD MINE DR	DIAMOND HEIGHTS BLVD	3	West	Driver	West	Making Right Turn	Pedestrian	North	Proceeding Straight	CVC 21950(a)	Injury (Complaint of Pain)	Vehicle/ Pedestrian	Pedestrian	Clear	Daylight
180504679	07/07/2018	18:35	Saturday	DIAMOND HEIGHTS BLVD	DIAMOND ST	300	West	Driver	South	Backing	Driver	North	Proceeding Straight	CVC 22106	Injury (Other Visible)	Sideswipe	Other Motor Vehicle	Clear	Daylight

Geographic Extent: DIAMOND HEIGHTS BLVD from DUNCAN ST to ELK ST/SUSSEX ST (1.11 miles/5862.64 feet) Spatial Intersect: No Restriction (SFMTA 20ft/150ft Buffer) Data Range: 04/01/2016 to 03/31/2021

Case ID	Collision Date	Collision Time	Day of Week	Primary Road	Secondary Road	Distance	Direction	Party 1 Type	Party 1 Direction of Travel	Party 1 Movement Preceeding Crash	Party 2 Type	Party 2 Direction of Travel	Party 2 Movement Preceeding Crash	Vehicle Code Violation	Highest Degree of Injury	Type of Collision	Motor Vehicle Involved With	Weather	Lighting
180385996	05/24/2018	07:32	Thursday	DIAMOND HEIGHTS BLVD	DIAMOND ST	380	West	Driver	West	Proceeding Straight	Driver	West	Stopped In Road	CVC 22350	Injury (Complaint of Pain)	Rear End	Other Motor Vehicle	Cloudy	Daylight
180237121	03/30/2018	18:43	Friday	DIAMOND HEIGHTS BLVD	ARBOR ST	25	South	Driver	North	Proceeding Straight	Parked Vehicle	Not Stated	Parked	CVC 22350	Injury (Complaint of Pain)	Rear End	Parked Motor Vehicle	Clear	Daylight
171033704	12/22/2017	16:22	Friday	DIAMOND HEIGHTS BLVD	DIAMOND ST (N)	0	Not Stated	Driver	West	Making Left Turn	Driver	South	Proceeding Straight	CVC 22107	Injury (Complaint of Pain)	Broadside	Other Motor Vehicle	Clear	Daylight
171002163	12/11/2017	16:13	Monday	DIAMOND HEIGHTS BLVD	DIAMOND ST (N)	175	North	Driver	North	Proceeding Straight	Pedestrian	East	Proceeding Straight	CVC 21950(a)	Injury (Complaint of Pain)	Vehicle/ Pedestrian	Pedestrian	Clear	Daylight
170426817	05/24/2017	18:18	Wednesday	DIAMOND HEIGHTS BLVD	GOLD MINE DR (N)	300	North	Driver	North	Backing	Pedestrian	South	Stopped In Road	CVC 22106	Injury (Complaint of Pain)	Vehicle/ Pedestrian	Pedestrian	Clear	Daylight
170348948	04/28/2017	16:50	Friday	DIAMOND HEIGHTS BLVD	GOLD MINE DR (N)	150	North	Driver	East	Stopped In Road	Driver	South	Stopped In Road	CVC 21804(a)	Injury (Other Visible)	Broadside	Other Motor Vehicle	Clear	Daylight
170094862	02/03/2017	22:20	Friday	DIAMOND HEIGHTS BLVD	DIAMOND ST (N)	0	Not Stated	Driver	East	Making Left Turn	Pedestrian	North	Proceeding Straight	CVC 21950(a)	Injury (Other Visible)	Vehicle/ Pedestrian	Not Stated	Clear	Dark - Street Lights
160674452	08/20/2016	20:22	Saturday	DIAMOND HEIGHTS BLVD	CLIPPER ST	0	Not Stated	Driver	East	Making Right Turn	Pedestrian	North	Proceeding Straight	CVC 21950(a)	Injury (Complaint of Pain)	Head-On	Pedestrian	Clear	Dark - Street Lights
160613610	07/30/2016	12:14	Saturday	DIAMOND HEIGHTS BLVD	DUNCAN ST	19	South	Driver	North	Proceeding Straight				CVC 22350	Injury (Complaint of Pain)	Hit Object	Fixed Object	Clear	Daylight

Geographic Extent: DIAMOND HEIGHTS BLVD from DUNCAN ST to ELK ST/SUSSEX ST (1.11 miles/5862.64 feet)

Spatial Intersect: No Restriction (SFMTA 20ft/150ft Buffer)

Data Range: 04/01/2016 to 03/31/2021

Pull Date: 6/10/2021

Metadata Information

Collision Filters

Database Source: TransBASESF.org Database Pull Date: 6/10/2021 Collision Level: Injury Collisions Boundary: DIAMOND HEIGHTS BLVD from DUNCAN ST to ELK ST/SUSSEX ST (1.11 miles/5862.64 feet) Collision Dates: 04/01/2016 to 03/31/2021 Collision Month Filter(s): No Restrictions Collision Distance: Any Distance Collision Severity Filter(s): No Restrictions Primary Collision Factor Filter(s): No Restrictions Collision Type Filter(s): No Restrictions Intersection/Midblock: No Restriction (SFMTA 20ft/150ft Buffer)

Party Filters

Party Involved Type: No Restrictions Party Involved Gender: No Restrictions Party Involved at Fault: No Restrictions Party Involved Age: No Restriction Party Involved Sobriety: No Restrictions Party Involved Condition: No Restrictions Party Involved Direction of Travel: No Restrictions Party Involved Safety Equipment 1: No Restrictions Party Involved Safety Equipment 2: No Restrictions Party Involved Insurance: No Restrictions Party Involved Other Associated Factors: No Restrictions

Party Involved Movement Preceding Collision: No Restrictions Party Involved Vehicle Type: No Restrictions Party Involved Race: No Restrictions Party Involved Special Info: No Restrictions

Victim Filters

Victim Involved Role: No Restrictions Victim Involved Degree of Injury: No Restrictions Victim Involved Age: No Restriction Victim Involved Seating Position: No Restrictions Victim Involved Safety Equipment: No Restrictions Victim Involved Ejected: No Restrictions

Environmental Filters

Neaest Traffic Control: No Restriction Intersecting Speed Limit: No Restriction Intersecting Network: No Restriction Intersecting Street Class: No Restriction Weather Description: No Restrictions Lighting Description: No Restrictions