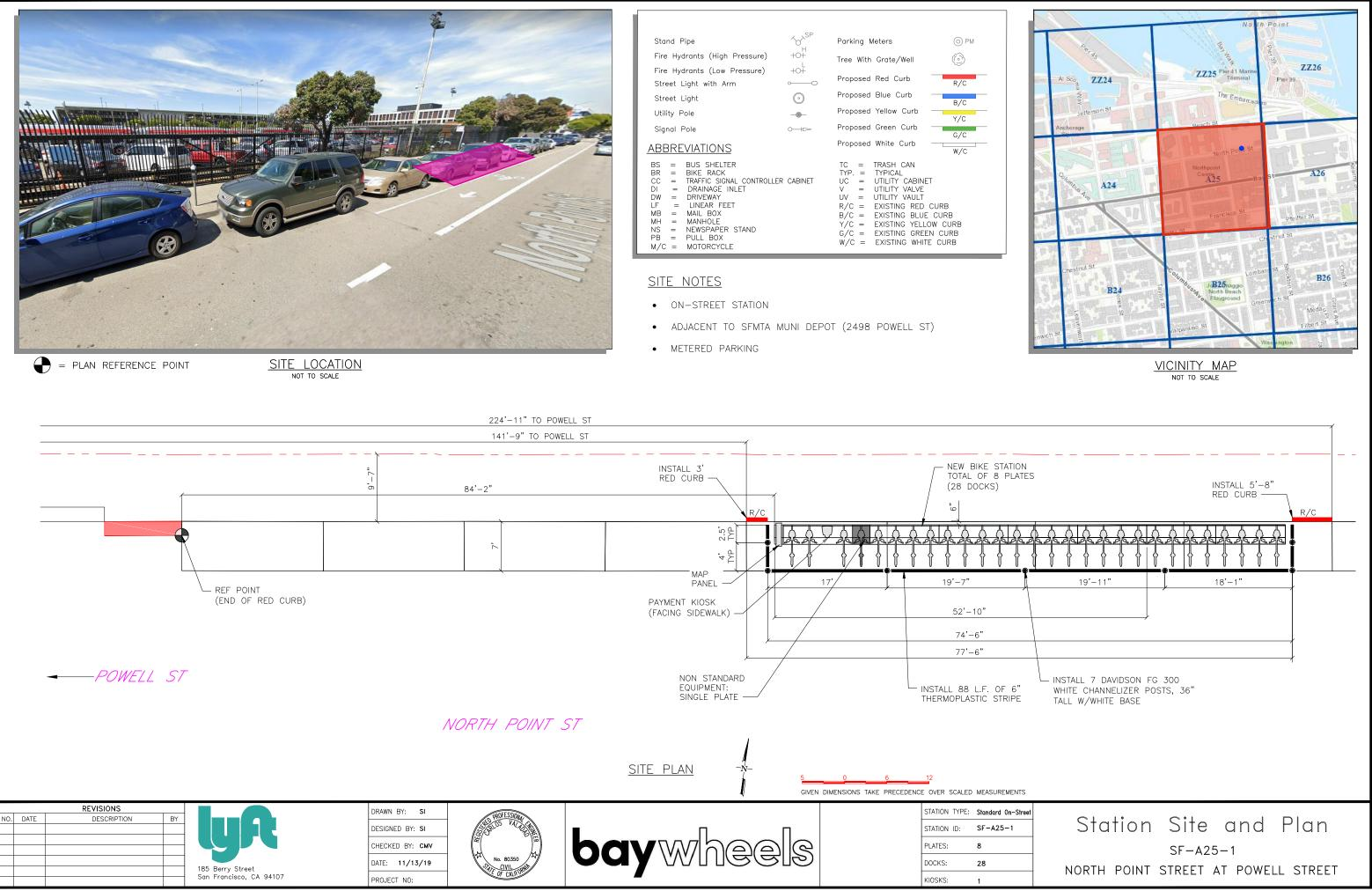
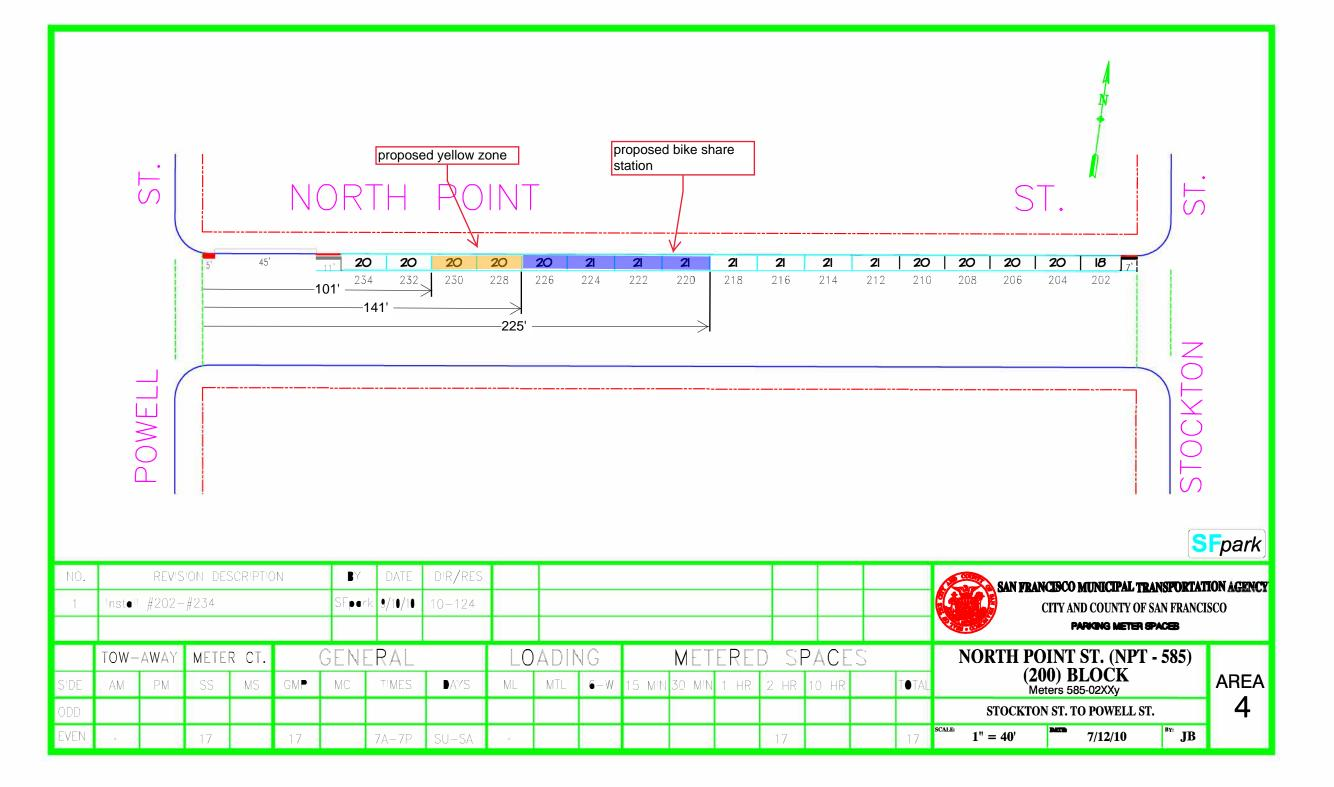
SFMTA - TASC SUMMARY SHEET							
PreStaff_Date: 5/27/2021	Public Hearing C	Consent	No objections:				
Requested_by: SFMTA	X Public Hearing F	Regular	Item Held:				
Handled: Laura Stonehill Section Head : M. Sallaberry	Informational / C	Other	Other:				
<i>Location:</i> North Point Street at Po							
Subject: Bike Share Station							
PROPOSAL / REQUEST: ESTABLISH – NO STOPPING EXCEPT ESTABLISH – BIKE SHARE STATION North Point Street, north side, from 141 f zones on either side) (Supervisor District	eet to 225 feet east of Po	owell Street	(75-foot bike share station with red				
ESTABLISH- METERED YELLOW ZONE, COMMERCIAL LOADING, 8AM TO 6PM, MONDAY THROUGH SATURDAY North Point Street, north side, from 101 feet to 141 feet east of Powell Street (meter stalls #230 and #228)							
Bringing to Public Hearing the already relocated Bay Wheels bike share station, moved from Powell Street at Bay Street to this location adjacent to the Kirkland Muni yard, at the request of the Fisherman's Wharf CBD, and installing a yellow zone adjacent to the bike share station.							
Laura Stonehill, laura.stonehill@sfmta.co	om						
BACKGROUND INFORMATION / CO	MMENTS						
A Bay Wheels bike share station was installed on the west side of Powell, north of Bay, on 3/25/21. Immediately after installation, the Fisherman's Wharf CBD alerted the SFMTA that they did not support that location. This legislation is a resiting of that station, moving it to the north side of North Point, midblock between Powell and Stockton, set back from the Kirkland Muni yard entrance, and with a yellow zone directly adjacent. The bike share station was moved to this new location on 5/7/21 with Directive 6403.							
Adjacent to the Kirkland Muni yard Bike lanes on North Point Muni 8, 8BX, and non-revenue vehicles returning to the Kirkland Muni yard.							
Grid A25 28-dock station							
HEARING NOTIFICATION AND PRO	DCESSING NOTES:		MENTAL CLEARANCE BY:				
<b></b>							



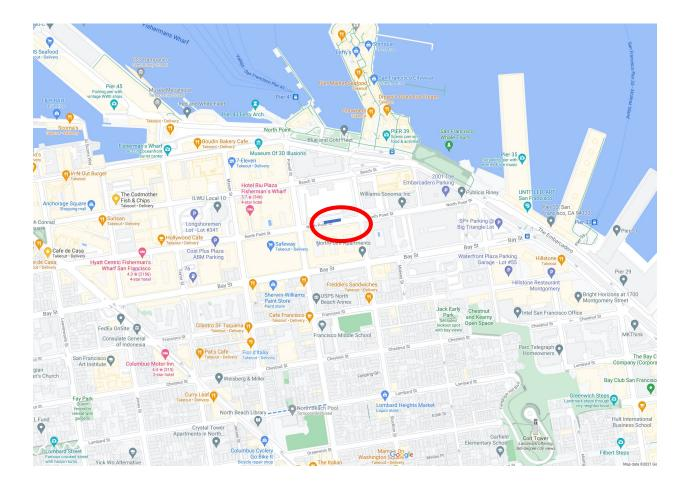
Stand Pipe	<>> <sup>SP</sup>	Parking Meters	O PM
Fire Hydrants (High Pressure)	+0+	Tree With Grate/Well	O
Fire Hydrants (Low Pressure) Street Light with Arm	+0+ •0	Proposed Red Curb	R/C
Street Light	$\odot$	Proposed Blue Curb —	B/C
Utility Pole		Proposed Yellow Curb —	Y/C
Signal Pole		Proposed Green Curb —	G/C
ABBREVIATIONS		Proposed White Curb —	w/c
BS = BUS SHELTER BR = BIKE RACK CC = TRAFFIC SIGNAL CONTROLLEI DI = DRAINAGE INLET DW = DRIVEWAY LF = LINEAR FEET MB = MAIL BOX MH = MANHOLE NS = NEWSPAPER STAND PB = PULL BOX M/C = MOTORCYCLE	R CABINET	$\begin{array}{llllllllllllllllllllllllllllllllllll$	IRB CURB CURB





Station footprint- north side of North Point, between Powell and Stockton, looking towards Stockton.



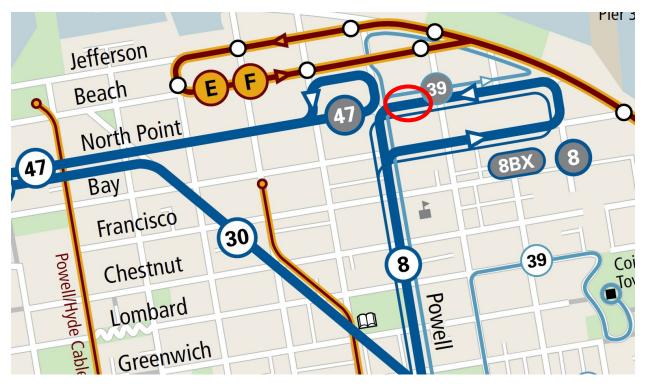


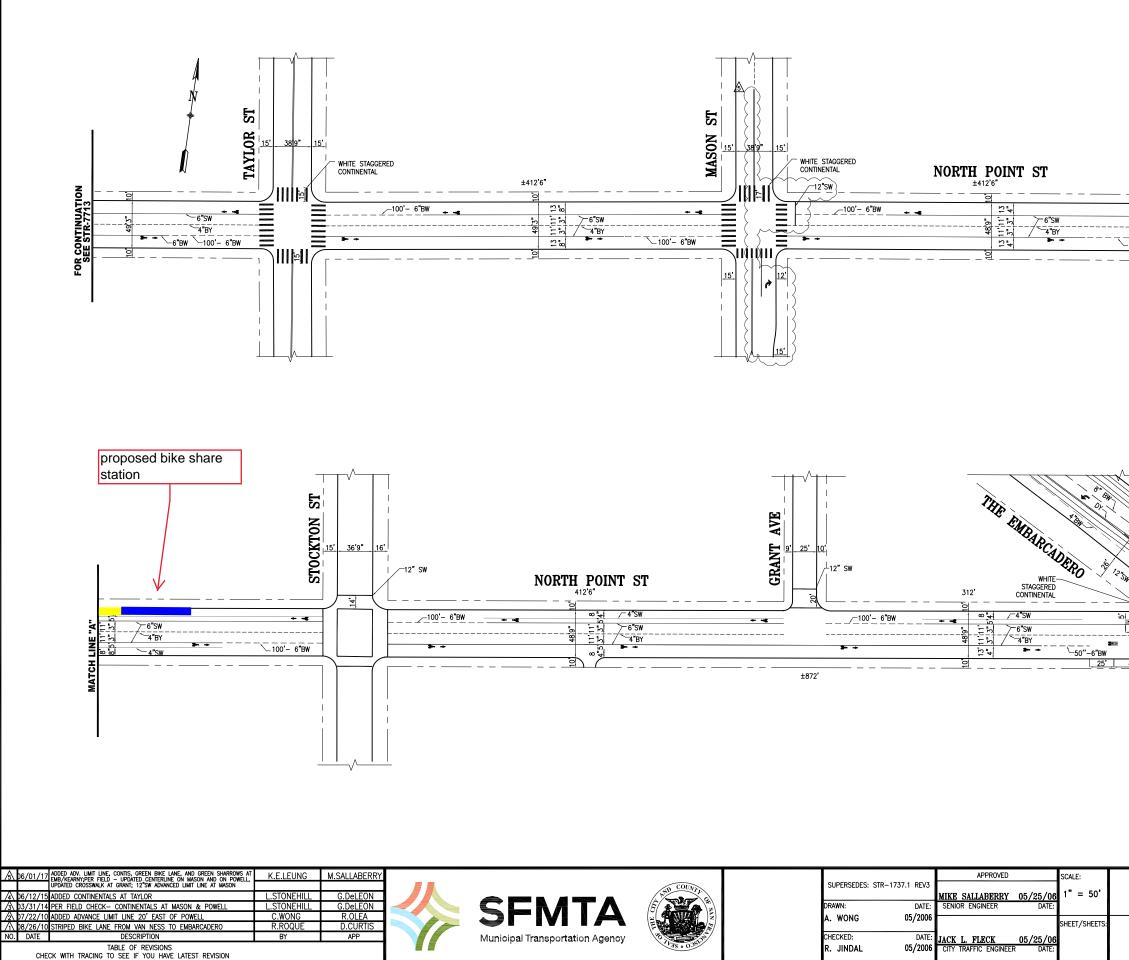


Bike Map



Muni Map





IS TIENOG WHITE STACCERED CONTINENTAL 12'SW 412'6" 20 - 100'- 6"BW 20 - 100'- 6"BW	
B'SW @ 10'0.C. CREEN BIKE LANE CONTRACTOR OF CONTRACTOR	
TRAFFIC STRIPING	CONTRACT NO. DRAWING NO. STR-7713.1
NORTH POINT STREET JONES STREET TO THE EMBARCADERO	FILE NO. REV. NO. 5

FILE NAME: DATE: --/--/--



DEC 22 2015

# SAN FRANCISCO PLANNING DEPARTMENT

		Notice of Exemption		1650 Mission St. Suite 400 San Francisco,
	11.	Approval Date:	December 18, 2015	CA 94103-2479
3		Case No.:	2015-005492ENV, SFMTA Bay Area Bicycle Share Project	Reception:
0		Project Title:	Citywide in San Francisco, primarily within the	415.558.6378
			public right-of-way	Fax:
		Zoning:	Not applicable, primarily in the public right of way	415.558.6409
	- 11	Block/Lot: Lot Size:	Not applicable, primarily in the public right of way	Planning
	11		Not applicable, primarily in the public right of way	Information: 415.558.6377
		Lead Agency:	San Francisco Planning Department 2015-060	410.000.0077
A I	1	Project Sponsor: Heath Maddox, San Francisco Municipal Transportation Agency		
OSTEI			415-701-4789	
SC	0		heath.maddox@sfmta.com ENDORSED	
PC	F	Staff Contact:	Debra Dwyer FTIED	
			415-575-9031 SAN FRANCISCO County Clerk	
			debra.dwyer@sfgov.org	
To:		County Clerk, City and County of San Francisco		
		City Hall Room 168	by: FANNY WONG	
		1 Dr. Carlton B. Go		
		San Francisco, CA		

Pursuant to the California Environmental Quality Act (CEQA), the Guidelines of the Secretary for Resources, and San Francisco requirements, this Notice of Exemption is transmitted to you for filing. At the end of the posting period, please return this Notice to the Staff Contact with a notation of the period it was posted.

Attached fee: \$60 filing fee

# **PROJECT DESCRIPTION:**

The San Francisco Municipal Transportation Agency (SFMTA) proposes to implement a city-wide bicycle sharing system in San Francisco as part of the regional Bay Area Bicycle Share (BABS) system described in detail below. The current regional bicycle share system in San Francisco is a pilot project managed by the Bay Area Air Quality Management District (BAAQMD). The regional BABS system will transfer to the Metropolitan Transportation Commission (MTC) for program oversight at the end of 2015. As part of a BABS pilot project initiated on August 29, 2013, the system operator installed approximately 35 bicycle share stations with input from the SFMTA, comprising 350 bicycles within the public right-of-way, located generally in the northeast section of the City. The proposed project would maintain and upgrade the existing 35 pilot bicycle share stations, and expand the BABS system within San Francisco to comprise a total of approximately 450 stations and 4,500 bicycles across the City and County of San Francisco (San Francisco).

## CASE NO. 2015-005492ENV

SFMTA Bay Area Bicycle Share Project

Citywide in San Francisco, primarily within the public right-of-way

### **DETERMINATION:**

The City and County of San Francisco decided to carry out or approve the project on December 18, 2015. The San Francisco Board of Supervisors (BOS) approved a coordination agreement with the Metropolitan Transportation Commission (MTC), other local partners in the East and South Bay, and the bicycle share operator to carry out the Bay Area Bicycle Share Program, which would be overseen in San Francisco by the San Francisco Municipal Transportation Agency (SFMTA) on December 8, 2015. The agreement was provided to Mayor Lee for his signature and becomes effective upon signing or when ten days have passed. A copy of documents related to this action may be examined at the San Francisco Board of Supervisors, City Hall, 1 Carlton B. Goodlett Place Room 244, San Francisco, CA, 94102 in File Number 151144.

1. An Exemption from Environmental Review has been prepared pursuant to the provisions of CEQA under:

\_\_\_\_Ministerial (Sec. 21080(b)(1); 15268)

\_\_\_\_Declared Emergency (Sec. 21080(b)(3); 15269(a))

Emergency Project (Sec. 21080(b)(4); 15269(b)(c))

X Categorical Exemption, Class 3, Section 15303

\_\_Statutory Exemption, State code number: \_\_\_

Community Plan Exemption (Sec. 21083.3; 15183)

2. This project in its approved form has been determined to be exempt from environmental review because it would result in the installation of up to 450 bicycle sharing stations throughout San Francisco, primarily within the public right-of-way and on some parcels. The proposed individual stations are portable, modular, and would be solar and battery powered, and would thus not involve excavation or utility connections. The bicycle sharing station equipment is small in scale and massing relative to surrounding buildings or sites. Bicycle facilities and infrastructure are common sights within the urban environment. There would be no potential for significant environmental impacts at either a project or cumulative level. Therefore, the proposed project would be exempt from environmental review under Class 3.

John Rahaim **Planning Director** 

300\$

By Sarah B. Jones **Environmental Review Officer** 

December 22, 2015 Date

cc: Heath Maddox, SFMTA Interested parties