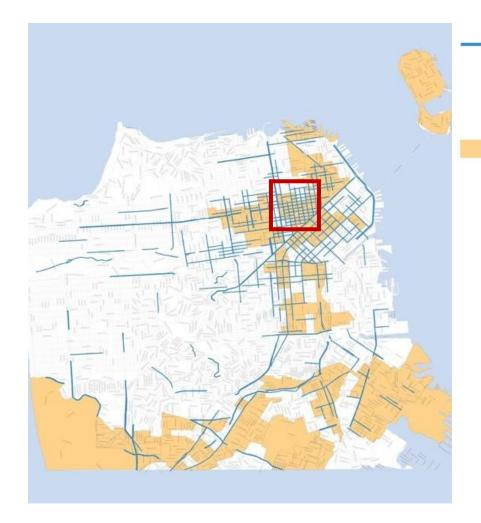


Tenderloin Traffic Safety Improvements

SFMTA Board of Directors Meeting March 16, 2021

Vision Zero



High Injury Network

The 13% of streets where 75% of severe and fatal collisions occur.

Metropolitan Transportation Commission Communities of Concern Low-income communities, communities of color, seniors, and people who rely on walking and transit as their primary means of transportation.

Tenderloin Improvements 2017-2020


- Polk Streetscape Project
- Safety Projects
 - Safer Taylor Street
 - Turk Street Safety Project
 - Golden Gate Avenue Safety Project
 - Eddy Two-Way Conversion
 - 27 Bryant Safety Project
- Tenderloin Daylighting Project
- Pedestrian Scrambles and Continental Crosswalks
- NoMa/SoMa Signal Retiming



Tenderloin Plan

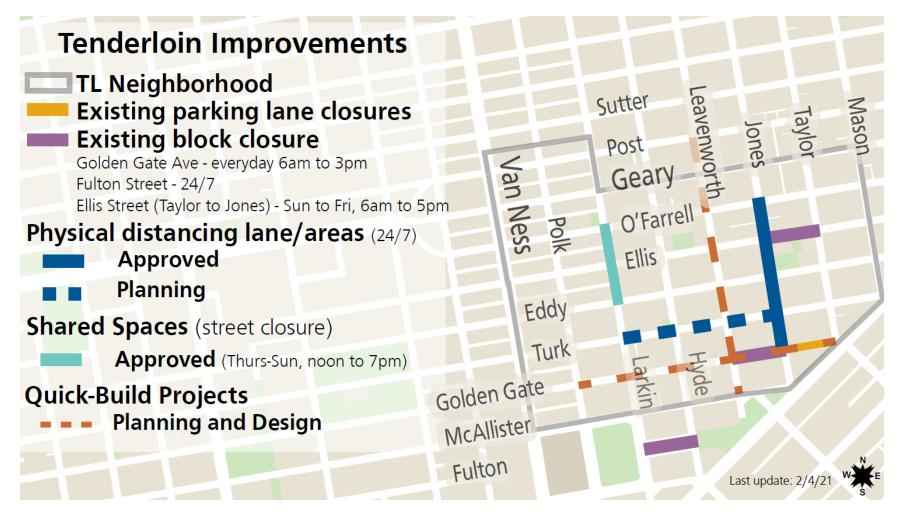
May 2020 Tenderloin Neighborhood Safety Assessment and Plan for COVID-19

- Expanding walking space to alleviate public health concerns of overcrowding
- Supporting emergency needs as part of the COVID-19 recovery





Emergency Streets



COVID-19 Programs

Shared Spaces

Larkin Street between Eddy and O'Farrell streets



Play Streets

Turk Street between Leavenworth and Jones streets





COVID-19 Projects

Parking Lane Prohibitions and Block Closures

To support and facilitate:

- Safe sleeping sites
- Physical distancing
- Meal services
- Queueing for essential services


Physical Distancing Lanes

To provide temporary walking and rolling space on critical connections in the neighborhood:

- Jones Street between Golden Gate Avenue and O'Farrell Street
- Turk Street between Jones
 Street and Larkin Street

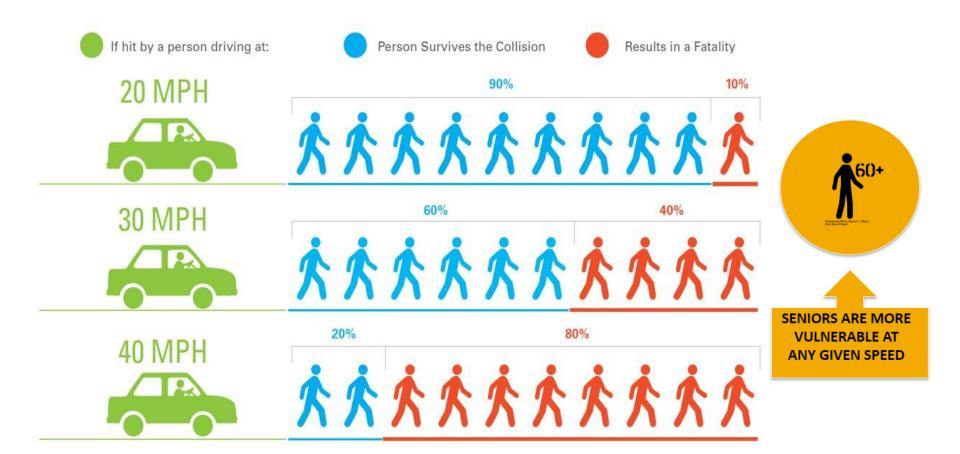


Jones Street Physical Distancing Lane





Slowing Speeds Saves Lives





Lower speed limits lead to reduced speeds and crashes

Seattle Case Study

Crashes	All Crashes	Injury Crashes	
Before	517	193	
After	403	158	
% Change	-22%	-18%	

- No engineering changes
- No signal re-timing changes
- No extra enforcement

*Source: Seattle GIS Collisions (http://data-seattlecitygis. opendata.arcgis.com/)

Speeds	50th Percentile	85th Percentile	40+ MPH Speeders
Before	25.6 MPH	31.2 MPH	1119
After	23.1 MPH	29.0 MPH	513
% Change	-9.9 %	-7.1%	-54.1%

 Decrease in crashes and top-end speeders

Reducing speed limits on 17 corridors in the Tenderloin



All surveyed streets qualify for 20 MPH speed limits



Outreach Approach

- Informational cards translated to seven languages
- Variable and changeable message signs
- Project website
- Social media



• Turn-related crashes on red occur more often in the Tenderloin than in other neighborhoods

Learn more about Tenderloin traffic safety improvements by visiting: https://tinyurl.com/y24kofmd





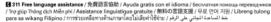
San Francisco County Transportation Authority

ON RED

Tenderloin Traffic Safety Improvements Coming

Reduced Speed Limits and No Turn on Red







Advancing changes to state law on how speeds are set

Assembly Bill 43 (Friedman) proposes to allow local jurisdictions more flexibility for how speeds are set, including on the High Injury Network, in business districts, and near vulnerable populations SPEED LIMIT 20



Tenderloin Traffic Safety Improvements SFMTA.com/projects/tenderloin-traffic-safety-improvements

Tenderloin COVID-19 Emergency Streets SFMTA.com/TLStreets

TLStreets@sfmta.com

