

Better Market Street

SFMTA Board January 19, 2021

















Project Goals









PROJECT GOALS

- A street that is designed to reduce the number of traffic collisions and injuries
- Improved performance and reliability of public transportation
- Upgraded and new infrastructure
- An active sidewalk and vibrant street that identifies Market as the City's preeminent ceremonial street

Quick Build Preliminary Findings



- Up to 12% reduction in Muni travel time
- 25% increase in cycling on Market Street, until Shelter in Place ordered
- Growth in bike volumes after Car Free Market indicate 8' wide bikeway would be too narrow






2020 Redesign



- COVID-19 pandemic impacted Market Street's economy and the project's budget
- Proposing project redesign to match project cost to available funding and minimize construction impact to local businesses
 - Keeping existing curb line as much as possible
 - New curb ramps with limited sidewalk replacement
 - Delay replacement of Path of Gold poles and traction power duct bank





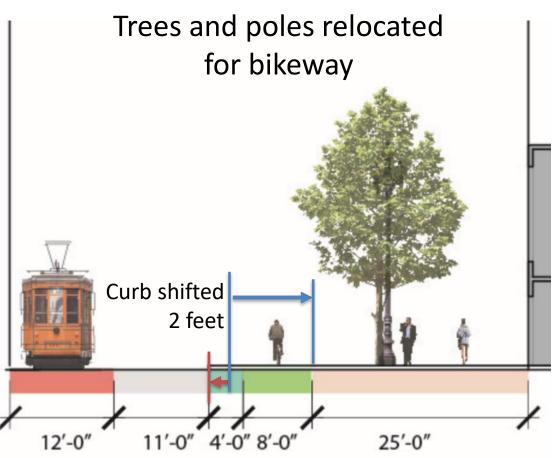


2019 vs. 2020: 5th to 8th Street - Typical Cross Section



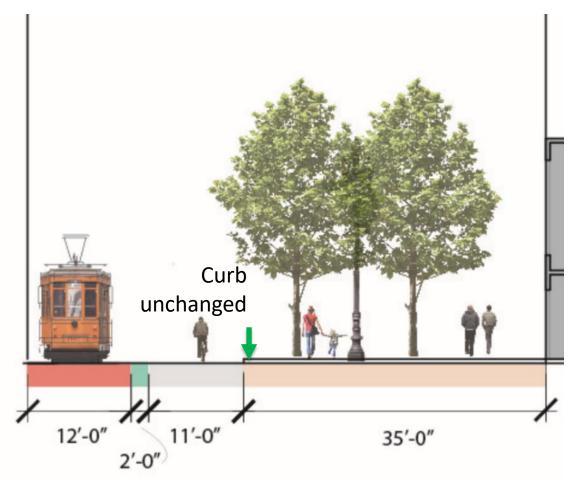
2019 Design

Curb shifted 2'



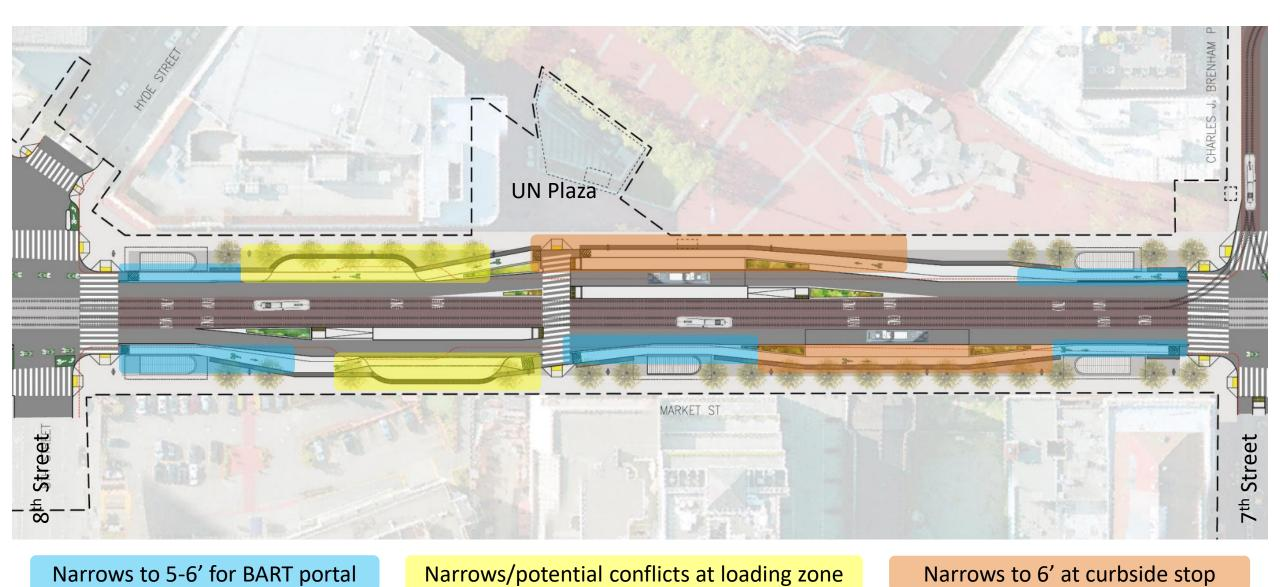
2020 Design

Curb unchanged



2019: 8th to 7th

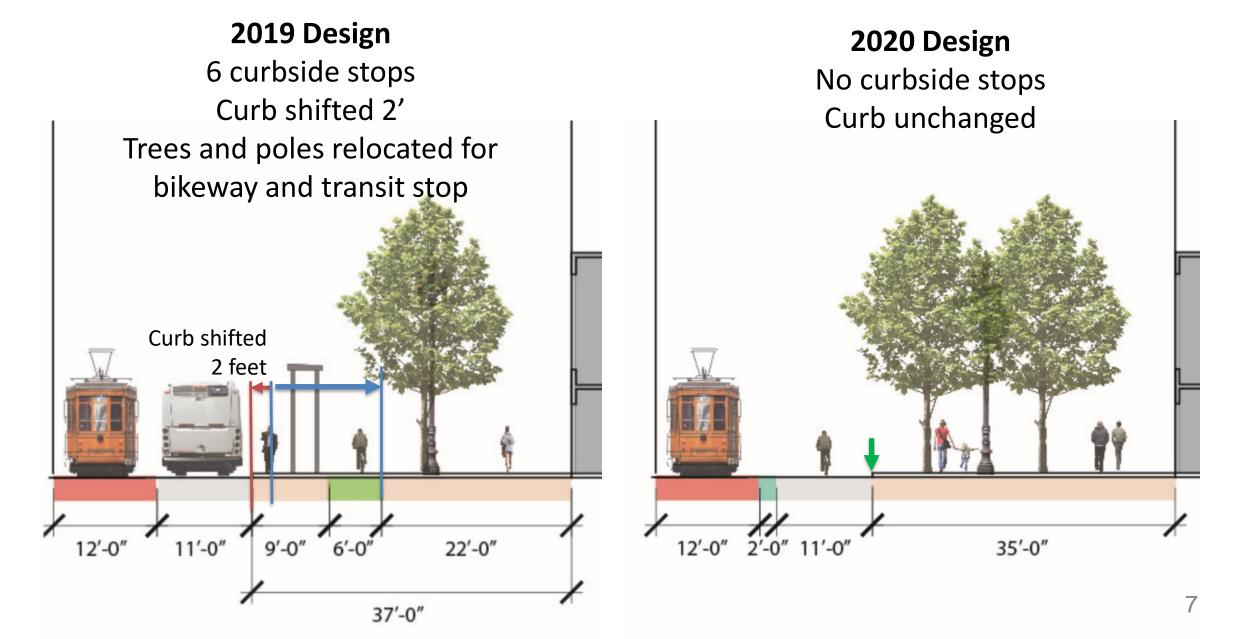




6

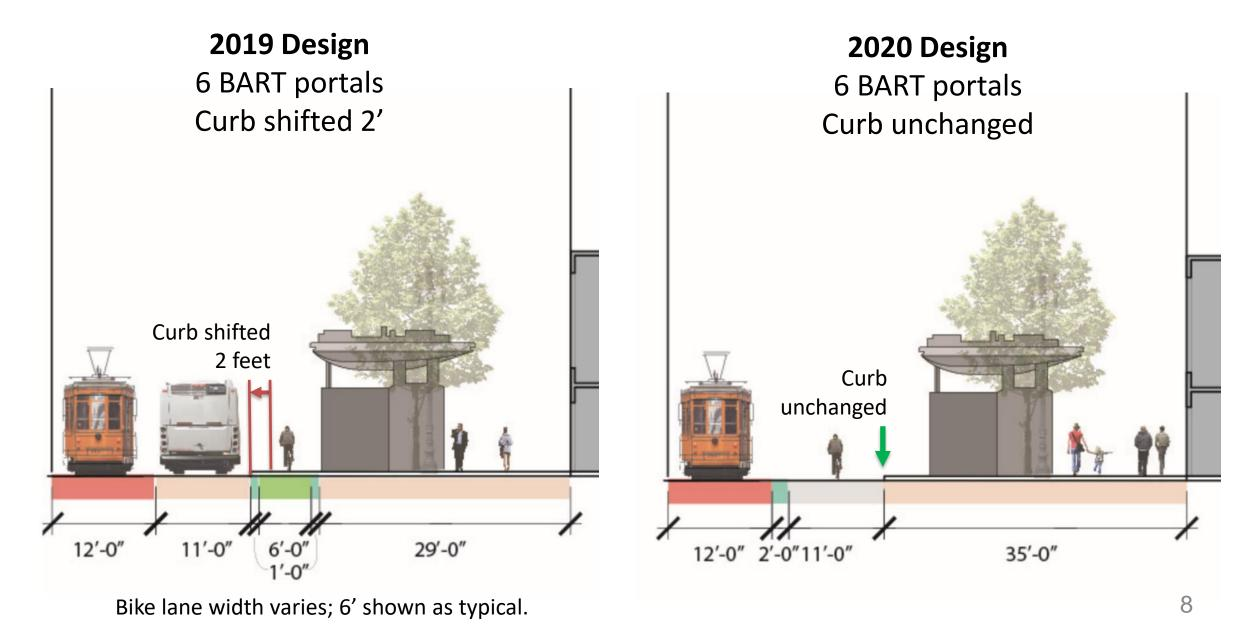
2019 vs. 2020: Curbside Transit Stop Cross Section






2019 vs. 2020: BART Portal Cross Section

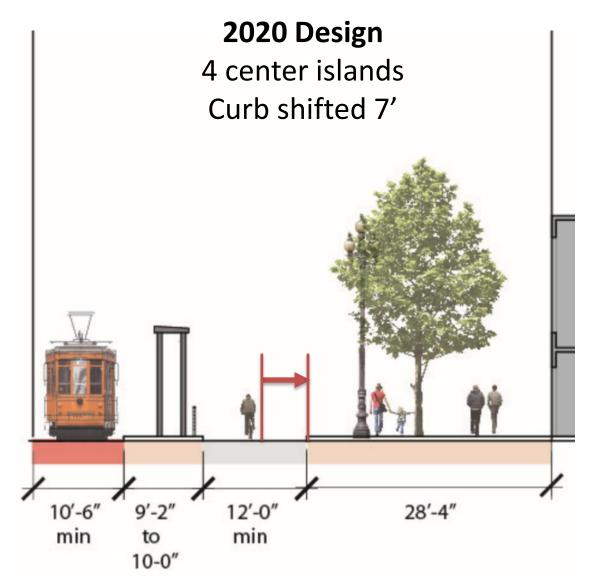




2019 vs. 2020: Center Island Cross Section







2019 vs. 2020 : Loading

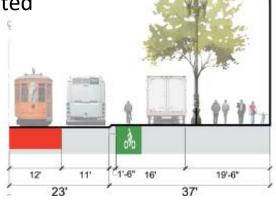


2019: 6' bike lane with trucks crossing

Commercial loading restricted

6:00-9:30 AM south side

3:00-7:30 PM north side





2020: Loading Bays next to shared lane

Commercial loading restricted

6:00-9:30 AM south side

3:00-7:30 PM north side



Proposed Project: 5th - 8th





- Shared curb lane with treatments that emphasize bike priority
- Retains the existing curb-line along 75% of the project area, minimizing construction impact
- 75% fewer vehicles in curb lane with car-free Market and new transit service plan

Transit Improvements






- No Muni service in the curb lane, eliminating conflicts
- New, fully-accessible boarding islands that are twice as big as current boarding islands
- Crossings to boarding islands will be signalized

Intersection Improvements

BETTER MARKET STREET

- 53 curb ramps upgraded and doubled in width
- Repaving crosswalks and upgrading BART grates
- Adding accessible pedestrian signals at all crosswalks
- Upgrading traffic signals from 8" to 12" to improve signal visibility

Note: 2020 design avoids lengthening pedestrian crossings by up to 20 feet as the 2019 design required



Outreach for Redesign



Virtual Open House 11/2-11/30

Virtual Meetings 11/4, 11/9 - 281 attendees

Online Survey - 388 responses

Numerous stakeholder meetings



Stakeholder Meetings

BMS Community Advisory Group

Door-to-door outreach

F Loop stakeholders

Lighthouse for the Blind

Paratransit Coordinating Council

San Francisco Taxi Workers Alliance

SF Bicycle Advisory Committee

SF Bicycle Coalition/WalkSF/SF Transit Riders/

Market Street Railway

SFCTA Board & CAC

SFMTA Multimodal Accessibility Advisory Committee

SFMTA Taxi Color Scheme meeting

SFMTA Transit (Division Safety Committees)

Changes to proposals based on feedback



	Concerns Heard	Response
Shared Curb Lanes	 Concern from people biking, paratransit and taxis about sharing curb lane 	 Added required right turns for commercial vehicles and taxis Added left turn exemptions for taxis on Mission Street Lowered speed limit to 20 MPH
Speed Tables and Mountable Curbs		 Speed tables scaled back to only locations adjacent to boarding islands Mountable curb removed from Phase 1 Contract; will experiment with more flexible, surface-applied treatments
Car-free Market Enforcement	 Concern that some private vehicles continue to use Market Street 	 Added required right turns to reinforce vehicle restrictions Will investigate enforcement strategies (photo and in-person)

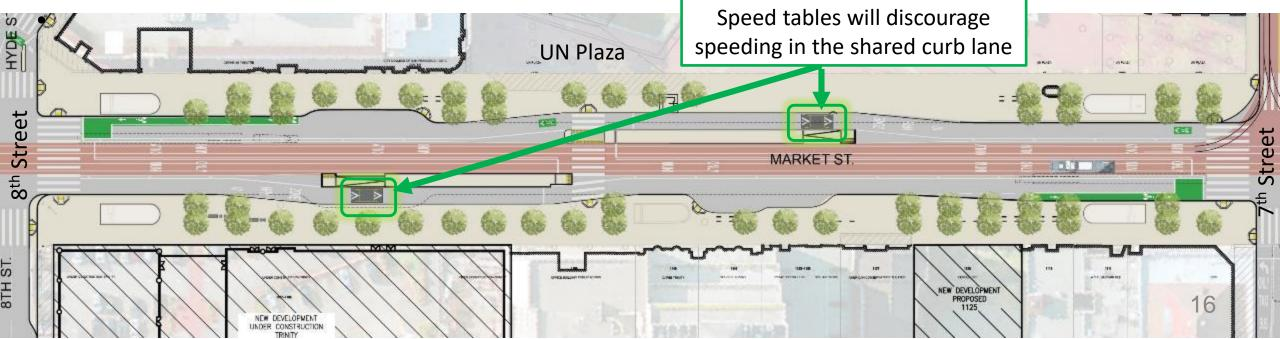
Speed Tables & 20 MPH Speed Limit



- Speed tables adjacent to boarding islands will discourage speeding
- Previously proposed mountable curbs were removed from contract; additional experimentation planned
- Speed limit will be lowered to 20 miles per hour from Franklin to Steuart







Changes for Taxis and Commercial Vehicles



- 2019 legislation included:
 - Peak hour, peak direction commercial vehicle loading restrictions
 (6-9:30 south side, 3-7:30 north side, taxis and paratransit allowed at all times)
 - Three required turns for commercial vehicles
- 2020 proposal adds:
 - Four required turns for commercial vehicles and taxis
 - New taxi-exemptions along Mission corridor will improve taxi circulation





Elements outside of Phase 1 Contract



Spring/Summer 2021

- Extend transit only lane from 3rd to Main Street
- Convert unit blocks of Spear, Jones to two-way
- Required right turn at Geary/Kearny westbound for taxis, commercial vehicles
- Hub Area: Required right turn at 9th Street,
 Safety improvements at Van Ness eastbound

Schedule TBD

- Test vertical elements, speed tables
- Photo enforcement of illegal turns onto Market



Quick Build 2021 - Required Turns at Kearny/Geary







Quick Build 2021 - Required Right Turn at Hayes



DRAFT CONCEPT





Quick Build 2021 - Required Right Turn at Hayes



ALTERNATE DRAFT CONCEPT

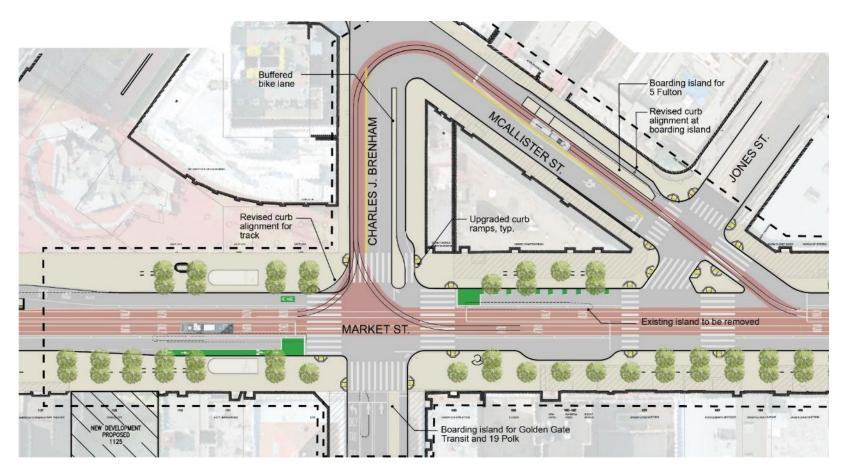


Phase 2: F Market Loop



New F-line turn-back loop on McAllister and Charles J Brenham planned to start construction in 2024

- Enables more service where ridership is highest
- Improves transit flexibility and reliability





Comparison of 2019 and 2020 Designs



		2019 @ 90% Design	2020 @ 95% Design	Moved to Phase 2 @ 5% Design	Difference
1	Construction Contract	\$117.2 M	\$62.5 M	\$9.8 M	\$44.9 M
2	Construction Contingency (10%)	\$11.7 M	\$6.2 M	\$1.0 M	
3	Total Construction Contract + Contingency [Line 1+2]	\$128.9 M	\$68.7 M	\$10.8 M	\$49.4 M
4	Escalation to Midpoint of Construction	\$15.0 M	\$5.8 M	\$2.2 M	
5	Total Construction Cost (Escalated) [Line 3+4]	\$143.9 M	\$74.5 M	\$13.0 M	\$56.4 M
6	Total Soft Cost	\$47.1 M	\$25.3 M	\$4.0 M	
7	2020 Redesign Cost		\$7.0 M		
8	Total BMS Phase 1 Project Cost (Escalated) [Line 5+6+7]	\$191.0 M	\$106.8 M	\$17.0 M	\$67.2 M
		\$191.0 M	\$1	\$67.2 M	





Construction Costs by Trade	2020 (Phase 1) @ 95% Design	Shifted to Phase 2 @ 5% Design	
Track	\$7.9 M	\$0.2 M	
Traction Power	\$7.1 M	\$0.7 M	
Overhead Contact System (OCS)	\$5.7 M	-	
Roadway	\$5.5 M	\$1.0 M	
Auxiliary Water Supply System (AWSS)	\$5.4 M	\$0.9 M	
Water	\$3.9 M	\$0.4 M	
Sewer	\$3.7 M	\$0.5 M	
Landscape	\$3.4 M	\$0.5 M	
Traffic Signal	\$3.2 M	\$1.0 M	
Traffic Routing	\$3.0 M	\$0.5 M	
Structural	\$2.8 M	\$0.5 M	
BART Grate Replacement	\$1.8 M	\$0.8 M	
Site Assessment & Remediation (SAR)	\$1.0 M	\$0.3 M	
Power Distribution	-	-	
Streetlight (Path of Gold)	-	-	
Other Construction Cost	\$8.1 M	\$2.5 M	
Subtotal of Construction Costs by Trade:	\$62.5 M	\$9.8 M	

Funding Plan

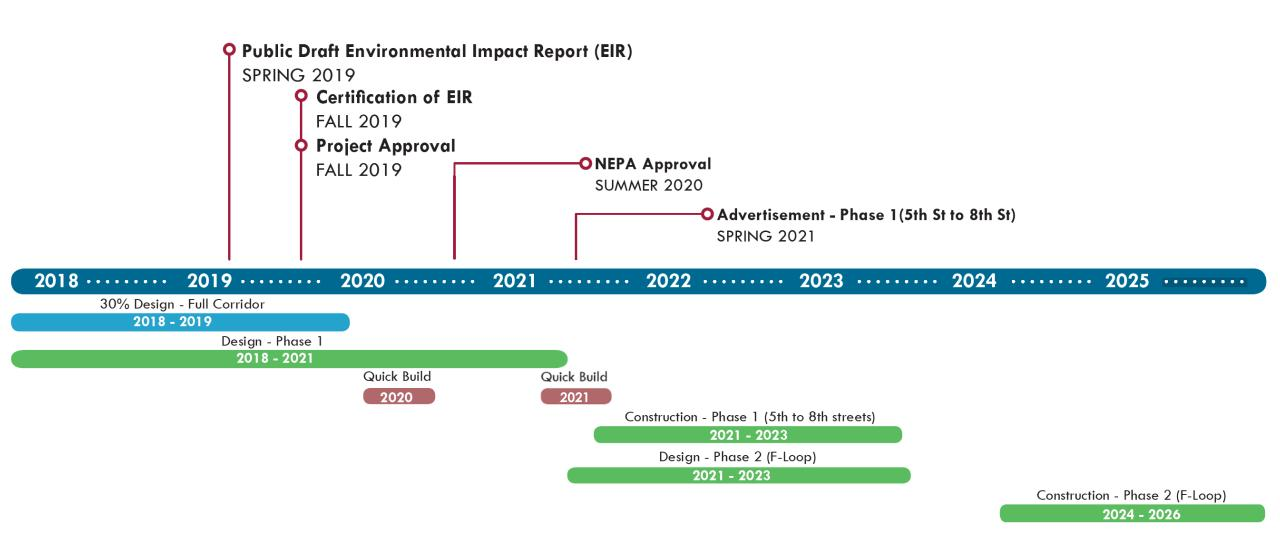


	Full Corridor Env. Review	Design	Redesign	Construction	Future	Total by Funding
Funding Source	& 30% Design	Phase 1A ¹	Phase 1 ²	Phase 1 ³	Phases	Source
General Fund	\$5.2 M					\$5.2 M
Octavia Land Sales	\$3.0 M					\$3.0 M
Market Octavia Impact Fees	\$1.5 M					\$1.5 M
Transit Center Impact Fees					\$ 2.0 M	\$2.0 M
Prop A GO Bond	\$13 M	\$7.6 M	\$7.0 M	\$66.9 M	\$31.8 M	\$126.3 M
MTA Transit Funds		\$1.4 M				\$1.4 M
Prop K (EP 22U)		\$2.2 M				\$2.2 M
BUILD				\$15.0 M		\$15.0 M
Prop K (EP 22U & 44)				\$11.6 M		\$11.6 M
OBAG				\$3.4 M		\$3.4 M
AHSC Grant				\$2.7 M		\$2.7 M
BART (8th/Grove/Hyde/Market)		\$0.2 M		\$0.4 M		\$0.6 M
PUC Sewer and Water Funds		\$2.1 M				\$2.1 M
PUC Sewer and Water Funds ⁴				\$20.0 M		\$20.0 M
Total Identified Funding	\$22.7 M	\$13.6 M	\$7.0 M	\$120 M	\$33.8 M	\$197 M

- 1. Phase 1A design cost included sidewalk level bikeway
- 2. Phase 1 redesign cost includes shared curb lane
- 3. Full cost for Phase 1 (Market Street from 5th Street to 8th Street). The segment between McAllister and Charles J. Brenham is part of Phase 2 (F-Loop).
- 4. Actual PUC cost will be determined through cost share negotiations

Project Schedule





Thank you!



bettermarketstreetsf.org

For media inquiries and project-related questions, please contact:

Coma Te

Communications & Outreach coma.te@sfdpw.org

Cristina C. Olea, PE

Better Market Street Project Manager cristina.c.olea@sfdpw.org

Britt Tanner, PE

Senior Engineer
Britt.tanner@sfmta.com









