SFMTA - TASC SUMMARY SHEET						
PreStaff_Date: 9/15/2020 Requested_by: SFMTA Handled: Pallavi Panyam Section Head : MS MS		Public Hearing (Public Hearing I Informational / (PH - Regular	Regular	No objections: Item Held: Other:		
Location: Folsom Street at 2nd St	reet					
Subject: Bike Share Station						
PROPOSAL / REQUEST: ESTABLISH – NO STOPPING EXCEPT ESTABLISH – BIKE SHARE STATION Folsom Street, south side, from 183 feet (Supervisor District 6)	to 2	50 feet west of 2nd S	,			
Proposing a temporary Bay Wheels bike adjacent to 631 Folsom, to be located he				the south side of Folsom Street,		
Pallavi Panyam, pallavi.panyam@sfmta.com						
 BACKGROUND INFORMATION / COMMENTS Stations with bicycles are 6 feet wide and 4 feet tall with a kiosk 7.8 feet tall and a map panel at the western end of the station. Stations will be solar powered via a panel system that extends vertically from the kiosk. No excavation is necessary. This site is located on a street with a bike lane. This site is located on a street along which the 12 Folsom MUNI line runs. This site replaces three metered parking spaces. 						
This is a temporary replacement of a stat Street. It will be reinstalled on 2nd Street Grid H29 25 docks				picked up for construction on 2nd		
HEARING NOTIFICATION AND PR	OCE	SSING NOTES:		IMENTAL CLEARANCE BY: TA 🛛 Attached 🗖 Pending		
CHECK IF PREPARING SEPARATE SFMTA BOARD CALENDAR ITEM FOR PROPOSAL:						



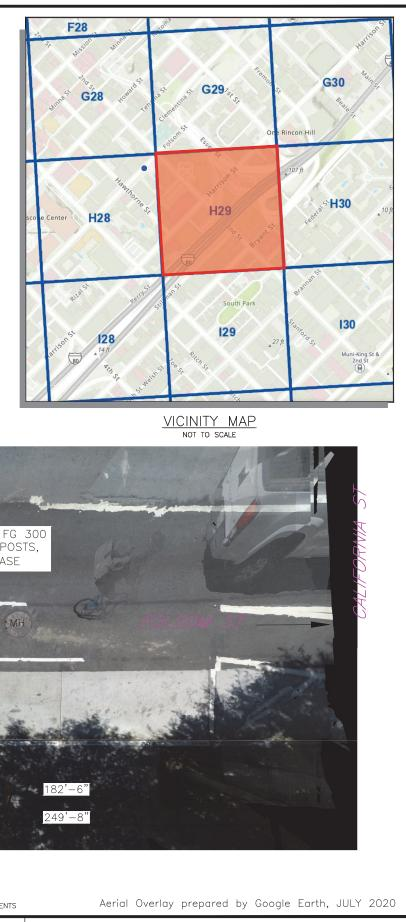
Stand Dina	≺> ^{SP}	Parking Matara	() PM
Stand Pipe	O H	Parking Meters	0 PM
Fire Hydrants (High Pressure)	+0+	Tree With Grate/Well	O
Fire Hydrants (Low Pressure)	+0+		~
Street Light with Arm	⊶—−○	Proposed Red Curb	R/C
Street Light	\odot	Proposed Blue Curb	B/C
Utility Pole		Proposed Yellow Curb	,
Signal Pole		Proposed Green Curb —	Y/C
ABBREVIATIONS		Proposed White Curb —	G/C W/C
BS = BUS SHELTER BR = BIKE RACK CC = TRAFFIC SIGNAL CONTROLLER DI = DRAINAGE INLET DW = DRIVEWAY LF = LINEAR FEET MB = MAIL BOX MH = MANHOLE NS = NEWSPAPER STAND PB = PULL BOX M/C = MOTORCYCLE	CABINET	$\begin{array}{llllllllllllllllllllllllllllllllllll$	RB CURB URB

<u>SITE NOTES</u>

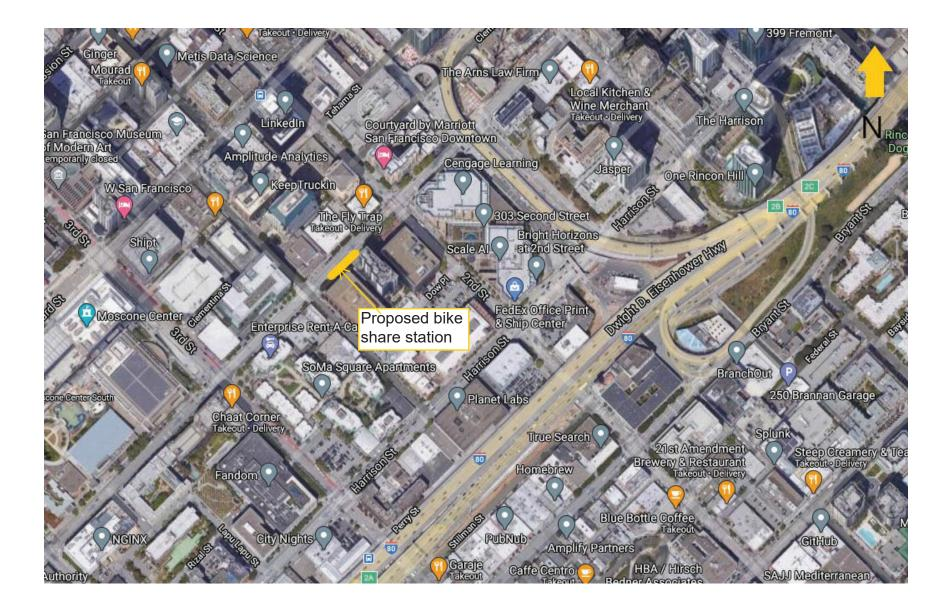
- ON-STREET STATION
- ADJACENT TO 631 FOLSOM ST
- METERED PARKING



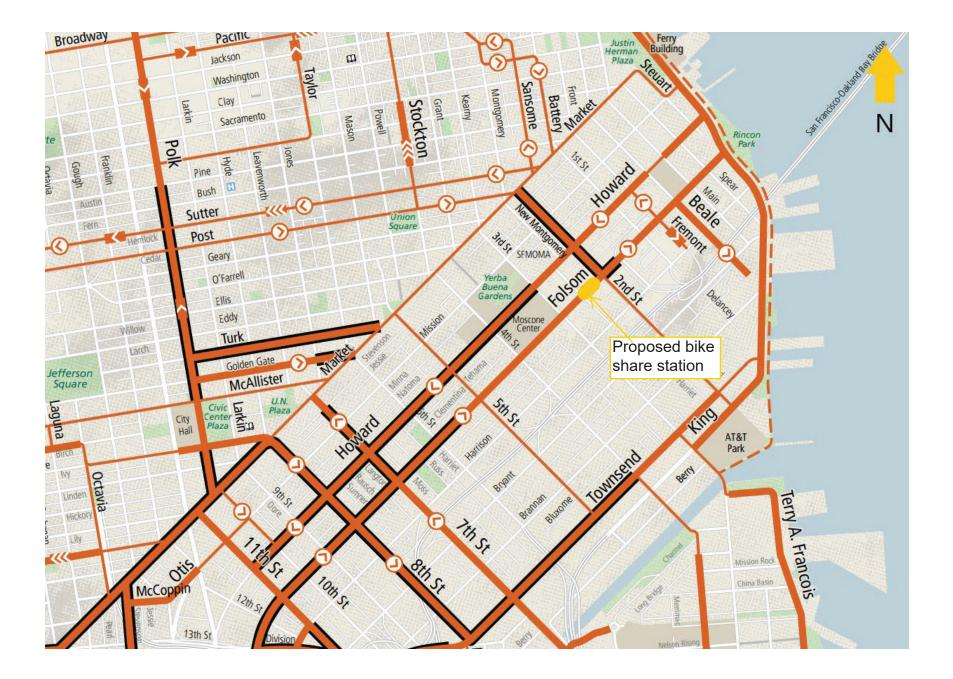
GIVEN DIMENSIONS TAKE PRECEDENCE OVER SCALED MEASUREMENTS REVISIONS DRAWN BY: CMV STATION TYPE: Standard On-Street NO. DATE DESCRIPTION baywheels DESIGNED BY: CMV STATION ID: SF-H29 CHECKED BY: CMV PLATES: 7 v and Co DATE: 8/31/2020 y and County of San Francis unicipal Transportation Agenc 1 South Van Ness San Francisco, CA 94103 DOCKS: 25 185 Berry Street San Francisco, CA 94107 PROJECT NO: KIOSKS: 1

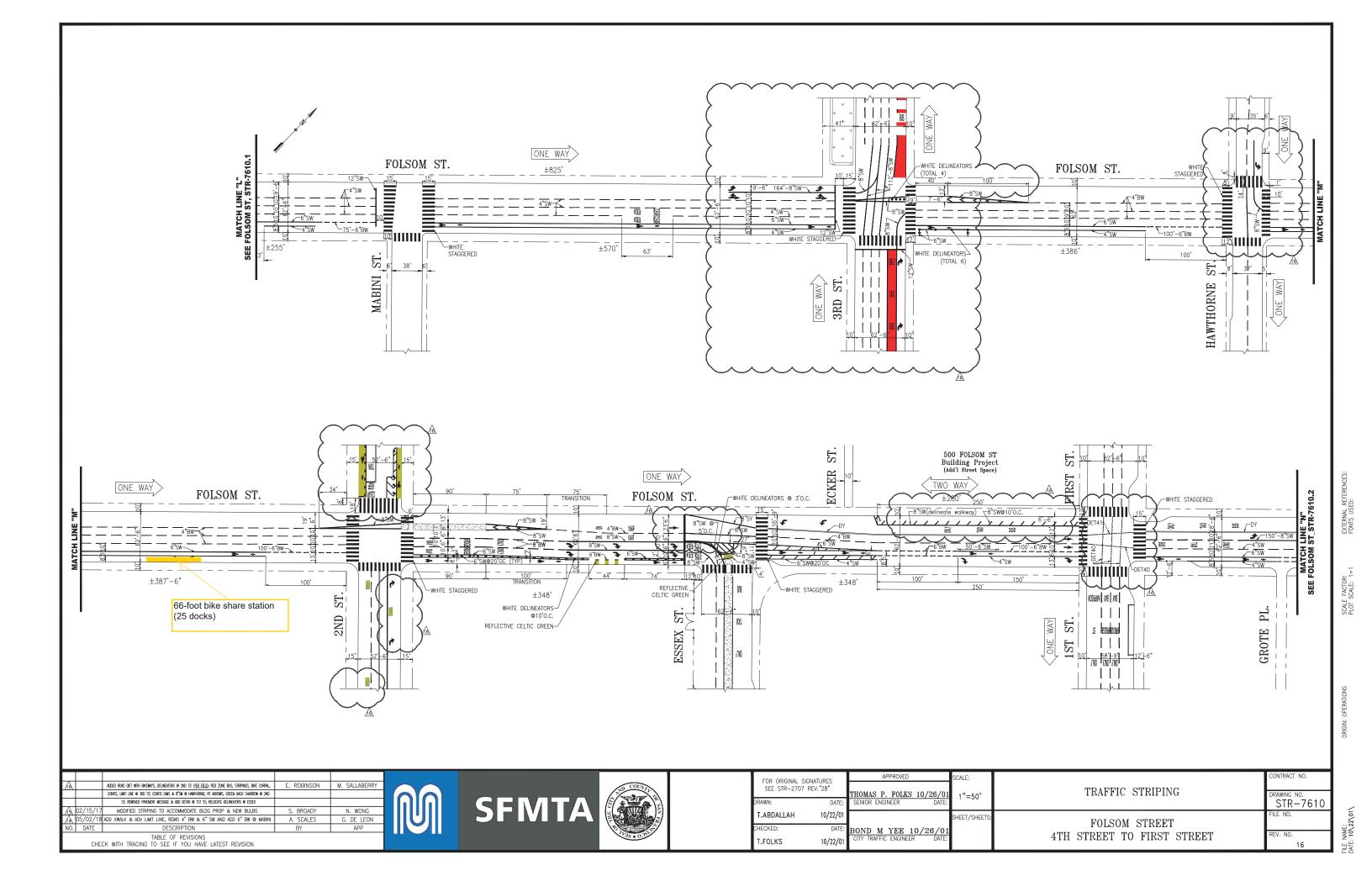


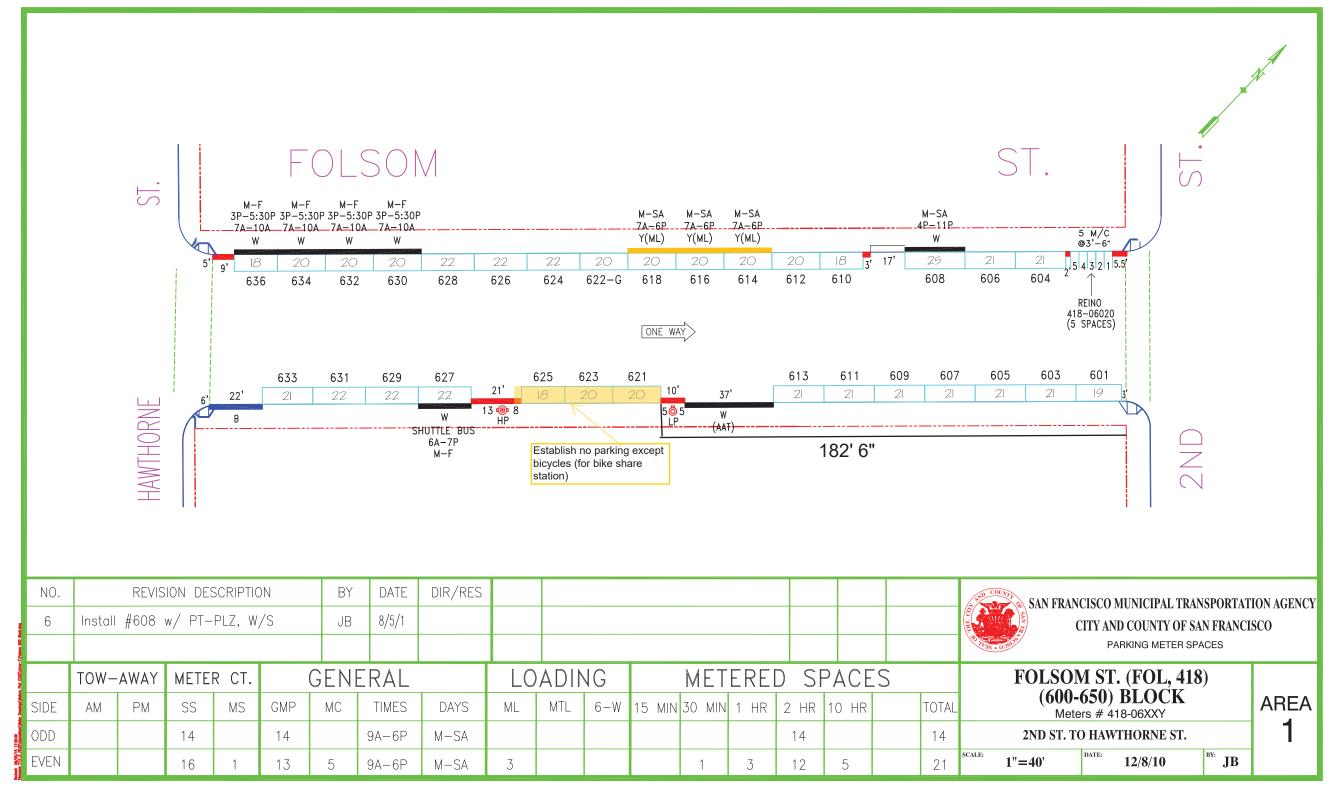
Sta	tion	Site	е	and	t	Plan			
SF-H29									
	FOLSO	M ST	AT	2ND	ST				













SAN FRANCISCO PLANNING DEPARTMENT

Approval Date:December 18, 2015San Francisco CA 94103-2Approval Date:December 18, 2015Reception: 415.558.6Case No.:2015-005492ENV, SFMTA Bay Area Bicycle Share ProjectReception: 415.558.6Project Title:Citywide in San Francisco, primarily within the public right-of-wayFax: 415.558.6Zoning: Block/Lot:Not applicable, primarily in the public right of wayFax: Planning	37,8
Case No.:2015-005492ENV, SFMTA Bay Area Bicycle Share Project415.558.66Project Title:Citywide in San Francisco, primarily within the public right-of-wayFax: 415.558.66Zoning:Not applicable, primarily in the public right of wayFax: 415.558.66	8
Project Title:Citywide in San Francisco, primarily within the public right-of-wayFax: 415.558.6Zoning:Not applicable, primarily in the public right of way415.558.6	8
Zoning:Not applicable, primarily in the public right of way415.558.6	109
<i>Zoning:</i> Not applicable, primarily in the public right of way	
Block/Lot: Not applicable, primarily in the public right of way Planning	
Lot Size: Not applicable, primarily in the public right of way Lead Agency: San Francisco Planning Department 2015-060 415.558.6	377
Project Sponsor: Heath Maddox, San Francisco Municipal Transportation Agency	
415-701-4789	
415-701-4789 heath.maddox@sfmta.com Staff Contact: Debra Dwyer	
Staff Contact: Debra Dwyer	
415-575-9031 SAN FRANCISCO County Clerk	
debra.dwyer@sfgov.org	
DEC 22, 2015	
To: County Clerk, City and County of San Francisco	
City Hall Room 168 by: FANNY WONG	
1 Dr. Carlton B. Goodlett Place Deputy County Clerk	
San Francisco, CA 94102	

Pursuant to the California Environmental Quality Act (CEQA), the Guidelines of the Secretary for Resources, and San Francisco requirements, this Notice of Exemption is transmitted to you for filing. At the end of the posting period, please return this Notice to the Staff Contact with a notation of the period it was posted.

Attached fee: \$60 filing fee

PROJECT DESCRIPTION:

The San Francisco Municipal Transportation Agency (SFMTA) proposes to implement a city-wide bicycle sharing system in San Francisco as part of the regional Bay Area Bicycle Share (BABS) system described in detail below. The current regional bicycle share system in San Francisco is a pilot project managed by the Bay Area Air Quality Management District (BAAQMD). The regional BABS system will transfer to the Metropolitan Transportation Commission (MTC) for program oversight at the end of 2015. As part of a BABS pilot project initiated on August 29, 2013, the system operator installed approximately 35 bicycle share stations with input from the SFMTA, comprising 350 bicycles within the public right-of-way, located generally in the northeast section of the City. The proposed project would maintain and upgrade the existing 35 pilot bicycle share stations, and expand the BABS system within San Francisco to comprise a total of approximately 450 stations and 4,500 bicycles across the City and County of San Francisco (San Francisco).

CASE NO. 2015-005492ENV

SFMTA Bay Area Bicycle Share Project

Citywide in San Francisco, primarily within the public right-of-way

DETERMINATION:

The City and County of San Francisco decided to carry out or approve the project on December 18, 2015. The San Francisco Board of Supervisors (BOS) approved a coordination agreement with the Metropolitan Transportation Commission (MTC), other local partners in the East and South Bay, and the bicycle share operator to carry out the Bay Area Bicycle Share Program, which would be overseen in San Francisco by the San Francisco Municipal Transportation Agency (SFMTA) on December 8, 2015. The agreement was provided to Mayor Lee for his signature and becomes effective upon signing or when ten days have passed. A copy of documents related to this action may be examined at the San Francisco Board of Supervisors, City Hall, 1 Carlton B. Goodlett Place Room 244, San Francisco, CA, 94102 in File Number 151144.

1. An Exemption from Environmental Review has been prepared pursuant to the provisions of CEQA under:

____Ministerial (Sec. 21080(b)(1); 15268)

____Declared Emergency (Sec. 21080(b)(3); 15269(a))

____Emergency Project (Sec. 21080(b)(4); 15269(b)(c))

X Categorical Exemption, Class 3, Section 15303

____Statutory Exemption, State code number: _____

Community Plan Exemption (Sec. 21083.3; 15183)

2. This project in its approved form has been determined to be exempt from environmental review because it would result in the installation of up to 450 bicycle sharing stations throughout San Francisco, primarily within the public right-of-way and on some parcels. The proposed individual stations are portable, modular, and would be solar and battery powered, and would thus not involve excavation or utility connections. The bicycle sharing station equipment is small in scale and massing relative to surrounding buildings or sites. Bicycle facilities and infrastructure are common sights within the urban environment. There would be no potential for significant environmental impacts at either a project or cumulative level. Therefore, the proposed project would be exempt from environmental review under Class 3.

John Rahaim Planning Director

By Sarah B. Jones Environmental Review Officer

December 22, 2015

cc: Heath Maddox, SFMTA Interested parties