

# October 2, 2020 Engineering Public Hearing

https://meet.sfmta.com/meetings/ZN6KJBHY

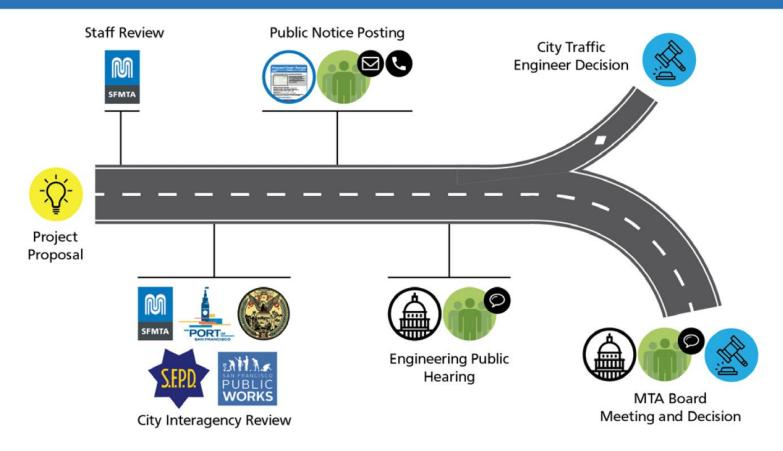
Conference Line: 888-808-6929

Participation Code: 9961164

SFMTA.com/ENGSpeakerCard

# **Proposed Street Changes**

How does a proposed street change get approved?



https://www.sfmta.com/committees/engineering-public-hearings

# **Public Hearing Decision Posting**

Results will be posted by 5 PM next Friday

https://www.sfmta.com/calendar/engineering-public-hearing-meeting-october-2-2020

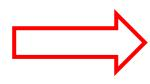
#### Referenced Materials

Engineering Public Hearing Agenda, July 17, 2020

Engineering Public Hearing Agenda, July 17, 2020



Engineering Public Hearing Results, July 17, 2020





# October 2, 2020 Engineering Public Hearing

https://meet.sfmta.com/meetings/ZN6KJBHY

Conference Line: 888-808-6929

Participation Code: 9961164

SFMTA.com/ENGSpeakerCard


### 1. ESTABLISH - STOP SIGNS

Mountain Spring Avenue, eastbound, at Twin Peaks Boulevard Raccoon Drive, westbound, at Twin Peaks Boulevard (Supervisor Districts 7 & 8) David Sindel, <a href="mailto:david.Sindel@sfmta.com">david.Sindel@sfmta.com</a>



Conference Line: 1-888-808-6929 (use participation code: 9961164)

# 2. ESTABLISH - STOP SIGN Eddy Street, westbound, at St. Joseph's Avenue, stopping the stem of this T-intersection (Supervisor District 2) Amy Chun, amy.chun@sfmta.com



Conference Line: 1-888-808-6929 (use participation code: 9961164)

#### 3. ESTABLISH - RED ZONE


Olympia Way, north side, from west Dellbrook Avenue curb line to 45 feet easterly (between crosswalks)

Olympia Way, north side, from Dellbrook Avenue to 20 feet easterly Olympia Way, south side, from Dellbrook Avenue to 15 feet westerly  $\Diamond$  (Supervisor District 7) Amy Chun, amy.chun@sfmta.com



Conference Line: 1-888-808-6929 (use participation code: 9961164)

### 4. ESTABLISH – SPEED HUMP 12th Avenue, between Taraval Street and Magellan Avenue (1 hump) ◊ (Supervisor District 7) Nick Carr, nick.carr@sfmta.com



Conference Line: 1-888-808-6929 (use participation code: 9961164)

#### 5. ESTABLISH - NO PARKING ANY TIME

Mansfield Street, west side, from Ina Court/La Grande Avenue to Burrows Street Burrows Street, south side, from the east property line of Mansfield Street westerly (Supervisor District 11) Jeffrey Tom, <a href="mailto:jeffrey.tom@sfmta.com">jeffrey.tom@sfmta.com</a>



Conference Line: 1-888-808-6929 (use participation code: 9961164)

6. ESTABLISH - BUS ZONE Cortland Avenue, north side, from 50 feet to 138 feet west of Bayshore Boulevard (removes 3 parking spaces and restricts parking in front of one driveway) (Supervisor District 9) Kevin Shue, kevin.shue@sfmta.com



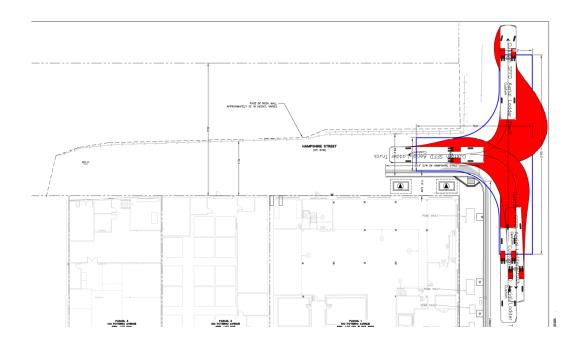
Conference Line: 1-888-808-6929 (use participation code: 9961164)

### 7(a). ESTABLISH – TOW-AWAY, NO PARKING ANYTIME ESTABLISH – SIDEWALK WIDENING

Hampshire Street, east side, from Alameda Street to 55 feet southerly (sidewalk widening for new 11.7 feet sidewalk)

7(b).ESTABLISH – TOW-AWAY, NO PARKING ANYTIME

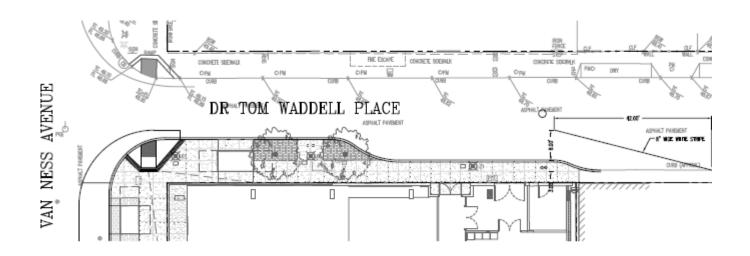
Hampshire Street, west side, from Alameda Street to Hampshire's southern terminus (Supervisor District 10) Westley Myles, Westley.Myles@sfmta.com



Conference Line: 1-888-808-6929 (use participation code: 9961164)

### 8. ESTABLISH – TOW-AWAY NO STOPPING ANY TIME ESTABLISH - SIDEWALK WIDENING (3 feet and 6 feet)

Dr. Tom Waddell Place – north side, from Van Ness Avenue to 133 feet easterly. Removal of 7 metered parking spaces (#42, #40, #38, #36, #34, #32, and #30) due to sidewalk widening on south side of Dr. Tom Waddell Place. (Supervisor District 6) Westley Myles, <a href="https://www.westley.myles@sfmta.com">westley.myles@sfmta.com</a>



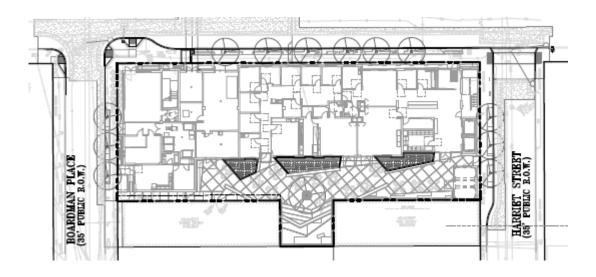
Conference Line: 1-888-808-6929 (use participation code: 9961164)

### 9(a). ESTABLISH – TOW AWAY NO STOPPING ANYTIME ESTABLISH – SIDEWALK WIDENING

Harriet Street – west side, Bryant Street to 90 feet southerly, (sidewalk widening for 3-foot wide bulb, removes 4 parking spaces)

Harriet Street – east side, Bryant Street to 90 feet southerly, (3 parking spaces removed due to sidewalk widening on west side of Harriet)

9(b). ESTABLISH - RED ZONE ESTABLISH – SIDEWALK WIDENING Bryant Street – south side, Boardman Place to 32 feet easterly, (sidewalk widening for 6-foot wide bulb, removes 1 metered parking space #835-G) (Supervisor District 6) Westley Myles, Westley.Myles@sfmta.com



Conference Line: 1-888-808-6929 (use participation code: 9961164)

# **Public Hearing Decision Posting**

Results will be posted by 5 PM next Friday

https://www.sfmta.com/calendar/engineering-public-hearing-meeting-october-2-2020

#### Referenced Materials

Engineering Public Hearing Agenda, July 17, 2020

Engineering Public Hearing Agenda, July 17, 2020

Engineering Public Hearing Results, July 17, 2020

Engineering Public Hearing Results, July 17, 2020

