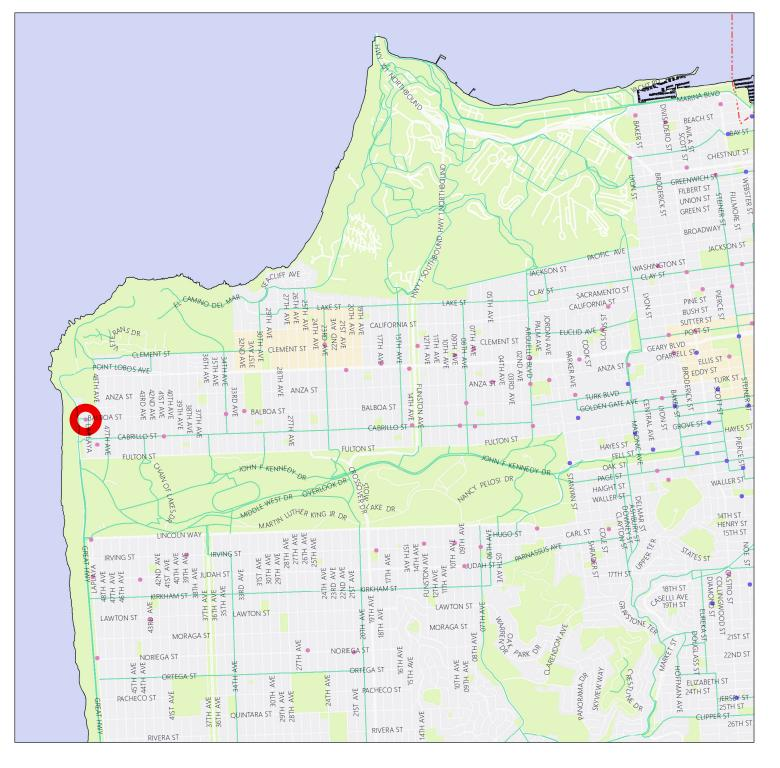
SFMTA - TASC SUMMARY SHEET

PreStaff_Date: 8/4/2020 Requested_by: SFMTA	Public Hearing		No objections:		
Handled: Laura Stonehill (646-4320) Section Head: M. Sallaberry MS	Informational / C		Other:		
Location: Balboa Street at La Playa Street					
Subject: Bike Share Station					
PROPOSAL / REQUEST: ESTABLISH – NO STOPPING EXCEPT BICYCLES ESTABLISH – BIKE SHARE STATION Balboa Street, north side, from La Playa Street to 80 feet westerly (72-foot station with red zones on either side) (Supervisor District 1)					
Proposing a Bay Wheels bike share station in the parking lane on Balboa Street, adjacent to GGNRA's Sutro Heights park.					
Laura Stonehill, laura.stonehill@sfmta.com					
	MMENTO.				
BACKGROUND INFORMATION / COMMENTS Stations with bicycles are 6 feet wide and 4 feet tall with a kiosk 7.8 feet tall and map panel at the western end of the station. Stations will be solar powered via a panel system that extends vertically from the kiosk. No excavation is necessary. - This site is located on a street with sharrows. - no MUNI line - Lyft conducted positive outreach to the adjacent property, GGNRA. Lyft send correspondence to Kirsten Holder and Darren Brown of GGNRA with response saying they were supportive of the station location. Lyft also send mailers to the apartment building across the street. This site has also been discussed with the current District 1 supervisor (Fewer).					
Grid H1 27-dock station					
HEARING NOTIFICATION AND PRO	OCESSING NOTES:		MENTAL CLEARANCE BY: A X Attached Pending		
CHECK IF PREPARING SEPARATE	SEMTA BOARD CAL	ENDAR ITI	EM FOR PROPOSAL:		

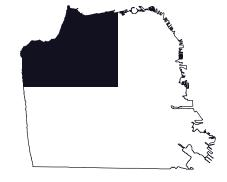


Existing, Permitted, and Proposed Stations



- Existing or Permitted
- Proposed
- Bikeways
- Streets
- Public Space
- Communities of Concern
- ---- Port Jurisdiction

Reference Map



Last Updated: May 24, 2019



Data sources: SFMTA (SF Boundary, Bikeways, Streets, and Public Space) NOAA (San Mateo County Shoreline)



NOT TO SCALE

Stand Pipe Parking Meters O PM Fire Hydrants (High Pressure) (3) Tree With Grate/Well Fire Hydrants (Low Pressure) Proposed Red Curb Street Light with Arm Proposed Blue Curb \odot Street Light В/С Proposed Yellow Curb Utility Pole Y/C Signal Pole Proposed Green Curb G/C Proposed White Curb **ABBREVIATIONS** W/C BS = BUS SHELTER
BR = BIKE RACK
CC = TRAFFIC SIGNAL CONTROLLER CABINET
DI = DRAINAGE INLET
DW = DRIVEWAY
LF = LINEAR FEET
MR = MAIL BOX = TRASH CAN TYP. = TYPICAL
UC = UTILITY CABINET
V = UTILITY VALVE LF = LINEAR FEET
MB = MAIL BOX
MH = MANHOLE

V = UV = UTILITY VALVE UTILITY VAULT

R/C = EXISTING RED CURBB/C = EXISTING BLUE CURBY/C = EXISTING YELLOW CURB

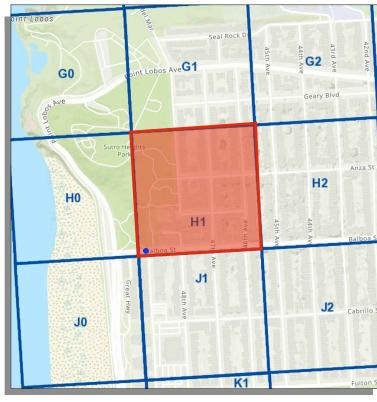
G/C = EXISTING GREEN CURBW/C = EXISTING WHITE CURB

SITE NOTES

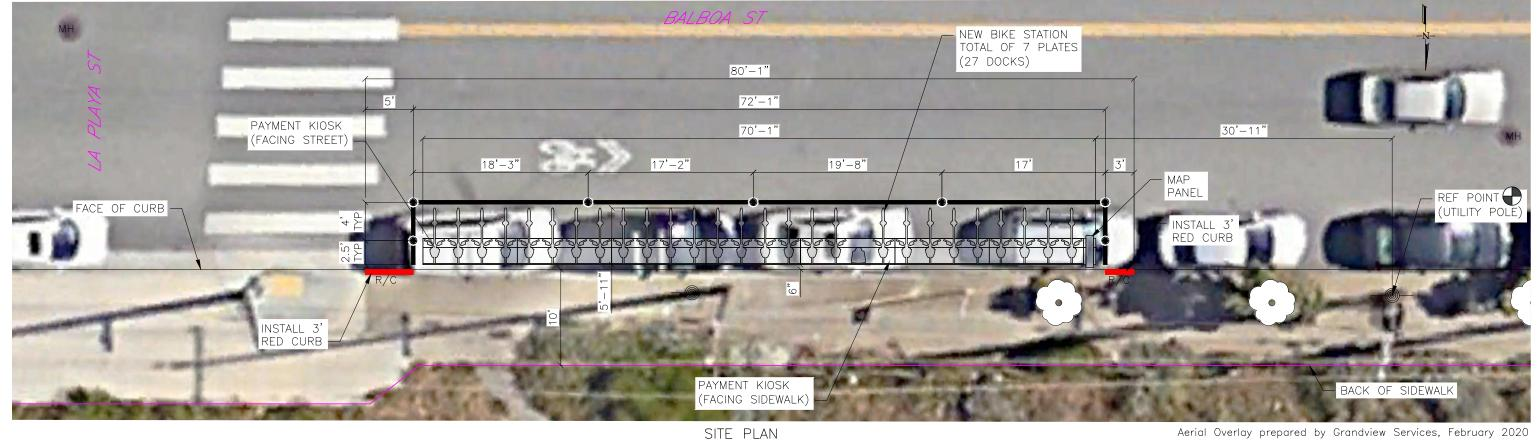
- OFF-STREET SITE
- ADJACENT TO SUTRA HEIGHTS

NS = NEWSPAPER STAND
PB = PULL BOX
M/C = MOTORCYCLE

• UNMETERED PARKING



VICINITY MAP NOT TO SCALE



<u>SITE</u> PLAN

GIVEN DIMENSIONS TAKE PRECEDENCE OVER SCALED MEASUREMENTS

REVISIONS NO. DATE

185 Berry Street San Francisco, CA 94107 DRAWN BY: CMV DESIGNED BY: CMV CHECKED BY: CMV DATE: 7/23/20 PROJECT NO:

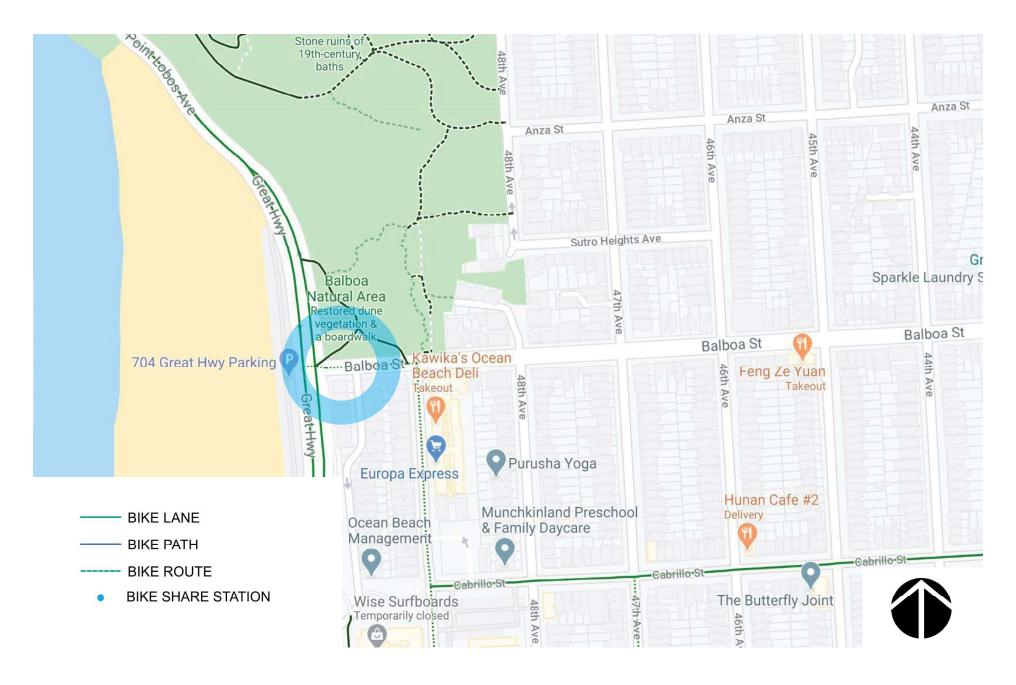







STATION TYPE: Standard Off-Street SF-H1 PLATES: DOCKS: 27

Station Site and Plan SF-H1 BALBOA ST AT LA PLAYA ST



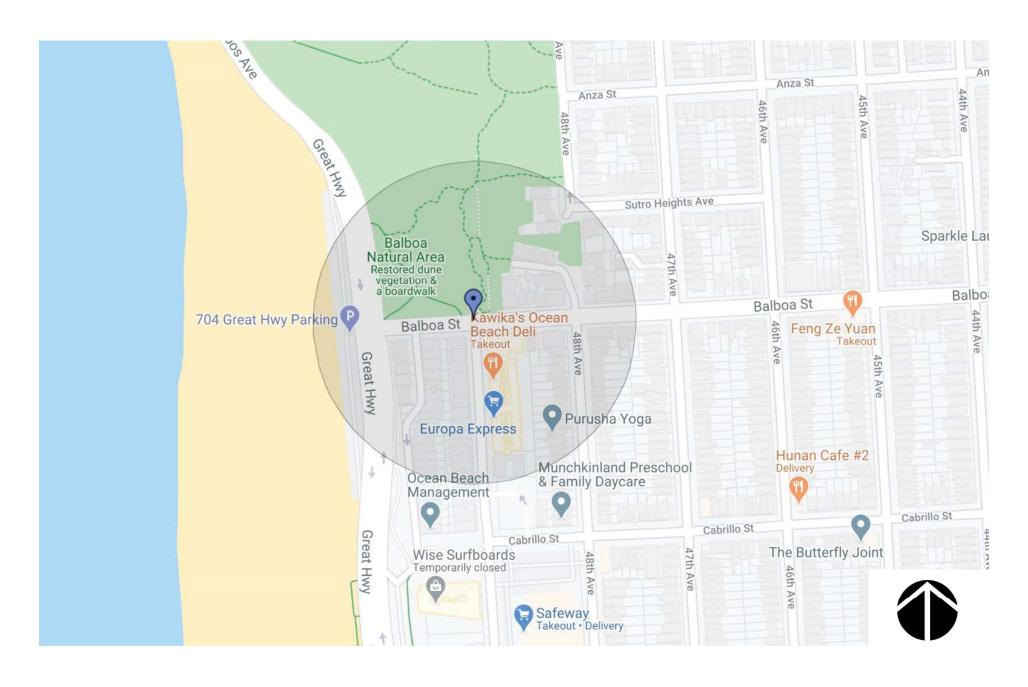














Bay Wheels Envista: Documentation of Project Coordination

Screen Capture Date: 07.28.2020

NORTH

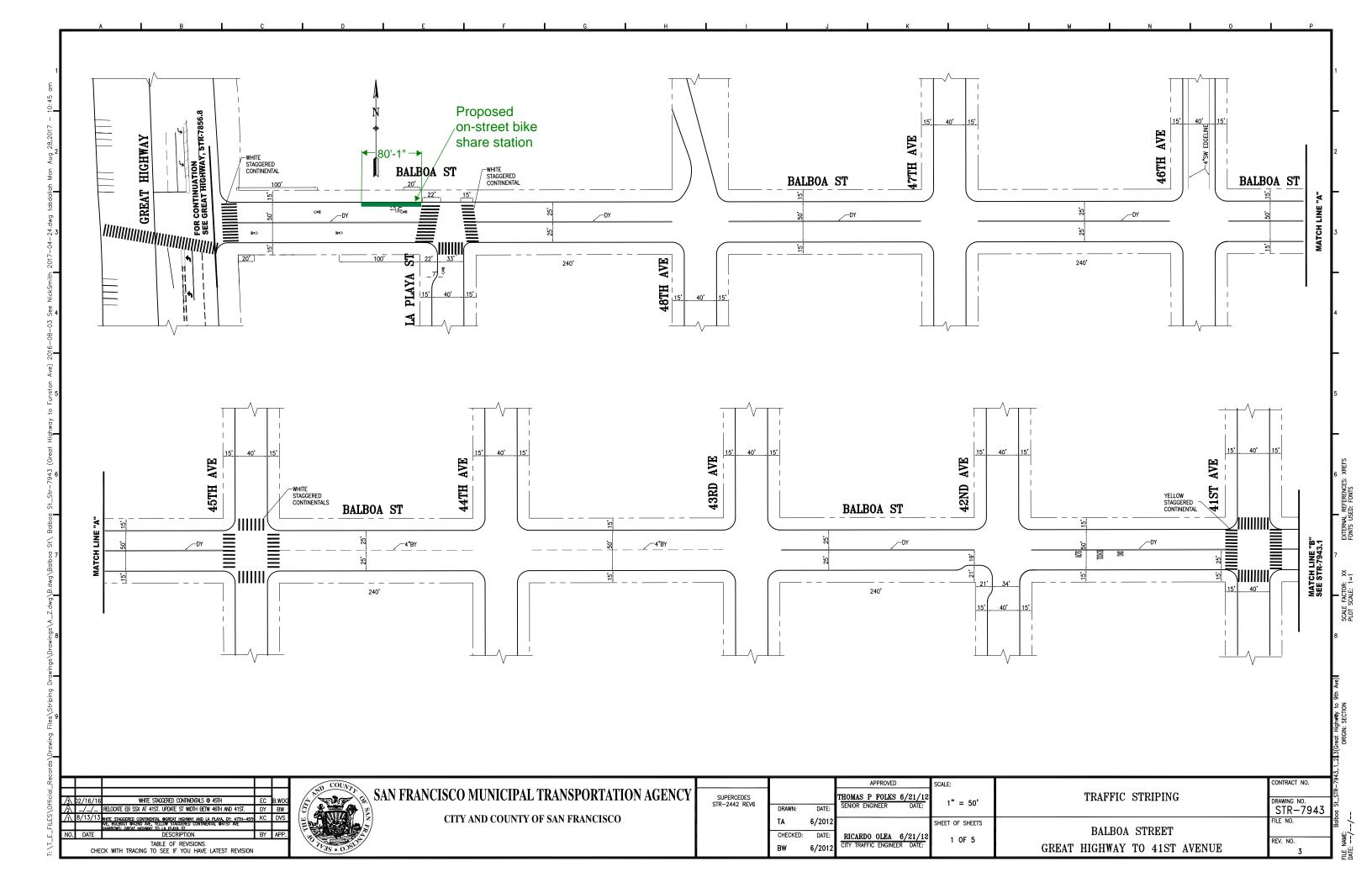




south bay wheels

WEST

Bay Wheels Photo Array



SF-H1 (Balboa St at La Playa St) Documentation of Outreach

Abutting Properties

1. Primary Abutting Property: Golden Gate National Recreation Area (GGNRA)

Address: Balboa Natural Area in Sutro Heights

N.E. Balboa & Great Highway, San Francisco, CA 94121

Point of Contacts: Kirsten Holder and Darren Brown

Email: <u>Kirsten_Holder@nps.gov</u> and <u>Darren_Brown@partner.nps.gov</u>

- 5/29/20: EY emailed Kirsten and Darren asking for their feedback on the proposed bikeshare station and shared the feedback flyer.
- 6/9/20: Darren responded that they are fine with the proposal.
- 2. Secondary Abutting Properties: 4801 Balboa St #1, #2, #3 (residents and property owners of the multi-family building across)
 - 7/3/20: EY sent out feedback mailers to the above addresses.
 - 7/9/20: 2 emails received in opposition due to drivers running the stop sign at this intersection making it unsafe for bicyclists & parking conversion.

Record of Meetings

- 10/1/19: EY, NP and JN met with Supervisor Fewer and her aide, Angelina to check in on station updates. EY shared this location following the meeting on 9/30/19 via email.
- 10/28/19: EY shared this location on the revised D1 map and feedback flyers at the D1 Bikeshare Public Meeting held with Supervisor Fewer's Office and SFMTA.
- 5/8/20: NP gave Supervisor Fewer's office an email update on this location.

<u>Attachments</u>

- September 2019 and May 2020 Emails to Supervisor Fewer's Office
- Email Thread with GGNRA



Bay Wheels D1 Update

Eliza Yu <eyu@lyft.com>

Tue, Oct 1, 2019 at 12:54 PM

To: "Yu, Angelina (BOS)" <angelina.yu@sfgov.org>

Cc: Neal Patel <nealpatel@lyft.com>, Justin Nguyen <inguyen@lyft.com>

Hi Angelina,

I forgot to add, the two new stations added (48th at Geary and Balboa at La Playa) don't have info sheets made for them yet as they are newly sited and still need to sync with our planning team before I make them. I'll be sure to send them over to you once I have them and will plan to have them in time for our bike share meeting on October 28. Also, I will revise the color scheme of the map and will work on a 1 pager on program benefits to send over as well. Please let me know if there are any edits/additions I should make to the draft flyer. Thank you both so much for your feedback this morning and for coordinating with us on this effort!

Thanks, Eliza

On Mon, Sep 30, 2019 at 5:58 PM Yu, Angelina (BOS) <angelina.yu@sfgov.org> wrote:

Hi Eliza,

Thanks so much for the zipfile – the visualizations are super helpful for the discussion.

Look forward to chatting tomorrow morning.

Angelina Yu 余莉娜

Legislative Aide

Office of Supervisor Sandra Lee Fewer

angelina.yu@sfgov.org | (415) 554-7411

http://sfbos.org/supervisor-fewer-newsletter

From: Eliza Yu <eyu@lyft.com>

Sent: Monday, September 30, 2019 5:47 PM
To: Yu, Angelina (BOS) <angelina.yu@sfgov.org>

Cc: Neal Patel <nealpatel@lyft.com>; Justin Nguyen <jnguyen@lyft.com>

Subject: Re: Bay Wheels D1 Update

Hi Angelina,

Attached is a zip file of the site specific info sheets of the proposed stations and an updated District 1 expansion map for Supervisor Fewer's review. Some notable changes are:

- Three permitted stations are now existing (Arguello at Geary, McAllister at Arguello, 7th at Cabrillo)
- Two proposed stations were added (48th at Geary and Balboa at La Playa) as alternatives until we can reach an agreement with GGNRA to site near the Great Highway

Please let me know if you need any other information on this. We look forward to our meeting tomorrow morning!

Thanks,

Eliza



Bikeshare - Next Stations and Talking Points

Neal Patel <nealpatel@lyft.com>
To: Eliza Yu <eyu@lyft.com>

Fri, Jul 24, 2020 at 4:49 PM

------ Forwarded message -------From: **Neal Patel** <nealpatel@lyft.com>
Date: Fri, May 8, 2020 at 1:00 PM

Subject: Re: Bikeshare - Next Stations and Talking Points

To: Leung, Adrian <Adrian.Leung@sfmta.com>

Cc: Yu, Angelina (BOS) <angelina.yu@sfgov.org>, Ramos, Joel <Joel.Ramos@sfmta.com>, Eliza Yu <eyu@lyft.com>

Thanks for this summary, Adrian.

There is an additional D1 site at Balboa and La Playa that I neglected to include. We have yet to reach out to GGNRA to get their input on the station location (since they abut the proposed station) but plan to do so soon.

Neal

On Fri, May 8, 2020 at 12:47 PM Leung, Adrian <Adrian.Leung@sfmta.com> wrote:

Hello Angelina,

Thanks for getting back to me on Wednesday. Nice to connect in these bizarre circumstances. Here are follow-up items we discussed.

First, Here are the two stations ready for deployment in D1.

- -34th Ave at Balboa
- -21st Ave at Geary

SFMTA permitted both of these following full legislation. Bay Wheels will get construction permits, which puts our targeted timeline in about two weeks, approximately May 20. We'll update you as that timeline is solidified.

Second, here are talking points on why Bikeshare is an essential service.

- With prolonged Shelter in Place, the Bikeshare Program is receiving direction to further expand bikeshare operations as an essential service, especially in light of reduced Muni service.
- SF and other cities with bikeshare are hearing that users prefer to ride bikeshare over enclosed vehicles like transit or rideshare.
- Earlier, the stationless bikeshare service area expanded to almost the entire city; we're looking to support this with more stations, which provide more regular, affordable and accessible, service.
- For now, the SFMTA isn't permitting new stations, but we are hoping to advance with construction for a handful of already-permitted sites.

Third, here's a link describing **Bay Wheels's COVID-19 measures** to minimize transmission within the system.

https://medium.com/@baywheels/covid-19-b37bfbd152b2

Let us know if you need more info.

Finally, with regard to stations and encampments next to stations, Bikeshare is looking to establish **a standard 15' buffer** to maintain distancing for service staff. At the moment, some encampments are directly next to stations, which creates health issues for workers, residents and users. This buffer would be akin to ensuring boarding islands and bus waiting zones are also open. SFMTA is reaching out to our

contacts in PD, but any assistance the supervisor can provide to help get better traction is much appreciated. I believe there are two or three stations out of service because of this right now.

Additionally, to always keep things on your radar, there are **three D1 stations in development.** We don't have a clear legislation path at the moment since we've frozen Engineering Public Hearings at City Hall. However, there are efforts to establish an alternate potentially virtual venue, which means permits could begin to flow again, and installations could take place at the end of May or June. Of course, we will continue with our vigilant outreach with mailers to everyone near stations, along with the full revised public hearing notification practice. If you have any input/questions about these, let us know.

- Stanyan at Geary going through internal SFMTA review.
- 28th Ave at Geary going through internal SFMTA review.
- 38th Ave at Balboa ready for SFMTA Public Hearing.

Thank you! Again, nice to talk during this craziness.

Adrian Leung Bikeshare Program Manager (415)646.2533

Neal Patel

Community Affairs Manager Lyft Bikes and Scooters, SF Bay Area 415-264-0840



Neal Patel

Community Affairs Manager Lyft Bikes and Scooters, SF Bay Area 415-264-0840



/



GGNRA Contact

Tue, Jun 9, 2020 at 8:41 AM

To: Eliza Yu <eyu@lyft.com>

Cc: "Holder, Kirsten H" <Kirsten_Holder@nps.gov>, Jameson Reeves <jreeves@lyft.com>, Bay Wheels Community <community@baywheels.com>

Thanks Eliza,

I wasn't super clear with that email. I don't need any more information about this site/proposal. We are just wanting to get information about Bay Wheels setting up stations in other areas of the park. We have been interested in exploring locations that stations would be most effective, but need information about size of stations, specs,, whether you are interested in expanding to the park, etc.

From: Eliza Yu <eyu@lyft.com>

Sent: Tuesday, June 9, 2020 8:33 AM

To: Brown, Darren < Darren_Brown@partner.nps.gov>

Cc: Holder, Kirsten H < Kirsten_Holder@nps.gov>; Jameson Reeves < jreeves@lyft.com>; Bay Wheels Community

<community@baywheels.com>

Subject: Re: [EXTERNAL] GGNRA Contact

Hi Darren,

Thank you for your feedback, that's great to hear! Yes of course, it's a little vague to me what information you would like on placement. Generally most of our bikeshare stations are typically on SFMTA right of way and installation takes 2-3 hours where nothing is bolted to the ground. If the bikeshare station converts parking spaces, we add bollards around the station. I can send you a site plan of a similar station size to the one we're proposing at La Playa at Balboa if that would be helpful.

I'm also happy to hop on a call to discuss on more detail if you'd like. Please let me know if I can help provide more details on anything, thanks!

Thanks,

Eliza

Hi Eliza,

We don't have any concerns with the proposal. Can you give us more information on placement of these stations? We will be considering placement of one or more within the park and some information would be helpful with that decision.

Thanks!

Darren

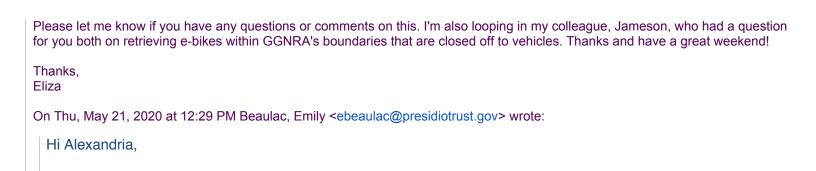
From: Eliza Yu <eyu@lyft.com>
Sent: Friday, May 29, 2020 1:45 PM

To: Brown, Darren_Brown@partner.nps.gov>; Holder, Kirsten H <Kirsten_Holder@nps.gov> **Cc:** Jameson Reeves <jreeves@lyft.com>; Bay Wheels Community <community@baywheels.com>

Subject: Re: [EXTERNAL] GGNRA Contact

Hi Darren and Kirsten,

I'm Eliza, Community Affairs Coordinator for the Bay Wheels Bikeshare Program. In collaboration with SFMTA, we would like to propose a bikeshare station on MTA right of way abutting the north side of Balboa St, west of La Playa St and would like your feedback on this proposal. Attached is a feedback flyer with a mock up for more information.



CCed are our park partners, Darren Brown and Kirsten Holder at NPS.

Darren and Kirsten, Bay Wheels is looking to install a bike share station on north side of Balboa St, west of La Playa St. Can you provide them with your input?

We are making progress with them to bring both the new(ish) Lyft dockless/electric bikes as well as bike share stations to the Presidio.

Thanks,

Emily Beaulac

Transportation Operations Specialist

Planning & Compliance Department

cid:image001.png@01D3EB07.4C3F6D80

103 Montgomery Street, P.O. Box 29052

San Francisco, CA 94129

T: (415) 561-5474

www.presidio.gov

Facebook | Twitter



SAN FRANCISCO PLANNING DEPARTMENT

S POSTED

Notice of Exemption

Suite 400 San Francisco, CA 94103-2479

Approval Date: December 18, 2015

Case No.:

2015-005492ENV, SFMTA Bay Area Bicycle Share Project

Project Title: Citywide in San Francisco, primarily within the

public right-of-way

Zoning: Not applicable, primarily in the public right of way

Block/Lot: Not applicable, primarily in the public right of way

Lot Size: Not applicable, primarily in the public right of way

Lead Agency: San Francisco Planning Department Project Sponsor: Heath Maddox, San Francisco Municipal Transportation Agency

415-701-4789

heath.maddox@sfmta.com Staff Contact: Debra Dwyer

415-575-9031

debra.dwyer@sfgov.org

County Clerk, City and County of San Francisco

City Hall Room 168

1 Dr. Carlton B. Goodlett Place

1650 Mission St.

Reception:

415.558.6378

Fax: 415.558.6409

Planning Information:

415.558.6377

To:

San Francisco, CA 94102

ENDORSED

Deputy County Clerk

Pursuant to the California Environmental Quality Act (CEQA), the Guidelines of the Secretary for Resources, and San Francisco requirements, this Notice of Exemption is transmitted to you for filing. At the end of the posting period, please return this Notice to the Staff Contact with a notation of the period it was posted.

Attached fee:

\$60 filing fee

PROJECT DESCRIPTION:

The San Francisco Municipal Transportation Agency (SFMTA) proposes to implement a city-wide bicycle sharing system in San Francisco as part of the regional Bay Area Bicycle Share (BABS) system described in detail below. The current regional bicycle share system in San Francisco is a pilot project managed by the Bay Area Air Quality Management District (BAAQMD). The regional BABS system will transfer to the Metropolitan Transportation Commission (MTC) for program oversight at the end of 2015. As part of a BABS pilot project initiated on August 29, 2013, the system operator installed approximately 35 bicycle share stations with input from the SFMTA, comprising 350 bicycles within the public right-of-way, located generally in the northeast section of the City. The proposed project would maintain and upgrade the existing 35 pilot bicycle share stations, and expand the BABS system within San Francisco to comprise a total of approximately 450 stations and 4,500 bicycles across the City and County of San Francisco (San Francisco).

DETERMINATION:

The City and County of San Francisco decided to carry out or approve the project on December 18, 2015. The San Francisco Board of Supervisors (BOS) approved a coordination agreement with the Metropolitan Transportation Commission (MTC), other local partners in the East and South Bay, and the bicycle share operator to carry out the Bay Area Bicycle Share Program, which would be overseen in San Francisco by the San Francisco Municipal Transportation Agency (SFMTA) on December 8, 2015. The agreement was provided to Mayor Lee for his signature and becomes effective upon signing or when ten days have passed. A copy of documents related to this action may be examined at the San Francisco Board of Supervisors, City Hall, 1 Carlton B. Goodlett Place Room 244, San Francisco, CA, 94102 in File Number 151144.

1.	An Exemption from Environmental Review has been prepared pursuant to the CEQA under:	provisions	of
	Ministerial (Sec. 21080(b)(1); 15268)	•	
	Declared Emergency (Sec. 21080(b)(3); 15269(a))		
	Emergency Project (Sec. 21080(b)(4); 15269(b)(c))		
	X Categorical Exemption, Class 3, Section 15303		
	Statutory Exemption, State code number:		
	Community Plan Exemption (Sec. 21083.3; 15183)		

2. This project in its approved form has been determined to be exempt from environmental review because it would result in the installation of up to 450 bicycle sharing stations throughout San Francisco, primarily within the public right-of-way and on some parcels. The proposed individual stations are portable, modular, and would be solar and battery powered, and would thus not involve excavation or utility connections. The bicycle sharing station equipment is small in scale and massing relative to surrounding buildings or sites. Bicycle facilities and infrastructure are common sights within the urban environment. There would be no potential for significant environmental impacts at either a project or cumulative level. Therefore, the proposed project would be exempt from environmental review under Class 3.

John Rahaim Planning Director

By Sarah B. Jones

Environmental Review Officer

December 22, 2015

cc: Heath Maddox, SFMTA Interested parties