SFMTA Slow Streets & Protected Bike Lanes

Matt Lasky, Bike Program Manager – Livable Streets EMSC Meeting August 26, 2020

Slow Streets: A COVID Response





Stay 6 feet apart

請與他人保持6呎距離


Manténgase a un mínimo de seis (6) pies de los demas

Magbigay ng 6 na talampakang distansya mula sa isa't isa



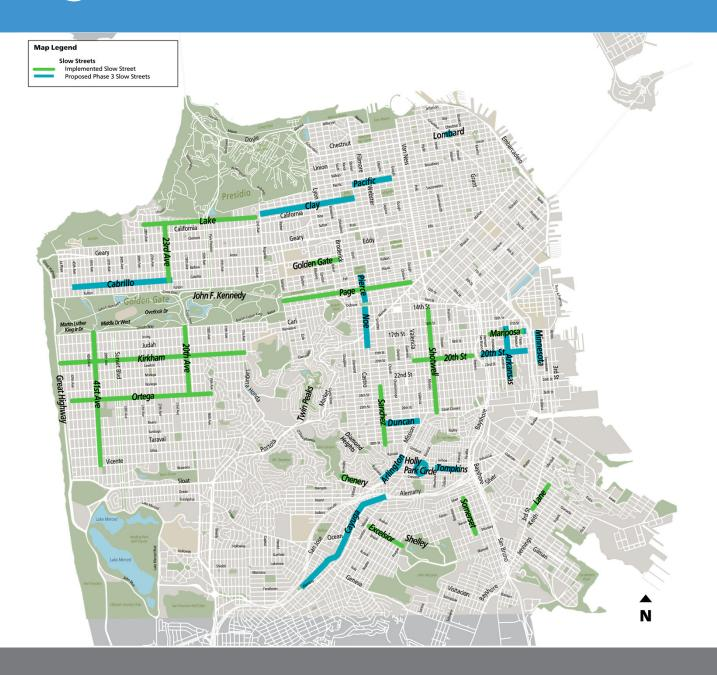
SF.gov/coronavirus

Slow Streets Treatment





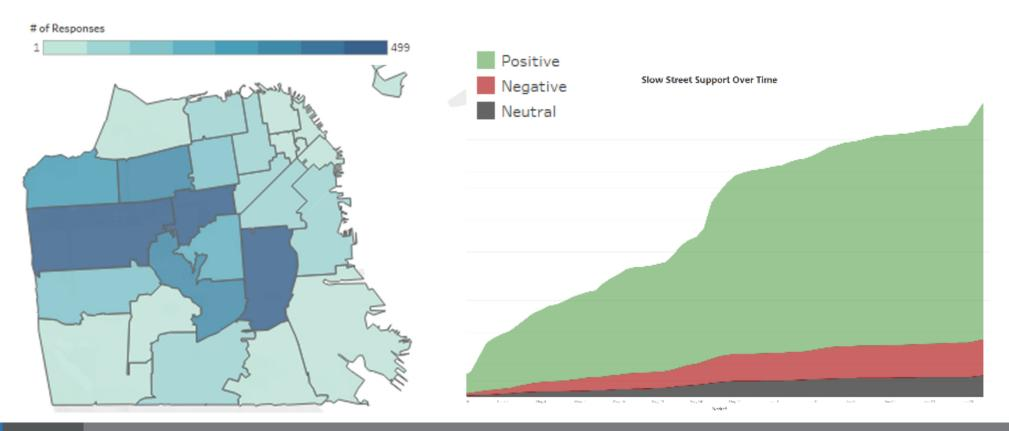
Existing Slow Streets Network





Crowd-Sourced Corridors

- 3,758 responses through June
- 4,035 suggestions for Slow Streets corridors
- **350 corridors** suggested as future Slow Streets



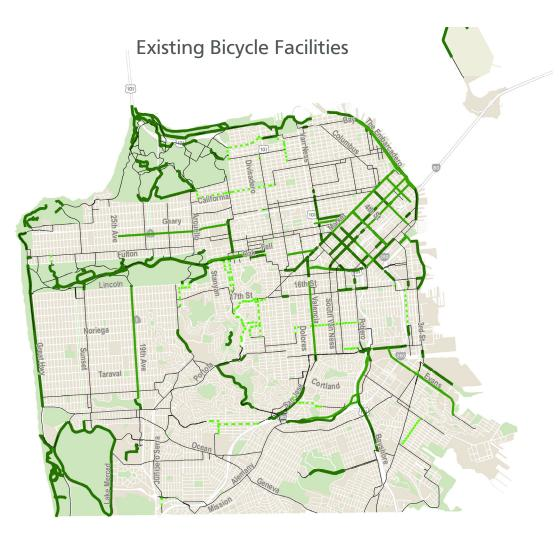
Details of Slow Streets

- **Proposal**: <u>Temporary</u> access restrictions on corridors to allow roadways to be safely used as a shared space for foot and bicycle traffic with adequate space for travelers to maintain 6-foot separation
- **Sunset Date:** Slow Streets expire 120 days after emergency order is lifted unless there is permanent SFMTA Board approval
- **Timeline:** Implement as materials become available through October



Program Benefits

- **Public Health:** Ensuring space for social distancing is imperative to preventing the spread of COVID-19
- Economic Recovery: Bike and pedestrian networks provide more choices when transit capacity is reduced



Program Benefits

- **Public Health:** Ensuring space for social distancing is imperative to preventing the spread of COVID-19
- Economic Recovery: Bike and pedestrian networks provide more choices when transit capacity is reduced



A New Way to Engage People

- Adapting outreach techniques to COVID-19 era
- On-the-ground monitoring and outreach to evaluate Slow Streets
- Actively solicit feedback from marginalized communities
- Unless there is a public process to legislate, Slow Streets will automatically sunset



Protected Bikeways

- Typically Street Level
- Protected from Passing Traffic
 - Parked Cars
 - Delineators
 - Paint
- Improves Perceived Comfort and Safety
- Reduces Dooring
- Prevents Double Parking
- Attractive to Bicyclists of All Ages and Abilities








Vision Zero Quick-Build Program

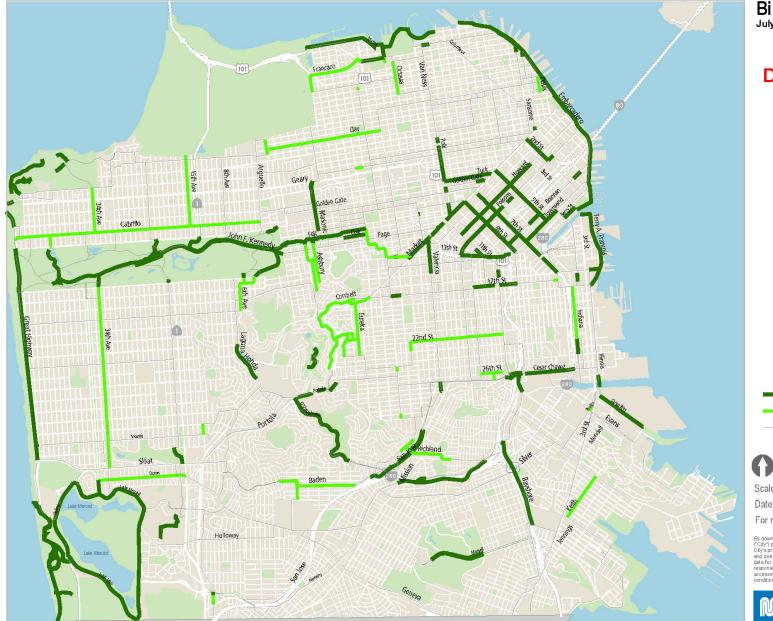
- Quick-build safety projects are a critical part of realizing the physical changes to street design required to reach San Francisco's Vision Zero commitment.
- Quick-build projects have a streamlined approval process and use reversible, adjustable and lower-cost materials that can be installed quickly.



What Makes it Quick-Build?

- Traffic safety improvements that are
- Easy to implement
- Lower cost
- Adjustable/reversible
- Design, construct, and evaluate more nimbly and iteratively





Bikeway Network Gaps

DRAFT

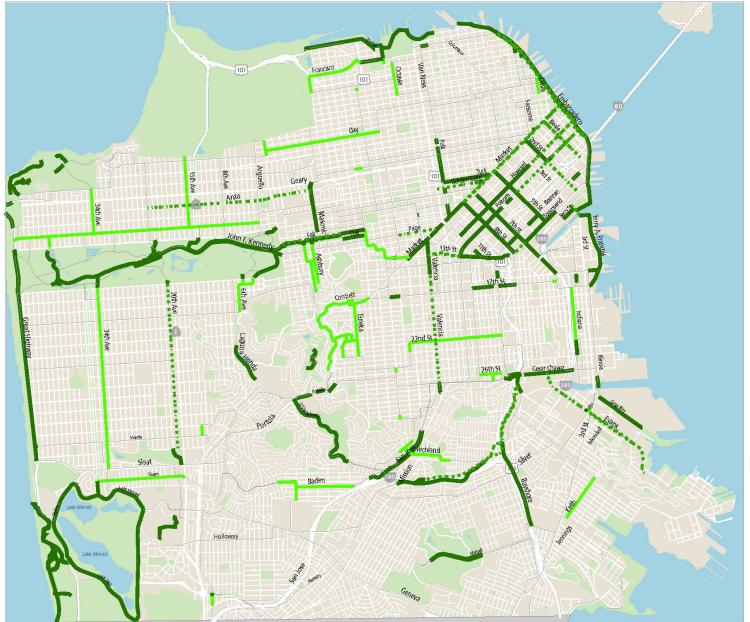
- Existing Protected and Paths
- Existing Low Stress Routes
 Other Lanes and Routes



Scale 1:46,220 Date Saved: 7/9/2020 For reference contact: brian.liang@sfmta.com

By downloading this map, you are agreeing to the following disclaimer: "The City and County of San Francisco ("CIM") provides the following data as a public record and no rights of any kind are granted to any person by the City's provision this data. The City and County of Ban Francisco ("City') makes no representation regarding and does not guarantee or otherwise warrant the accuracy or completeness of this data. Anyone who uses this data for any pupose whatsover droes so antherly other to minist. The City shall not be table or otherwise responsible for any loss, harm, claim or adon of any kind form any person arising from the use of this data. By accessing this data, the person accessing it acknowledges that she or the has read and does so under the condition that she to the agrees to the contents and terms of this disclamer."





Bikeway Network Gaps

DRAFT

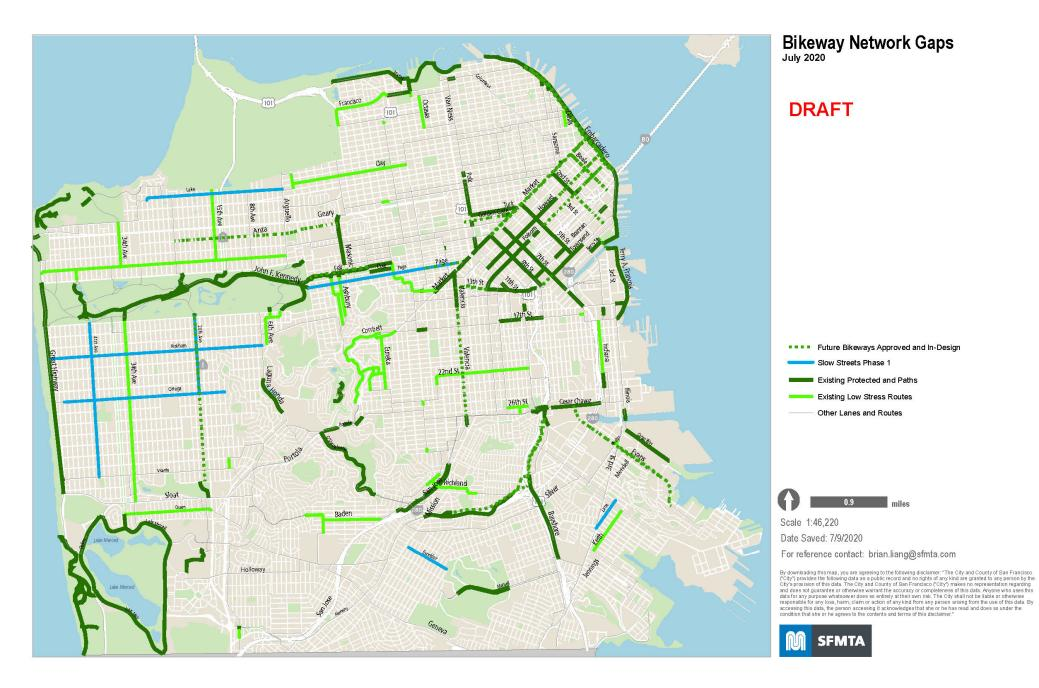
- Future Bikeways Approved and In-Design
- Existing Protected and Paths
- Existing Low Stress Routes
- Other Lanes and Routes



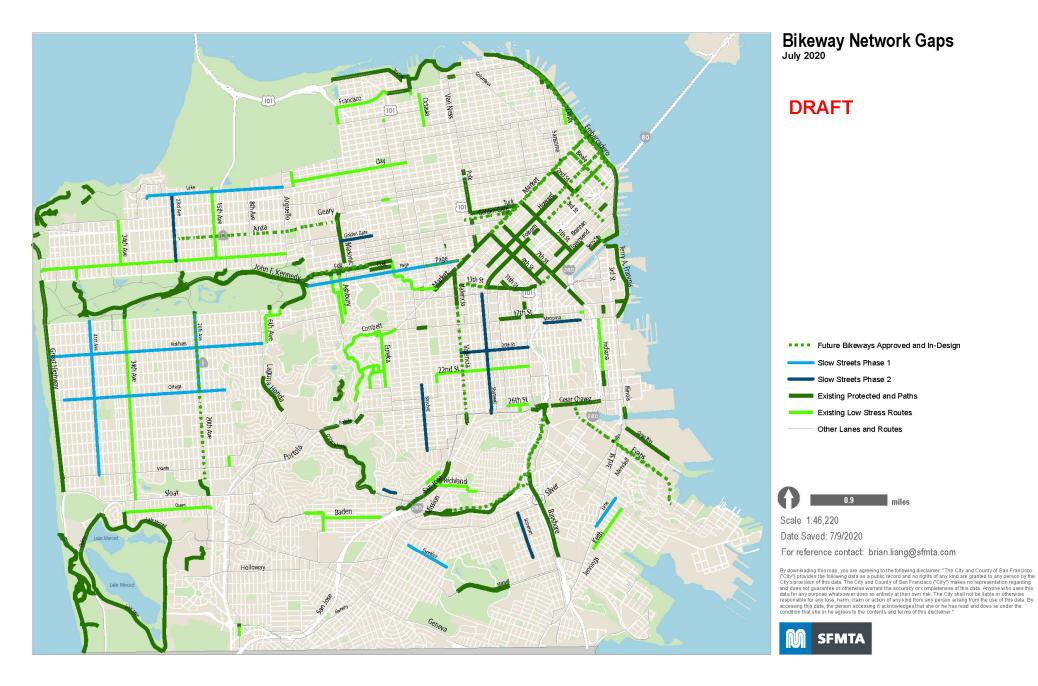
Scale 1:46,220 Date Saved: 7/9/2020 For reference contact: brian.liang@sfmta.com

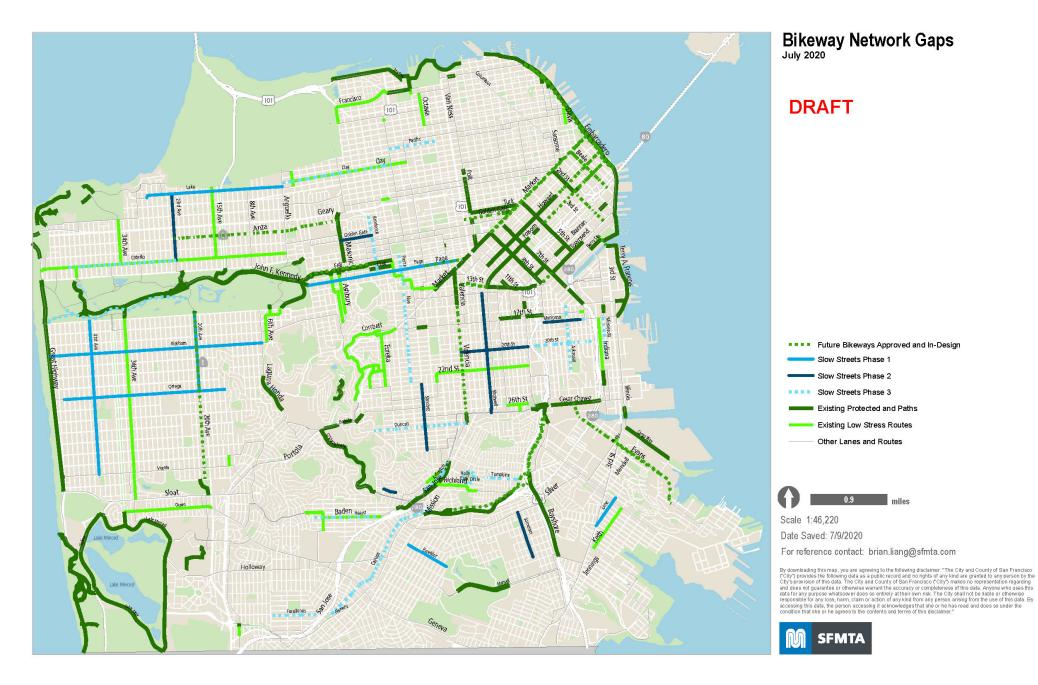
By downloading this map, you are agreeing to the following disclaimer: "The City and County of San Francisco ("CIM") provides the following data as a public record and no rights of any kind are granted to any person by the City's provision this data. The City and County of Ban Francisco ("City') makes no representation regarding and does not guarantee or otherwise warrant the accuracy or completeness of this data. Anyone who uses this data for any pupose whatsover droes so antherly other to minist. The City shall not be table or otherwise responsible for any loss, harm, claim or adon of any kind form any person arising from the use of this data. By accessing this data, the person accessing it acknowledges that she or the has read and does so under the condition that she to the agrees to the contents and terms of this disclamer."





М SFMTA






Next Steps

Slow Streets

- Address ongoing maintenance
- Install additional barricades and semi-permanent materials on all Phases
- Complete evaluations

Protected Bikeways

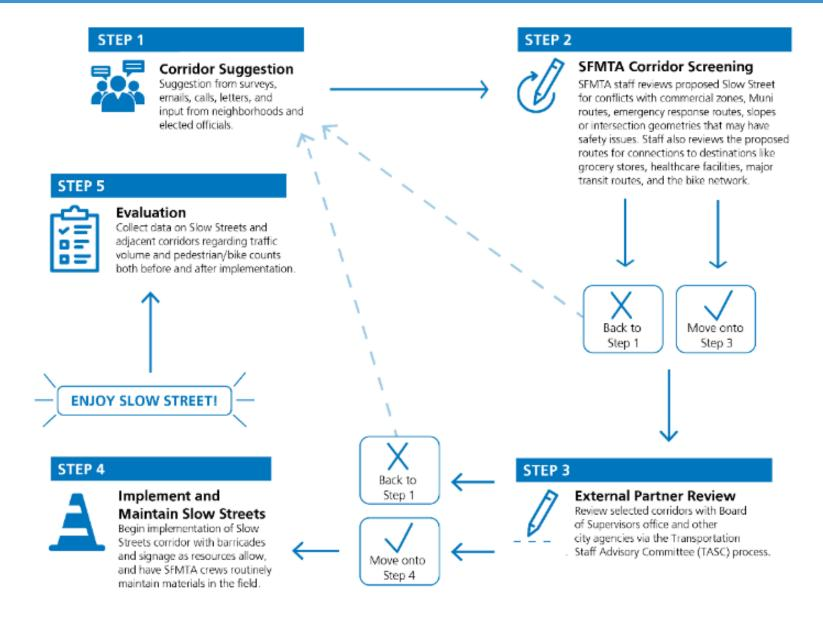
- Continue Towards Goal
- Design and Implement Quick-Build Projects while Communicating with the Public



SFMTA **Slow Streets & Protected Bike Lanes**

Matt Lasky, Bike Program Manager – Livable Streets matt.lasky@sfmta.com

Slow Streets Selection Process

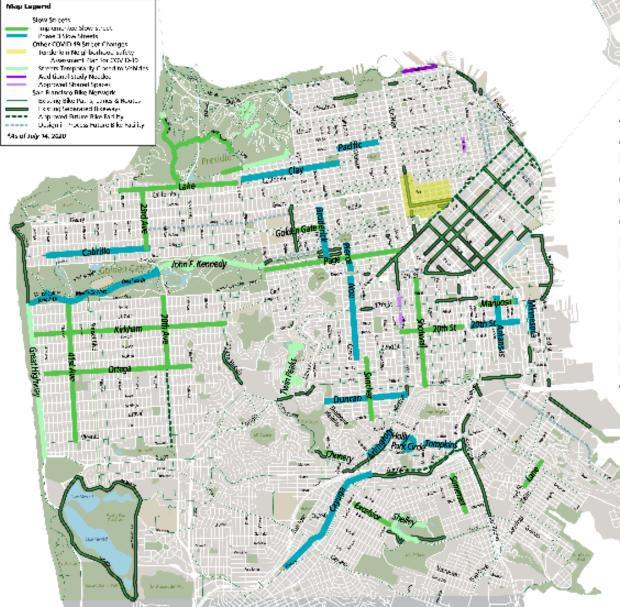


Evaluation Process

- Tracking performance and feedback on existing Slow Streets corridors
- Data evaluation process
 - Measured safety metrics:
 - Vehicle volume/speed
 - Bike & pedestrian volume
 - Traffic diversion on adjacent streets
 - Perception surveys:
 - Resident survey mailed to those living on Slow Streets
 - User survey available to those using a Slow Street

	Resident/ Supervisor Feedback	Pedestrian/ Bike Usage	Transportation Impacts or Issues	Outstanding Maintenance Needs
20th Avenue		\bigcirc		
20th Street	\bigcirc		\bigcirc	\bigcirc
23rd Avenue				
41st Avenue				
Chenery Street	\bigcirc			
Excelsior Avenue	•	\bigcirc		
Golden Gate Avenue	•			
Kirkham Street	\bigcirc			
Lake Street				
Lane Street		\bigcirc	\bigcirc	
Mariposa Street		\bigcirc	\bigcirc	\bigcirc
Ortega Street				
Page Street			\bigcirc	0
Sanchez Street				
Shotwell Street				0
Stockton Street	0	0	\bigcirc	
Somerset Street		\bigcirc		

Slow Streets Phase 3



20th Street between San Bruno and Pennsylvania Arkansas between 17th and 23rd St Arlington between Roanoke and Randall Broderick between O'Farrell and Page Cabrillo between 45th and 23rd Ave Cayuga between Naglee and Rousseau Clay between Arguello and Steiner Duncan between Diamond Heights and Tiffany Holly Park Circle (all) Mariposa between Texas and Mississippi Minnesota between Mariposa and 22nd St Noe between 23rd St and Duboce Pacific between Steiner and Gough Pierce between Hayes and Duboce Tompkins between Andover and Peralta