

To Ocean Beach

Remove 4 Parking Spaces and Relocate 2 ADA Parking Spaces

Relocate Bus Stop

Park Presidio

Park Presidio



P Remove 4 Parking Spaces and Relocate 2 ADA Parking Spaces

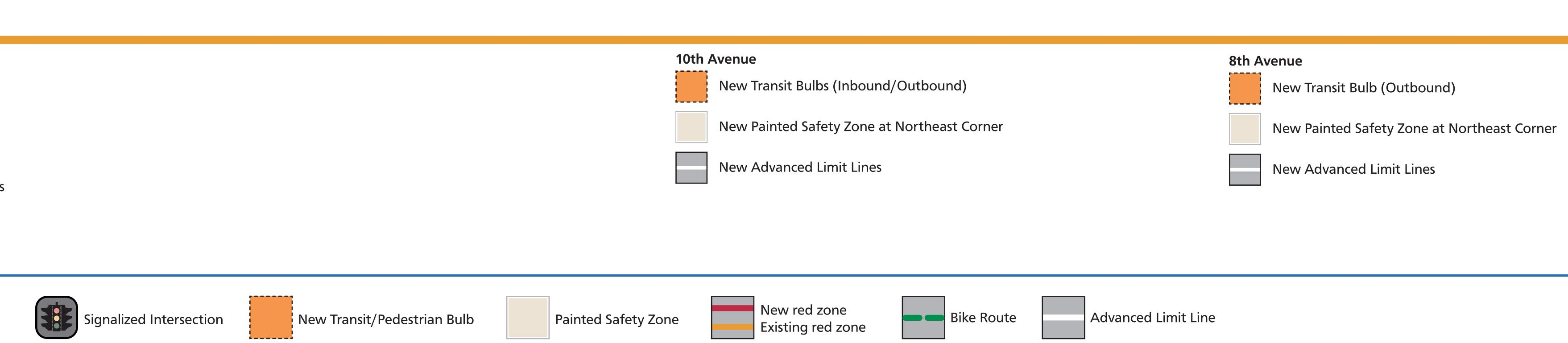
olleupta of oibiserd Arguello



SFMTA.com/FultonSafety









(punoq1nO/punoqul) sdlu8 neirtsəb99\tiznerT w9N 📔

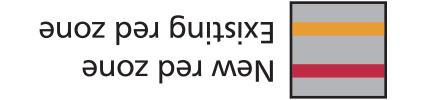
(Inbound/Outbound)

New Advanced Limit Lines


Remove 2 Parking Spaces and 3 Motorcycle Parking Spaces and Relocate 2 ADA Parking Spaces

sənid timid bəznevbA wəN

Remove 2 Parking Spaces and 3 Motorcycle Parking Spaces and 3 Motorcycle Parking Spaces



Park Presidio to Arguello





New Advanced Limit Lines

nwofnwod oT---->

ojjanb.

(bnuodtuO) dlu8 tisnerT w9N

sənil timil bəznevbA wəN



ytəta2notlu7\mo2.ATM72

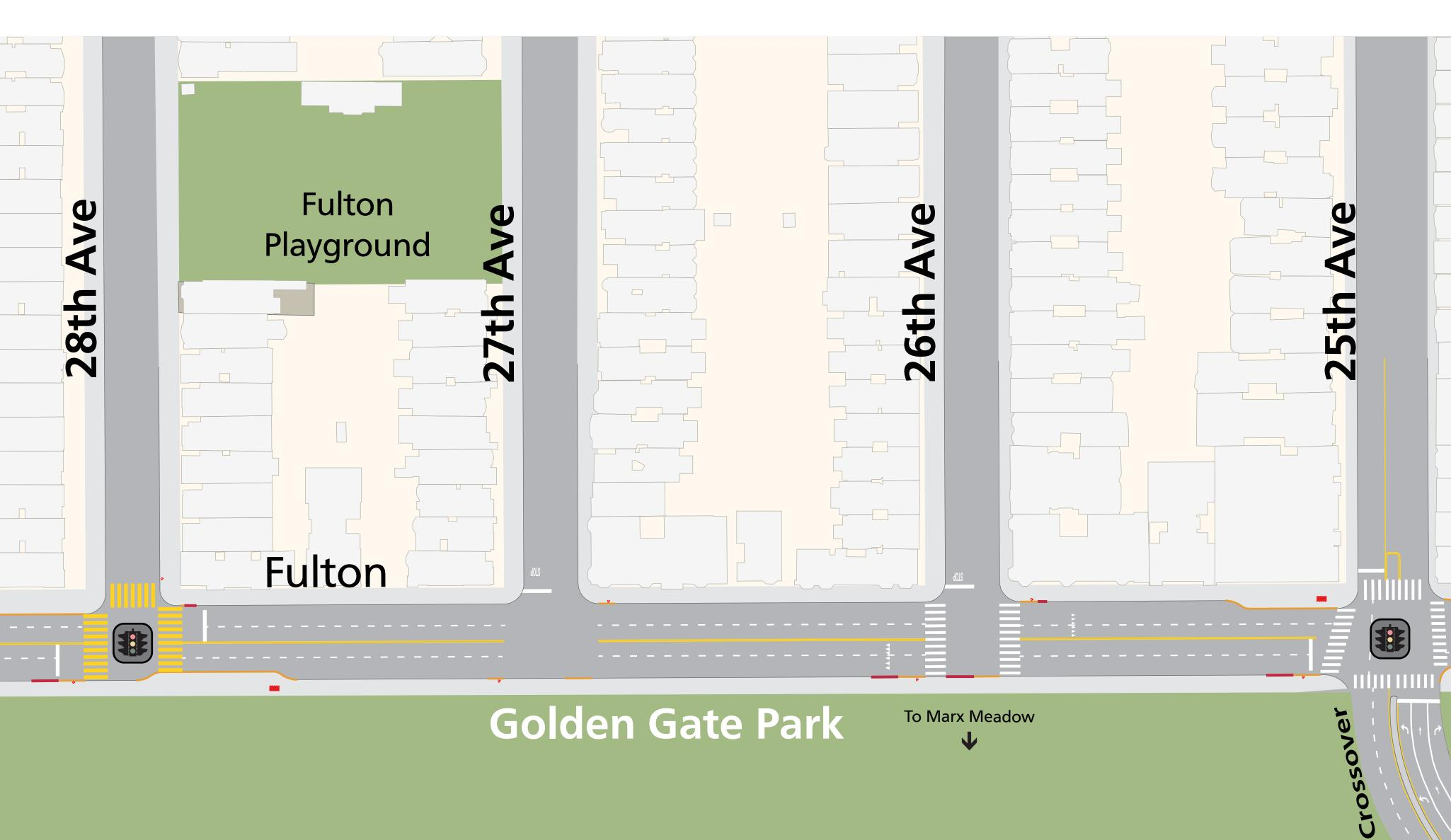


Signalized Intersection

Alua neit/Pedestrian Bulb Painted Safety Zone

Sunsy Avenue to 18th Avenue

To Ocean Beach ——



To Ocean Beach

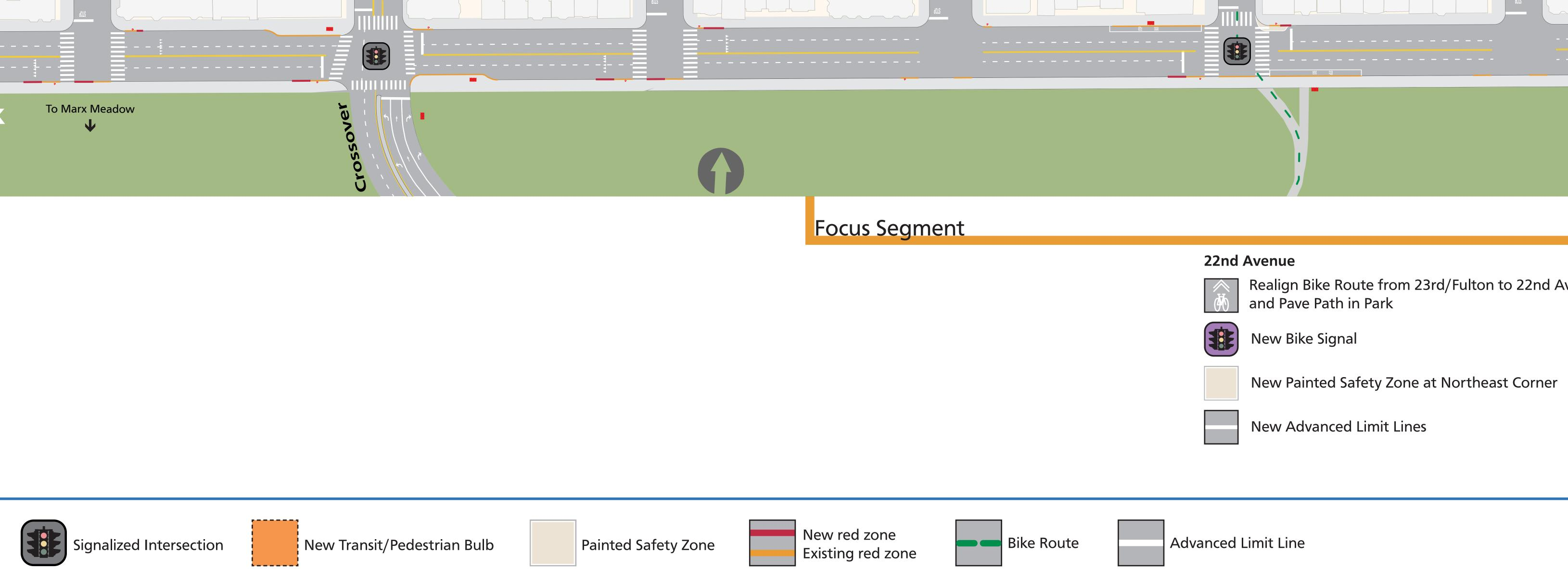




SFMTA.com/FultonSafety







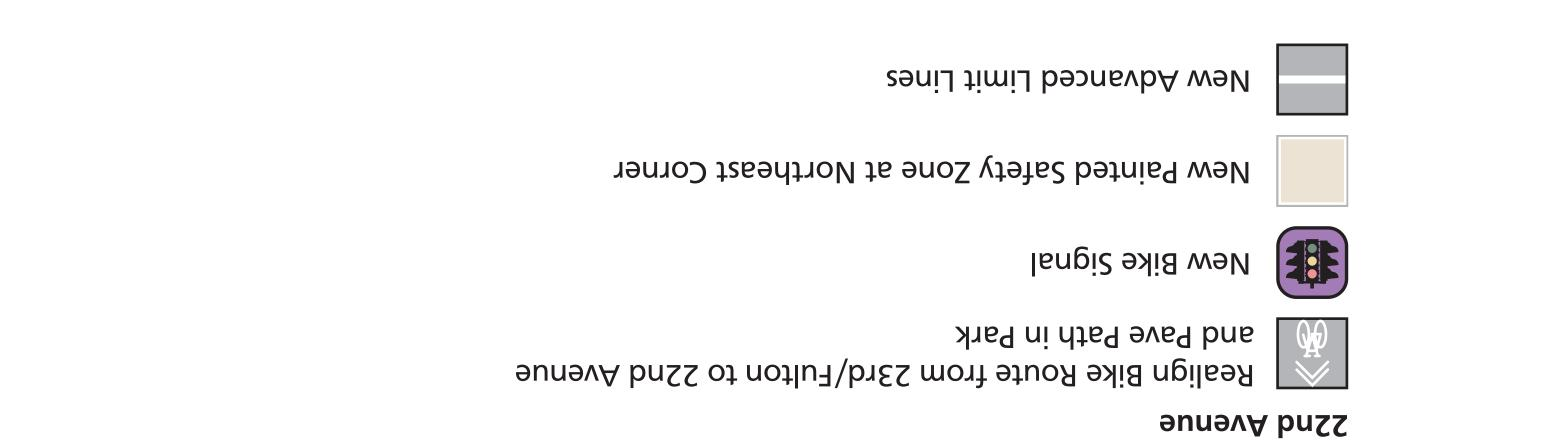
Ð

σ

 \mathbf{M}

 \sim

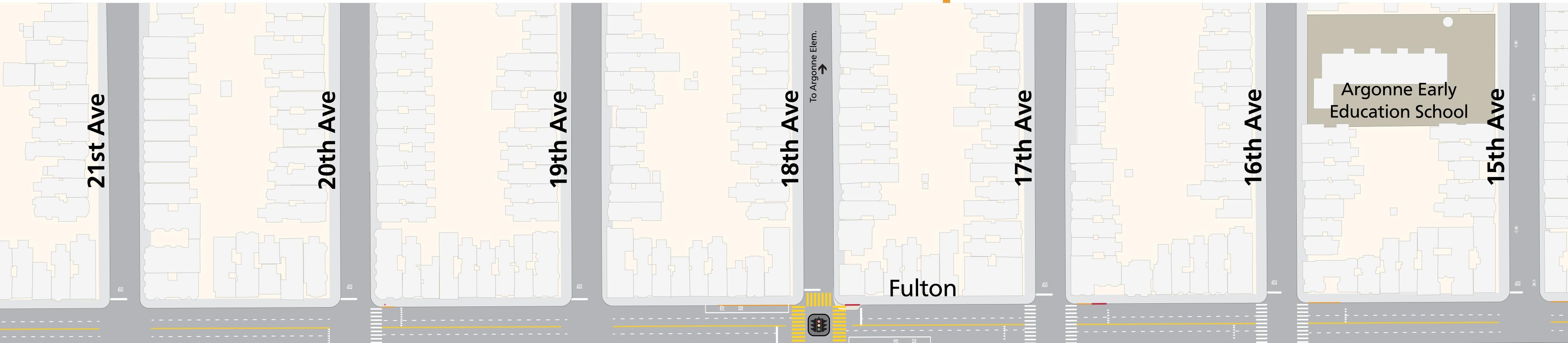
N



22

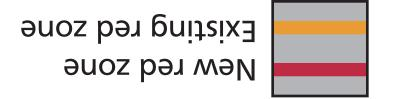
Realign Bike Route from 23rd/Fulton to 22nd Avenue

Golden Gate Park



New Painted Safety Zone at Northeast Corner

sənil timil bəznevbA wəN






ənid timid bəənsvbA

23rd Avenue to 18th Avenue

18th Avenue




New Painted Safety Zone at Northeast Corner

New Advanced Limit Lines



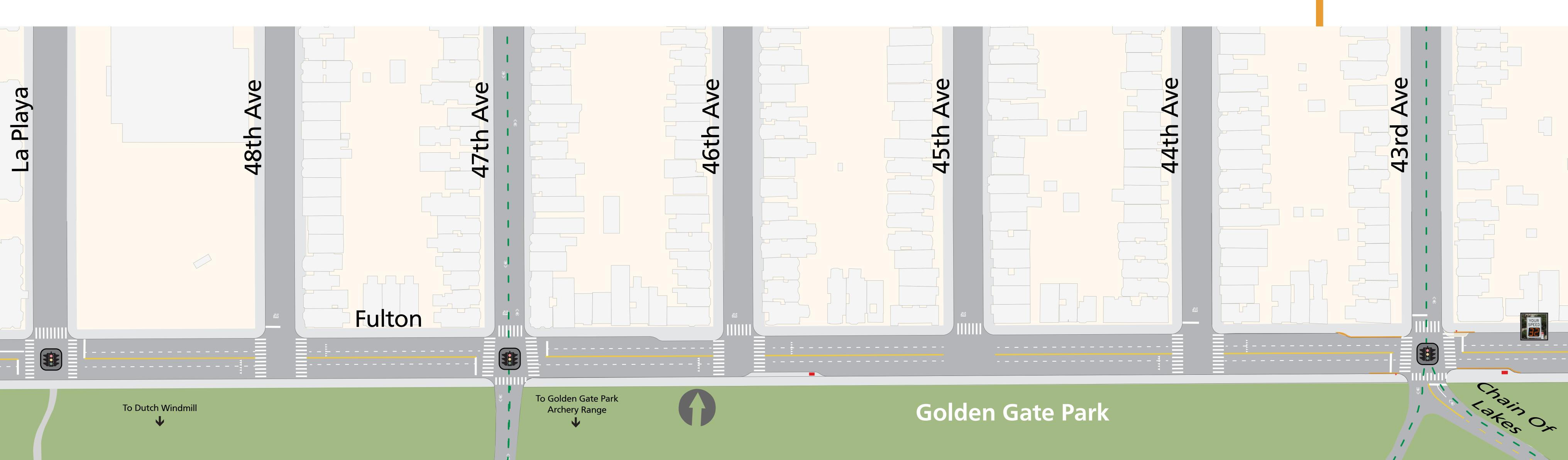






900 Avenue to 36th Avenue

To Ocean Beach —



To Ocean Beach





SFMTA.com/FultonSafety



Signalized Intersection New Transit/Pedestrian Bulb Painted Safety Zone Existing red zone Existing red zone Bike Route Advanced Limit Line





Focus Segment

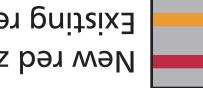


(aw Speed Radar Sign between 42nd and 43rd (WB)



43rd Avenue

New Painted Safety Zone at Northeast Corner



Existing red zone anoz bər wəN



ənnəvA dt04

New Painted Safety Zone at Northeast Corner

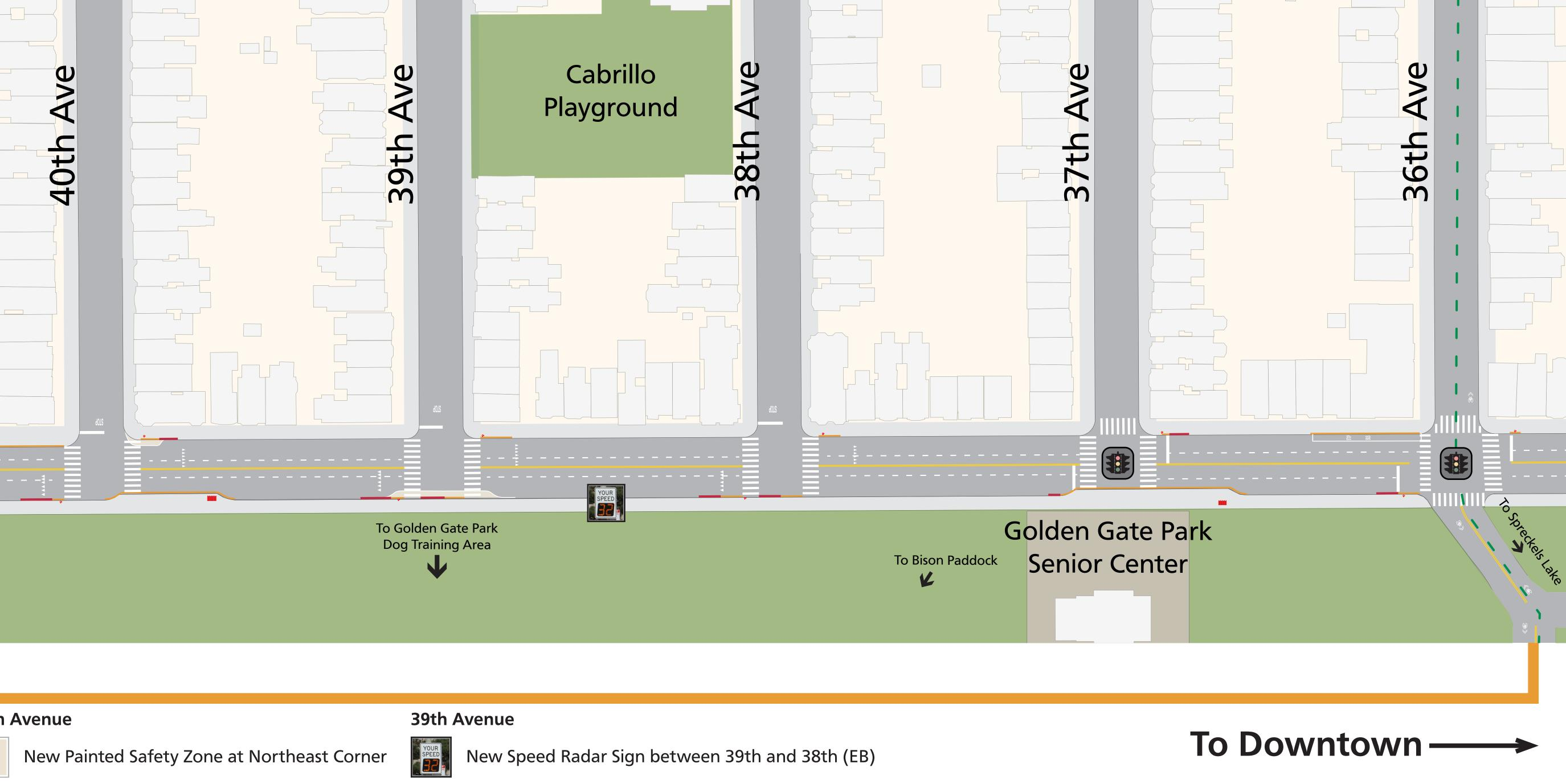
_____ 9th -<mark>t</mark> **G** 4 $-\mathbf{m}$ _____ _____ Fulton

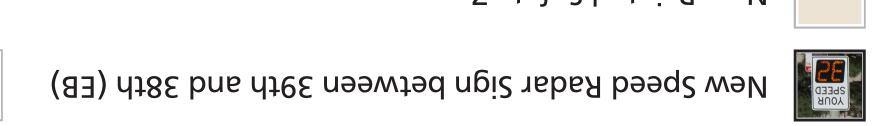
40th Avenue

New Speed Radar Sign between 42nd and 43rd (WB)

New Painted Safety Zone at Northeast Corner

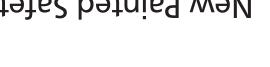
43rd Avenue to 36th Avenue

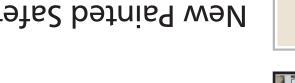


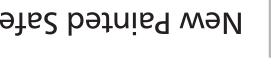


ənnəvA d†eɛ

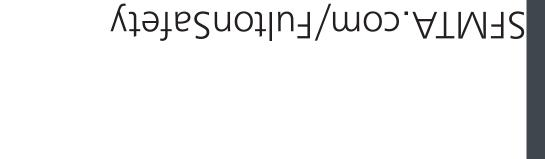
New Painted Safety Zone











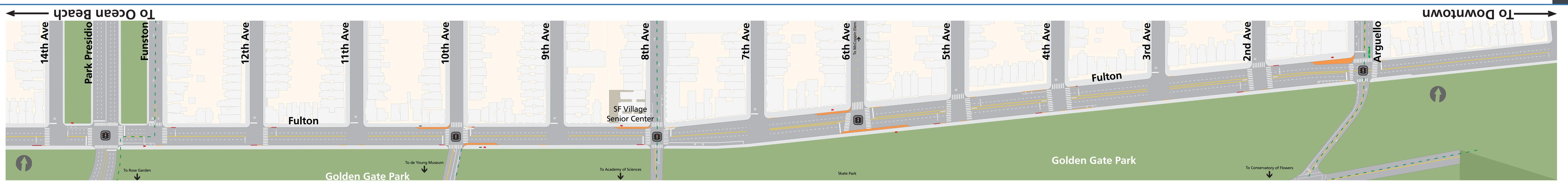
ATMRS MO

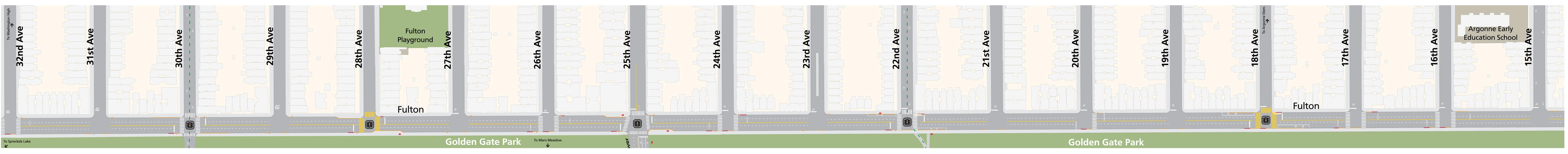
nwofnwod oT----->

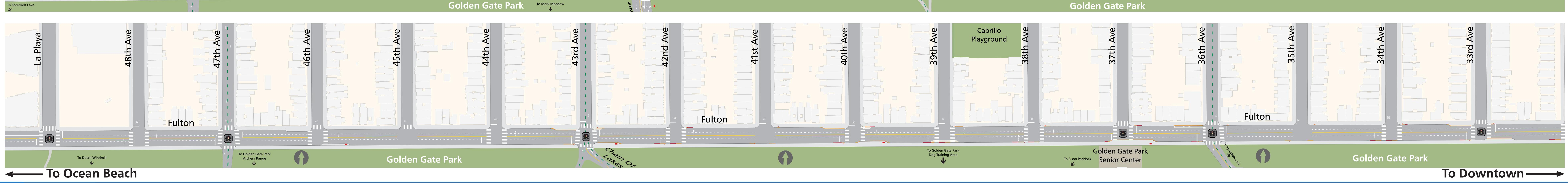
եօշսs Տegment

Signalized Intersection

Weivnevo gnithgilved







SFNTA SFMTA.com/FultonSafety





Signalized Intersection New Transit/Pedestrian Bulb Painted Safety Zone Existing red zone Bike Route Advanced Limit Line



Paristing red zone Banda Banda

Bike Route

Daylighting Overview



noitoersection

