





Introduction

SF Municipal Transportation Agency

Javad Mirabdal, Project Manager

contact: Javad.Mirabdal@sfmta.com (415)-701-4421

SF Department of Public Works

Martha Ketterer, John Dennis, Fiona Cundy

SF Planning Department

Nick Perry and Adam Varat

Thanks to the SF Day School for allowing us to use their space for the community workshop.

Also, thanks to Elizabeth Macdonald's DCRP Studio at UC Berkeley for their Masonic Avenue analysis information, some of which we've used in the presentation tonight.





Agenda

45 minutes

 Presentation on current policies, existing conditions and design ideas for Masonic Avenue

45 minutes

- Break out group session
 - Identify Masonic Ave priorities
 - -"Ideal cross section" activity

15 minutes

- Regroup and report back
- Next steps



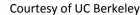


Project Area

Masonic Avenue from Fell Street to Geary Blvd.
















Project Goals

The primary goal of this project is to identify how Masonic Avenue between Geary Blvd. and Fell St. can safely and efficiently accommodate the needs of all roadway users, including but not limited to pedestrians, bicyclists, motorists, and Muni.





Project Objectives

- Engage representatives of all constituencies within the community who would be impacted by changes to Masonic Avenue including, but not limited to, residents on Masonic Avenue, residents on sidestreets, merchants, school representatives, bicyclists, Muni passengers, and pedestrians.
- Improve transit operation.
- Improve pedestrian and non-motorized access to transit.
- Increase the safety of pedestrian crossings.
- Increase motorist compliance with traffic rules and regulations.
- Reduce the number of vehicular collisions, especially those involving pedestrians and bicyclists.
- Support neighborhood vitality by creating a more inviting and accommodating public realm.



Policy Overview

- Better Streets Plan
- Bicycle Plan
- Transit Effectiveness Program (TEP)
- Stormwater Design Guidelines
- Recreation and Open Space Element (ROSE)





San Francisco Streetscape Projects







San Francisco Streetscape Projects



Polk Street



San Bruno Ave



Van Ness Avenue



Broadway Street





San Francisco Streetscape Projects

Leland Avenue





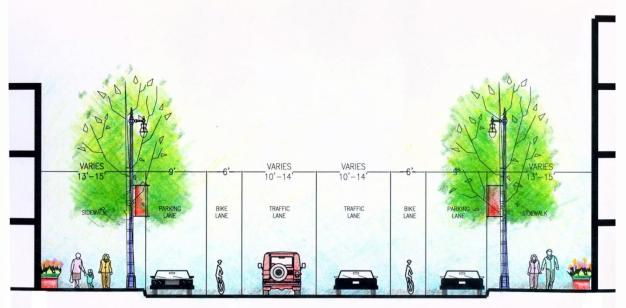







San Francisco Streetscape Projects

Valencia Street











San Francisco Streetscape Projects

Divisadero Street





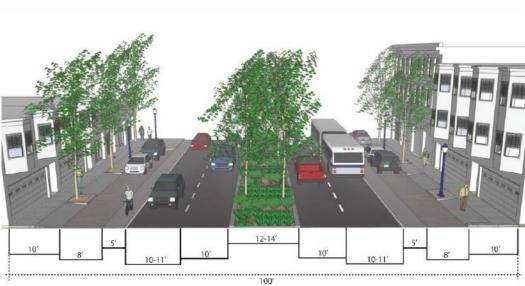






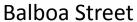
San Francisco Streetscape Projects

Design phase



Cesar Chavez Street







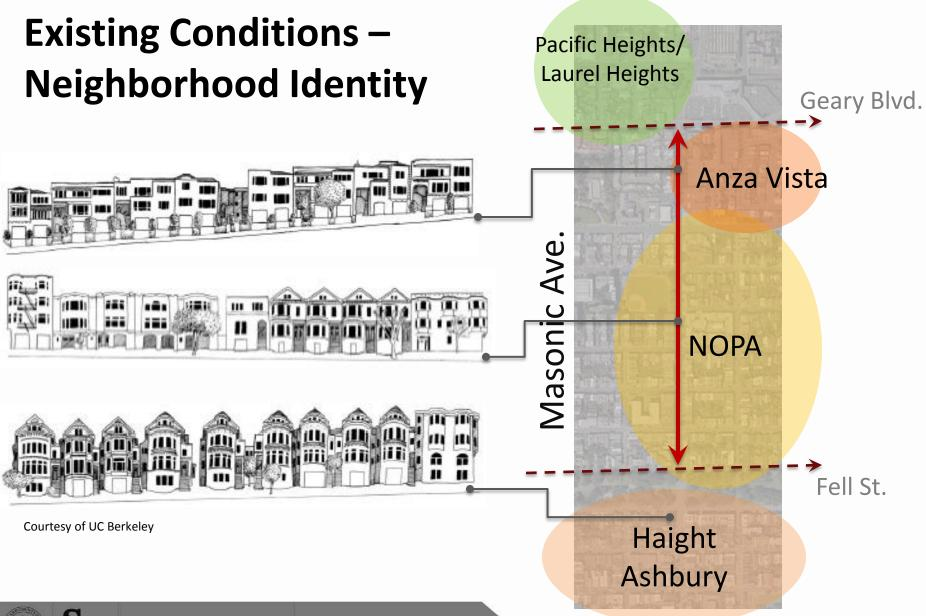








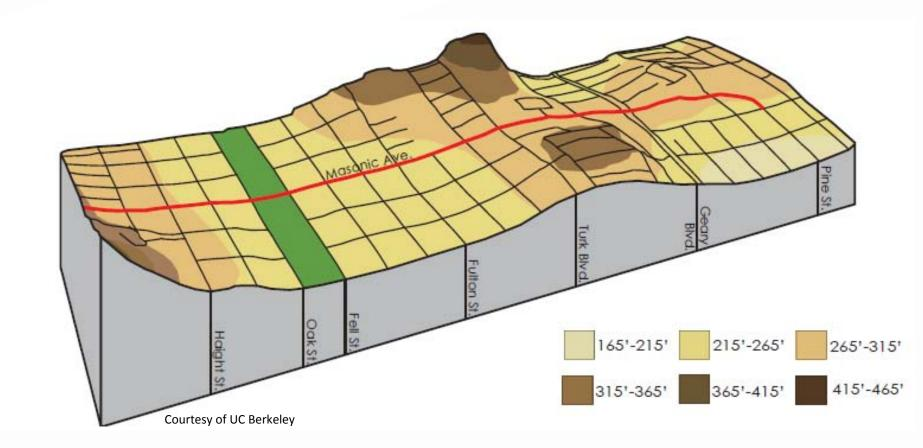
Community Workshop 1







Existing Conditions – Topography







Existing Conditions - Schools

1. University of San Francisco



2. City College John Adams Campus



3. Whitney Young Child Dev. Center



4. Wallenberg High School

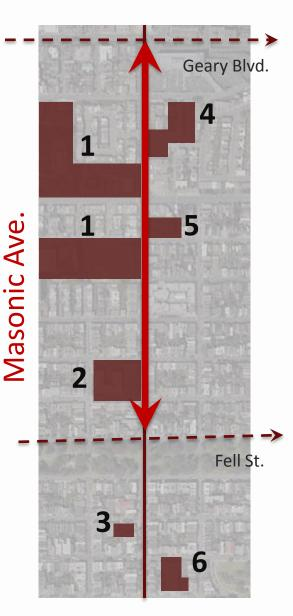


5. SF Day School



6. Chinese Immersion School at De Avila



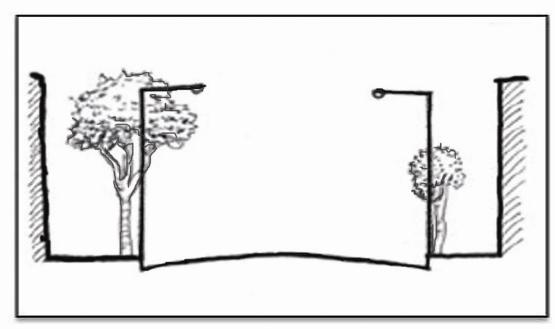








Existing Conditions - Lighting



Existing informal lighting section









Existing Conditions - Trees



Ginkgo biloba Maidenhair



Fraxinus uhdei Modesto Ash





Acacia melanoxylon
Blackwood Acacia



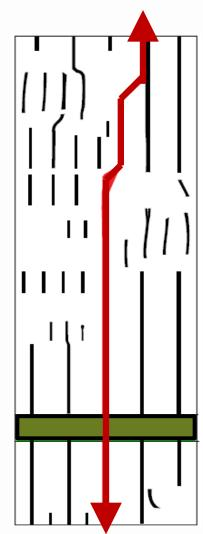


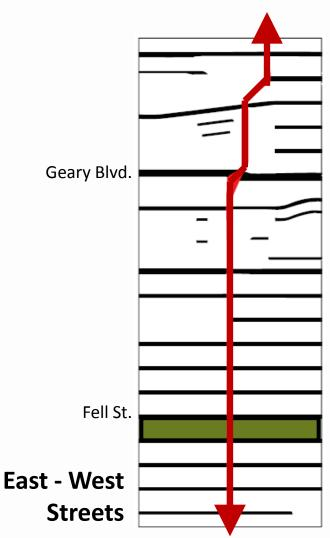




Existing Conditions - Street Networks

Masonic Ave is the only through street running North/South between Park Presidio and Divisadero Streets.





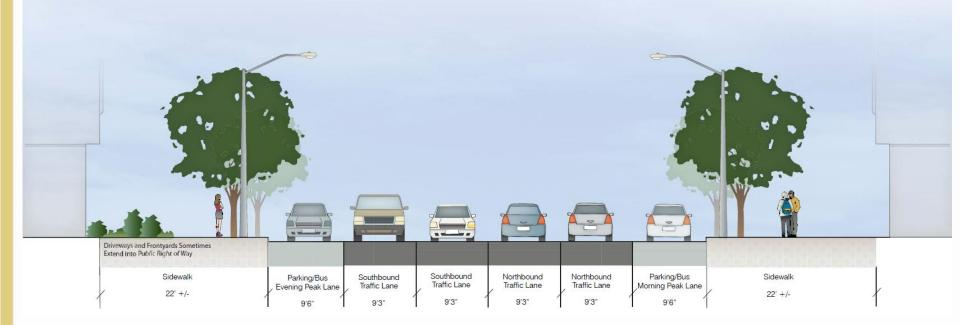
North – South Streets



Existing Conditions - "Typical" Roadway Section

Masonic Ave between Ewing and Fulton

- · Property line to property line width is 100 ft
- Sidewalk width ranges from 9 ft (Hayes to Fell) to 22 ft (Ewing to Fulton)
- Generally, two traffic lanes in each direction off-peak
- AM tow-away lane on east side (northbound), PM tow-away lane on west side (southbound)
- · Approx.68 parking spaces on west side and 88 parking spaces on east side

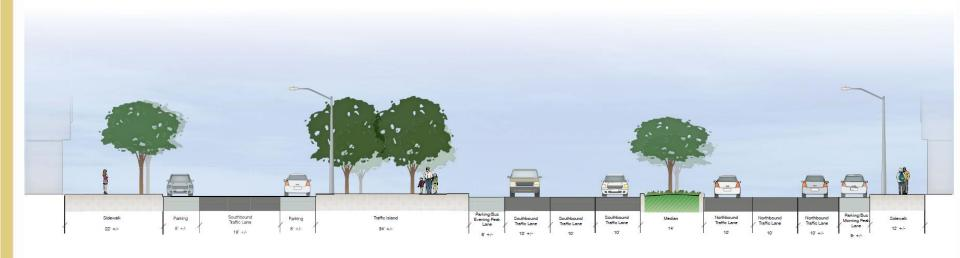






Existing Conditions – Roadway Section

Masonic Ave at Geary

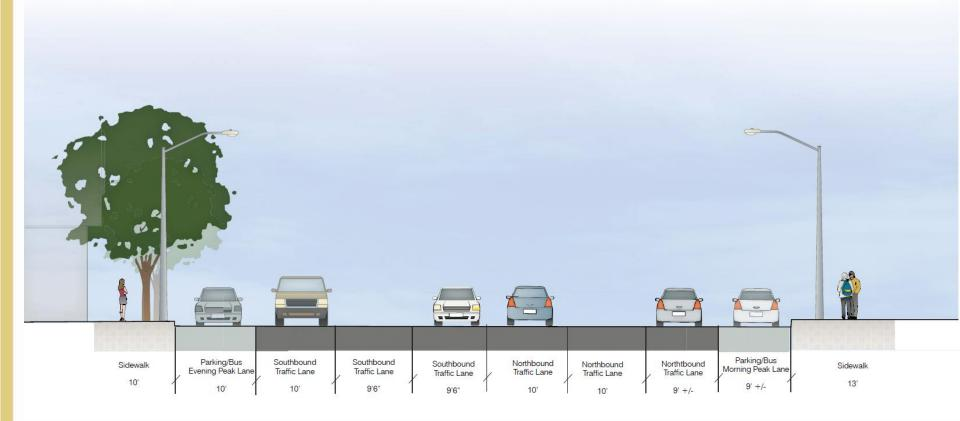






Existing Conditions – Roadway Section

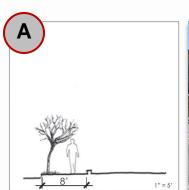
Masonic Ave between Hayes and Fell






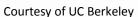


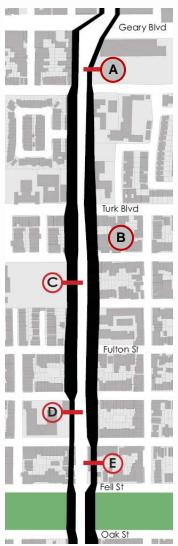
Existing Conditions – Sidewalk Sections

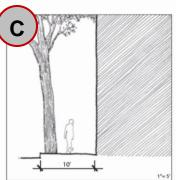




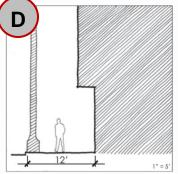




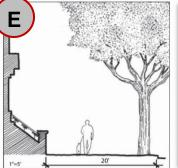






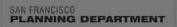












Existing Conditions – Traffic Volume

Northbound at Fulton

Start	Week
Time	Average
12:00 AM	88 📙
01:00	51]
02:00	44 🛚
03:00	52 🎚
04:00	73 🛮
05:00	212
06:00	495
07:00	1302
08:00	1650
09:00	1202
10:00	928
11:00	851
12:00 PM	841
01:00	862
02:00	992
03:00	1418
04:00	1223
05:00	947
06:00	830
07:00	613
08:00	483
09:00	373
10:00	289 ☐ Date Start: 20-May-10
11:00	170 Date End: 26-May-10
Total	15989

Southbound at Fulton

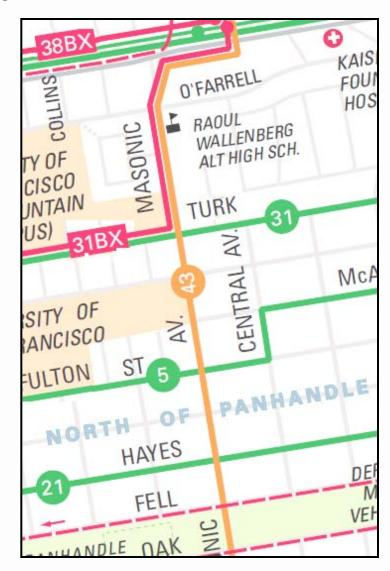
Start	Week
Time	Average
12:00 AM	342
01:00	239
02:00	193 🔲
03:00	84
04:00	52 🏻
05:00	90 🗌
06:00	188
07:00	438
08:00	642
09:00	693
10:00	832
11:00	889
12:00 PM	975
01:00	960
02:00	931
03:00	1254
04:00	1294
05:00	1400
06:00	1194
07:00	955
08:00	766
09:00	704
10:00	594 Date Start: 19-May-10
11:00	467 Date End: 26-May-10
Total	16176



Existing Conditions – Transit Operation and Amenities

- Bus Route 43 Masonic (9, 12, 10, 20 minutes)
 - Total daily ridership 12,765
 - Daily ridership between Geary and Fell 1,461
- Bus Route 31BX (9, -, 11, minutes)
- 10 Bus Stops
- 5 stops are equipped with shelters and next bus
- Bus routes 38 & 38L Geary, 31 Turk, 5 Fulton, 21 Hayes and GGT cross Masonic.









Existing Conditions – Bicycle Volumes and Amenities

- Bicycle route along Masonic between Fell and Geary, McAllister and Market Streets
- Bicycle lanes on Turk St. and Golden Gate Ave.

Bicycle volume (PM peak hour):

Golden Gate and Masonic Ave: 31

Fell St and Masonic Ave: 294





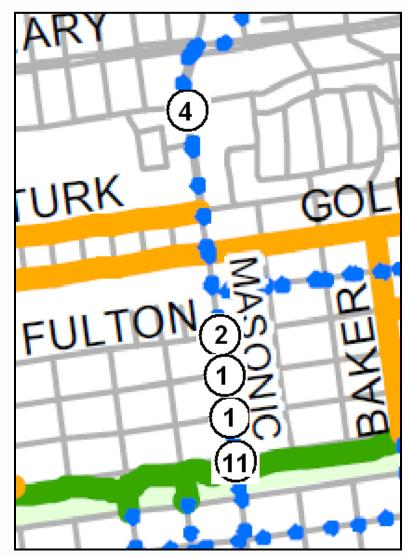




Existing Conditions – Bicycle Collisions

2004-2009 Top 10 Collision Locations

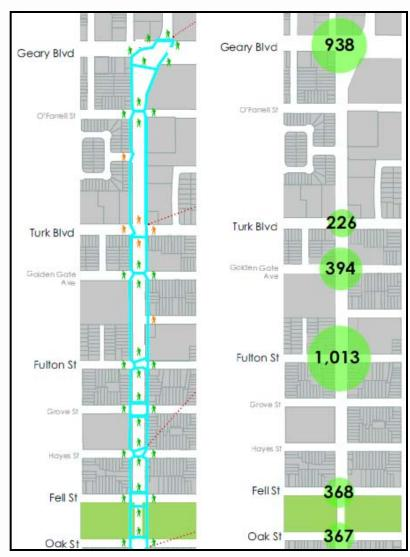
Rank	Intersection	Total Collisions
1	Masonic Avenue at Fell Street	11
2	Masonic Avenue at Ofarrell Stree	et 4
3	Masonic Avenue at Haight Street	3
4	Masonic Avenue at Fulton Street	2
5	Oak Street at Masonic Avenue	2
6	Page Street at Masonic Avenue	2
7	Masonic Avenue at Grove Street	1
8	Masonic Avenue at Hayes Street	1
9	Pine Street at Presidio Avenue	1
10	Turk Boulevard at Masonic Aven	ue 1





Existing Conditions – Pedestrian Volumes and Amenities

- Eight four-way intersections are equipped with pedestrian signals except Turk Blvd.
- Two T intersections (McAllister and Ewing are not signalized.
- Fulton, Hayes and Golden Gate are equipped with countdown signals.
- O'Farrell, Turk and Golden Gate are marked with ladder/yellow crosswalks.
- Majority of corners are equipped with curb ramps.
- 5-7 PM counts 2008



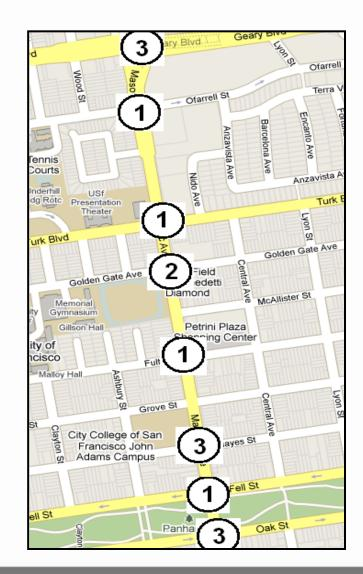




Existing Conditions – Pedestrian Injury

2004-2009 Top 10 Collision Locations

Rank	Intersection	Total	Collisions
1	Masonic Avenue at Geary Bouleva	ard	3
2	Masonic Avenue at Hayes Street		3
3	Oak Street at Masonic Avenue		3
4	Masonic Avenue at Golden Gate A	Avenue	2
5	Masonic Avenue at Haight Street		2
6	Masonic Avenue at Ofarrell Street	:	1
7	Masonic Avenue at Fell Street		1
8	Page Street at Masonic Avenue		1
9	Turk Boulevard at Masonic Avenu	ie	1
10	Waller Street at Masonic Avenue		1





Existing Conditions – Intersection Collision Summary

2004-2009 Top 10 Collision Locations

Rank	Intersection	<u>Total</u> <u>Collisions</u>
1	Masonic Avenue at Ofarrell Street	19
2	Masonic Avenue at Fell Street	19
3	Masonic Avenue at Hayes Street	15
4	Masonic Avenue at Fulton Street	14
5	Oak Street at Masonic Avenue	14
6	Turk Boulevard at Masonic Avenue	11
7	Masonic Avenue at Grove Street	8
8	Masonic Avenue at Haight Street	7
9	Masonic Avenue at Golden Gate Avenue	6
10	Mcallister Street at Masonic Avenue	5










Road Diet









Transit Improvement

Transit Only/ Transit and Bike Only Lane







Bicycle Facilities



1. Typical bike lane



3. Bike lane raised 1" from roadway



2. Painted bike lane



4. Bike lane raised onto sidewalk





Bicycle Facilities





5. Contra flow bike lanes







Sidewalk Planters









Bulbouts and Bus Bulbs










Greening of Driveways and Front Yards











Street Medians



Divisadero Street









Tree Planting

The Value of Planting and Protecting Urban Trees

A mature tree in an urban provides up to \$162,000 in ecosystem services*:

- Trees absorb carbon dioxide (Up to 25 pounds of CO2 per year)
- Trees produce oxygen
- Trees reduce up to 60% of particulate pollution in the air
- Trees provide erosion control and act as flood control agents
- Trees provide habitat for birds and beneficial insects

People are more likely to shop on streets that are planted with trees*

Clean and green settings experience less petty crimes such as vandalism, graffiti and litter**

Trees act as traffic calming agents (drivers perceive the street as narrower)*

*Michael Kinsley - Rocky Mountain Institute, Denver CO

**New Kensington Study-The Wharton School














Existing Conditions: Roadway Section

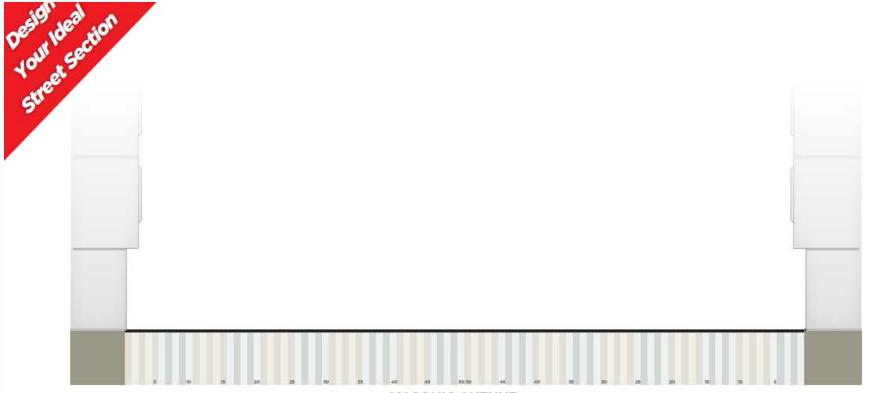








Break Out Group Session



MASONIC AVENUE 100 ft. Right of Way - Each Rectangle = 1 ft.

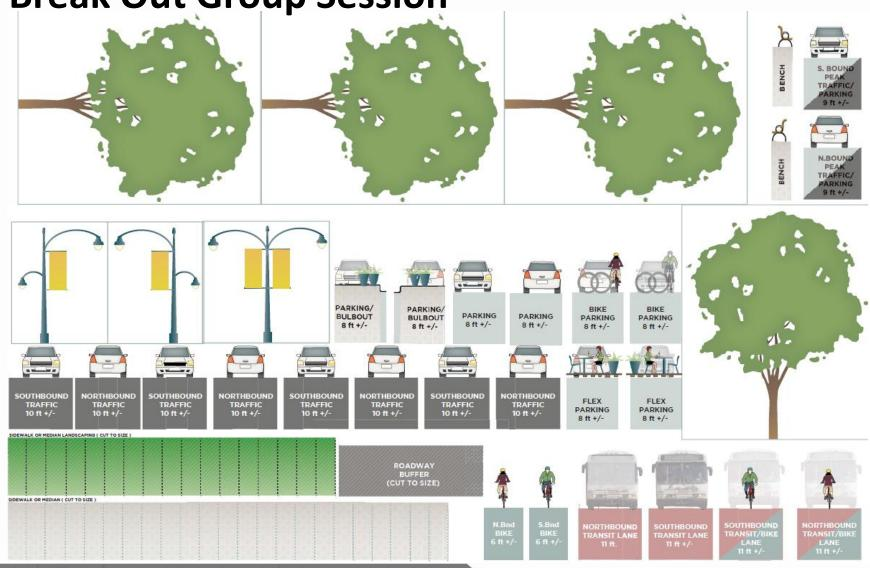
WHAT ARE THE TOP THREE PRIORITIES YOUR DESIGN REFLECTS?	OTHER COMMENTS:







Break Out Group Session







Break Out Group Session

"Typical" Roadway Section - Masonic between Ewing to Fulton

