

Area A

North Beach Russian Hill Telegraph Hill

Established in 1977

Primary parking generators:

- Financial District
- Commercial businesses
- Visitor attractions

Spatial

- 5,760 permitted parking spaces
- 27.6 miles of blockface frontage
- 0.69 square miles

Demographics

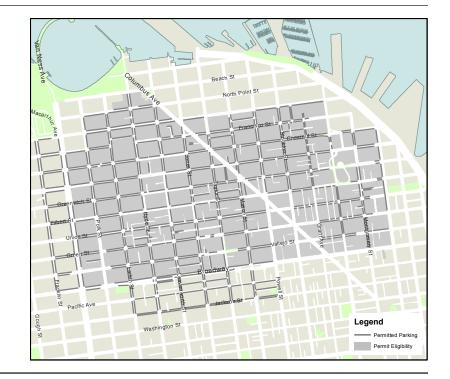
- Population: 28,600
- Households: 15,200
- Density: 41,300 ppl per sq mile

Employment

- Employment (Jobs): 13,400
- Employed Residents: 16,400

Other

- Transit lines: 14 (2 Express)
- Child care centers: 13

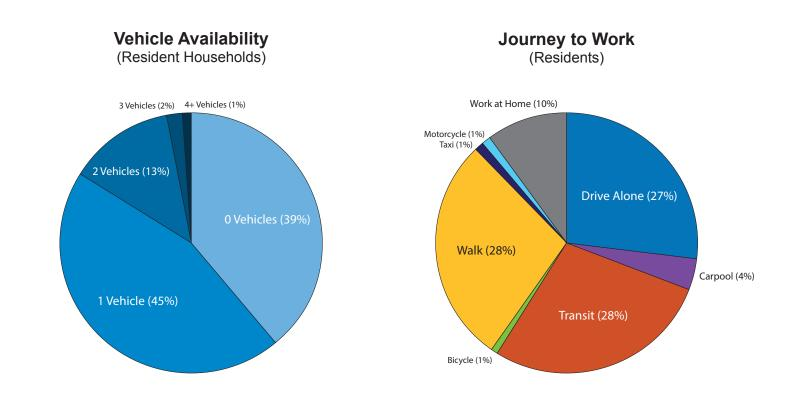


7,960	1,559
Annual Permits	Short-term Permits
Resident: 7,590 Business: 259 Commercial: 15 Med caregiver: 23 Child caregiver: 12 Student: 23 Teacher: 38 Fire Station: 0	1-Day: 635 2-Week: 375 4-Week: 179 6-Week: 51 8-Week: 319

Permits (FY 2013-14)

• Permit Saturation: 138% (permits / spaces)

- 15,800 residential overstay citations
- 2.7 citations per space



Occupancy Rates

	Time Period	Permitted blocks <i>Russian Hill</i>	Permitted blocks <i>Nob Hill</i>	Permitted blocks <i>Telegraph Hill</i>
	4:30am – 6am	92%	99%	91%
	10am – 12pm	92%	92%	90%
Weekdays	2pm – 4pm	88%	91%	90%
	7pm – 9pm	86%	98%	91%
Coturdov	2pm – 4pm	84%	93%	91%
Saturday	7pm – 9pm	88%	99%	93%
Prevailing Residential Permit Parking effective hours: Monday-Saturday, 8am-9pm				



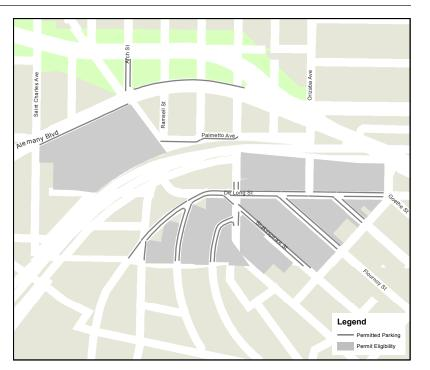
Area B

Ingleside Heights Ocean View

Established in 1977

Primary parking generator:

- Daly City BART



Spatial

- 420 permitted parking spaces
- 2.1 miles of blockface frontage
- 0.05 square miles

Demographics

- Population: 1,400
- Households: 300
- Density: 27,900 ppl per sq mile

Employment

- Employment (Jobs): 80
- Employed Residents: 830

Other

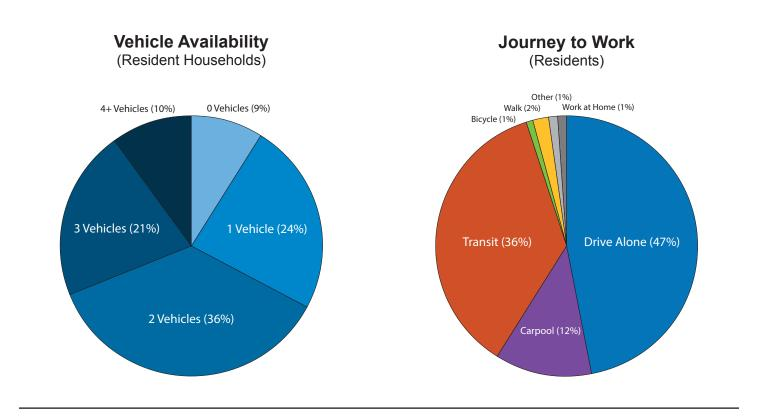
- Transit: 9 (3 Rapid, 1 Express), BART
- Child care centers: 0

10 Short-term Permits
1-Day: 5
2-Week: 4
4-Week: 0
6-Week: 0
8-Week: 1

Permits (FY 2013-14)

• Permit Saturation: 42% (permits / spaces)

- 480 residential overstay citations
- 1.1 citations per space





Area C

Chinatown Nob Hill

Established in 1982

Primary parking generators:

- Financial District
- Employees of area businesses
- Visitor attractions

Spatial

- 3,630 permitted parking spaces
- 16.2 miles of blockface frontage
- 0.50 square miles

Demographics

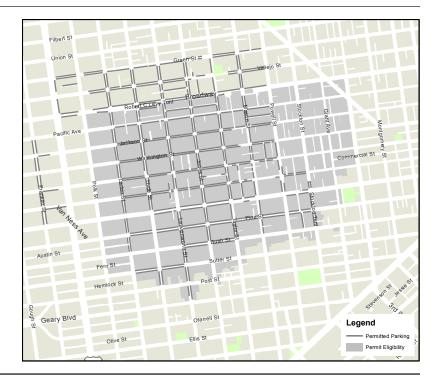
- Population: 37,000
- Households: 20,000
- Density: 74,000 ppl per sq mile

Employment

- Employment (Jobs): 29,400
- Employed Residents: 18,200

Other

- Transit lines: 22 (1 Rapid, 9 Express)
- Child care centers: 15

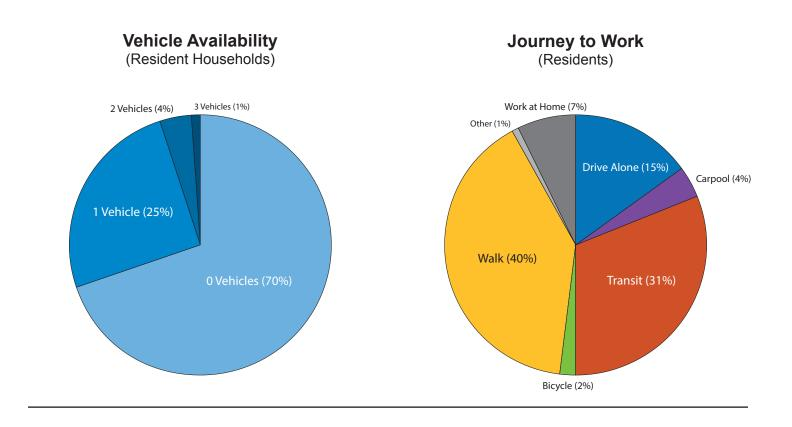


5,534	591
Annual Permits	Short-term Permits
Resident: 5,186 Business: 233 Commercial: 15 Med caregiver: 7 Child caregiver: 8 Student: 32 Teacher: 53 Fire Station: 0	1-Day: 227 2-Week: 146 4-Week: 99 6-Week: 24 8-Week: 95

Permits (FY 2013-14)

• Permit Saturation: 152% (permits / spaces)

- 9,370 residential overstay citations
- 2.6 citations per space





Area D

Glen Park Sunnyside

Established in 1978

Primary parking generators:

- Glen Park BART
- City College of San Francisco
- Commericial businesses

Spatial

- 2,040 permitted parking spaces
- 11.9 miles of blockface frontage
- 0.33 square miles

Demographics

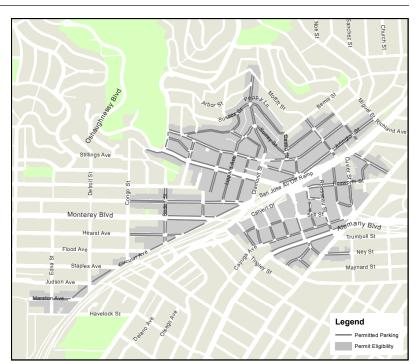
- Population: 5,100
- Households: 2,000
- Density: 15,500 ppl per sq mile

Employment

- Employment (Jobs): 2,700
- Employed Residents: 3,000

Other

- Transit: 11 (2 Rapid, 1 Express), BART
- Child care centers: 4

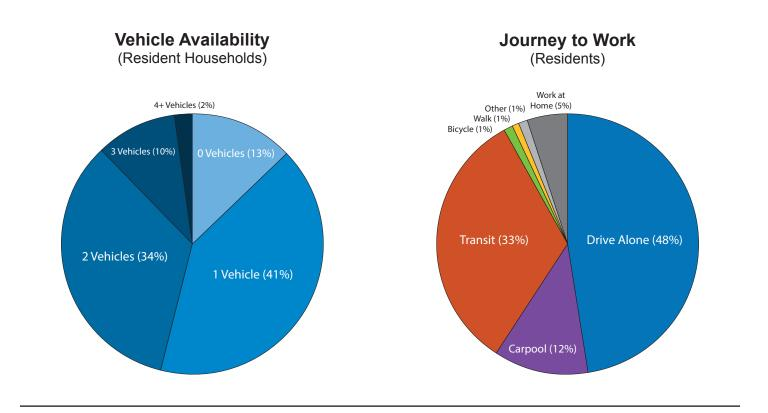


1,322	96
Annual Permits	Short-term Permits
Resident: 1,251 Business: 30 Commercial: 0 Med caregiver: 2 Child caregiver: 11 Student: 4 Teacher: 24 Fire Station: 0	1-Day: 44 2-Week: 24 4-Week: 8 6-Week: 8 8-Week: 12

Permits (FY 2013-14)

• Permit Saturation: 65% (permits / spaces)

- 2,160 residential overstay citations
- 1.1 citations per space





Area E

Parkmerced

Established in 1979

Primary parking generators:

- San Francisco State University
- Stonestown
- Muni Metro (M Ocean View)

Spatial

- 2,230 permitted parking spaces
- 7.3 miles of blockface frontage
- 0.30 square miles

Demographics

- Population: 7,100
- Households: 3,000
- Density: 23,700 ppl per sq mile

Employment

- Employment (Jobs): 1,300
- Employed Residents: 4,400

Other

- Transit lines: 5 (2 Rapid)
- Child care centers: 2

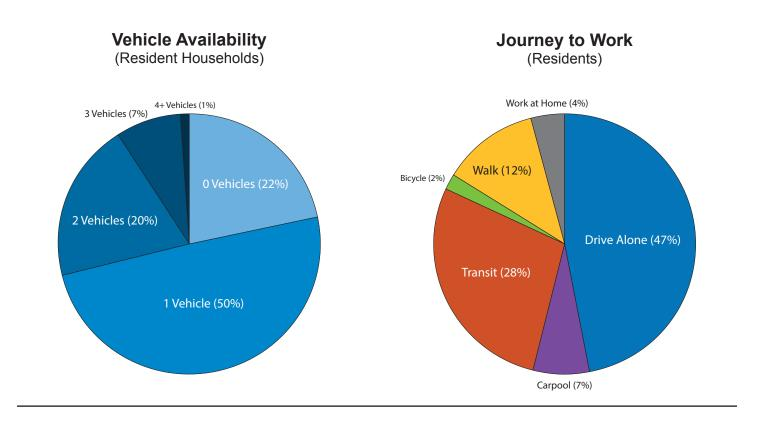


1,393	170
Annual Permits	Short-term Permits
Resident: 1,171 Business: 0 Commercial: 1 Med caregiver: 0 Child caregiver: 0 Student: 221 Teacher: 0 Fire Station: 0	1-Day: 57 2-Week: 49 4-Week: 18 6-Week: 6 8-Week: 40

Permits (FY 2013-14)

• Permit Saturation: 63% (permits / spaces)

- 5,410 residential overstay citations
- 2.4 citations per space





Municipal Transportation

Area F

Jordan Park Laurel Heights **Presidio Heights**

Established in 1979

Primary parking generators:

- Commercial businesses
- California Pacific Medical Center

Spatial

- 2,480 permitted parking spaces
- 13.7 miles of blockface frontage
- 0.32 square miles

Demographics

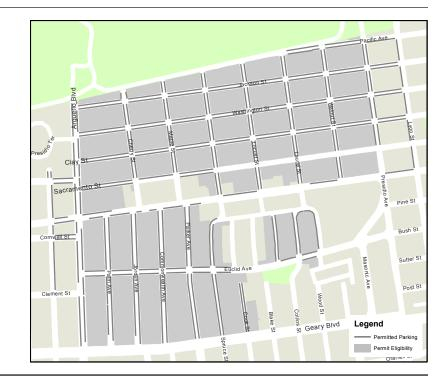
- Population: 6,200
- Households: 2,900
- Density: 19,100 ppl per sq mile

Employment

- Employment (Jobs): 5,100
- Employed Residents: 3,400

Other

- Transit lines: 8 (1 Rapid, 2 Express)
- Child care centers: 5

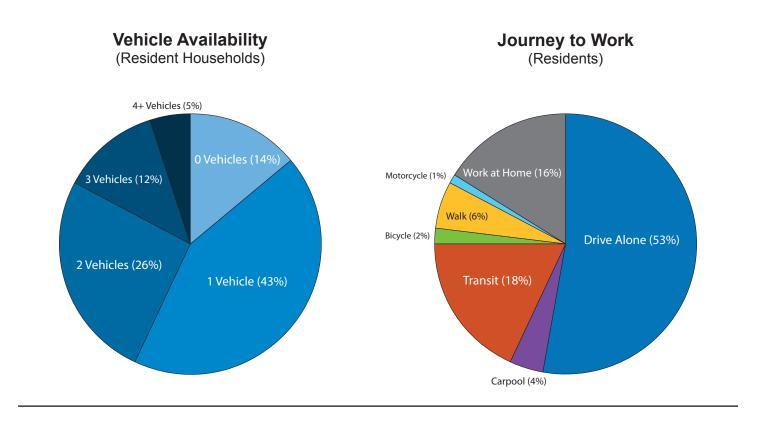


2,517	329
Annual Permits	Short-term Permits
Resident: 2,185 Business: 226 Commercial: 4 Med caregiver: 15 Child caregiver: 28 Student: 14 Teacher: 45 Fire Station: 0	1-Day: 189 2-Week: 43 4-Week: 33 6-Week: 7 8-Week: 57

Permits (FY 2013-14)

 Permit Saturation: 101% (permits / spaces)

- 6,870 residential overstay citations
- 2.8 citations per space





Area G

Pacific Heights

Established in 1979

Primary parking generators:

- Commercial businesses
- California Pacific Medical Center

Spatial

- 6,670 permitted parking spaces
- 35.9 miles of blockface frontage
- 0.88 square miles

Demographics

- Population: 27,600
- Households: 15,800
- Density: 31,500 ppl per sq mile

Employment

- Employment (Jobs): 21,400
- Employed Residents: 18,300

Other

- Transit lines: 12 (1 Rapid, 1 Express)
- Child care centers: 19

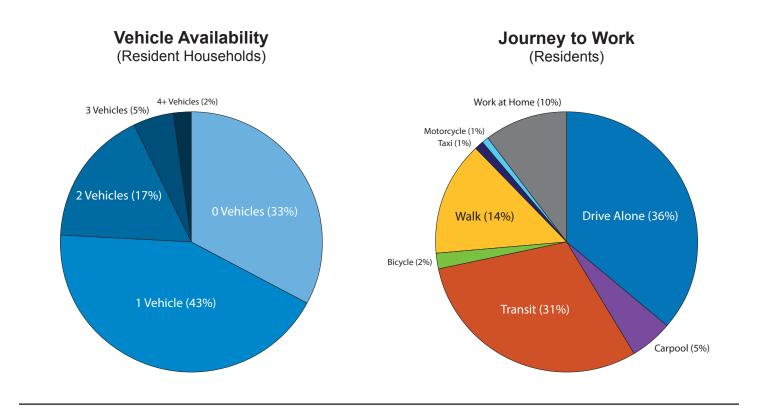


8,276	1,555
Annual Permits	Short-term Permits
Resident: 7,401 Business: 587 Commercial: 11 Med caregiver: 31 Child caregiver: 79 Student: 44 Teacher: 123 Fire Station: 0	1-Day: 692 2-Week: 301 4-Week: 217 6-Week: 45 8-Week: 300

Permits (FY 2013-14)

• Permit Saturation: 124% (permits / spaces)

- 12,600 residential overstay citations
- 1.9 citations per space





Area H

Ingleside Terraces Lakeside

Merced Heights

Established in 1979

Primary parking generators:

- San Francisco State University
- Stonestown
- Muni Metro (M Ocean View)

Spatial

- 2,560 permitted parking spaces
- 12.0 miles of blockface frontage
- 0.35 square miles

Demographics

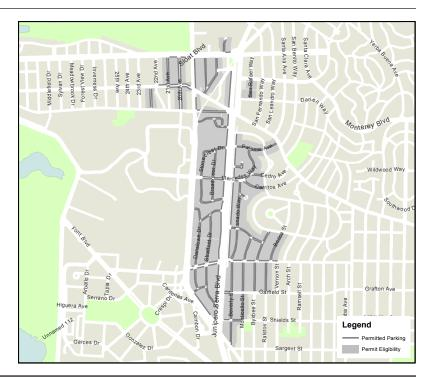
- Population: 3,900
- Households: 1,300
- Density: 11,000 ppl per sq mile

Employment

- Employment (Jobs): 1,900
- Employed Residents: 1,500

Other

- Transit lines: 8 (3 Rapid)
- Child care centers: 6

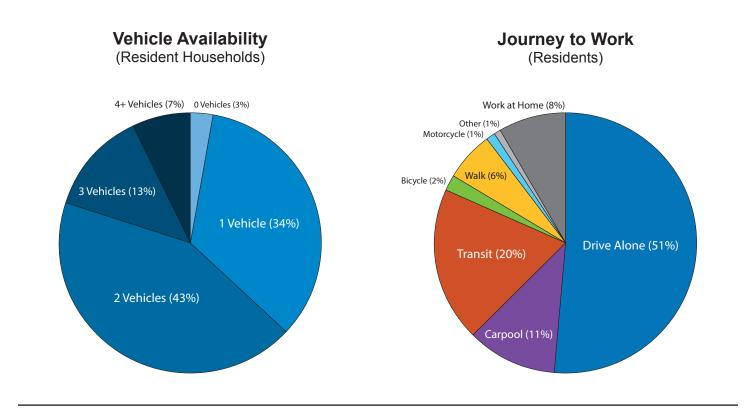


509 Annual Permits	13 Short-term Permits
Resident: 479	1-Day: 0
Business: 5	2-Week: 8
Commercial: 0	4-Week: 2
Med caregiver: 1	6-Week: 1
Child caregiver: 0	8-Week: 2
Student: 24	
Teacher: 0	
Fire Station: 0	

Permits (FY 2013-14)

• Permit Saturation: 20% (permits / spaces)

- 1,250 residential overstay citations
- 0.5 citations per space





Area I

The Mission

Established in 1979

Primary parking generators:

- Commercial businesses
- 16th St & 24th St BART

Spatial

- 1,790 permitted parking spaces
- 9.2 miles of blockface frontage
- 0.32 square miles

Demographics

- Population: 14,300
- Households: 5,400
- Density: 44,300 ppl per sq mile

Employment

- Employment (Jobs): 11,700
- Employed Residents: 7,600

Other

- Transit lines: 9 (1 Rapid), BART
- Child care centers: 9

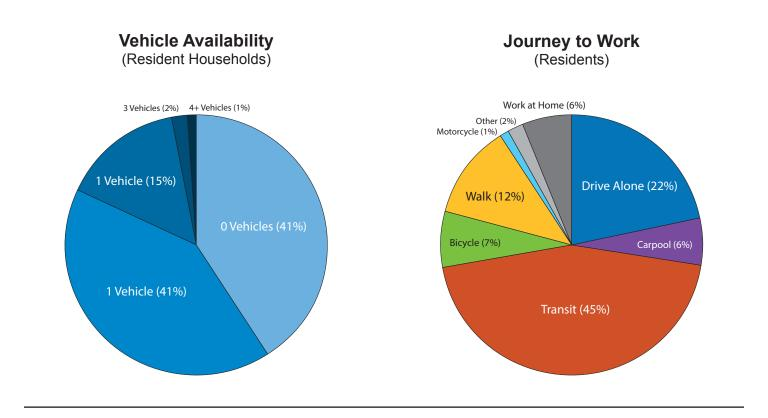


2,110	292
Annual Permits	Short-term Permits
Resident: 1,974 Business: 68 Commercial: 9 Med caregiver: 0 Child caregiver: 12 Student: 2 Teacher: 45 Fire Station: 0	1-Day: 152 2-Week: 58 4-Week: 32 6-Week: 6 8-Week: 44

Permits (FY 2013-14)

• Permit Saturation: 118% (permits / spaces)

- 9,430 residential overstay citations
- 5.3 citations per space





Area J

Cole Valley Haight Ashbury Inner Sunset

Established in 1979

Primary parking generators:

- UCSF Parnassus Medical Center
- Muni Metro (N Judah)
- Commerical businesses

Spatial

- 3,990 permitted parking spaces
- 21.5 miles of blockface frontage
- 0.56 square miles

Demographics

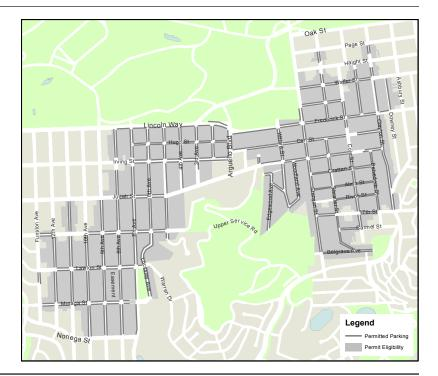
- Population: 16,700
- Households: 7,600
- Density: 29,900 ppl per sq mile

Employment

- Employment (Jobs): 10,000
- Employed Residents: 9,900

Other

- Transit lines: 9 (1 Rapid, 1 Express)
- Child care centers: 16

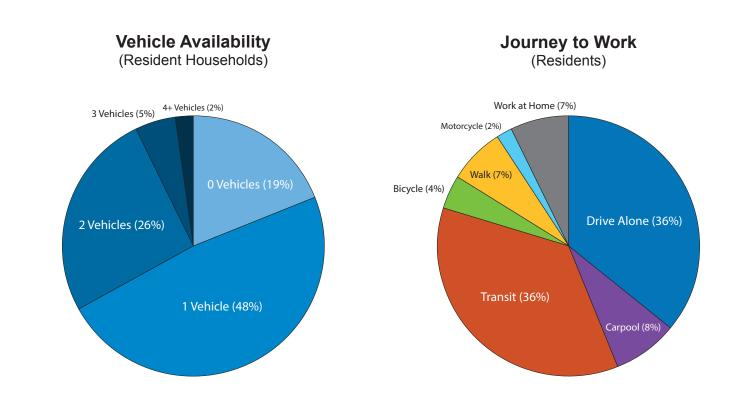


4,622	572
Annual Permits	Short-term Permits
Resident: 4,280 Business: 73 Commercial: 6 Med caregiver: 6 Child caregiver: 26 Student: 184 Teacher: 43 Fire Station: 4	1-Day: 248 2-Week: 121 4-Week: 88 6-Week: 25 8-Week: 90

Permits (FY 2013-14)

• Permit Saturation: 116% (permits / spaces)

- 7,290 residential overstay citations
- 1.8 citations per space



Occupancy Rates

	Time Period	Permitted blocks Inner Sunset	Unpermitted blocks Inner Sunset
Weekdays	4:30am – 6am	86%	84%
	10am – 12pm	80%	90%
	2pm – 4pm	83%	88%
	7pm – 9pm	88%	87%
Prevailing Residential Permit Parking effective hours: Monday-Friday, 8am-6pm			



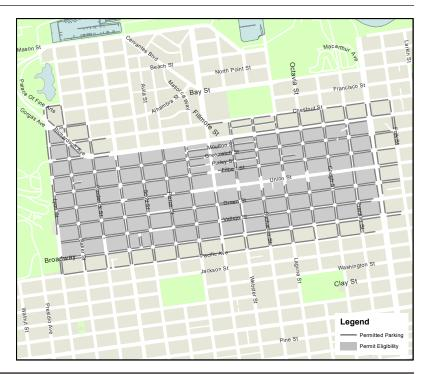
Area K

Cow Hollow Pacific Heights

Established in 1981

Primary parking generators:

- Commercial businesses



Spatial

- 4,690 permitted parking spaces
- 26.6 miles of blockface frontage
- 0.50 square miles

Demographics

- Population: 12,500
- Households: 7,200
- Density: 24,800 ppl per sq mile

Employment

- Employment (Jobs): 10,000
- Employed Residents: 8,800

Other

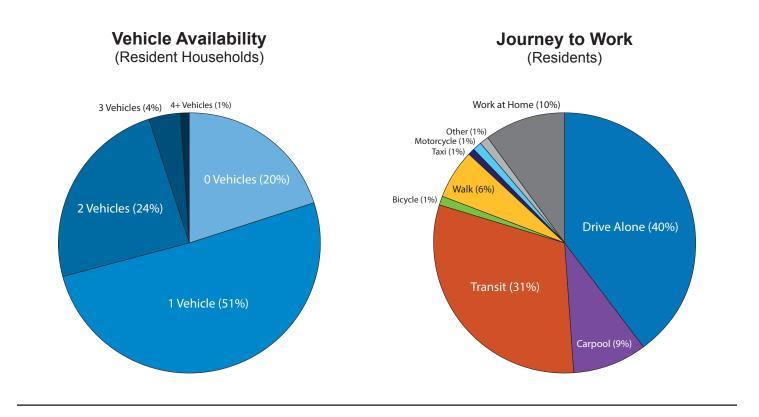
- Transit lines: 10 (1 Express)
- Child care centers: 9

4,324	795
Annual Permits	Short-term Permits
Resident: 3,805 Business: 408 Commercial: 10 Med caregiver: 9 Child caregiver: 29 Student: 7 Teacher: 47 Fire Station: 9	1-Day: 356 2-Week: 138 4-Week: 84 6-Week: 30 8-Week: 187

Permits (FY 2013-14)

• Permit Saturation: 92% (permits / spaces)

- 9,600 residential overstay citations
- 2.0 citations per space





Area L

Lone Mountain

Established in 1981

Primary parking generators:

- University of San Francisco (USF)
- St. Mary's Medical Center
- Commercial businesses

Spatial

- 2,290 permitted parking spaces
- 12.8 miles of blockface frontage
- 0.37 square miles

Demographics

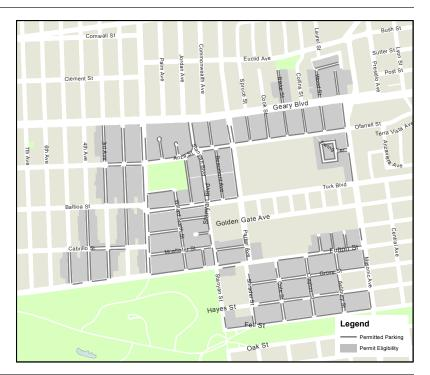
- Population: 11,300
- Households: 4,400
- Density: 30,500 ppl per sq mile

Employment

- Employment (Jobs): 7,000
- Employed Residents: 6,300

Other

- Transit lines: 10 (2 Rapid)
- Child care centers: 3

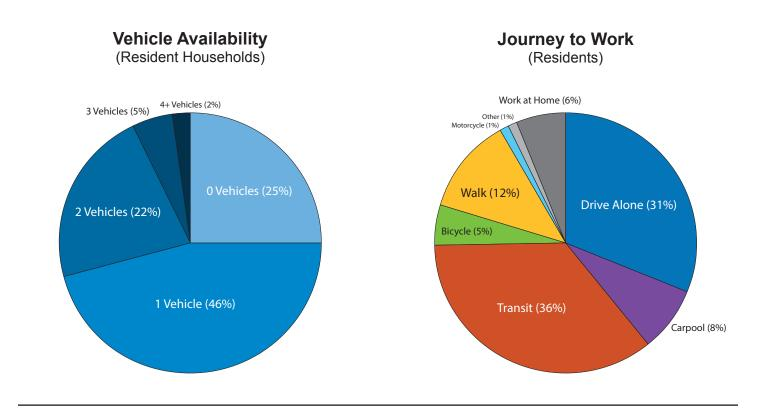


2,115	223
Annual Permits	Short-term Permits
Resident: 1,982 Business: 62 Commercial: 9 Med caregiver: 1 Child caregiver: 10 Student: 51 Teacher: 0 Fire Station: 0	1-Day: 110 2-Week: 48 4-Week: 18 6-Week: 8 8-Week: 39

Permits (FY 2013-14)

• Permit Saturation: 93% (permits / spaces)

- 4,800 residential overstay citations
- 2.1 citations per space





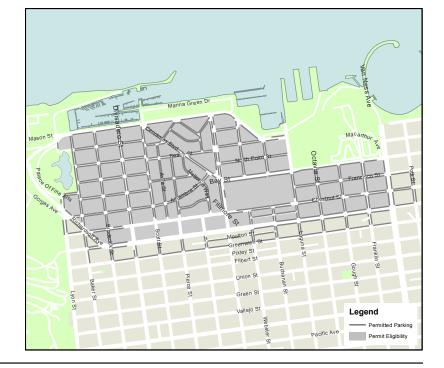
Area M

The Marina

Established in 1985

Primary parking generators:

- Commercial businesses



Spatial

- 3,220 permitted parking spaces
- 20.6 miles of blockface frontage
- 0.44 square miles

Demographics

- Population: 12,500
- Households: 7,600
- Density: 28,600 ppl per sq mile

Employment

- Employment (Jobs): 7,500
- Employed Residents: 8,100

Other

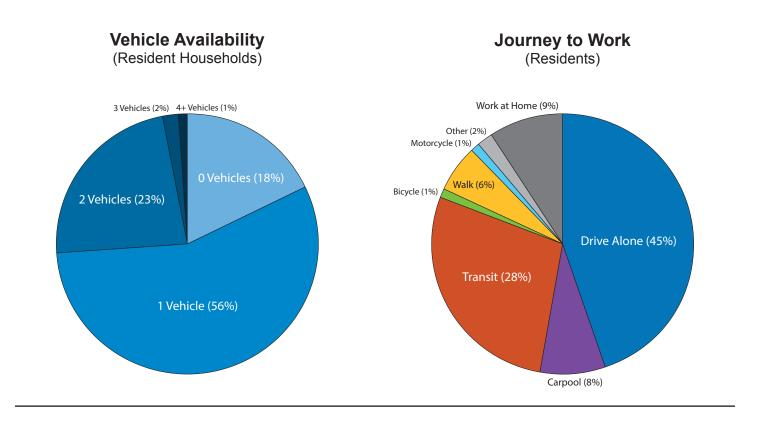
- Transit lines: 7 (1 Express)
- Child care centers: 7

3,823 Annual Permits	771 Short-term Permits
Resident: 3,614	1-Day: 364
Business: 134	2-Week: 153
Commercial: 12	4-Week: 73
Med caregiver: 11	6-Week: 19
Child caregiver: 27	8-Week: 162
Student: 9	
Teacher: 16	
Fire Station: 0	

Permits (FY 2013-14)

• Permit Saturation: 119% (permits / spaces)

- 5,880 residential overstay citations
- 1.8 citations per space





Area N

Inner Richmond

Established in 1985

Primary parking generators:

- Commercial businesses
- Muni (Geary lines, express buses)

Spatial

- 3,300 permitted parking spaces
- 20.1 miles of blockface frontage
- 0.56 square miles

Demographics

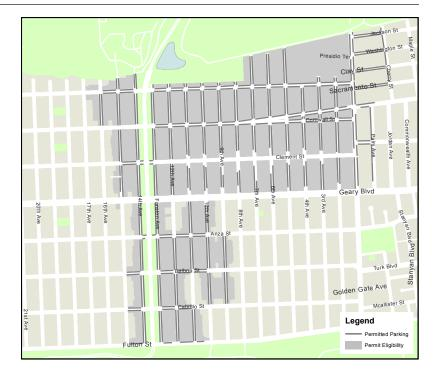
- Population: 14,000
- Households: 5,900
- Density: 25,100 ppl per sq mile

Employment

- Employment (Jobs): 6,200
- Employed Residents: 7,300

Other

- Transit lines: 16 (3 Rapid, 5 Express)
- Child care centers: 19

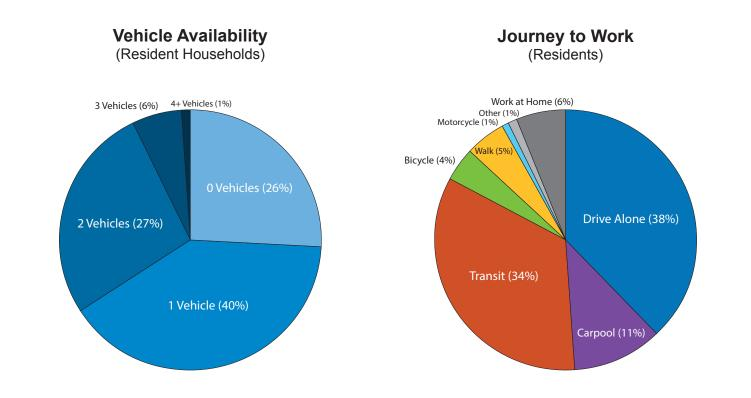


3,543	401
Annual Permits	Short-term Permits
Resident: 3,180 Business: 240 Commercial: 7 Med caregiver: 4 Child caregiver: 19 Student: 25 Teacher: 68 Fire Station: 0	1-Day: 184 2-Week: 82 4-Week: 52 6-Week: 10 8-Week: 73

Permits (FY 2013-14)

• Permit Saturation: 107% (permits / spaces)

- 5,860 residential overstay citations
- 1.8 citations per space



Occupancy Rates

	Time Period	Permitted blocks Inner Richmond	Unpermitted blocks Inner Richmond
	4:30am – 6am	95%	96%
Weekdays 2	10am – 12pm	86%	95%
	2pm – 4pm	84%	94%
	7pm – 9pm	89%	96%
Prevailing Residential Permit Parking effective hours: Monday-Friday, 9am-6pm			



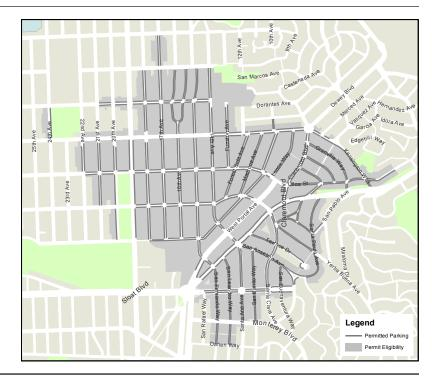
Area O

Inner Parkside St. Francis Wood West Portal

Established in 1985

Primary parking generators:

- Muni Metro (K, L, M lines)
- Commerical businesses



Spatial

- 4,700 permitted parking spaces
- 22.6 miles of blockface frontage
- 0.64 square miles

Demographics

- Population: 8,300
- Households: 3,000
- Density: 12,900 ppl per sq mile

Employment

- Employment (Jobs): 5,100
- Employed Residents: 4,000

Other

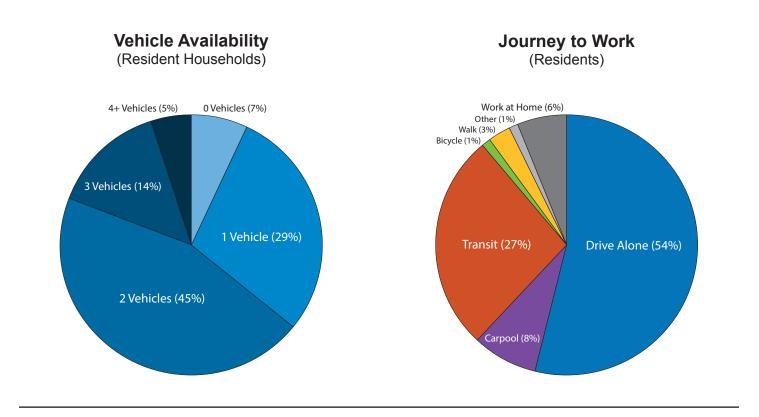
- Transit lines: 9 (4 Rapid)
- Child care centers: 10

1,876 Annual Permits	109 Short-term Permits
Resident: 1,651	1-Day: 63
Business: 167	2-Week: 18
Commercial: 10	4-Week: 10
Med caregiver: 1	6-Week: 5
Child caregiver: 0	8-Week: 13
Student: 9	
Teacher: 38	
Fire Station: 0	

Permits (FY 2013-14)

• Permit Saturation: 40% (permits / spaces)

- 3,130 residential overstay citations
- 0.7 citations per space





Area P

Anza Vista Western Addition

Established in 1985

Primary parking generators:

- Kaiser Permanente Medical Center
- University of San Francisco (USF)
- Commercial businesses

Spatial

- 1,600 permitted parking spaces
- 9.9 miles of blockface frontage
- 0.21 square miles

Demographics

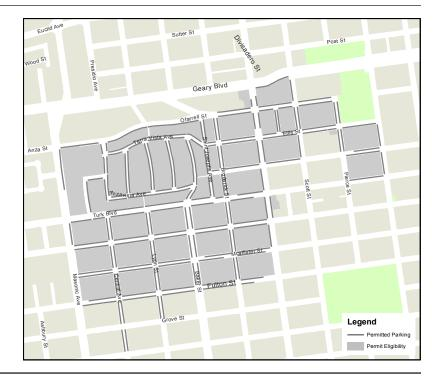
- Population: 6,700
- Households: 3,400
- Density: 31,700 ppl per sq mile

Employment

- Employment (Jobs): 3,300
- Employed Residents: 4,700

Other

- Transit lines: 8 (2 Rapid, 1 Express)
- Child care centers: 6

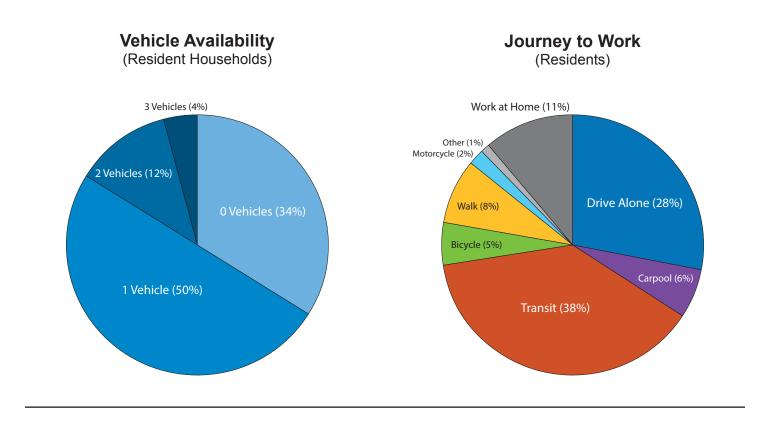


1,348	152
Annual Permits	Short-term Permits
Resident: 1,102 Business: 6 Commercial: 1 Med caregiver: 0 Child caregiver: 7 Student: 8 Teacher: 224 Fire Station: 0	1-Day: 49 2-Week: 49 4-Week: 19 6-Week: 5 8-Week: 30

Permits (FY 2013-14)

• Permit Saturation: 85% (permits / spaces)

- 3,550 residential overstay citations
- 2.2 citations per space





Area Q

Alamo Square North of Panhandle Western Addition

Established in 2015

Primary parking generators:

- Commercial businesses
- Muni Rapid (5 Fulton)

Spatial

- 2,900 permitted parking spaces
- 14.2 miles of blockface frontage
- 0.37 square miles

Demographics

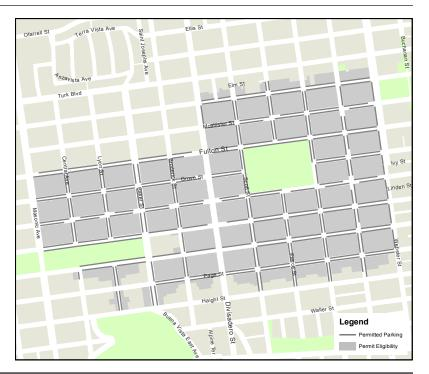
- Population: 14,800
- Households: 7,100
- Density: 40,300 ppl per sq mile

Employment

- Employment (Jobs): 4,300
- Employed Residents: 8,500

Other

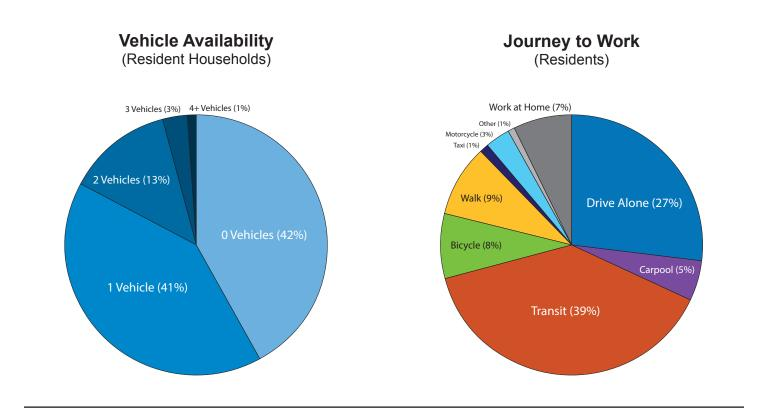
- Transit lines: 8 (1 Rapid)
- Child care centers: 7





Permits (FY 2015-16)

• Permit Saturation: 118% (permits / spaces)





Geary St

Legend

Permitted Parl

Area R

Civic Center Hayes Valley Western Addition

Established in 1987

Primary parking generators:

- Civic Center
- Commercial businesses

Spatial

- 1,090 permitted parking spaces
- 5.6 miles of blockface frontage
- 0.19 square miles

Demographics

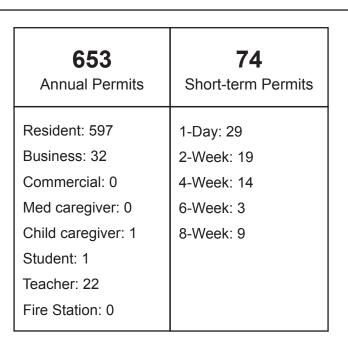
- Population: 5,700
- Households: 2,900
- Density: 29,700 ppl per sq mile

Employment

- Employment (Jobs): 10,800
- Employed Residents: 2,400

Other

- Transit lines: 8 (2 Rapid)
- Child care centers: 3



Fulton St

Linden St

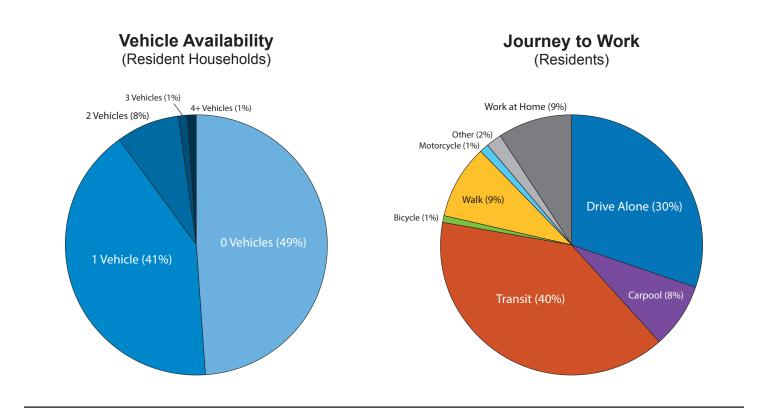
Post St

Geary Blvd

Permits (FY 2013-14)

• Permit Saturation: 60% (permits / spaces)

- 3,980 residential overstay citations
- 3.7 citations per space





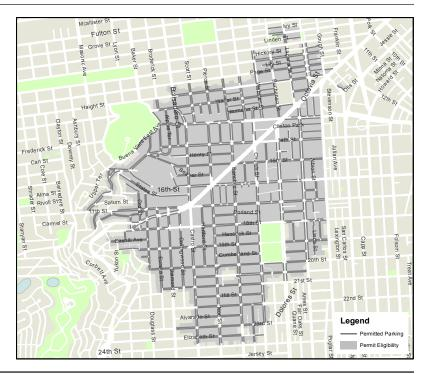
Area S

The Castro | Duboce Triangle Liberty Hill | Mission Dolores Noe Valley | Upper Market

Established in 1988

Primary parking generators:

- Muni Metro (J, K, L, M, N lines)
- Commercial businesses



Spatial

- 9,310 permitted parking spaces
- 46.6 miles of blockface frontage
- 1.33 square miles

Demographics

- Population: 38,200
- Households: 20,200
- Density: 28,700 ppl per sq mile

Employment

- Employment (Jobs): 13,600
- Employed Residents: 25,400

Other

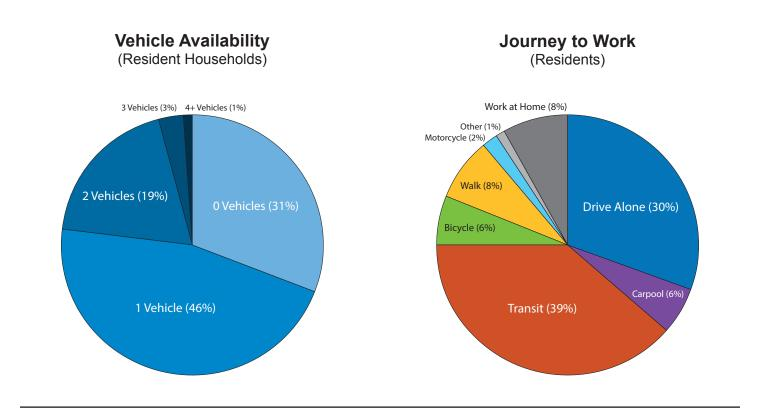
- Transit lines: 15 (5 Rapid)
- Child care centers: 23

11,317 Annual Permits	2,360 Short-term Permits
Resident: 10,670	1-Day: 1,064
Business: 395	2-Week: 615
Commercial: 22	4-Week: 280
Med caregiver: 13	6-Week: 76
Child caregiver: 77	8-Week: 325
Student: 38	
Teacher: 102	
Fire Station: 0	

Permits (FY 2013-14)

• Permit Saturation: 122% (permits / spaces)

- 16,450 residential overstay citations
- 1.8 citations per space





Area T

Forest Hill Laguna Honda

Established in 1988

Primary parking generators:

- Forest Hill Muni Metro
- Laguna Honda Hospital

Spatial

- 1,400 permitted parking spaces
- 8.8 miles of blockface frontage
- 0.20 square miles

Demographics

- Population: 2,200
- Households: 860
- Density: 11,200 ppl per sq mile

Employment

- Employment (Jobs): 700
- Employed Residents: 1,100

Other

- Transit lines: 9 (4 Rapid)
- Child care centers: 2

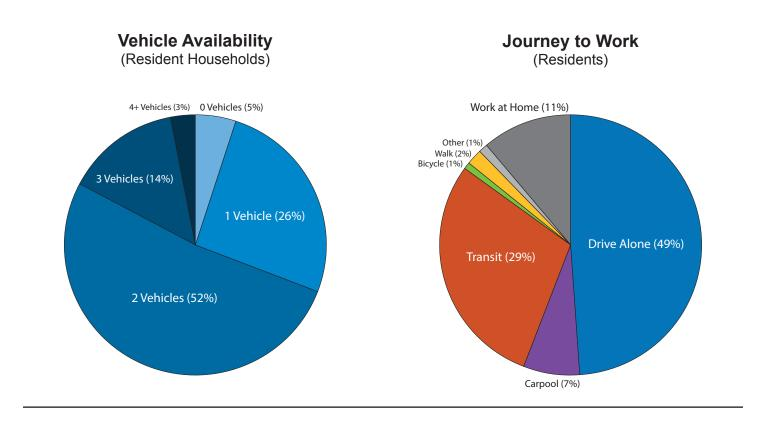
Bth Ave avy Hgj	X
San Marcos Ave	
Easement of the second	Evelyn Way
	Permitted Parking

361	14
Annual Permits	Short-term Permits
Resident: 360 Business: 0 Commercial: 0 Med caregiver: 0 Child caregiver: 0 Student: 1 Teacher: 0 Fire Station: 0	1-Day: 0 2-Week: 4 4-Week: 7 6-Week: 0 8-Week: 3

Permits (FY 2013-14)

• Permit Saturation: 26% (permits / spaces)

- 670 residential overstay citations
- 0.5 citations per space





Area U

South of Market

Established in 1990

Primary parking generators:

- Downtown offices
- Commercial businesses
- Various transit services

Spatial

- 1,160 permitted parking spaces
- 5.6 miles of blockface frontage
- 0.32 square miles

Demographics

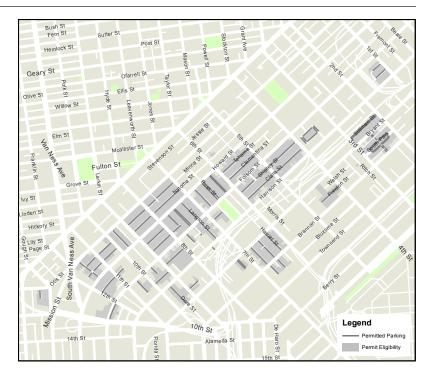
- Population: 6,600
- Households: 2,800
- Density: 20,800 ppl per sq mile

Employment

- Employment (Jobs): 21,500
- Employed Residents: 2,900

Other

- Transit lines: 14 (2 Rapid, 2 Express)
- Child care centers: 1

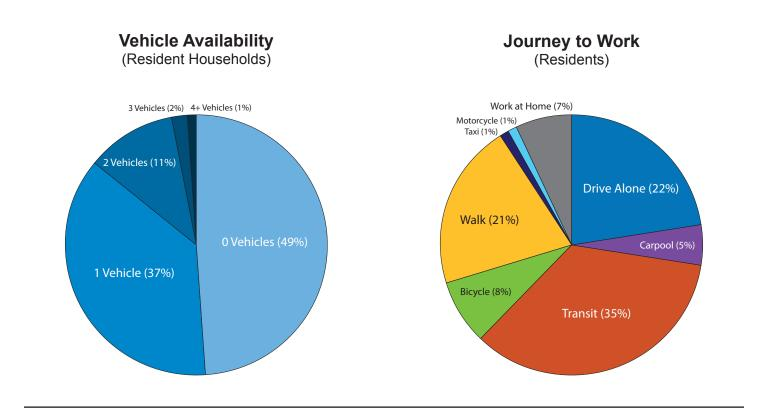


1,369	236
Annual Permits	Short-term Permits
Resident: 1,171 Business: 165 Commercial: 18 Med caregiver: 1 Child caregiver: 1 Student: 7 Teacher: 6 Fire Station: 0	1-Day: 114 2-Week: 58 4-Week: 34 6-Week: 7 8-Week: 23

Permits (FY 2013-14)

• Permit Saturation: 118% (permits / spaces)

- 7,730 residential overstay citations
- 6.7 citations per space





Area V

Ingleside Outer Mission

Westwood Park

Established in 1990

Primary parking generators:

- Balboa Park BART
- City College of San Francisco
- Commericial businesses

Spatial

- 2,290 permitted parking spaces
- 13.0 miles of blockface frontage
- 0.32 square miles

Demographics

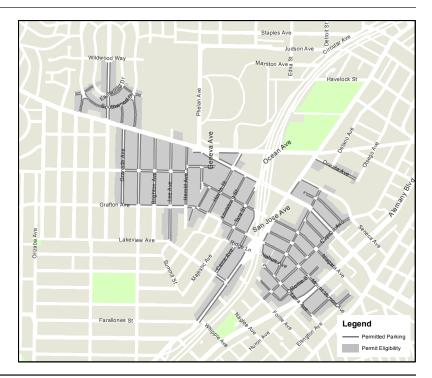
- Population: 8,100
- Households: 2,300
- Density: 25,600 ppl per sq mile

Employment

- Employment (Jobs): 2,600
- Employed Residents: 3,800

Other

- Transit: 11 (4 Rapid, 1 Express), BART
- Child care centers: 10

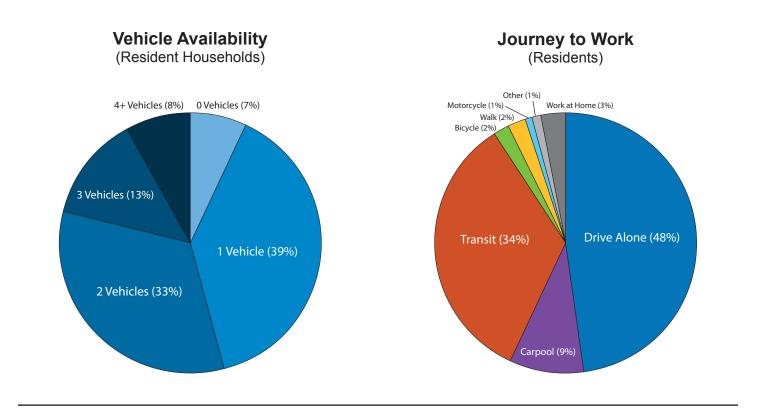


1,316	38
Annual Permits	Short-term Permits
Resident: 1,266 Business: 8 Commercial: 0 Med caregiver: 0 Child caregiver: 0 Student: 26 Teacher: 16 Fire Station: 0	1-Day: 14 2-Week: 11 4-Week: 4 6-Week: 1 8-Week: 8

Permits (FY 2013-14)

• Permit Saturation: 57% (permits / spaces)

- 2,160 residential overstay citations
- 0.9 citations per space





Area W

Potrero The Mission

Established in 1996

Primary parking generators:

- San Francisco General Hospital
- 24th St BART
- Commercial businesses

Spatial

- 2,610 permitted parking spaces
- 11.6 miles of blockface frontage
- 0.25 square miles

Demographics

- Population: 9,000
- Households: 3,100
- Density: 36,000 ppl per sq mile

Employment

- Employment (Jobs): 17,200
- Employed Residents: 4,800

Other

- Transit lines: 8 (1 Rapid)
- Child care centers: 6

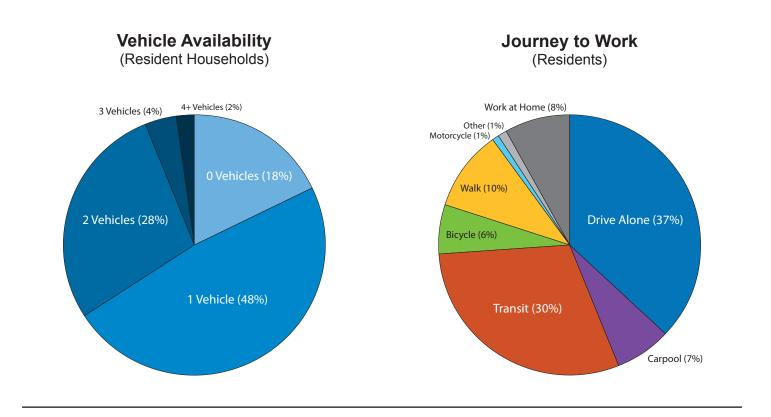


2,106	194
Annual Permits	Short-term Permits
Resident: 2,008 Business: 45 Commercial: 9 Med caregiver: 0 Child caregiver: 3 Student: 13 Teacher: 28 Fire Station: 0	1-Day: 77 2-Week: 46 4-Week: 24 6-Week: 9 8-Week: 38

Permits (FY 2013-14)

• Permit Saturation: 81% (permits / spaces)

- 8,170 residential overstay citations
- 3.1 citations per space





Area X

Dogpatch Potrero Hill

Established in 2000

Primary parking generators:

- 22nd St Caltrain
- Muni Metro (T Third Street)
- Commercial & industrial businesses

Spatial

- 1,530 permitted parking spaces
- 5.4 miles of blockface frontage
- 0.15 square miles

Demographics

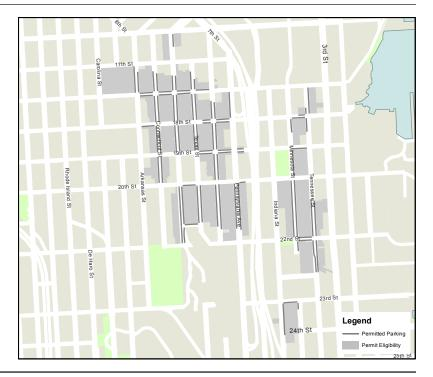
- Population: 3,600
- Households: 1,600
- Density: 23,200 ppl per sq mile

Employment

- Employment (Jobs): 8,400
- Employed Residents: 1,800

Other

- Transit lines: 5 (1 Rapid), Caltrain
- Child care centers: 1

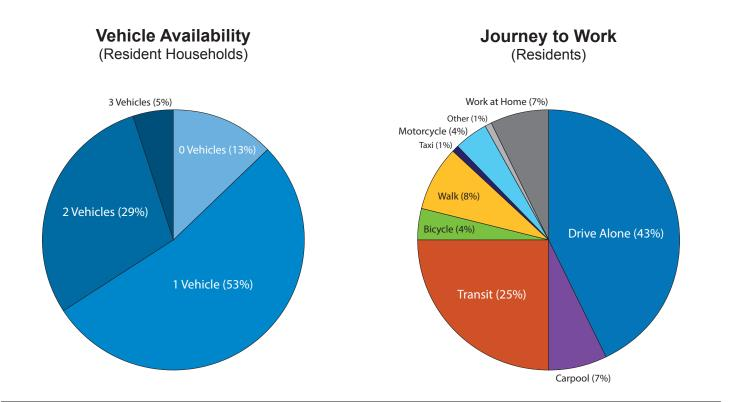


929	68
Annual Permits	Short-term Permits
Resident: 889 Business: 29 Commercial: 7 Med caregiver: 1 Child caregiver: 2 Student: 1 Teacher: 0 Fire Station: 0	1-Day: 30 2-Week: 14 4-Week: 13 6-Week: 2 8-Week: 9

Permits (FY 2013-14)

• Permit Saturation: 61% (permits / spaces)

- 4,590 residential overstay citations
- 3.0 citations per space



Occupancy Rates

	Time Period	Permitted blocks <i>Potrero Hill</i>	Non-permitted blocks <i>Potrero Hill</i>	Permitted blocks <i>Dogpatch</i>	Non-permitted blocks Dogpatch
	4:30am – 6am	63%	70%	77%	46%
Maakdaya	10am – 12pm	67%	99%	99%	92%
Weekdays	2pm – 4pm	67%	98%	95%	86%
	7pm – 9pm	74%	74%	82%	62%
Prevailing Residential Permit Parking effective hours: Monday-Friday, 8am-4pm or 8am-6pm					



Area Y

Design District Rincon Hill South Beach

Established in 2000

Primary parking generators:

- Downtown offices
- Commercial businesses
- AT&T Park

Spatial

- 570 permitted parking spaces
- 1.9 miles of blockface frontage
- 0.06 square miles

Demographics

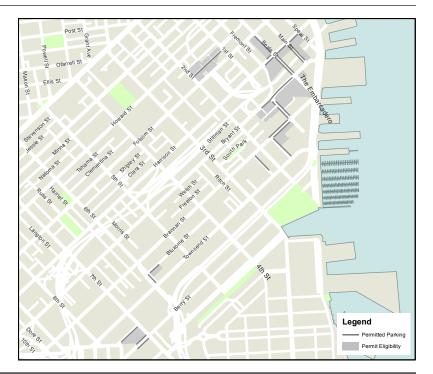
- Population: 3,100
- Households: 1,600
- Density: 56,000 ppl per sq mile

Employment

• Employed Residents: 1,600

Other

- Transit: 15 (4 Rapid, 3 Express), regional
- Child care centers: 0

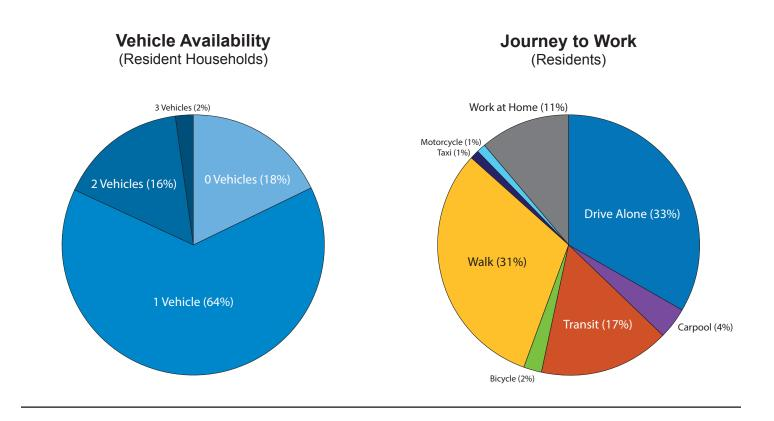


762 Annual Permits	189 Short-term Permits
Resident: 735 Business: 12	1-Day: 116 2-Week: 27
Commercial: 0	4-Week: 15
Med caregiver: 3	6-Week: 7
Child caregiver: 9	8-Week: 24
Student: 3	
Teacher: 0	
Fire Station: 0	

Permits (FY 2013-14)

• Permit Saturation: 133% (permits / spaces)

- 3,040 residential overstay citations
- 5.3 citations per space





Area Z

Noe Valley The Mission

Established in 2001

Primary parking generators:

- Commercial businesses
- 24th St BART
- St. Luke's Hospital

Spatial

- 2,520 permitted parking spaces
- 13.1 miles of blockface frontage
- 0.33 square miles

Demographics

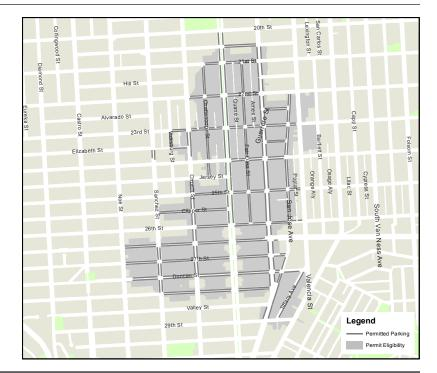
- Population: 10,100
- Households: 4,700
- Density: 31,000 ppl per sq mile

Employment

- Employment (Jobs): 6,500
- Employed Residents: 6,300

Other

- Transit lines: 9 (2 Rapid), BART
- Child care centers: 10

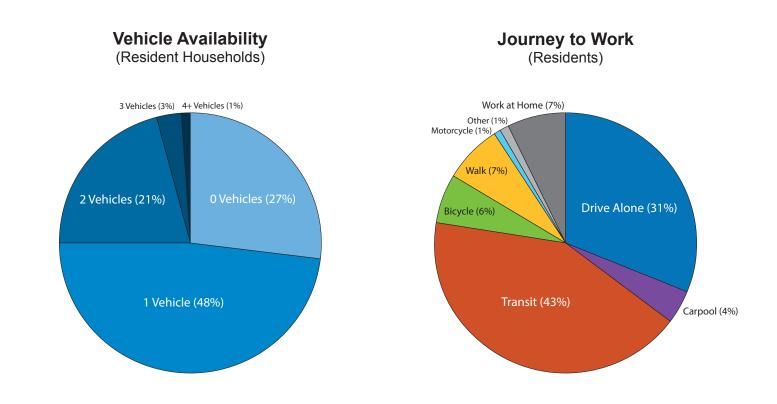


2,601	513
Annual Permits	Short-term Permits
Resident: 2,450 Business: 56 Commercial: 0 Med caregiver: 5 Child caregiver: 24 Student: 9 Teacher: 57 Fire Station: 0	1-Day: 241 2-Week: 113 4-Week: 55 6-Week: 19 8-Week: 85

Permits (FY 2013-14)

• Permit Saturation: 103% (permits / spaces)

- 5,890 residential overstay citations
- 2.3 citations per space



Occupancy Rates

	Time Period	Permitted blocks <i>Noe Valley</i>	Unpermitted blocks <i>Noe Valley</i>
	4:30am – 6am	86%	96%
Weekdays	10am – 12pm	89%	93%
	2pm – 4pm	88%	92%
	7pm – 9pm	90%	94%
Prevailing Residential Permit Parking effective hours: Monday-Friday, 8am-6pm			



Area BB

University Terrace

Established in 2001

Primary parking generators:

- University of San Francisco (USF)
- St. Mary's Medical Center
- Commercial businesses

Spatial

- 230 permitted parking spaces
- 1.2 miles of blockface frontage
- 0.02 square miles

Demographics

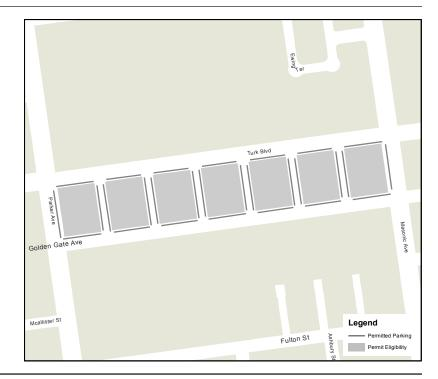
- Population: 1,200
- Households: 200
- Density: 50,200 ppl per sq mile

Employment

• Employed Residents: 450

Other

- Transit lines: 7 (1 Rapid)
- Child care centers: 0

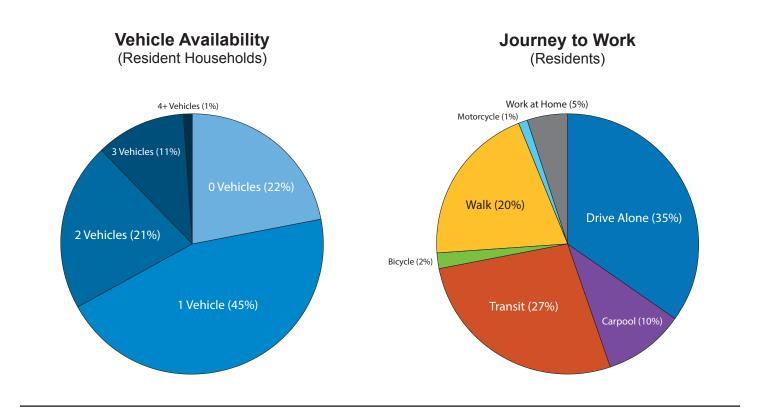


106 Annual Permits	14 Short-term Permits
Resident: 100	1-Day: 2
Business: 2	2-Week: 4
Commercial: 0	4-Week: 5
Med caregiver: 0	6-Week: 0
Child caregiver: 0	8-Week: 3
Student: 4	
Teacher: 0	
Fire Station: 0	

Permits (FY 2013-14)

• Permit Saturation: 46% (permits / spaces)

- 1,280 residential overstay citations
- 5.6 citations per space





Area CC

Ingleside Heights Ocean View

Established in 2003

Primary parking generators:

- Daly City BART



Spatial

- 360 permitted parking spaces
- 2.3 miles of blockface frontage
- 0.04 square miles

Demographics

- Population: 1,600
- Households: 450
- Density: 37,800 ppl per sq mile

Employment

- Employment (Jobs): 400
- Employed Residents: 400

Other

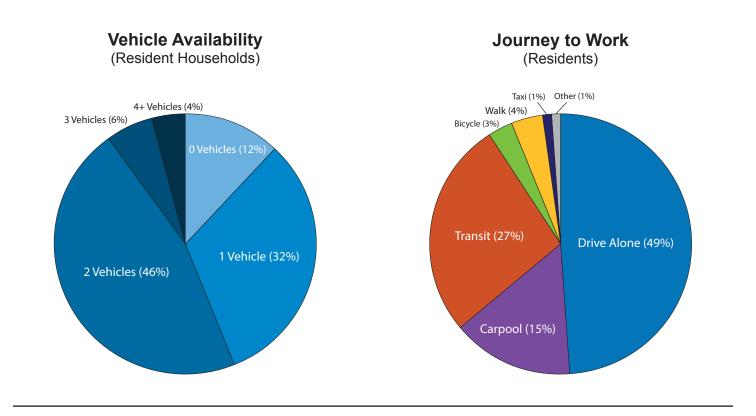
- Transit: 9 (3 Rapid, 1 Express), BART
- Child care centers: 0

189 Annual Permits	3 Short-term Permits
Resident: 183	1-Day: 0
Business: 0	2-Week: 2
Commercial: 0	4-Week: 1
Med caregiver: 0	6-Week: 0
Child caregiver: 0	8-Week: 0
Student: 6	
Teacher: 0	
Fire Station: 0	

Permits (FY 2013-14)

• Permit Saturation: 52% (permits / spaces)

- 330 residential overstay citations
- 0.9 citations per space





Area DD

Lakeshore Merced Manor

Established in 2009

Primary parking generators:

- Lowell High School



Spatial

- 460 permitted parking spaces
- 2.0 miles of blockface frontage
- 0.05 square miles

Demographics

- Population: 550
- Households: 200
- Density: 12,500 ppl per sq mile

Employment

- Employment (Jobs): 200
- Employed Residents: 250

Other

- Transit lines: 3
- Child care centers: 0

58 Annual Permits	0 Short-term Permits
Resident: 57	1-Day: 0
Business: 1	2-Week: 0
Commercial: 0	4-Week: 0
Med caregiver: 0	6-Week: 0
Child caregiver: 0	8-Week: 0
Student: 0	
Teacher: 0	
Fire Station: 0	

Permits (FY 2013-14)

• Permit Saturation: 13% (permits / spaces)

- 180 residential overstay citations
- 0.4 citations per space

