### **BAYVIEW** COMMUNITY BASED TRANSPORTATION PLAN

Community Workshop Tuesday, February 26<sup>th</sup> 2019



METROPOLITAN TRANSPORTATION COMMISSION



OPERA HOUSE

R 🛛 🖬 🔊

#### HT'S AGEI













#### What you told us; what we're doing with it

#### Visit 5 stations

- **Near-Term/Long-Term** Build our investment plan
- **Priority Corridors** Detailed Input
- **Prioritizing Investment** for Bayview's vulnerable residents
- **Participatory Budgeting** Project Champions & Proposal Ideas
- **Southeast Muni Expansion**

**Community Dialogue** – What we've heard tonight and what's important to residents

**Next Steps** – How we'll use your input & when you can expect to see results







# WHATISTHE BAYVIEW CBTP?





METROPOLITAN TRANSPORTATION COMMISSION



#### WHAT IS THE BAYVIEW CBTP?

The Bayview Community **Based Transportation Plan** (Bayview CBTP) seeks to improve mobility, safety, and access to opportunities in the culturally rich and resilient Bayview community by identifying transportation solutions tailored to the needs of residents, communitybased organizations and businesses.

M

**SFMTA** 



METROPOLITAN
TRANSPORTATION
COMMISSION



g -

## <u>Plan Area &</u> <u>Plan Outcomes</u>

# WHAT IS THE BAYVIEW CBTP?

**HUNTERS VIEW** 

YOUTH 25% - 39%

MEDIAN INCOME \$22,697 - \$35,951

CENTRAL BAYVIEW

YOUTH 21% - 26% SENIORS 9% - 11% MEDIAN INCOME \$39,750 - \$51,818

Scale 1:19.608

Immediate fixes for small projects in the Bayview

**5 year investment plan** for community priorities



M

**SFMTA** 

Identify scale of need in the Bayview to **advocate for more funding** 



Gr Caltrans

METROPOLITAN TRANSPORTATION COMMISSION



BAYVIEW HILL/ LITTLE HOLLYWOOD

MEDIAN INCOME \$101.667

YOUTH 20% SENIORS 11%

ISLAIS CREEK

SENIORS <1% MEDIAN INCOME \$101,000

SILVER TERRACE

SENIORS 12 - 14% MEDIAN INCOME

\$54,566 - \$76,528

#### WHAT IS THE BAYVIEW CBTP?

www.sfmta.com/bayviewcommunityplan

### Plan Schedule

#### **HOW LONG WILL THE BAYVIEW CBTP TAKE?**



 $( \land )$ 

**METROPOLITAN** 

TRANSPORTATION COMMISSION

Мт



**Grattans** 

#### WHAT IS THE BAYVIEW CBTP?

### **Money on the Table**

### At least \$3.6 million for projects

#### **RAPID IMPLEMENTATION**

Quick fixes by Summer 2019



\$600,000

\$2,518,000

#### **LIFELINE GRANT FUNDING**

Improves transit & transit access Allocated through Participatory Budgeting

#### **5 YEAR INVESTMENT PLAN**

Plan adopted February 2020

#### And that's just the start...







# P R O J E C T APPROACH





METROPOLITAN TRANSPORTATION COMMISSION



## <u>Centered on</u> <u>Community</u>

- Partner with community-based organizations and <u>we follow their lead (BMAGIC,</u> Hunters Point Family, CYC & El Centro)
- Develop holistic solutions that help the current community grow & thrive into the future
- Prioritize solutions for those most vulnerable to transportation changes.
  <u>Residents</u> define whom are most vulnerable in the Bayview.
- Outreach events designed to meet people where they are and to reduce meeting overload

#### **PROJECT APPROACH**









**SFMTA** 



METROPOLITAN
TRANSPORTATION
COMMISSION



#### **PROJECT APPROACH**

### Promise to the Public

Result of 14 interviews with community leaders & elders and an internal workshop w/ SFMTA leadership **Accountability** 

An equitable investment plan that creates real results within the next 5 years

### **Trust & Transparency**

Outreach, communication, and decision-making that is **inclusive & equitable** 

### **Preserving the Community's Voice**

A plan centered on the **lived experience & values** of the Bayview community

### **Intra-Agency Coordination**

A plan where recommendations are tied **to real** commitments and direct actions







### **Existing Conditions**

#### **PROJECT APPROACH**

#### 20 plans & studies conducted over the last

10 years

#### Demographic analysis & Street conditions



# PROGRESS S O F A R





METROPOLITAN TRANSPORTATION COMMISSION



#### **PROGRESS SO FAR**

### Phase 1 Events Recap

- Sept October 2018
- **5** workshops for other Bayview projects
- 6 meetings with community groups & CBOs
- 8 community events
- 1 community workshop
- Engaged >1,500 residents

Gr Caltrans



M

**SFMTA** 









## **Plan Priorities**

#### **PROGRESS SO FAR**

Do the top priorities from 20 plans over the last 10 years **match community needs**?

#### FROM PAST PLANS

- 1. More buses & trains
- 2. Less Traffic
- 3. New bus routes
- 4. More/better sidewalks
- 5. More/better bike lanes
- 6. Easier to park
- 7. Safety on transit
- 8. Safer to walk places
- 9. More travel options
- 10. Safer to bike places

Gratans

### FROM COMMUNITY INPUT

#### (276 residents)

- 1. Safer to walk places
- 2. More buses & trains
- 3. Safety on transit
- 4. Less Traffic
- 5. New bus routes
- 6. More/better sidewalks
- 7. Easier to park
- 8. More travel options
- 9. Safer to bike places

10. More/better bike lanes





### **Priority Corridors**

#### **PROGRESS SO FAR**



Starting with what we already knew, we asked where to focus our work...

#### Priority Corridors (171 residents)

- **1. 3**<sup>rd</sup> **St** 25% (42)
- 2. Evans Ave/Hunters Point Blvd 9% (16)
- **3.** Hudson St 5% (9)
- 4. Oakdale Ave 5% (9)
- 5. Carrol Ave 4% (6)
- 6. Phelps St 4% (6)
- 7. Jennings St 4% (6)
- 8. Bayshore Blvd 4% (6)
- 9. Quesada Ave 3% (5)
- **10. Williams Ave** 3% (5)
- **11. Palou Ave** 3% (4)
- **12.** Aurelious Walker Dr 2% (4)
- **13. Innes Ave** 2% (4)
- **14. Newcomb Ave** 2% (4)
- **15. Revere Ave** 2% (4)





METROPOLITAN TRANSPORTATION COMMISSION



# **PARTICIPATORY BUD**GETING

M

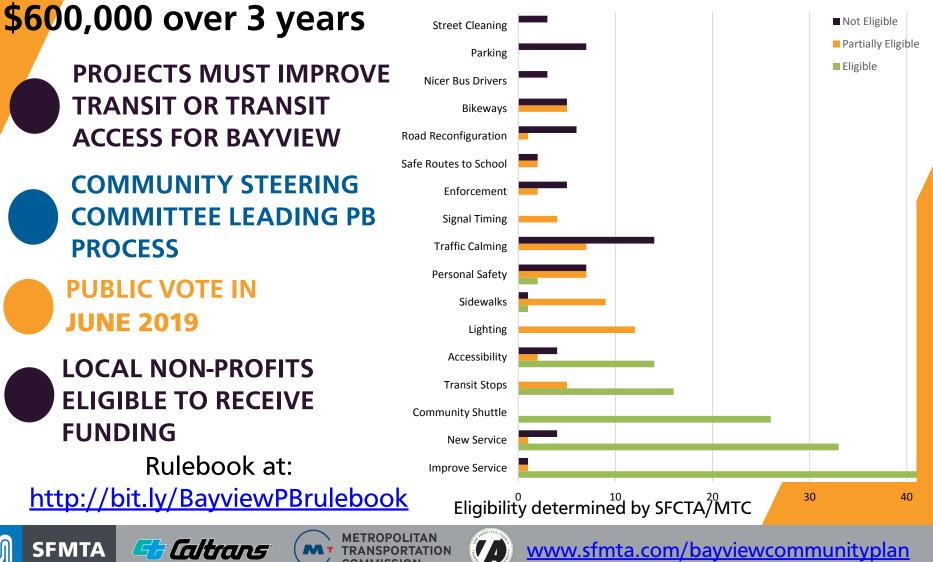
**SFMTA** 

#### **PROGRESS SO FAR**

#### 269 Ideas Collected

#### 191 in-person idea - 78 online ideas

Participatory Budgeting Ideas



# Phase 1 Report

#### **PROGRESS SO FAR**

#### **YOUR PRIORITIES**

- 1. Safer to walk places
- 2. Better transit service
- 3. Safety on transit
- 4. Less traffic
- 5. New transit routes
- 6. Better sidewalks
- 7. Easier to park
- 8. More travel options
- 9. Safer to bike places
- 10. Better bike routes

#### **YOUR STREET ISSUES**

- 1. T-Third switchbacks/service
- 2. More bus shelters
- 3. More street lighting
- 4. More NextBus displays
- 5. Traffic calming/speeding cars
- 6. Sidewalk quality
- 7. Safer crosswalks
- 8. Parking restrictions near 3rd
- 9. Safe bike routes to rest of SF
- 10. Sidewalk gaps

#### **PRIORITY STREETS**

- 1. 3rd Street
- 2. Evans Ave/Hunters Point Blvd
- 3. Hudson Ave
- 4. Oakdale Ave
- 5. Phelps St
- 6. Carroll Ave
- 7. Jennings Ave
- 8. Silver Ave
- 9. Quesada Ave
- 10. Williams Ave

Report at: <u>http://bit.ly/BayviewPhase1</u>



**SFMTA** 





# PHASE2 – INPUT TONIGHT





METROPOLITAN TRANSPORTATION COMMISSION



## Short-term & **Long-Term Projects**

#### PHASE 2 – **INPUT TONIGHT**





In the fall of 2018, we asked over 1,500 Bayview residents:

What streets do we need to focus on for repairs, safety improvements, and investment?

Now that we've identified Priority Corridors - what kind of improvements do you want?

#### **3rd Street**

More residents identified 3rd Street as a priority than any other street. Residents comments/priorities included: Better T-stations

 Improve pedestrian safety A better bike route Support the African American Cultural District

Better lighting

Improve parking management on 3rd St & side-streets

Should we... (choose one)

- Focus more on 3rd St than other Bayview streets
- Equal focus between 3rd St and other Bayview streets
- Focus less on 3rd St and more on other Bayview Streets

#### **Overcoming Transportation Challenges**

Getting around in the Bayview isn't always easy, especially for vulnerable populations. Who do you think faces the most transportation challenges?

Seniors

Low-income residents

Residents who don't speak English Residents who don't own a car

Residents with a disability Renters





**METROPOLITAN** TRANSPORTATION Мт COMMISSION



### **Priority Corridor Input**

#### PHASE 2 – INPUT TONIGHT





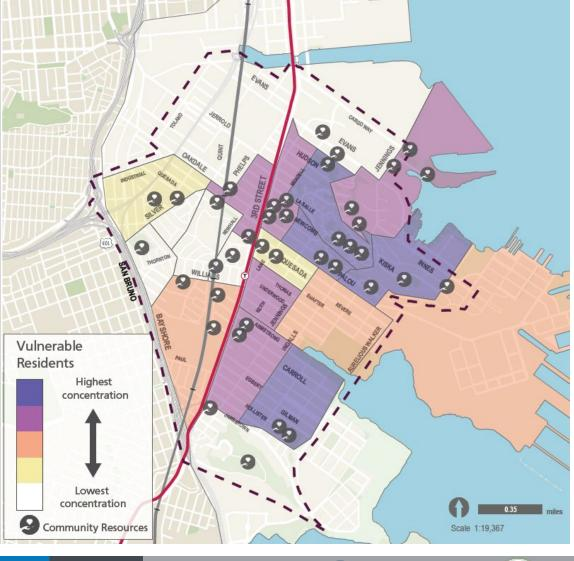


METROPOLITAN TRANSPORTATION COMMISSION



### **Prioritizing Investment**

#### PHASE 2 – INPUT TONIGHT



How can we ensure our investments are creating the greatest benefit for the most vulnerable?

Community input determines final map



**SFMTA** 



METROPOLITAN
TRANSPORTATION
COMMISSION



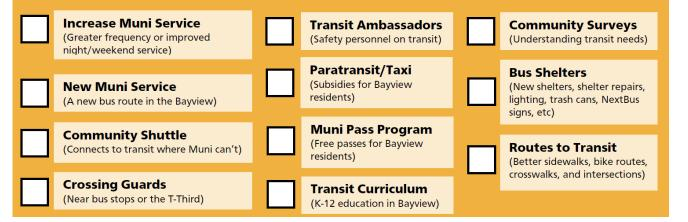
## Participatory Budgeting

#### PHASE 2 – INPUT TONIGHT

SIGN UP PROJECT CHAMPIONS (JAN – MAR 2019)

#### PROJECT CHAMPIONS WORK W/ CITY STAFF TO DEVELOP PROPOSALS (FEB – MAY 2019)

#### PARTICIPATORY BUDGETING PROJECT TYPES



#### STEERING COMMITTEE SCREENS FOR PUBLIC BALLOT (MAY 2019)



Sign up to be a Project Champion at:

http://bit.ly/BayviewProjectChampions





METROPOLITAN TRANSPORTATION COMMISSION



# <u>Southeast Muni</u> <u>Expansion</u>

#### **10 bus route options** to expand Muni service to the Bayview and Candlestick Point-Hunters Point Shipyard

**2-3 most popular routes** funded through developer contributions

Service likely to start **2021-2023** 

Gr Caltrans

M

**SFMTA** 





PHASE 2 –





# WHAT'S NEXT





METROPOLITAN TRANSPORTATION COMMISSION



### **Event Schedule**

#### **WHAT'S NEXT**

Jan 20 - Shekinah Christian Fellowship

- Jan 23 Southeast Community Facility Commission
- Feb 6 Bayview CAC
- **Feb 9** Lunar New Year/MLK, Bayview YMCA
  - Feb 11 Bayview Commons Tenant Meeting
  - Feb 19 BMAGIC Convener Meeting
  - Feb 26 Community Workshop, George Davis Senior Center
  - Mar 2 Black Cuisine Festival
- Mar 6 Bayview CAC Transportation Summit
- 🔶 Mar 11 Shipyard CAC

Mar 12 - Westbrook Tenant Meeting

Mar 13 - Hunters Point West Tenant Meeting

**Mar 14 - Hunters Point East Tenant Meeting** 

Mar 20 - Bayview Environmental Justice Task Force

★ Mar 21 (TBD) – Youth Summit

= Public Meeting/Event

Galtrans

M

**SFMTA** 



#### WHAT'S NEXT

### **JUNE/JULY 2019**



### FINAL PROJECT LIST

Community comments



#### PRIORITIZE PROJECTS

What gets built first in the 5 year plan?



### PARTICIPATORY BUDGETING

Vote! Vote! Vote!



#### **SHORT-TERM PROJECTS**

Report back - what's getting built

### FEBRUARY 2019 ADOPT PLAN









#### **Christopher Kidd**

Project Manager Senior Transportation Planner Sustainable Streets Division <u>Email: christopher.kidd@sfmta.com</u> Phone: 415.646.2852

Ariel Ward

Jesse Rosemoore Tori Winters

WHAT'S NEXT

PROJECT T E A M



Engineering

Planning



Mapping

Learn More: https://www.sfmta.com/BayviewCommunityPlan

Read More: <u>http://bit.ly/BayviewPhase1</u>





METROPOLITAN TRANSPORTATION COMMISSION

