




ALTERNATIVE B ONLY Part-Time Transit Lane on eastbound Chestnut from Broderick to Van Ness





New Right Turn Pockets at Steiner (eastbound) and on Fillmore (southbound)

0-7010

-3

Stei

D

St

Ω.

D

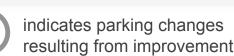
er

U,

-3)

ALTERNATIVE A









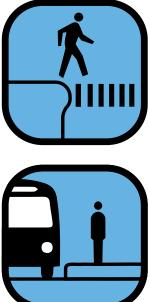
0-7020 -15:7AM-10AM only -3

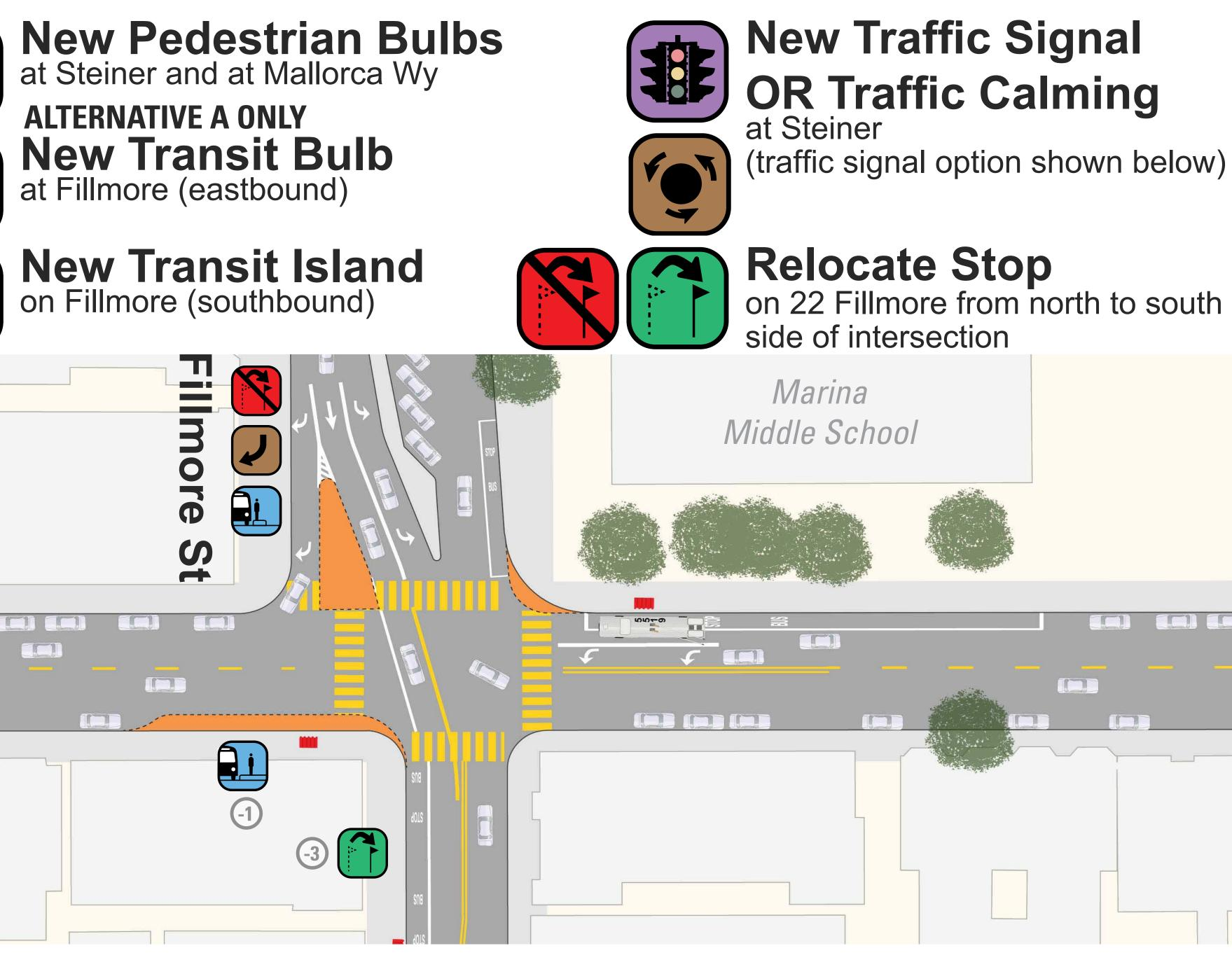
indicates parking changes resulting from improvement

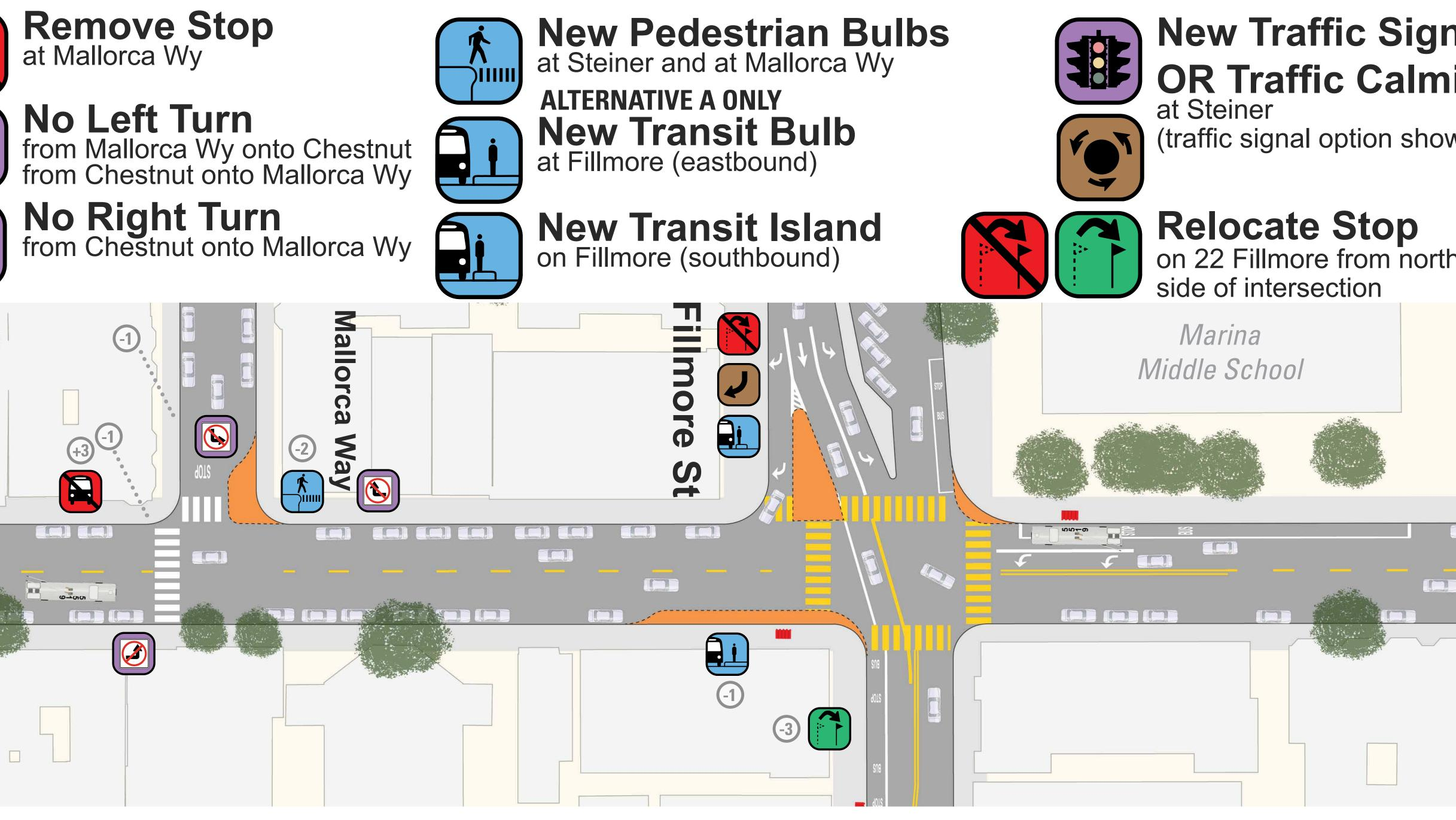
West to Marina District

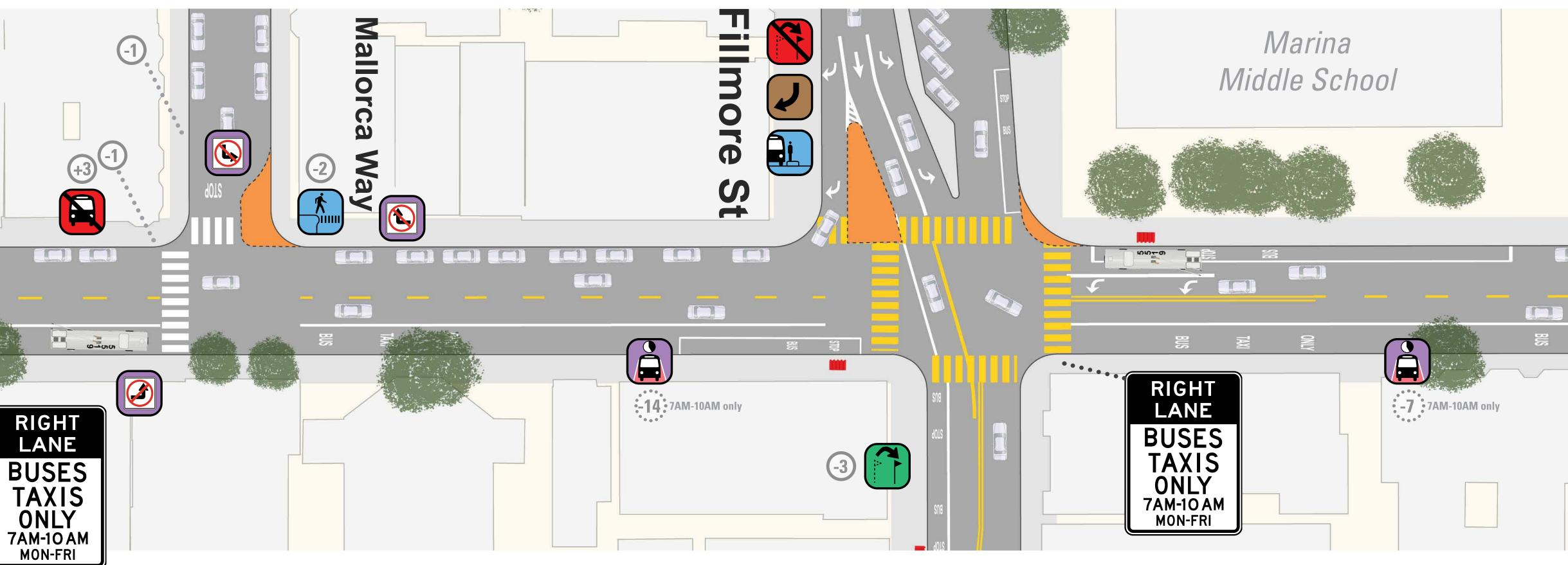










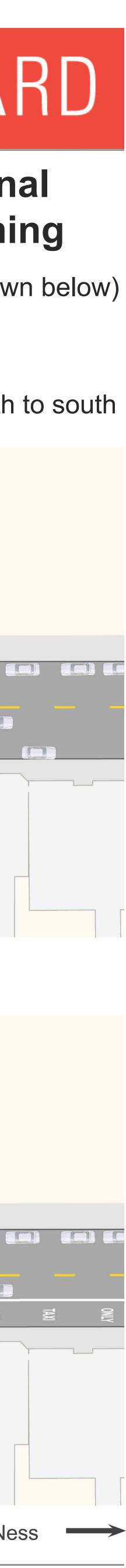


March 4, 2015 Fort Mason

MUNIFORWARD

East to Van Ness





Proposal Detail: Webster to Buchanan



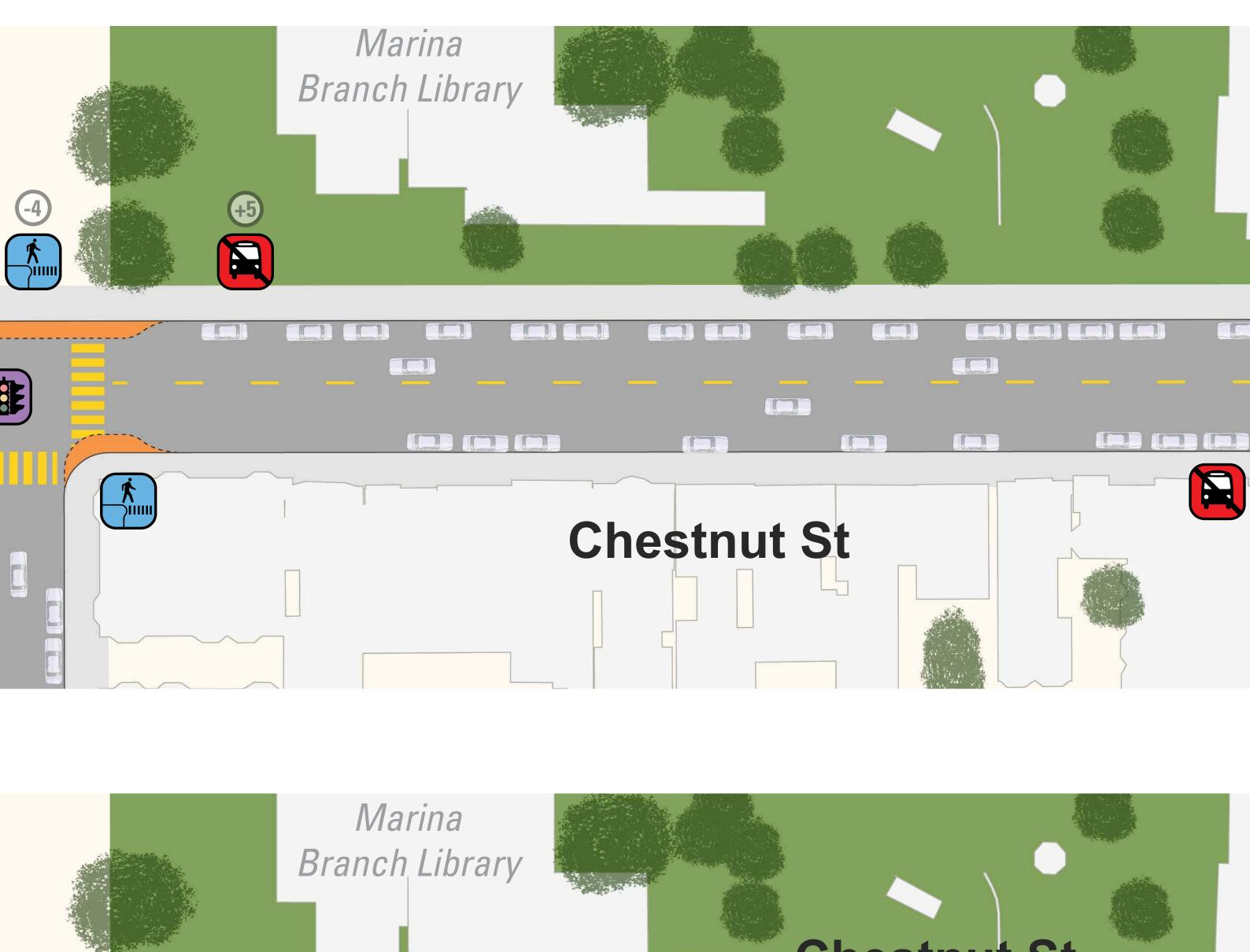
ALTERNATIVE B ONLY Part-Time Transit Lane on eastbound Chestnut from Broderick to Van Ness

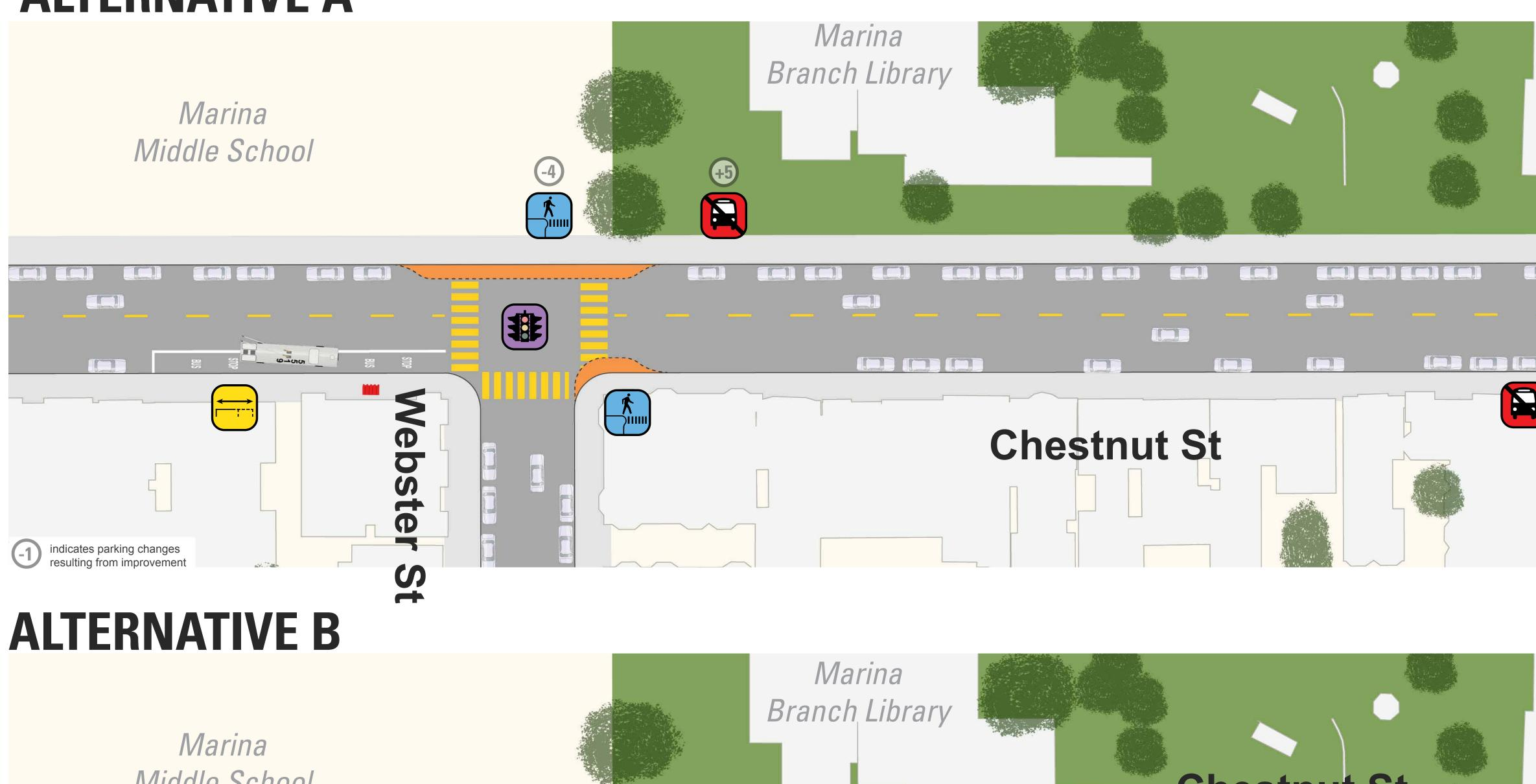


Extend Bus Zone at Webster (eastbound)

ALTERNATIVE A

Marina



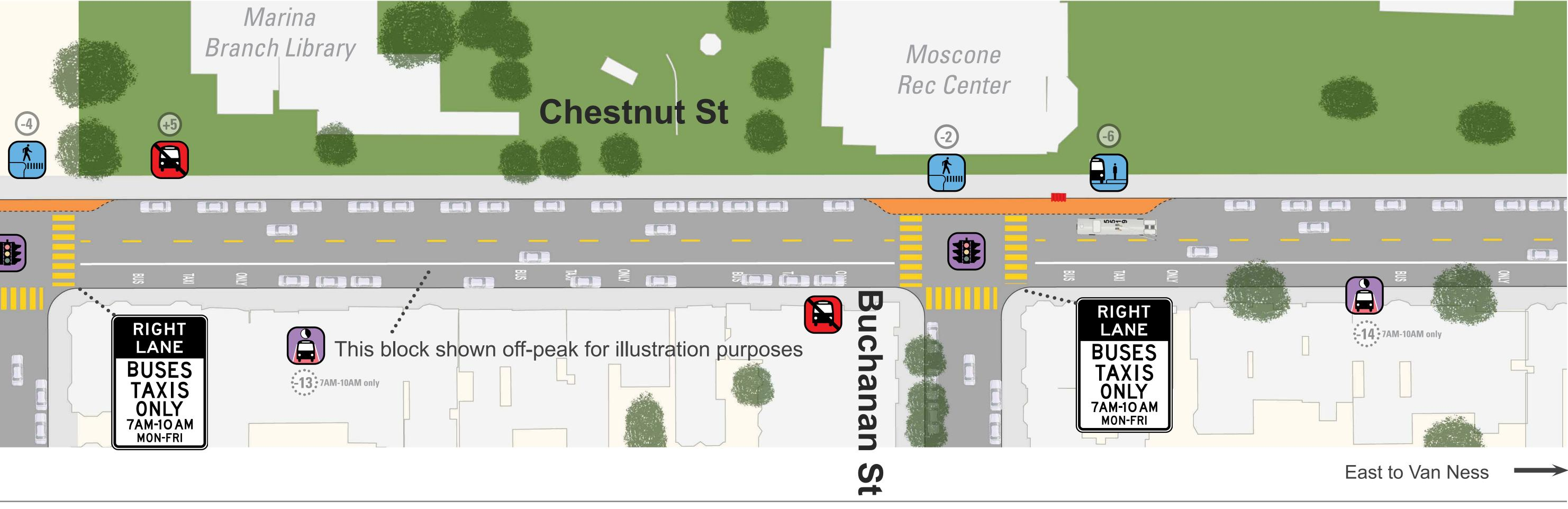


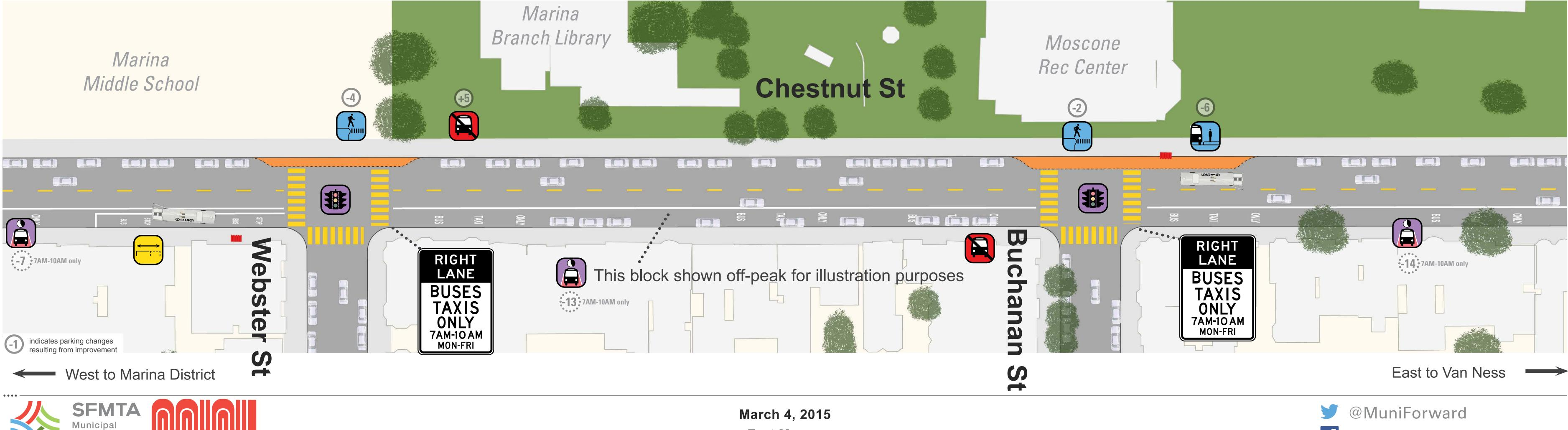


Transportation

Agency







Remove Stops at Webster (westbound) and at Buchanan (eastbound)



New Transit Bulb at Buchanan (westbound)

Fort Mason

MUNIFORWARD

New Pedestrian Bulbs at Webster and Buchanan



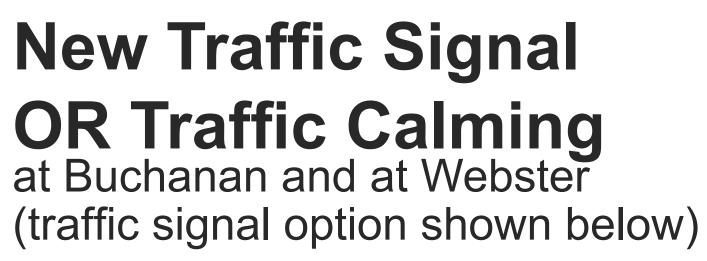


New Traffic Signal OR Traffic Calming at Buchanan and at Webster

Moscone Rec Center (-2) -6 ×. -2 Bu chan 9

facebook.com/muniforward

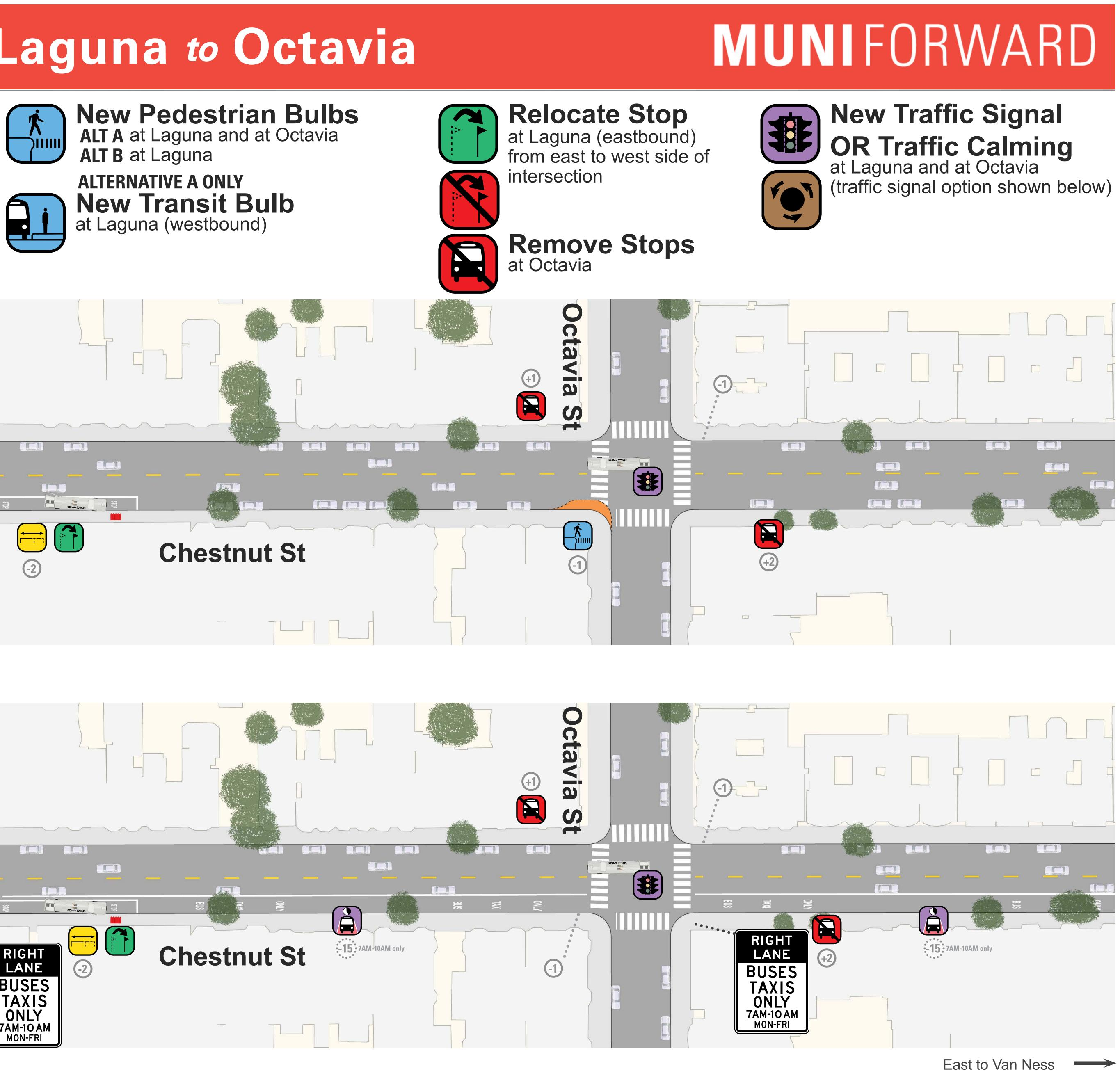


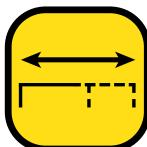


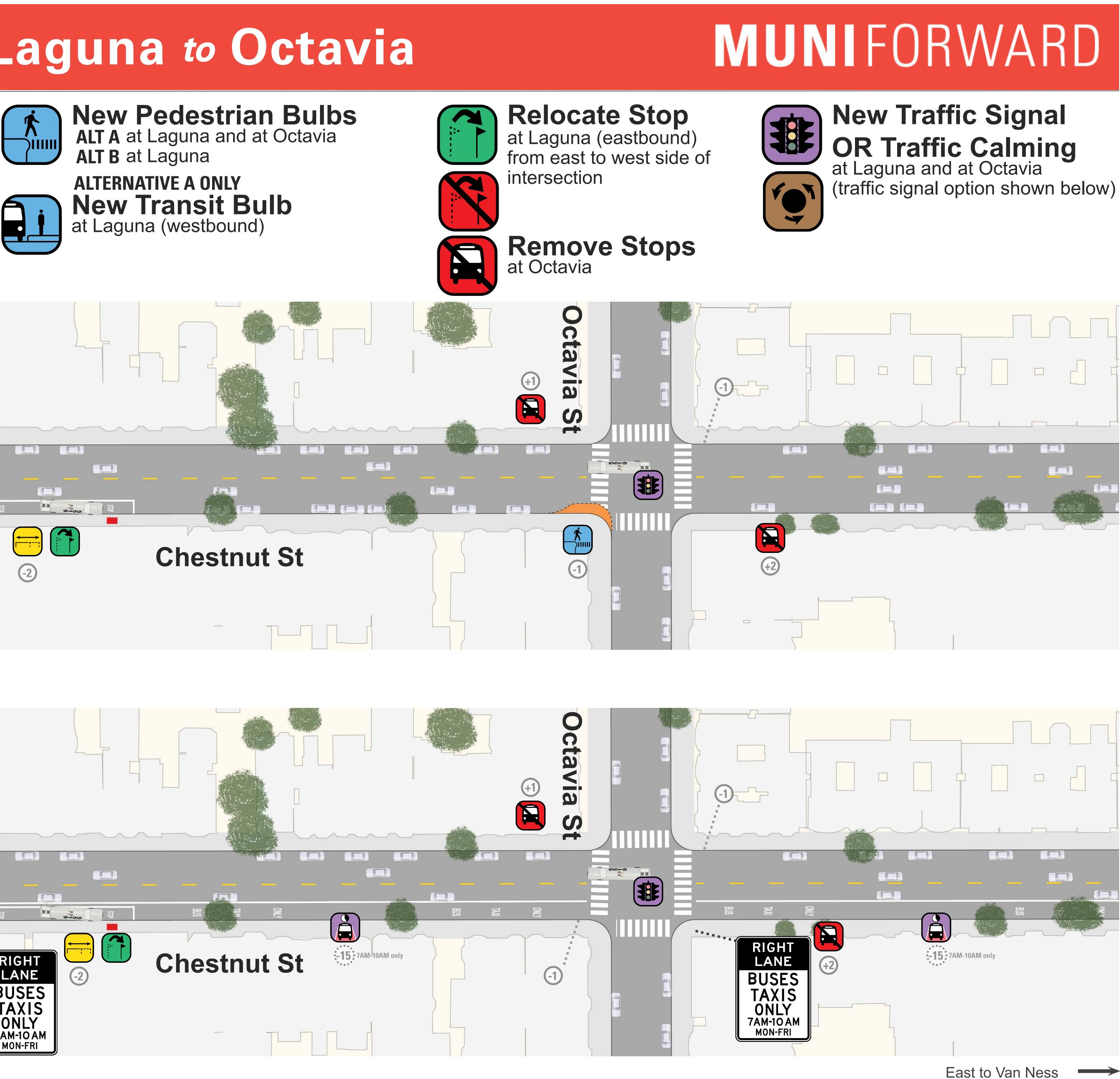


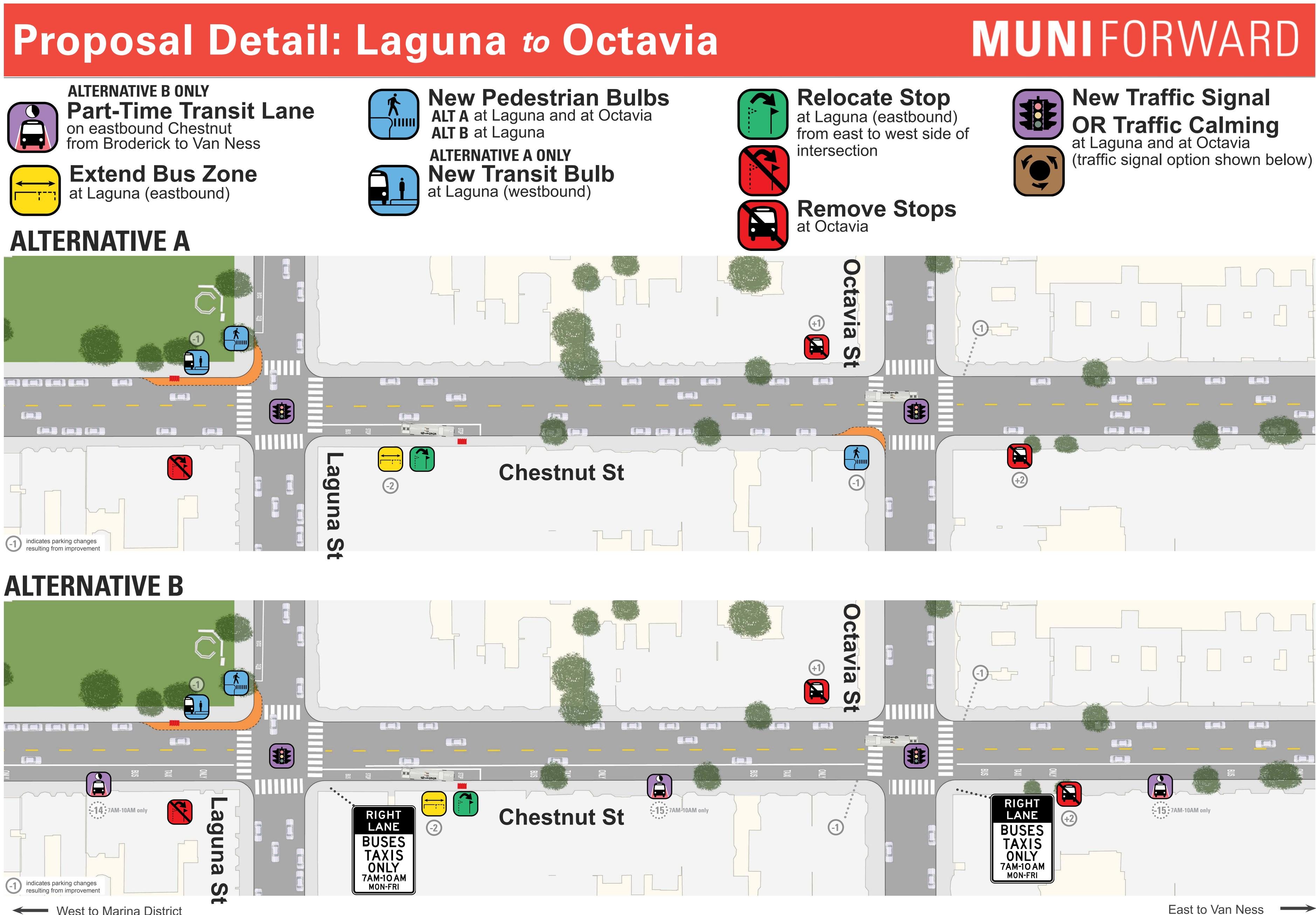


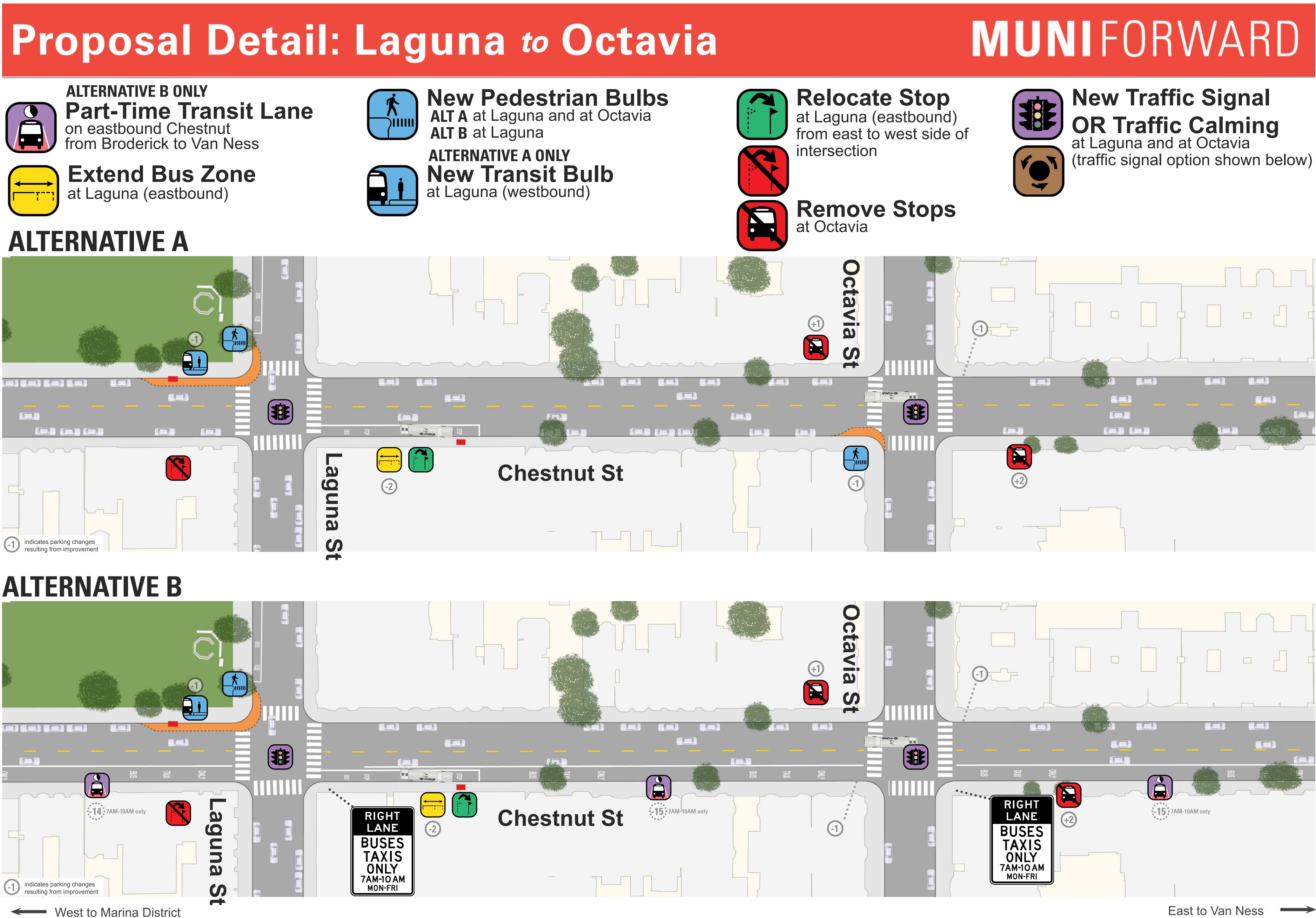
ALTERNATIVE B ONLY













SFMTA Municipal Transportation Agency



March 4, 2015 Fort Mason





Proposal Detail: Gough to Van Ness

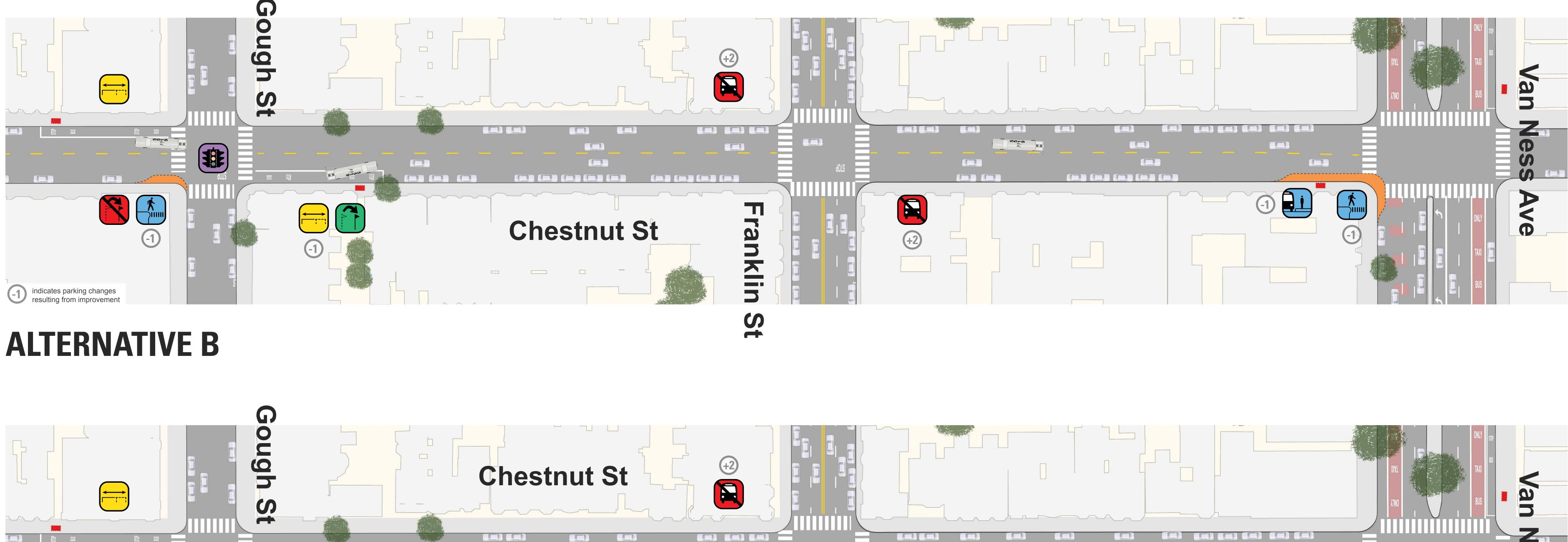


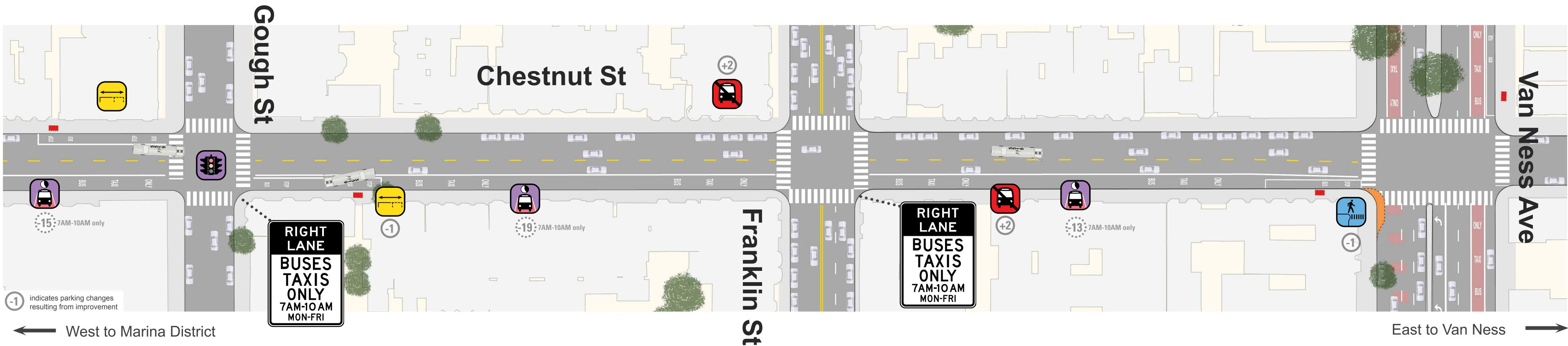
ALTERNATIVE B ONLY Part-Time Transit Lane on eastbound Chestnut from Broderick to Van Ness



Extend Bus Zones at Gough

ALTERNATIVE A











Remove Stops at Franklin

Relocate Stop

at Gough (eastbound) from west to east side of intersection



New Pedestrian Bulbs ALT A at Gough and at Van Ness **ALT B** at Van Ness



ALTERNATIVE A ONLY New Transit Bulb at Van Ness (eastbound)

March 4, 2015 Fort Mason

MUNIFORWARD





New Traffic Signal OR Traffic Calming at Gough

(traffic signal option shown below)

MuniForward facebook.com/muniforward



