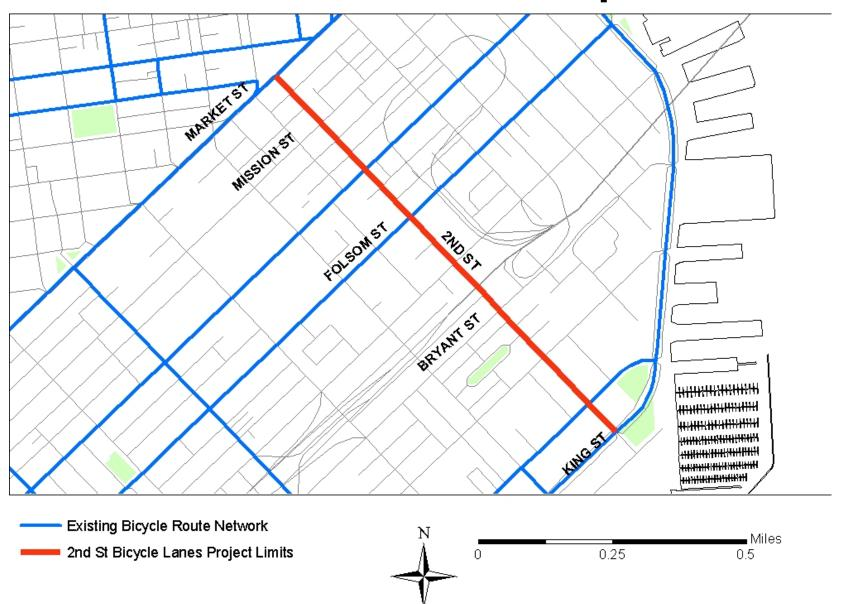


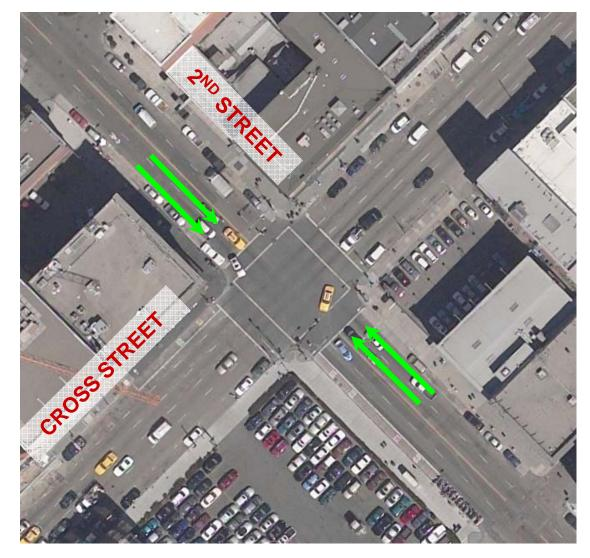
2nd Street Area Map



2nd Street, Market to Harrison

Existing







2nd Street, Market to Harrison

Proposed



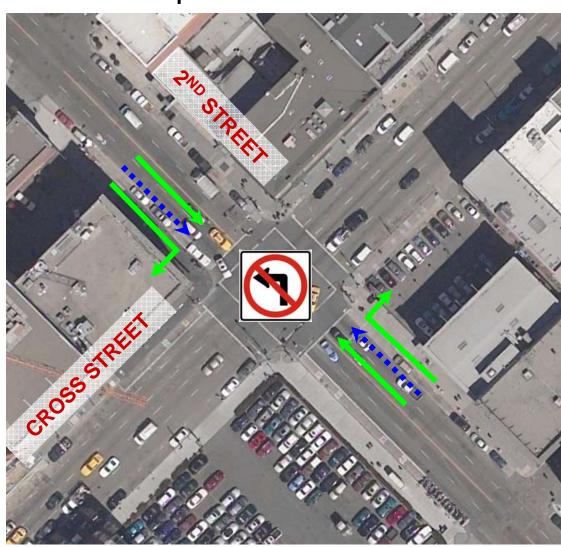


Vehicle Right-Turn Pocket

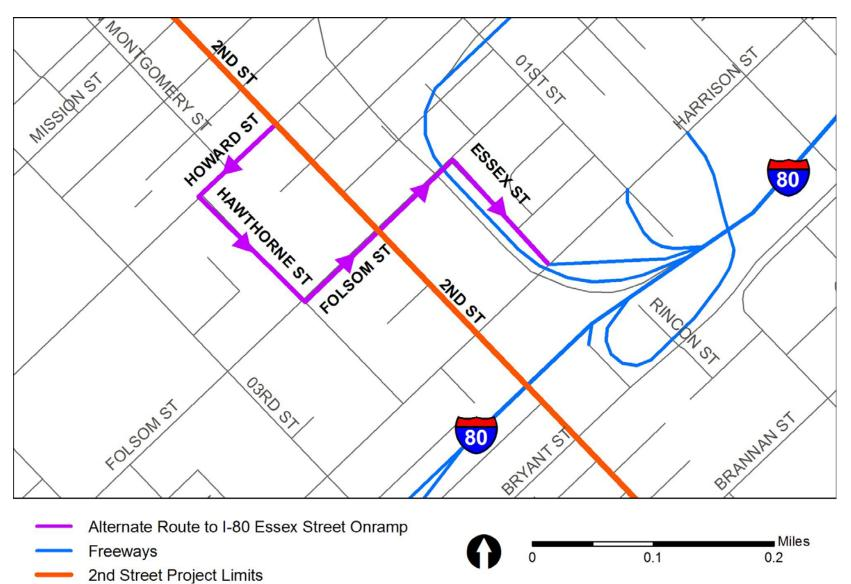


Bicycle Lane





Alternate Route to I-80 Westbound

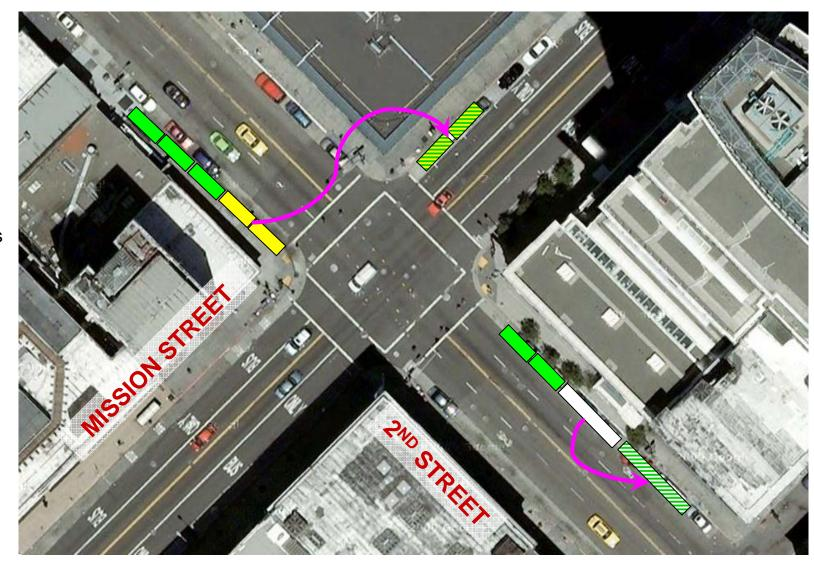


Parking Changes at 2nd/Mission

Remove 9 general metered spaces

Relocate 2 yellow commercial loading zones

Relocate 1 white passenger loading zone

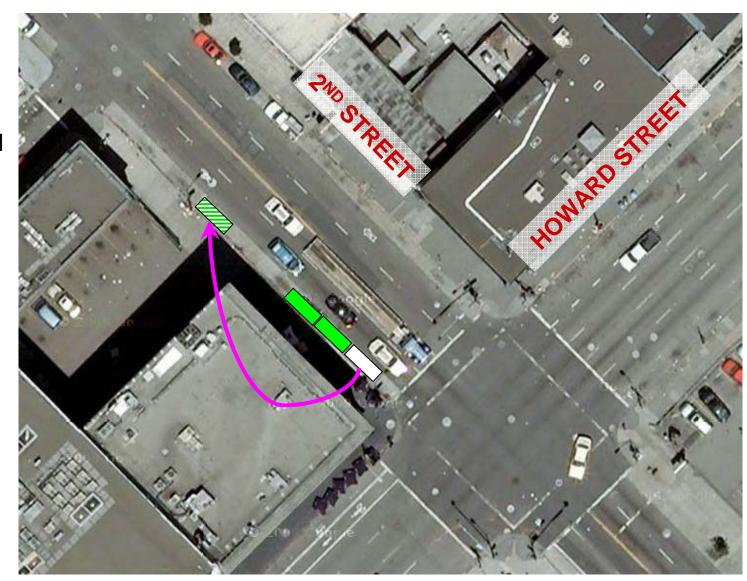




Parking Changes at 2nd/Howard

Remove 3 general metered spaces

Relocate 1 parttime white passenger loading zone





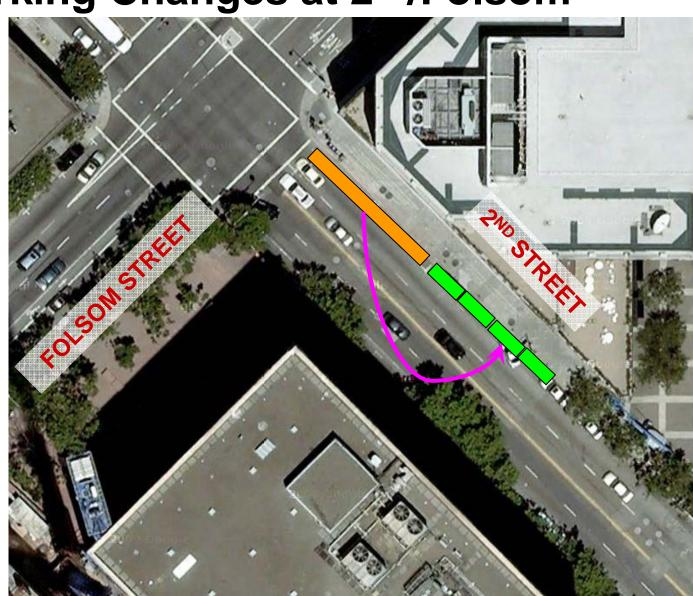


Parking Changes at 2nd/Folsom

Relocate MUNI bus zone for Line 10

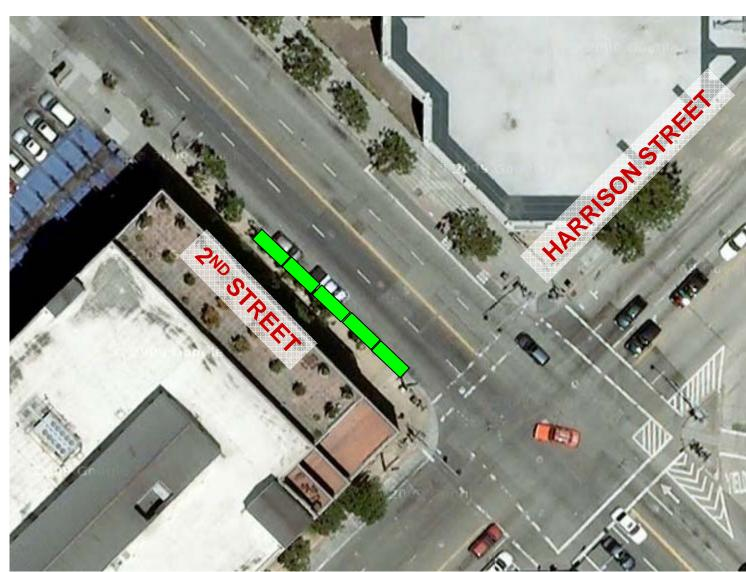
Remove 4 general metered spaces





Parking Changes at 2nd/Harrison

Remove 5 general metered spaces

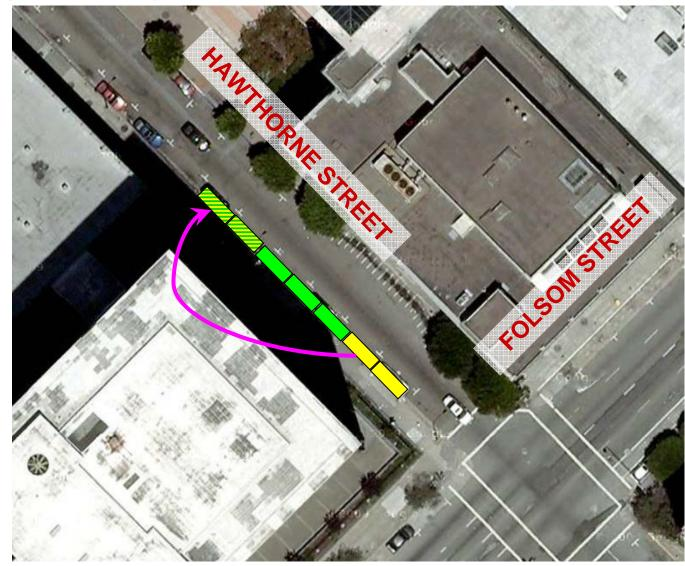




Parking Changes at Hawthorne/Folsom

Remove 5 general metered spaces

Relocate 2 yellow commercial loading zones

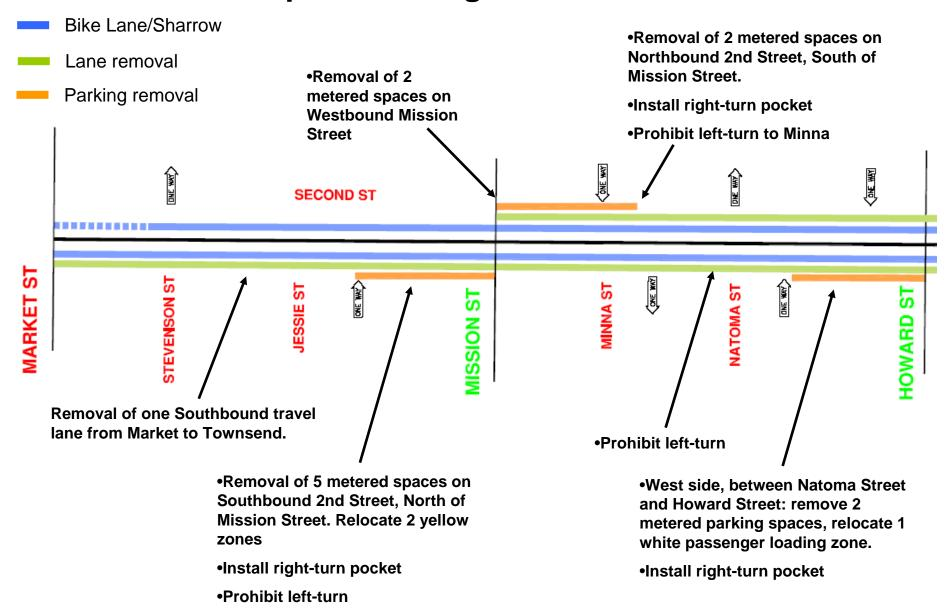




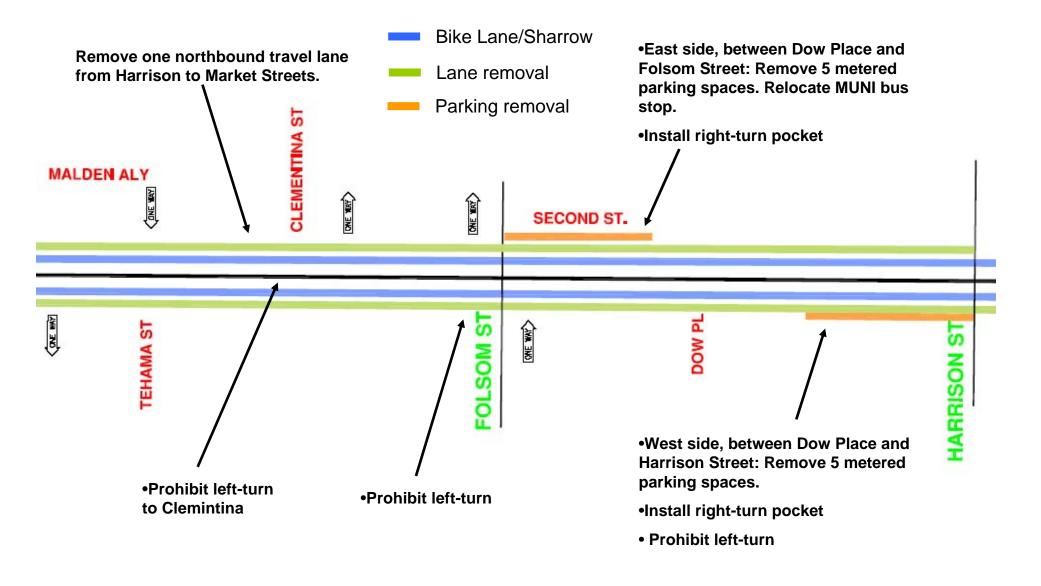
Parking Change Summary

- 2nd Street, Market to Harrison
 - 21 general metered spaces removed
 - 2 yellow commercial loading zones relocated
 - 2 white passenger loading zones relocated
- Hawthorne Street @ Folsom
 - 5 general metered spaces removed
 - 2 yellow commercial loading zones relocated
- Total parking loss = 26 spaces

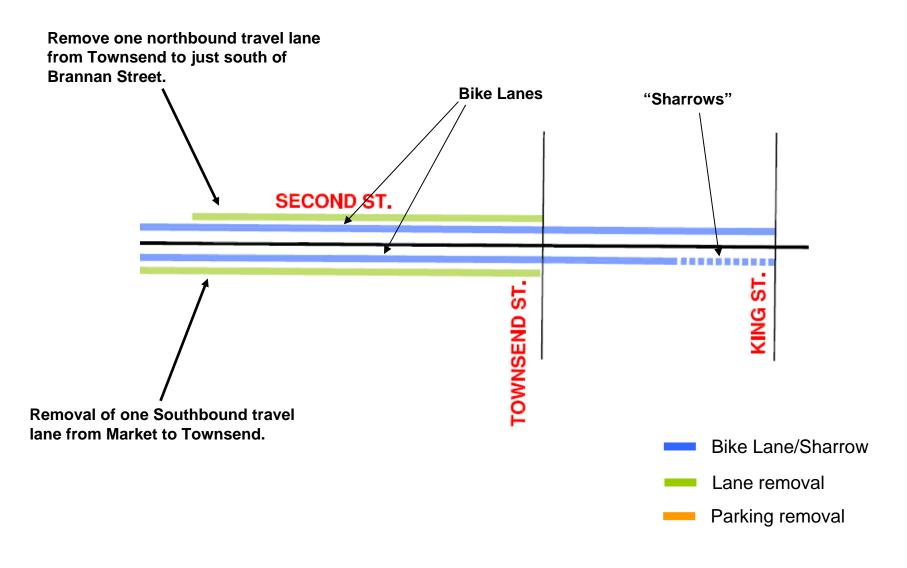
Proposed changes on 2nd Street



Proposed changes on 2nd Street



Proposed parking removal on 2nd Street



Bike Lane/Sharrow Proposed changes on 2nd Street

- Lane removal
- Parking removal

