

Folsom Streetscape Project

2nd Street to Embarcadero

SFMTA Citizens Advisory Council August 4, 2016




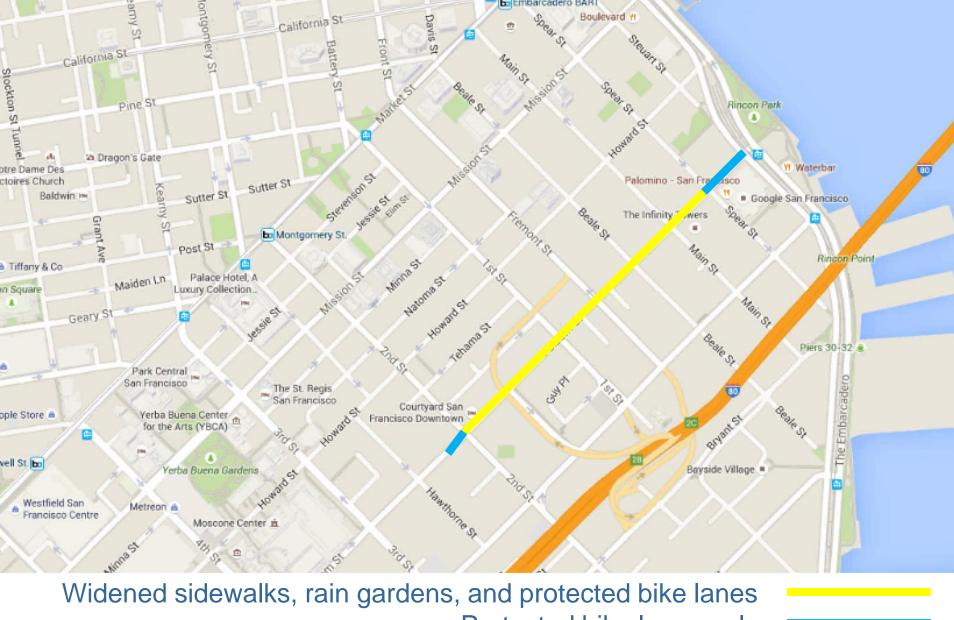






Embarcadero Freeway Terminal Separator Structure





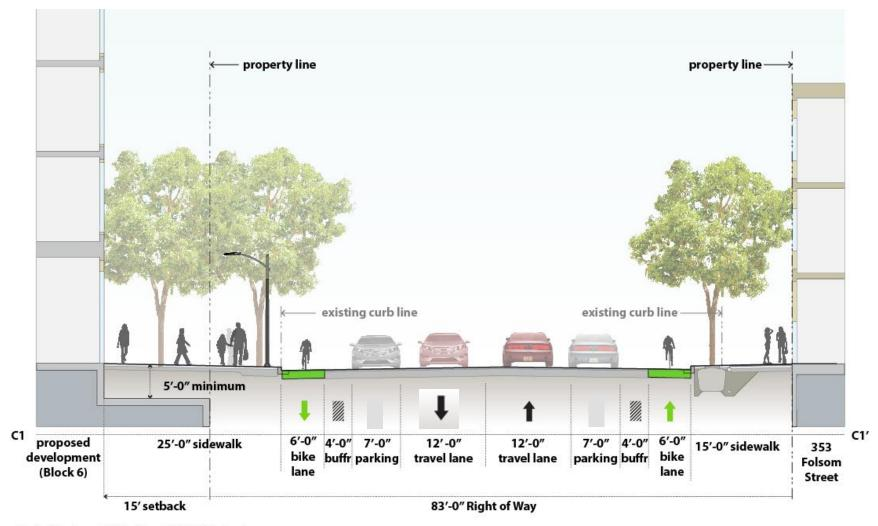
Protected bike lanes only







Folsom Streetscape Final Striping



Typical Folsom St. Section (2018 Striping): Fremont to Beale

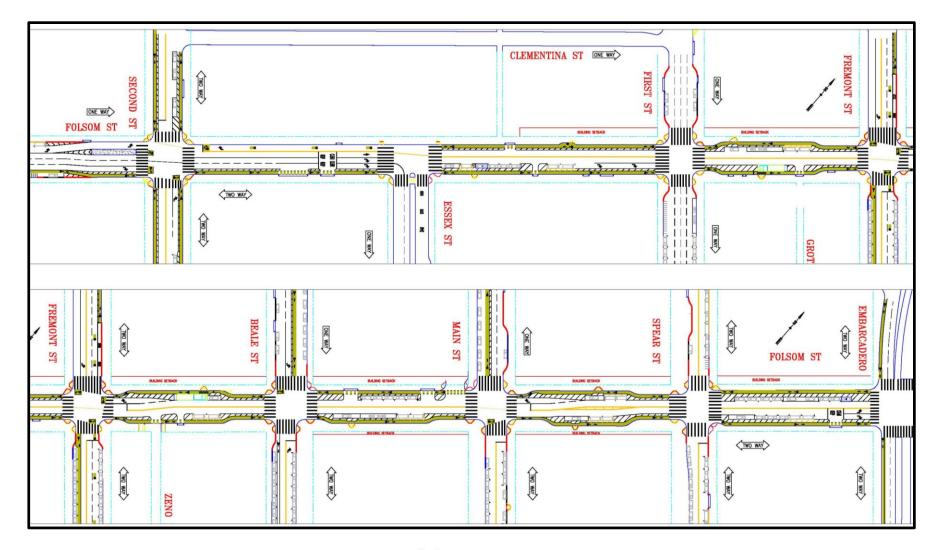








Folsom Streetscape – Second Street to Embarcadero











Project Timeline

1989: Loma Prieta earthquake damages Embarcadero Freeway

Freeway removed

2005: Rincon Hill Plan & Transbay Redevelopment Area adopted

2006: Transbay Streetscape and Open Space Plan

2012: Transit Center District Plan adopted

2013-2015: Design refinement

2016: Legislation

2017: Folsom Street construction

2018: Completion



1991:

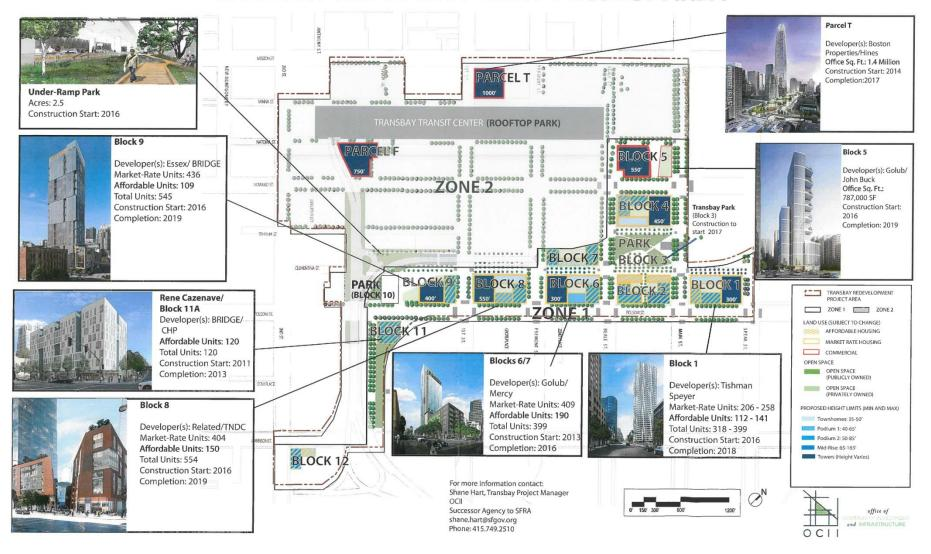






Development Blocks: 1, 6, 8, 9, and 201 Folsom

TRANSBAY REDEVELOPMENT PROJECT AREA



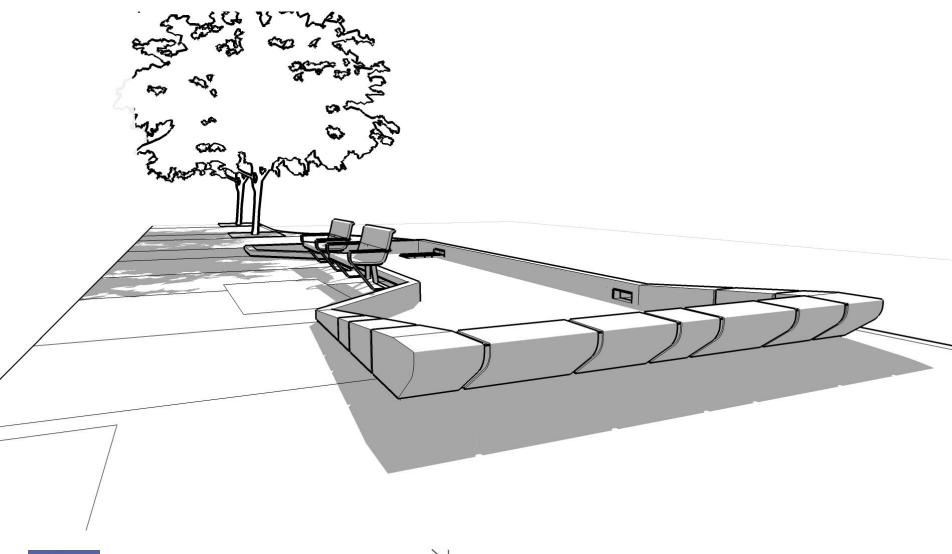








Folsom Streetscape











Folsom Streetscape

8'-0" WIDE GRANITE BAND



Granite Paver 12"x48"x1.5" Coldspring granite Academy Black Thermal Finish on top surface Sawn sides and bottom Mortar set on concrete subslab



CONCRETE PAVING WITH INTEGRAL COLOR



Davis Colors - Sierra 61078
Sawcut control joints
Medium sandblast finish



PERMEABLE GRAVEL AT TREE PIT



Resinset Gravel
Gravel-lok
5'-6" x 8'-0" area at street trees
Dove Grey Pebbles





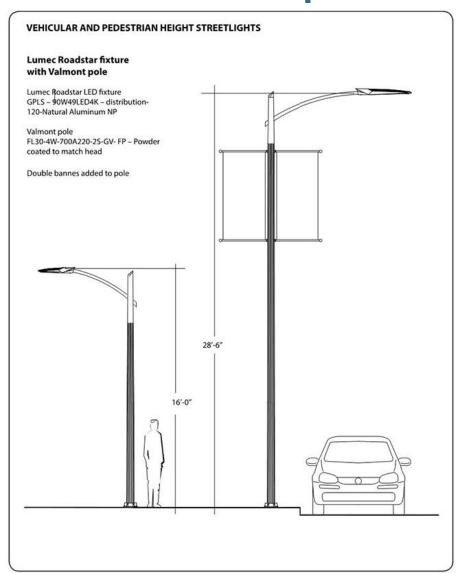








Folsom Streetscape





LOPHOSTEMON CONFERTUS

Brisbane Box









