# Embarcadero Enhancement Program Advisory Group (EEAG)



# **Agenda**

Note: This meeting is being recorded.



#### **Advisory group overview**

- Introduction
- Goals and purpose

#### **City staff presentations**

- Embarcadero Enhancement Program overview
- Central Embarcadero update + evaluation plan
- Potential promenade use regulations

### 3. Advisory group open discussion

- Introductions & Quick-build 'first impressions'
- Other Embarcadero feedback/questions

#### **Identify next steps**

# **Advisory group**

#### Goals

- Bring together stakeholders to discuss transportation projects along the Embarcadero waterfront (listen to each other)
- Support accountable, transparent decision-making

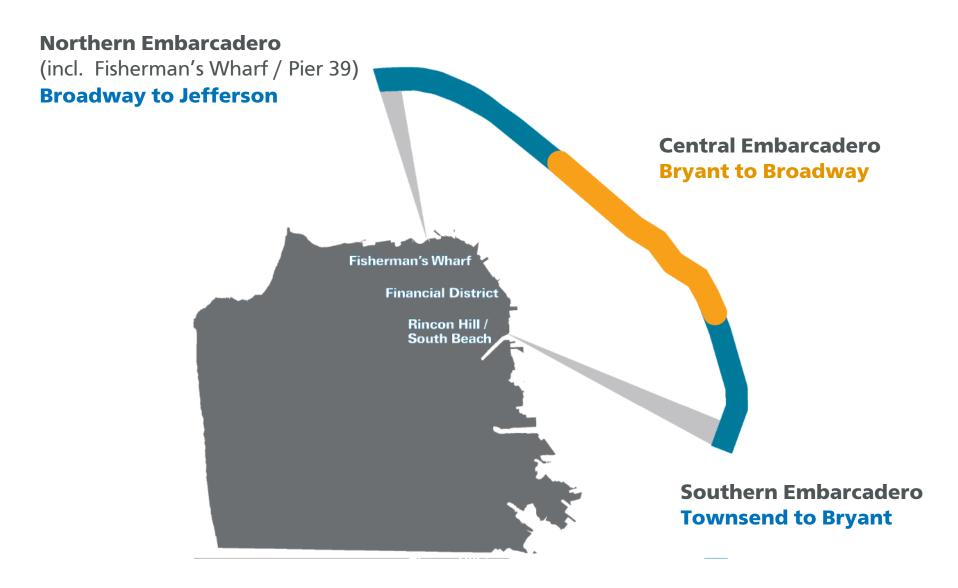
#### **Objectives**

- To start: Guide evaluation of Central Embarcadero Quick-Build; confirm arrangement to guide capital phase
- Building to: Gather feedback on further transportation improvements along the Northern and Southern Embarcadero

#### **Meeting guidelines**

- Be courteous and inquisitive
- Keep comments brief and constructive; consider using chat
- · Raise hand to speak, introduce yourself, mute when not speaking

### **EEP overview**



### **EEP overview**

**Quick-Build phase Central Embarcadero Embarcadero Enhancement Safety Project Program** Capital phase **Northern Ongoing coordination Embarcadero** Circulation studies + potential Pier 33 SF Waterfront Resiliency quick-build Program (WRP) Development review + Southern adjacent city projects **Embarcadero** Future project w/ Shared mobility programs Port development Muni capital planning + operations

#### Embarcadero Enhancement Program

### **Northern Embarcadero**



**Embarcadero at Beach/Stockton streets** 



Embarcadero quick-build at Pier 35

Supplemental data + circulation studies

- Signal timing update (to North Point only)
- Potential quick-build at Pier 33 (NB only)

**Target Completion** 

2022/23



- Planning-level analysis / coordination with WRP
- Potential targeted investments in transit, intersection safety

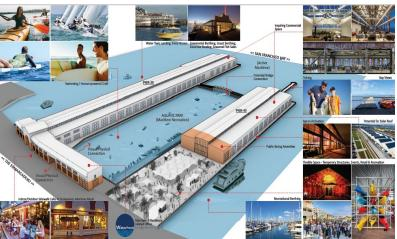
**TBD** 

### Embarcadero Enhancement Program

### **Southern Embarcadero**



Concept rendering: Piers 30-32, Seawall Lot 330 development



SFMTA preliminary engineering (cont.)

 Ongoing stakeholder meetings & developer coordination Target Completion

2022/23



- Pier & seawall lot project development(s)
- Extended bikeway, onstreet loading zones, other safety upgrades

**TBD** 

Concept rendering: Piers 38-40 development

### Embarcadero Enhancement Program

### **Central Embarcadero**

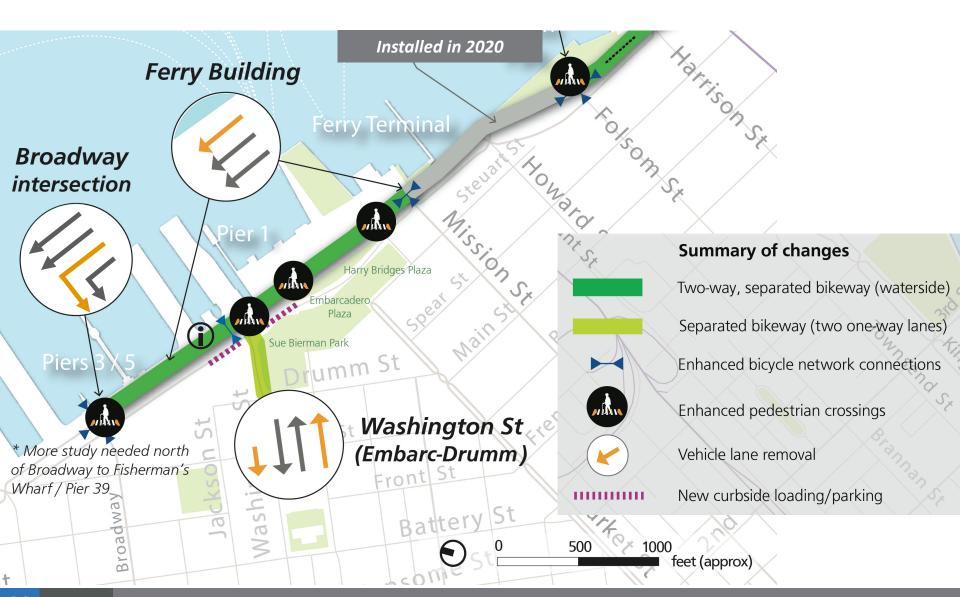








### **Quick-build overview**



### Bikeway flexible for farmers' market



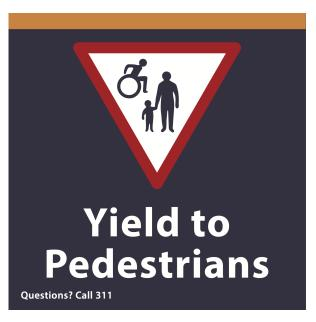
**Typical layout** 


During market load-in/out (1 hr early morning + 1 hr afternoon)

# More changes coming

- More flexible posts at intersections to dissuade people from driving/loading in the bikeway and crosswalks
- Green bikeway paint for the full Ferry Building frontage to better delineate space in this high-activity area
- Bike/scooter parking hubs near the Ferry Building to consolidate and expand racks
- Curb ramps to improve accessibility at floating load zones
- Promenade safety signs to encourage people to use the bikeway and promote more considerate behavior
- In development: signal timing changes along corridor

# Promenade safety signs







### **Coming in May**

# **Further messaging**

- Refreshed A-frames
- Short safety videos for social media
- Project email/website updates





### **Evaluation framework**

#### 1. Central Embarcadero project goals

- Build a safer Embarcadero for all users
- Improve connections btw the waterfront, neighborhoods, region
- Elevate the Embarcadero's role as a valued destination
- Invest in critical infrastructure to support renewal and recovery



#### 2. SFMTA quick-build evaluation program



#### 3. Feedback

**Port Commission** 

Advisory group

Stakeholder groups

Greater public



Central Embarcadero evaluation performance measures

# **Evaluation plan**

 Outlines key questions Standard Standard and performance measures Standard Standard Standard 16 performance Choo x-walk, Clay St, One Weekday 2-He SOP 12 (med) measures to be evaluated SOPS Clay St Crazzwalk Will use SFMTA standard SOP 8 zauthbaund Narthbaund operating procedures" for data collection What offects door the bikeway have an Ferry Buildin aperations?

# Example performance measures

#### Safe behavior

- Are bike and scooter riders yielding at crosswalks?
- Are people driving yielding at 'conflict zones' (e.g., driveways)?

#### **Mobility**

- Has vehicle travel time changed?
- How is the performance of the Broadway intersection?

#### **Effective design**

- Are bike and scooter riders moving off the promenade into the bikeway?
- Are bike and scooter riders stopping at bicycle traffic signals?
- How are the 'floating' loading zones being used?

#### **Ease of navigation**

- Are loading/parked vehicles blocking x-walks, bikeway, travel lanes?
- What effects does the bikeway have on Ferry Building operations?

#### **Perception of safety**

Do people feel safer / more comfortable with the changes?

# **Broadway layouts**

#### **Approved by Port Commission for initial** implementation



- Two through lanes is consistent with the rest of the corridor
- Left-turn pocket is susceptible to overflowing during peak traffic
- Reduces vehicle access to destinations via westbound Broadway

### Possible 'field test' pending Port **Commission approval**

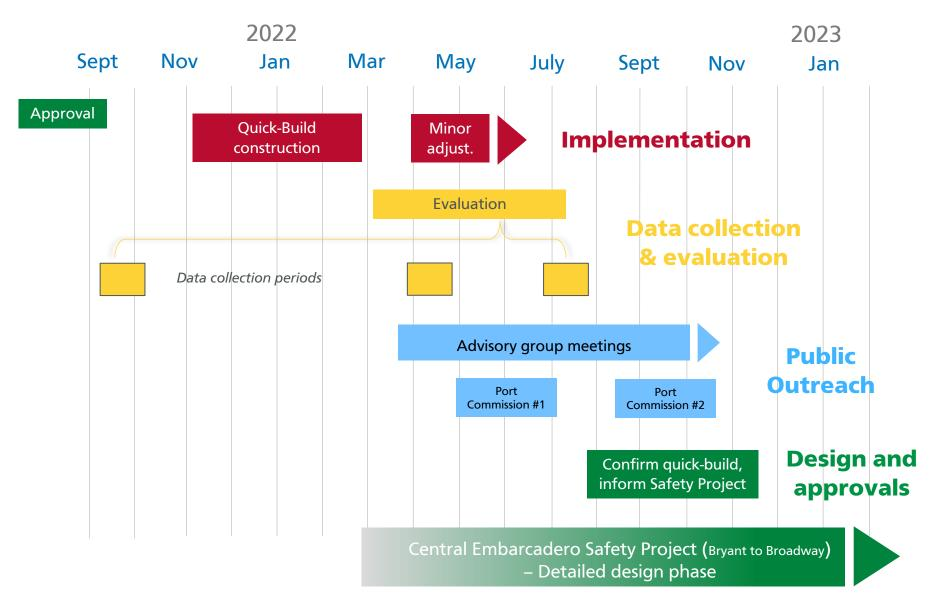


- Per traffic models, performs more efficiently than other two options
- Extends protected bikeway through intersection
- Requires drivers to merge from two through lanes into one



- Flexible center lane is easy to navigate
- Northbound and southbound traffic cannot move at the same time
- Per traffic models, this creates significant congestion

### **Central Embarcadero timeline**



# Promenade regulations

- Current Port Code: Motorized devices (bikes and scooters) are not permitted on the promenade
- **Potential Change to Port Code:** No bicycles on the promenade where adjacent to a two-way protected bike lane
  - Consistent with policy for City sidewalks
  - Those 12 years and under would still be allowed to ride on the promenade

### 'First impressions' + other feedback

#### **Rules of engagement**

- Raise your hand to speak; we'll call on you
- Introduce yourself + affiliation (and favorite waterfront lunch spot)
- You may also use the chat to ask questions

#### Rounds of feedback

#### 1. Central Embarcadero

- Where are things working / not working?
- Are we studying the right things?

#### 2. Other waterfront priorities + issues

# Next meetings

- **June** Review Central Embarcadero evaluation results and recommendations for adjustments / 'field test' at Broadway
- **Late summer 2022** (placeholder) Central Embarcadero detailed design and Northern Embarcadero follow-up
- **Fall 2022** (placeholder) Southern Embarcadero follow-up











