22 Fillmore Project: Church to Guerrero

MUNIFORWARD

Project Design Elements

at Guerrero

(both directions)



Left-Turn Restrictions
at Dolores
(both directions, M-F 7-9AM, 4-7PM)

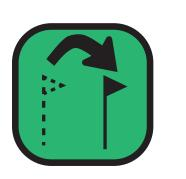


Transit Lane on 16th St (westbound)



Remove Stops at Guerrero (both directions)

Approved Relocation of Stops at Dolores (both directions)

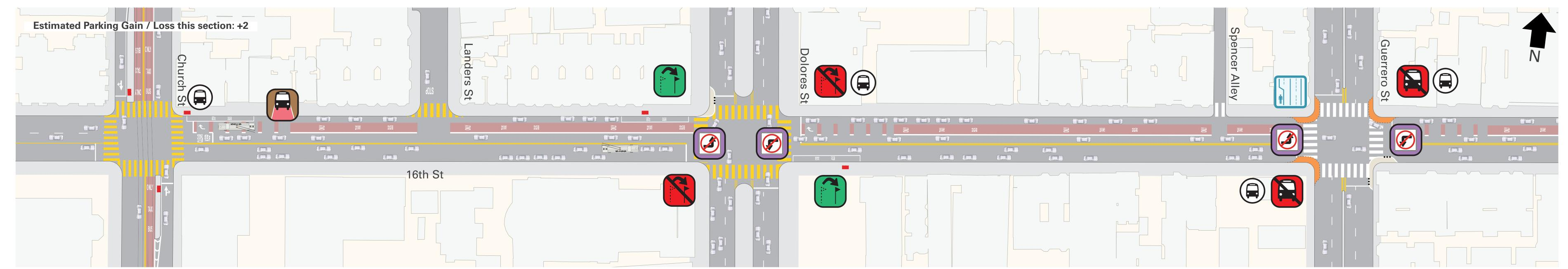


New Location



Current Location





East to Mission Bay



All signalized intersections on this corridor include pedestrian countdown signals and continental crosswalks.



Pedestrian Bulbs

added at key locations shown in orange

West to Castro District

22 Fillmore Project: Albion to Capp

MUNIFORWARD

Project Design Elements

(both directions)

at Capp




Left-Turn Restrictions at Valencia

(both directions, M-F 7-9AM, 4-7PM)



Transit Lane on 16th St (westbound)



Approved Relocation of Stops

at Valencia (both directions)



New Location

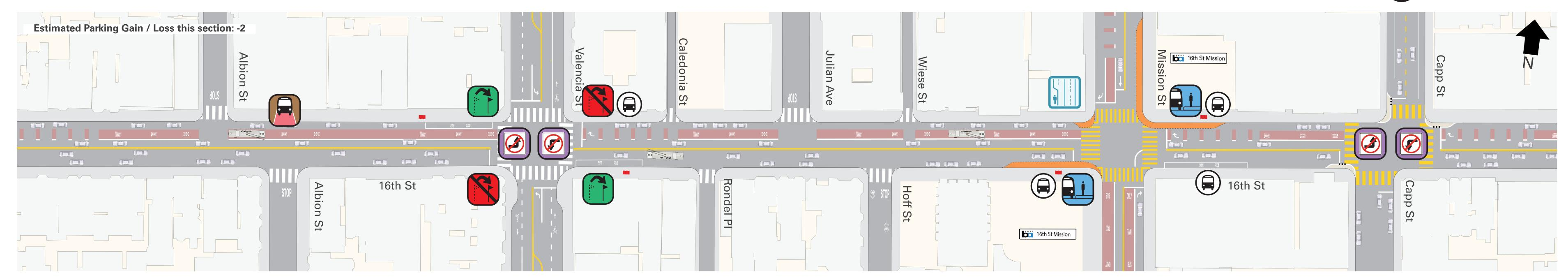


Current Location

Note: Relocation to be determined based on existing parklets and community outreach.



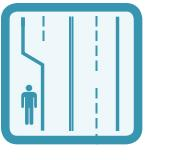
Existing Stop



East to Mission Bay



All signalized intersections on this corridor include pedestrian countdown signals and continental crosswalks.



Pedestrian Bulbs

added at key locations shown in orange

West to Castro District

22 Fillmore Project: S Van Ness to Harrison

MUNIFORWARD

Project Design Elements



Left-Turn Restrictions

at Shotwell (both directions, M-F 7-9AM, 4-7PM)



Traffic Signal at Shotwell



Transit Lane on 16th St (westbound)

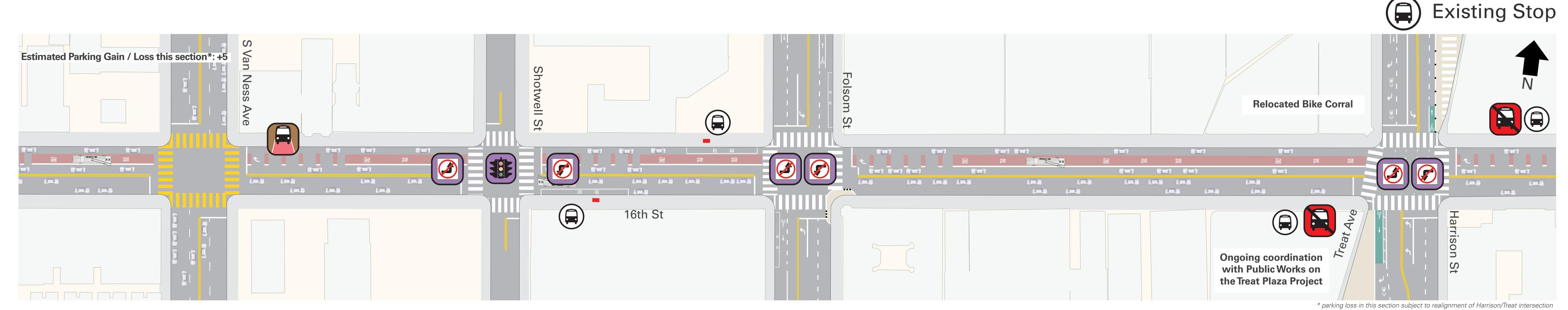


at Folsom

(both directions)

at Harrison

(both directions, except Muni)



West to Castro District

All signalized intersections on this corridor include pedestrian countdown signals and continental crosswalks.

Pedestrian Bulbs added at key locations shown in orange

East to Mission Bay

22 Fillmore Project: Alabama to Potrero

MUNIFORWARD

Project Design Elements



Left-Turn Restrictions

at Alabama

(both directions, M-F, 7-9AM, 4-7PM)



Transit Lanes on 16th St (both directions)



Right Turn Pocket at Potrero



Transit Bulb at Potrero

at Florida

(both directions, M-F, 7-9AM, 4-7PM)

at Bryant

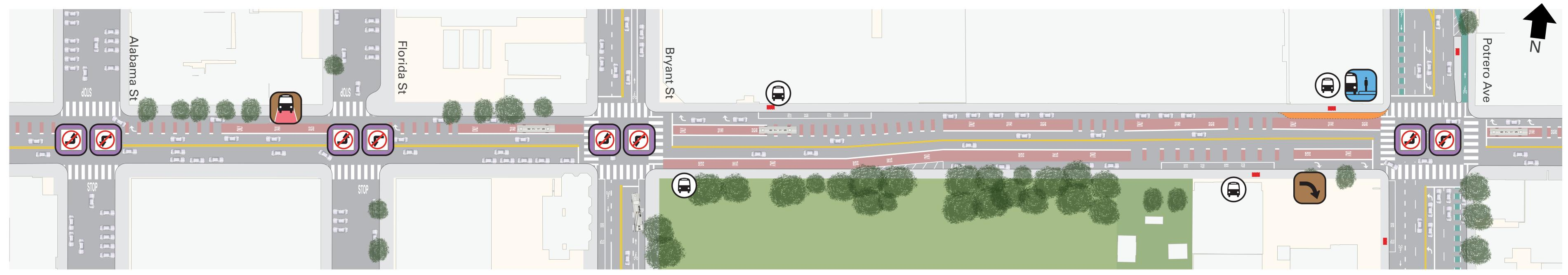
(both directions, M-F, 7-9AM, 4-7PM)

at Potrero

(both directions, except Muni)



East to Mission Bay



West to Castro District

All signalized intersections on this corridor include pedestrian countdown signals and continental crosswalks.

Pedestrian Bulbs added at key locations shown in orange