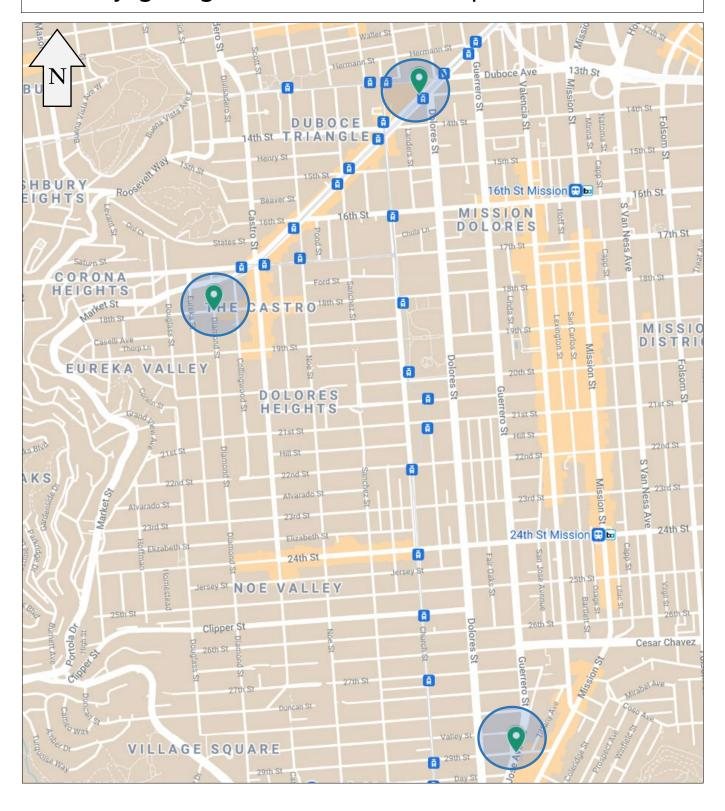

SFMTA - TASC SUMMARY SHEET

PreStaff_Date: 9/23/2021			
_	Public Hearing (No objections:
Requested_by: SFMTA Handled: Jeffrey Banks	Public Hearing F	Regular	Item Held:
Section Head: MS PS for MS	Informational / C	Other	Other:
Location: Various locations in Sup	pervisor District 8		
Subject: Red zones			
PROPOSAL / REQUEST: ESTABLISH - RED ZONES			
Diamond Street, east side, from 18th Stre	eet to 21 feet southerly (re	emoves Ger	neral Metered Parking space #101)
Market Street, north side, from Reservoir #2044)	Street to 31 feet easterly	(removes (General Metered Parking space
Market Street, north side, from 144 feet to space #2030)	o 164 feet east of Reserv	oir Street (re	emoves General Metered Parking
29TH Street, north side, from San Jose A G)	venue to 23 feet easterly	(removes (Green Metered Parking space #46-
Proposing four new red zones with meter (HIN) Daylighting project.	removal for daylighting	as part of th	e Citywide High Injury Network
Supervisor District 8			
Jeffrey Banks, jeffrey.banks@sfmta.com			
BACKGROUND INFORMATION / CO SFMTA is working to improve pedestrian Project is daylighting intersections to imp	safety on the high-injury		
Proposal removes a total of three genera Kniha, the green metered parking space needed.			
Proposal adds a total of 4 red zones.			
HEARING NOTIFICATION AND PR	OCESSING NOTES:		IMENTAL CLEARANCE BY: □ Attached □ Pending
CHECK IF PREPARING SEPARATE	SFMTA BOARD CAL	ENDAR ITI	EM FOR PROPOSAL:

HIN Daylighting - District 8 Metered Spaces



Diamond Street, east side, from 18th Street to 21 feet southerly



Market Street, north side, from Reservoir Street to 31 feet easterly



Market Street, north side, from 144 feet to 164 feet east of Reservoir Street



 29^{TH} Street, north side, from San Jose Avenue to 23 feet easterly



Geographic Extent: 25818000: 18TH ST at DIAMOND ST

Spatial Intersect: SFMTA Intersection Related (<=20ft or <=150ft if Rear End)

Data Range: 04/01/2016 to 03/31/2021

Pull Date: 7/28/2021

Collision/Party/Victim Table Showing 1 to 5 of 5 entries

Count of Fatal Collisions: 0

Count of Non-Fatal Injury Collisions: 5

Total Count of Fatal/Non-Fatal Injury Collisions: 5

Case ID	Collision Date	Collision Time	Day of Week	Primary Road	Secondary Road	Distance	Direction	Party 1 Type	Party 1 Direction of Travel	Party 1 Movement Preceeding Crash	Party 2 Type	Party 2 Direction of Travel	Party 2 Movement Preceeding Crash	Vehicle Code Violation	Highest Degree of Injury	Type of Collision	Motor Vehicle Involved With	Weather	Lighting
190740982	10/02/2019	19:26	Wednesday	DIAMOND ST	18TH ST	0	Not Stated	Driver	South	Proceeding Straight	Pedestrian	West	Proceeding Straight	CVC 21950(a)	Injury (Complaint of Pain)	Vehicle/ Pedestrian	Pedestrian	Clear	Dark - Street Lights
190634636	08/27/2019	08:45	Tuesday	DIAMOND ST	18TH ST	0	Not Stated	Driver	Not Stated	Proceeding Straight	Driver	North	Proceeding Straight	CVC 22450(a)	Injury (Complaint of Pain)	Broadside	Motor Vehicle on Other Roadway	Clear	Daylight
190110216	02/13/2019	17:20	Wednesday	DIAMOND ST	18TH ST	0	Not Stated	Bicyclist	South	Proceeding Straight	Driver	West	Proceeding Straight	CVC 21201(a)	Injury (Complaint of Pain)	Broadside	Bicycle	Raining	Dusk - Dawn
171000537	12/11/2017	06:59	Monday	18TH ST	DIAMOND ST	0	Not Stated	Driver	West	Stopped In Road	Pedestrian	North	Proceeding Straight	CVC 21950(a)	Injury (Other Visible)	Vehicle/ Pedestrian	Pedestrian	Clear	Dusk - Dawn
170707015	08/30/2017	11:55	Wednesday	18TH ST	DIAMOND ST	0	Not Stated	Driver	North	Proceeding Straight	Driver	West	Proceeding Straight	CVC 21806(a)	Injury (Complaint of Pain)	Broadside	Other Motor Vehicle	Clear	Daylight

Geographic Extent: 25818000: 18TH ST at DIAMOND ST

Spatial Intersect: SFMTA Intersection Related (<=20ft or <=150ft if Rear End)

Data Range: 04/01/2016 to 03/31/2021

Pull Date: 7/28/2021

Metadata Information

Collision Filters

Database Source: TransBASESF.org
Database Pull Date: 7/28/2021
Collision Level: Injury Collisions
Boundary: 25818000: 18TH ST at DIAMOND ST
Collision Dates: 04/01/2016 to 03/31/2021
Collision Distance: Any Distance
Collision Distance: Any Distance
Collision Severity Filter(s): No Restrictions
Primary Collision Factor Filter(s): No Restrictions
Collision Type Filter(s): No Restrictions
Intersection/ Midblock: SFMTA Intersection Related (<=20ft or <=150ft if Rear End)

Party Filters

Party Involved Type: No Restrictions
Party Involved Gender: No Restrictions
Party Involved Gender: No Restrictions
Party Involved Age: No Restrictions
Party Involved Age: No Restriction
Party Involved Sobriety: No Restrictions
Party Involved Direction of Travel: No Restrictions
Party Involved Direction of Travel: No Restrictions
Party Involved Safety Equipment 1: No Restrictions
Party Involved Safety Equipment 2: No Restrictions
Party Involved Insurance: No Restrictions
Party Involved Other Associated Factors: No Restrictions

Party Involved Other Associated Pactors : No Restrictions
Party Involved Movement Preceding Collision: No Restrictions
Party Involved Vehicle Type: No Restrictions

Party Involved Race: No Restrictions
Party Involved Special Info: No Restrictions

Victim Filters

Victim Involved Role: No Restrictions
Victim Involved Degree of Injury: No Restrictions
Victim Involved Age: No Restriction
Victim Involved Seating Position: No Restrictions
Victim Involved Safety Equipment: No Restrictions
Victim Involved Ejected: No Restrictions

Environmental Filters

Neaest Traffic Control: No Restriction Intersecting Speed Limit: No Restriction Intersecting Network: No Restriction Intersecting Street Class: No Restriction Weather Description: No Restrictions Lighting Description: No Restrictions

Geographic Extent: 25877000: MARKET ST at RESERVOIR ST

Spatial Intersect: SFMTA Intersection Related (<=20ft or <=150ft if Rear End)

Data Range: 04/01/2016 to 03/31/2021

Pull Date: 7/28/2021

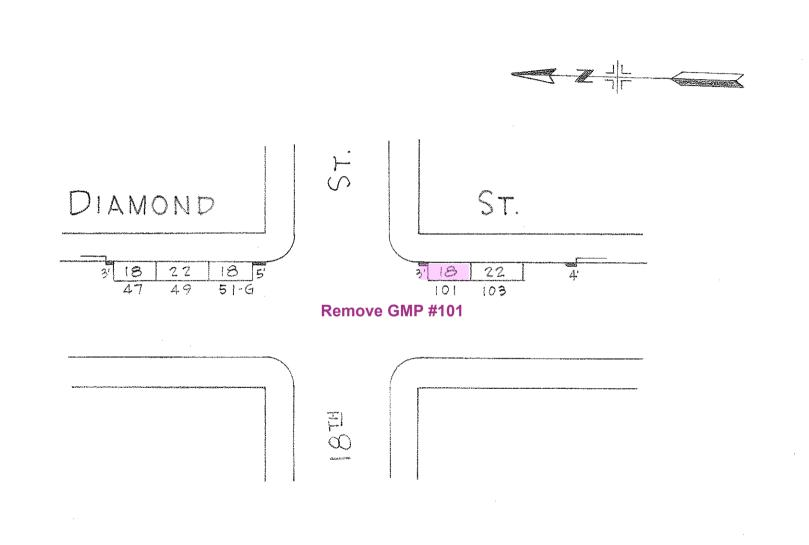
Collision/Party/Victim Table Showing 0 to 0 of 0 entries

Count of Fatal Collisions: 0

Count of Non-Fatal Injury Collisions: 0

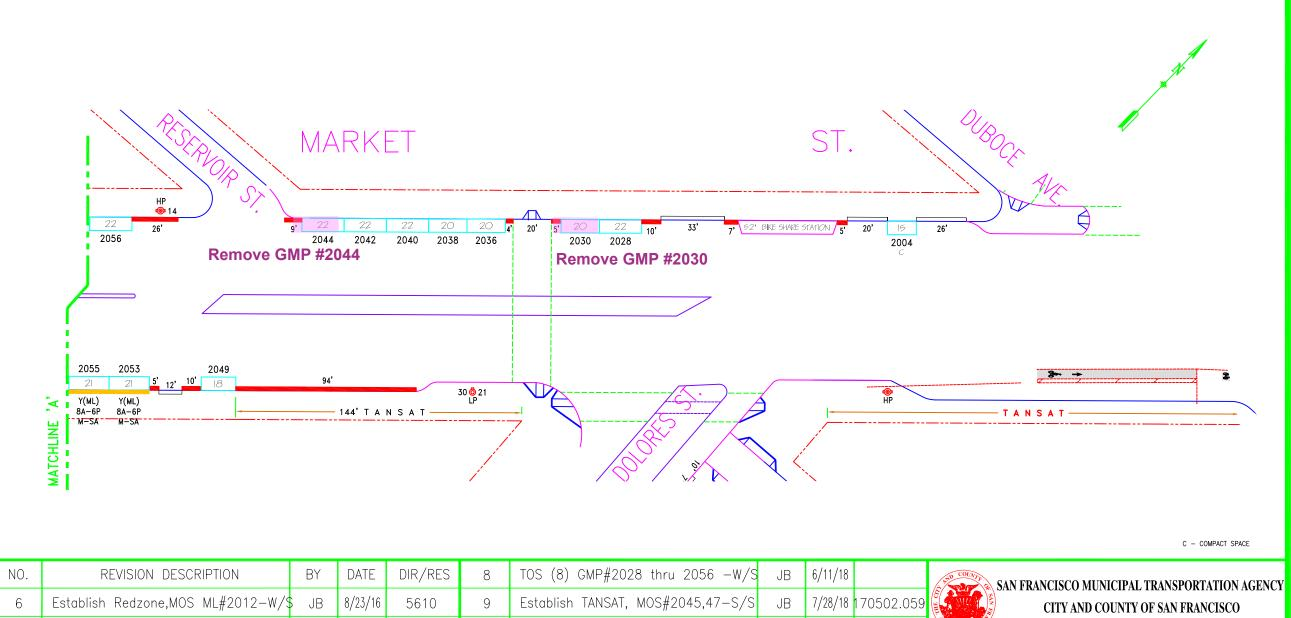
Total Count of Fatal/Non-Fatal Injury Collisions: 0

Case ID	Collision Date	Collision Time	Day of Week	Primary Road	Secondary Road	Distance	Direction	Party 1 Type	Party 1 Direction of Travel	Party 1 Movement Preceeding Crash	Party 2 Type	Party 2 Direction of Travel	Party 2 Movement Preceeding Crash	Vehicle Code Violation	Highest Degree of Injury	Type of Collision	Motor Vehicle Involved With	Weather	Lighting
None																			Į.

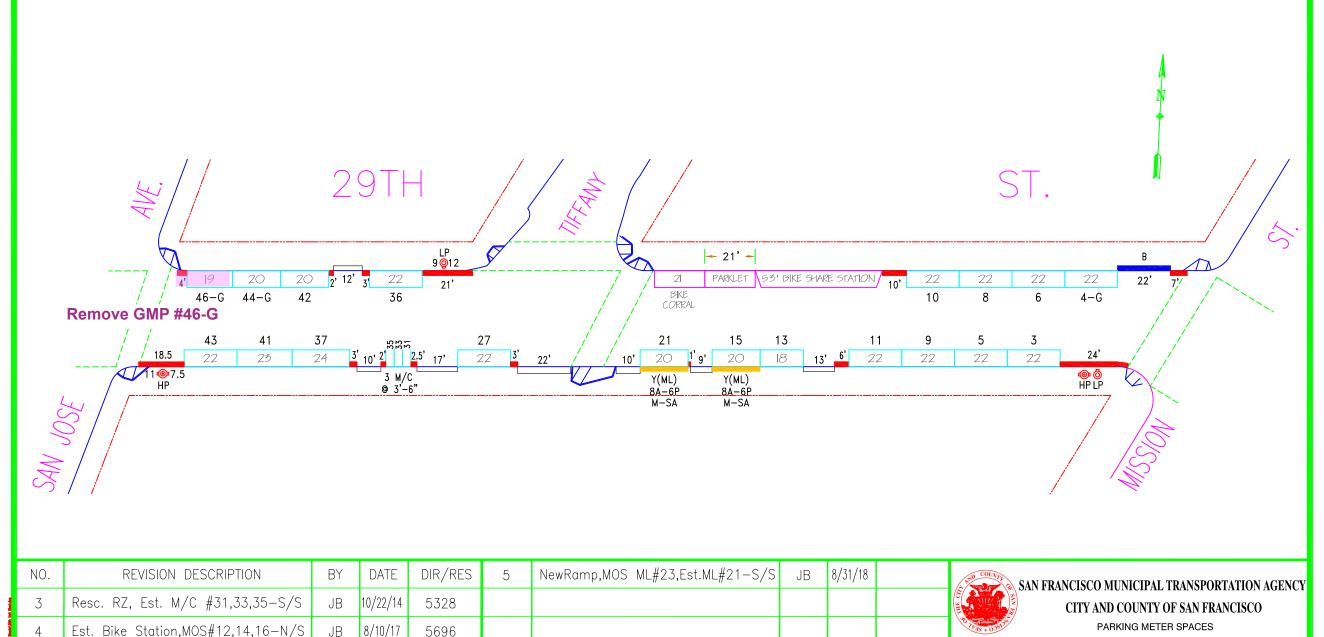


|--|

			I ANNING MEILN STACES
TOWAWAY ZONE	REGULAR	SPECIAL TRUCK LOAD. NUMBER OF METERED SPACES	SCALE DIAMOND ST. (UNIT-100) AREA
HOUR 7A-9A 4P-6P 7A-6P	7A-4P 7A - 6P 9A - 4P 9A - 6P TOTA	L 1P-4P 1P-6P TOTAL 15 Min. 30 Min. 1 Hour 2 Hour TOTAL	TAMOND ST. (UNIT-100)
SIDE	5 5	1 4 5	HF 3.5.73 OFF 184 ST.



NO. 6		REVIS Dlish Rec Bike Sta		OS ML#:	2012-W _,		, ,	5610 5781	9 10	Estat	olish TAI	" NSAT, MO	OS#2045	5,47-S/S	S JB	7/28/13 8/24/13	8 170502	2.059	COUNTY SE CONTY SE CO	· /8/	CISCO MUNICIPAL TRA CITY AND COUNTY OF S. PARKING METER SF	AN FRANCI	
(COS)/Area-3/Mark	TOW-	-AWAY	METE	R CT.	(GENE	ERAL		LO	ADII	٧G		MET	EREC) SP	'ACE	S				T ST. (MKT, 56		
SIDE	AM	РM	SS	MS	GMP	MC	TIMES	DAYS	ML	MTL	6-W	15 MIN	30 MIN	1 HR	2 HR	10 HR	Т	TOTAL		,	BLOCK (1 OF 2 ers #569-20XXY	2)	AREA
ODD			3		1		9A-6P	M-SA	2						1			3]	OUBOCE AV	E TO RESERVOIR ST	Γ.	3
EVEN			9		9		9A-6P	M-SA							9			9	SCALE: 1	"=50'	DATE: 1/14/11	вч: ЈВ	



1	4	Est. E	Bike Sta	tion,MOS	\$#12,14	-,16-N/S	S JB	8/10/17	5696											TV JS . O)SV		PARKI	ING METER S	PACES	
(00)\/w7\/mak		TOW-	AWAY	METEI	R CT.		GEN	ERAL		LO)ADII	٧G		MET	EREI	D SI	PACE	S					9S, 229)		
Demisy/Melen Pick	SIDE	АМ	РM	SS	MS	GMP	MC	TIMES	DAYS	ML	MTL	6-W	15 MIN	30 MIN	1 HR	2 HR	10 HR		TOTAL		,	VIT) BL ers #229-0			
\Quad ()	ODD			14		9	3	9A-6P	M-SA	2				2		9	3		14	M	ISSION S	T. TO SAN	N JOSE AVI	Ε.	
	EVEN			8		8		9A-6P	M-SA					3		5			8	SCALE: 1"=	40'	DATE: 10	0/21/14	BY: JB	
#2																									-

AREA

Geographic Extent: 25877000: MARKET ST at RESERVOIR ST

Spatial Intersect: SFMTA Intersection Related (<=20ft or <=150ft if Rear End)

Data Range: 04/01/2016 to 03/31/2021

Pull Date: 7/28/2021

Metadata Information

Collision Filters

<=150ft if Rear End)

Database Source: TransBASESF.org
Database Pull Date: 7/28/2021
Collision Level: Injury Collisions
Boundary: 25877000: MARKET ST at RESERVOIR ST
Collision Dates: 04/01/2016 to 03/31/2021
Collision Month Filter(s): No Restrictions
Collision Distance: Any Distance
Collision Severity Filter(s): No Restrictions
Primary Collision Factor Filter(s): No Restrictions
Collision Type Filter(s): No Restrictions
Hollision Type Filter(s): Source Setrictions
Collision System Setrictions
Collision Setriction Setrictions
Collision Setriction Setriction Setrictions
Collision Setriction Setrict

Party Filters

Party Involved Type: No Restrictions
Party Involved Gender: No Restrictions
Party Involved Gender: No Restrictions
Party Involved Age: No Restrictions
Party Involved Sobriety: No Restrictions
Party Involved Condition: No Restrictions
Party Involved Direction of Travel: No Restrictions
Party Involved Safety Equipment 1: No Restrictions
Party Involved Safety Equipment 2: No Restrictions
Party Involved Safety Equipment 2: No Restrictions
Party Involved Other Associated Eactors: No Restrictions

Party Involved Other Associated Factors : No Restrictions Party Involved Movement Preceding Collision: No Restrictions

Party Involved Vehicle Type: No Restrictions Party Involved Race: No Restrictions Party Involved Special Info: No Restrictions

Victim Filters

Victim Involved Role: No Restrictions
Victim Involved Degree of Injury: No Restrictions
Victim Involved Age: No Restriction
Victim Involved Seating Position: No Restrictions
Victim Involved Safety Equipment: No Restrictions
Victim Involved Ejected: No Restrictions

Environmental Filters

Neaest Traffic Control: No Restriction Intersecting Speed Limit: No Restriction Intersecting Network: No Restriction Intersecting Street Class: No Restriction Weather Description: No Restrictions Lighting Description: No Restrictions

Geographic Extent: 21349000: SAN JOSE AVE at 29TH ST

Spatial Intersect: SFMTA Intersection Related (<=20ft or <=150ft if Rear End)

Data Range: 04/01/2016 to 03/31/2021

Pull Date: 7/28/2021

Collision/Party/Victim Table Showing 1 to 12 of 12 entries

Count of Fatal Collisions: 0

Count of Non-Fatal Injury Collisions: 12

Total Count of Fatal/Non-Fatal Injury Collisions: 12

Case ID	Collision Date	Collision Time	Day of Week	Primary Road	Secondary Road	Distance	Direction	Party 1 Type	Party 1 Direction of Travel	Party 1 Movement Preceeding Crash	Party 2 Type	Party 2 Direction of Travel	Party 2 Movement Preceeding Crash	Vehicle Code Violation	Highest Degree of Injury	Type of Collision	Motor Vehicle Involved With	Weather	Lighting
200411980	07/09/2020	21:43	Thursday	SAN JOSE AVE	29TH ST	0	Not Stated	Driver	South	Making Left Turn	Driver	North	Proceeding Straight	CVC 21801(a)	Injury (Complaint of Pain)	Broadside	Other Motor Vehicle	Clear	Dark - Street Lights
200273495	05/03/2020	10:40	Sunday	SAN JOSE AVE	29TH ST	0	Not Stated	Driver	South	Making Left Turn	Driver	North	Proceeding Straight	CVC 21801(a)	Injury (Complaint of Pain)	Broadside	Other Motor Vehicle	Clear	Daylight
190973111	12/27/2019	23:28	Friday	SAN JOSE AVE	29TH ST	0	Not Stated	Driver	North	Making Left Turn	Pedestrian	West	Proceeding Straight	CVC 21950(a)	Injury (Complaint of Pain)	Vehicle/ Pedestrian	Pedestrian	Clear	Dark - Street Lights
190614155	08/20/2019	09:32	Tuesday	29TH ST	SAN JOSE AVE	0	Not Stated	Bicyclist	West	Making Left Turn	Driver	West	Proceeding Straight	CVC 22107	Injury (Complaint of Pain)	Sideswipe	Bicycle	Cloudy	Daylight
190254632	04/10/2019	12:30	Wednesday	SAN JOSE AVE	29TH ST	0	Not Stated	Driver	East	Making Left Turn	Bicyclist	North	Proceeding Straight	CVC 22107	Injury (Severe)	Broadside	Bicycle	Clear	Daylight
180723067	09/23/2018	20:40	Sunday	SAN JOSE AVE	29TH ST	0	Not Stated	Driver	East	Making Left Turn	Driver	North	Proceeding Straight	CVC 21801(a)	Injury (Severe)	Vehicle/ Pedestrian	Parked Motor Vehicle	Clear	Dark - Street Lights
180615458	08/16/2018	10:34	Thursday	29TH ST	SAN JOSE AVE	0	Not Stated	Driver	West	Making Left Turn	Driver	South	Proceeding Straight	CVC 21801(a)	Injury (Complaint of Pain)	Hit Object	Fixed Object	Clear	Daylight
180516549	07/12/2018	11:14	Thursday	SAN JOSE AVE	29TH ST	0	Not Stated	Driver	East	Proceeding Straight	Driver	South	Making Left Turn	CVC 21453(a)	Injury (Complaint of Pain)	Broadside	Other Motor Vehicle	Clear	Daylight
170908633	11/06/2017	11:30	Monday	SAN JOSE AVE	29TH ST	0	Not Stated	Driver	South	Proceeding Straight	Driver	East	Proceeding Straight	CVC 21453(a)	Injury (Complaint of Pain)	Broadside	Other Motor Vehicle	Clear	Daylight
170898664	11/03/2017	15:43	Friday	SAN JOSE AVE	29TH ST	0	Not Stated	Driver	North	Making Left Turn	Pedestrian	East	Proceeding Straight	CVC 21950(a)	Injury (Severe)	Vehicle/ Pedestrian	Pedestrian	Clear	Daylight
170591482	07/20/2017	18:45	Thursday	29TH ST	SAN JOSE AVE	114	East	Bicyclist	West	Changing Lanes	Driver	West	Proceeding Straight	CVC 22107	Injury (Other Visible)	Rear End	Bicycle	Clear	Daylight
160940413	11/18/2016	14:57	Friday	SAN JOSE AVE	29TH ST	0	Not Stated	Driver	North	Proceeding Straight	Driver	North	Making Left Turn	CVC 22350	Injury (Complaint of Pain)	Rear End	Other Motor Vehicle	Clear	Daylight

Geographic Extent: 21349000: SAN JOSE AVE at 29TH ST

Spatial Intersect: SFMTA Intersection Related (<=20ft or <=150ft if Rear End)

Data Range: 04/01/2016 to 03/31/2021

Pull Date: 7/28/2021

Metadata Information

Collision Filters

Database Source: TransBASESF.org
Database Pull Date: 7/28/2021
Collision Level: Injury Collisions
Boundary: 21349000: SAN JOSE AVE at 29TH ST
Collision Dates: 04/01/2016 to 03/31/2021
Collision Distance: Any Distance
Collision Distance: Any Distance
Collision Severity Filter(s): No Restrictions
Primary Collision Factor Filter(s): No Restrictions
Collision Type Filter(s): No Restrictions
Intersection/ Midblock: SFMTA Intersection Related (<=20ft or <=150ft if Rear End)

Party Filters

Party Involved Type: No Restrictions
Party Involved Gender: No Restrictions
Party Involved at Fault: No Restrictions
Party Involved Age: No Restriction
Party Involved Age: No Restriction
Party Involved Condition: No Restrictions
Party Involved Direction of Travel: No Restrictions
Party Involved Direction of Travel: No Restrictions
Party Involved Safety Equipment 1: No Restrictions
Party Involved Safety Equipment 2: No Restrictions
Party Involved Insurance: No Restrictions
Party Involved Other Associated Factors: No Restrictions

Party Involved Movement Preceding Collision: No Restrictions Party Involved Vehicle Type: No Restrictions Party Involved Race: No Restrictions Party Involved Special Info: No Restrictions

Victim Filters

Victim Involved Role: No Restrictions
Victim Involved Degree of Injury: No Restrictions
Victim Involved Age: No Restriction
Victim Involved Seating Position: No Restrictions
Victim Involved Safety Equipment: No Restrictions
Victim Involved Ejected: No Restrictions

Environmental Filters

Neaest Traffic Control: No Restriction Intersecting Speed Limit: No Restriction Intersecting Network: No Restriction Intersecting Street Class: No Restriction Weather Description: No Restrictions Lighting Description: No Restrictions