



SCOTT STREET TRAFFIC CALMING MEETING

08 | 28 | 2013 SAN FRANCISCO, CALIFORNIA MIRIAM SORELL



Wiggle Neighborhood Green Corridor SFMTA Municipal Transportation Agency

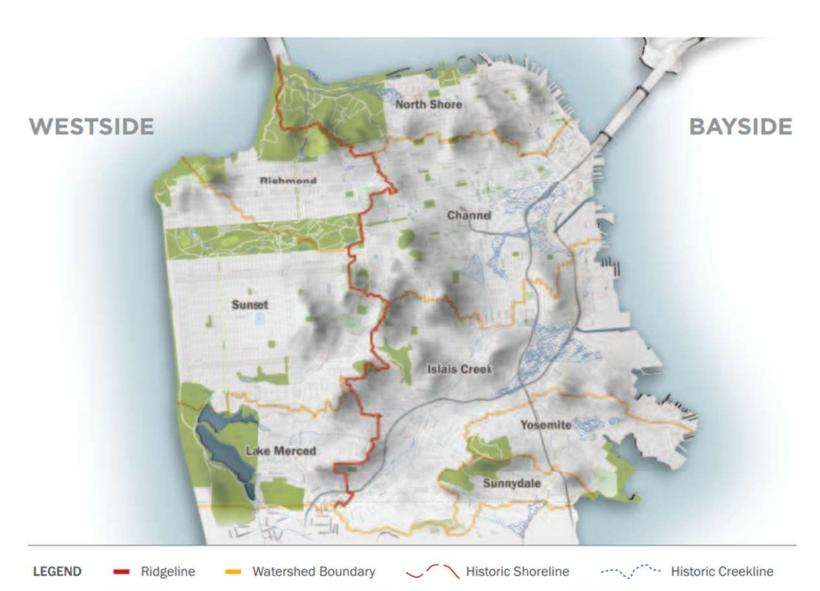






San Francisco Urban Watershed







Historic Slough



Historic Tidal Marsh



Historic Lake

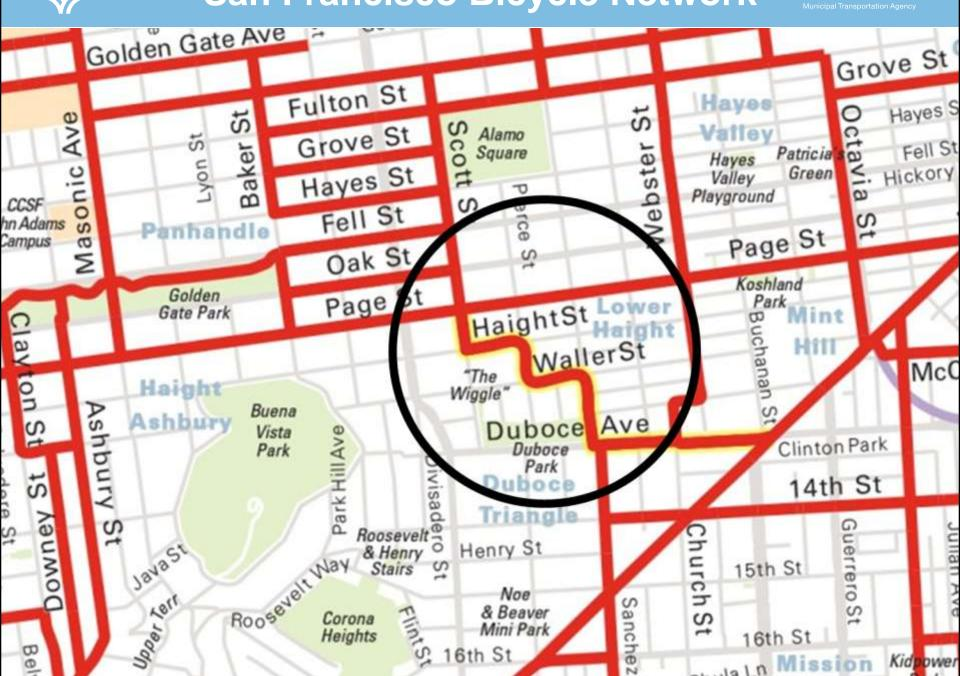


Bel

San Francisco Bicycle Network

SFMTA

Kidpower

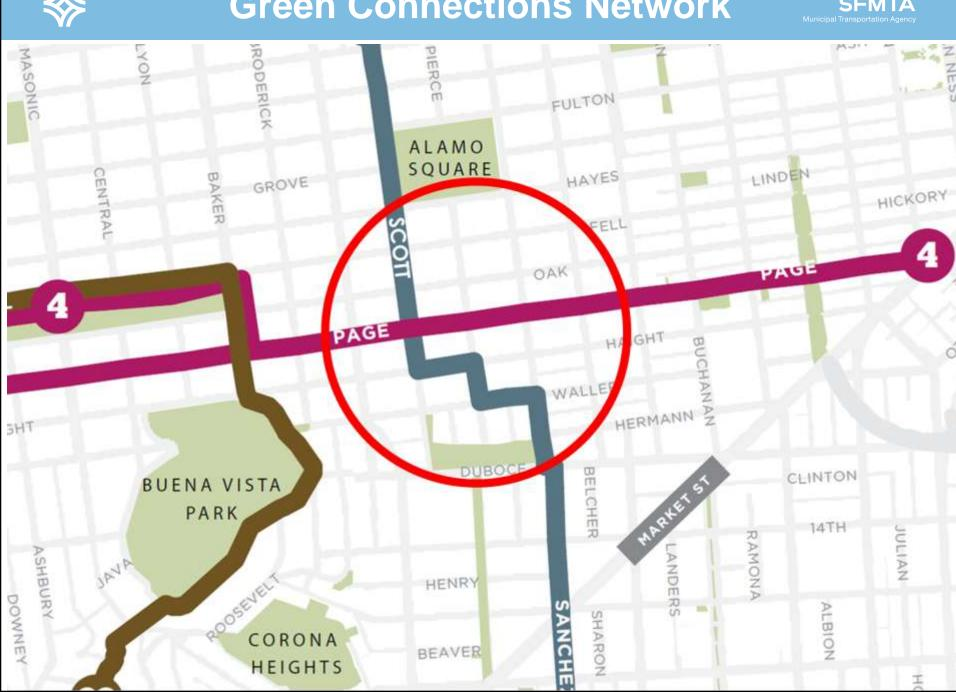


16th St



Green Connections Network







Project Goals



- Reduce the amount of stormwater going into the combined sewer system
- Improve conditions for people who walk, bike and live along the Wiggle
 - Ensure that pedestrians feel safe crossing the street
 - Minimize congestion from motor vehicles
 - Encourage slow, safe speeds from all roadway users



Community Meeting 6/11/13











Permeable Paving



Rain Gardens





Traffic Calming & Visibility



Bulb-out (Curb Extension)



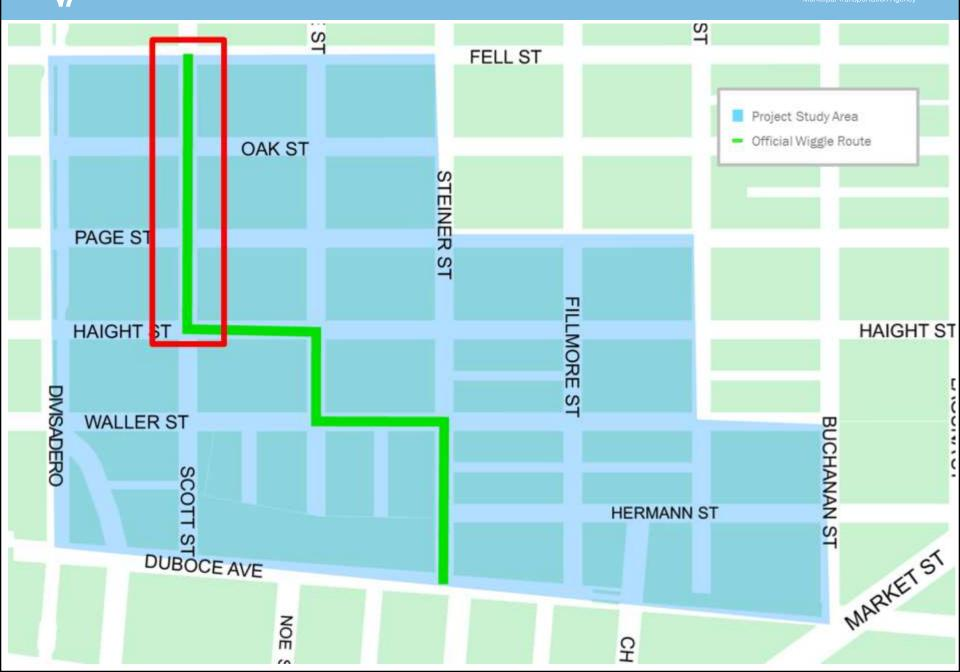






Focus on Scott Street



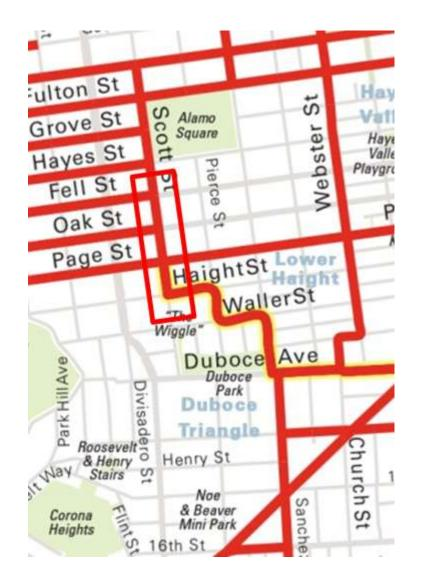




Focus on Scott Street – Context










Focus on Scott Street - Conditions SFMTA Municipal Transportation Agency







Existing Conditions

Fell Street



Oak Street





Existing Conditions



Page Street



Haight Street





Range of "Intensity" of Treatment



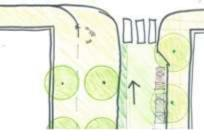
Localized Change

Broader Effects

























Intersection Changes









Reduce Speeding









Forced Turns









Restrict Vehicle Access










One-Way Street









Range of "Intensity" of Treatment




Localized Change

Broader Effects

























Special Considerations



- Traffic diversion is fairly new/uncommon in SF
 - Will have to carefully vet designs with other agencies
- Could change the way you get to your home (by car)
- Could change traffic patterns on other nearby streets



Considerations for Discussion



- 1. Did we capture the right goals for the project?
- 2. What concerns or specific opportunities do you see at different locations?
- 3. What level of "intensity" appeals to you and why?



Considerations for Discussion



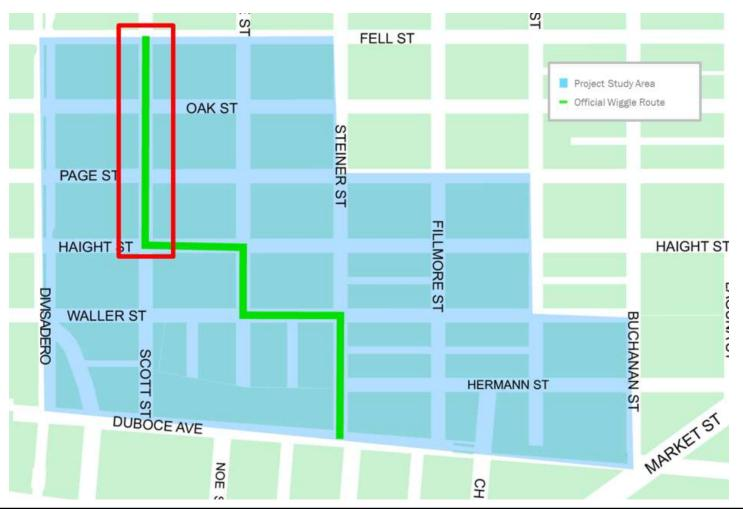
1. Did we capture the right goals for the project?

- Reduce the amount of stormwater going into the combined sewer system
- Improve conditions for people who walk, bike and live along the Wiggle
 - Ensure that pedestrians feel safe crossing the street
 - Minimize congestion from motor vehicles
 - Encourage slow, safe speeds from all roadway users





2. What concerns or specific opportunities do you see at different locations?





Considerations for Discussion

3. What level of "intensity" appeals to you and why?

Localized Change























Next Steps



- Late September: Second Community Open House with design alternatives
- October: Walks & Coffee Hours at specific spots
- Winter: Third Community Open House with preferred alternative
- 2014-2015: Environmental Review & Design
- 2015-2016: Construction



Comments & Questions



Miriam Sorell San Francisco Municipal Transportation Agency Planner, Livable Streets Subdivision miriam.sorell@sfmta.com