

SFMTA Municipal Transportation Agency

Dogpatch Parking Management

Dogpatch Neighborhood Association October 10, 2017

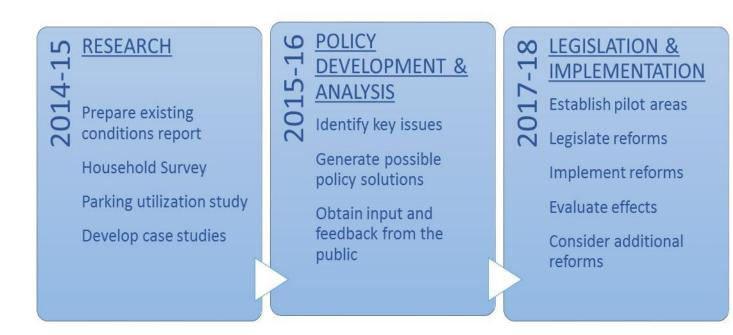


- 1. Project goals
- 2. Existing conditions & parking pressures
- 3. Proposed on-street regulations
- 4. Proposed pilot policies

Goals of the Reform Project

- 1. Balance competing needs for curb space
- 2. Manage excess parking demand in residential areas
- 3. Support Agency and City goals, including Transit First
- 4. Rationalize area creation, boundaries and regulations

Reform Project Timeline




Dogpatch Planning Process

- Process began in January 2016
- 7 Meetings with working group
 - Identified key parking issues by location
 - Identified existing and future parking demand
 - Field research: occupancy, engineering restrictions
 - Coordination with other planning efforts: Public Realm, Bike Route Planning, Green Benefit District
- 4 open houses
- 2 previous presentations to DNA

September Open Houses

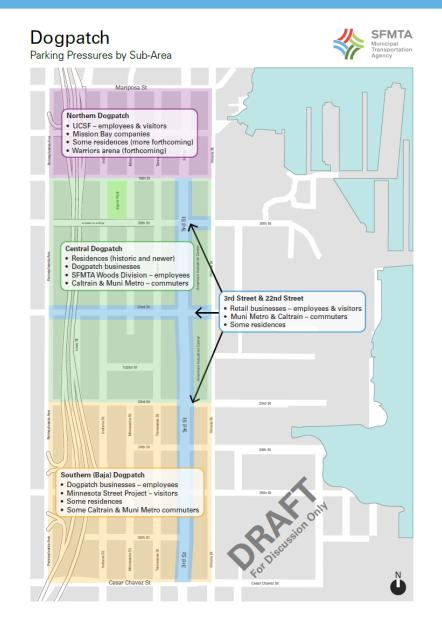
- Two Open Houses
 Sort 16th
 - Sept 16th
 - Sept 19th
- More than 1800 postcards sent
- Email notices
- 42 attendees



Existing Regulations



Parking Pressures



Future Development



Existing Conditions

Housing units	1,200
Population	1,700
Jobs – <i>total</i>	6,200
Dogpatch workers who drive to work	4,900 (79%)



www.sfmta.com/dogpatchparking

Hazardous Parking Conditions



Existing Conditions

Parking Supply

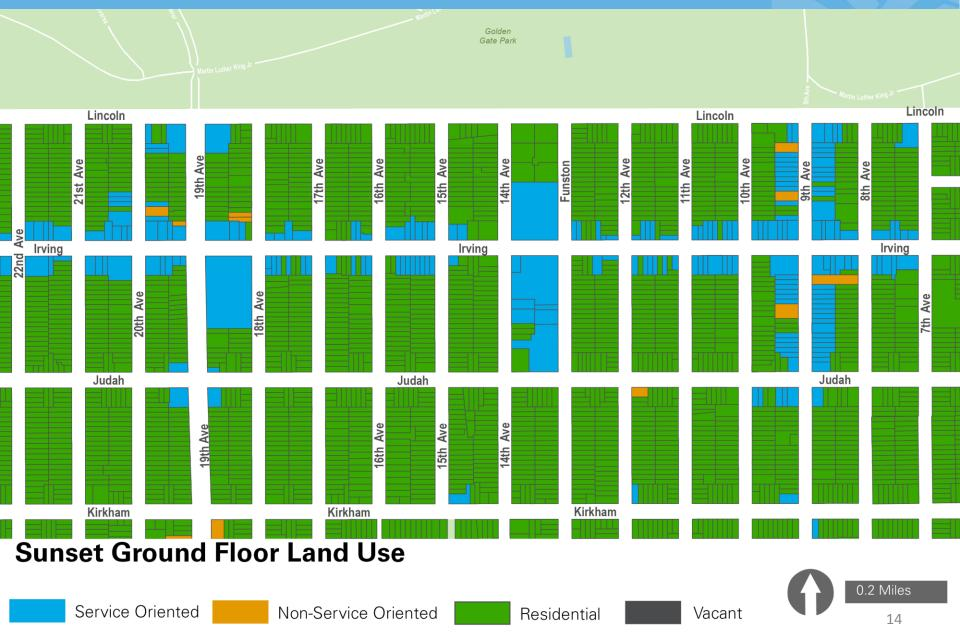
Parking Regulation	Number of Spaces	Percentage of Total
Residential permit parking	402	15%
General time limited parking	66	2%
Metered parking	9	0.3%
Oversized vehicle restriction	775	26%
Unregulated (daytime)	2,202	82%
TOTAL SPACES	2,679	

Parking Occupancy

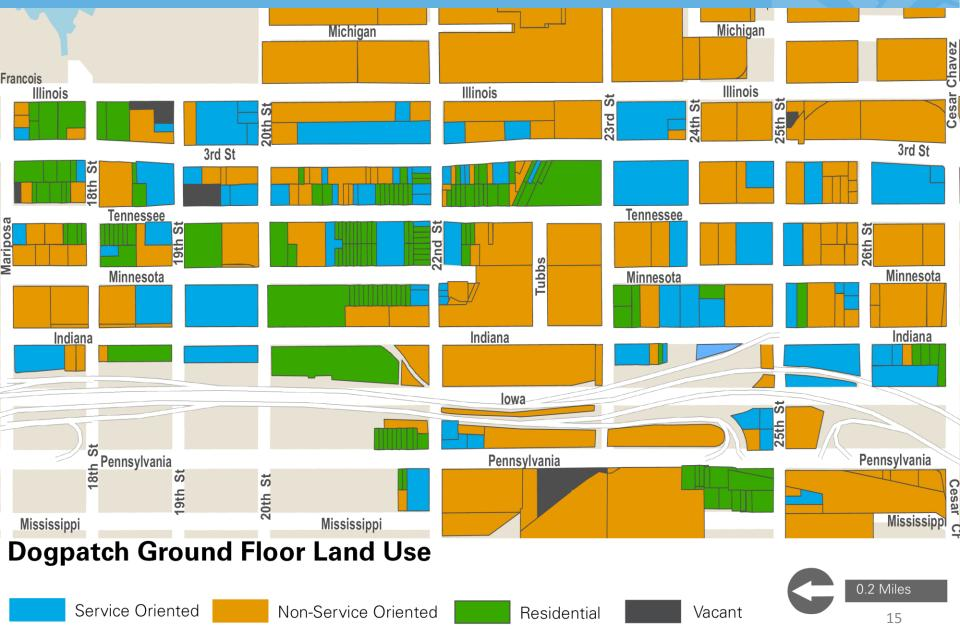
Results of Occupancy Surveys, Dogpatch Neighborhood, 2015 and 2016 All Surveyed Streets

All Sulveyeu Sileeis						
	4 AM - 6 AM	10 AM - 12 PM	2 PM - 4 PM	7 PM - 9 PM		
Oct-15 Permitted blocks (3)	77%	99%	95%	82%		
Non-permitted blocks (17)	48%	92%	86%	62%		
Aug-16 Permitted spaces (204)	50%	86%	82%	66%		
Non-permitted spaces (364)	57%	92%	83%	60%		
Minnesota Street, 20th St to 22nd St						
	4 AM - 6 AM	10 AM - 12 PM	2 PM - 4 PM	7 PM - 9 PM		
Oct-15 4-hr, Mon - Fri,	55%	100%	100%	71%		
8 AM - 4 PM						
Aug-16 2-hr, Mon - Fri,	42%	69%	51%	57%		
8 AM - 6 PM						
Indiana Street, 20th St to 22nd St						
	4 AM - 6 AM	10 AM - 12 PM	2 PM - 4 PM	7 PM - 9 PM		
Oct-15 Not permitted	58%	100%	100%	82%		
Aug-16 Not permitted	67%	95%	85%	54%		

Typical Context for RPP



Dogpatch is Primarily Mixed-Use



Proposed Policies

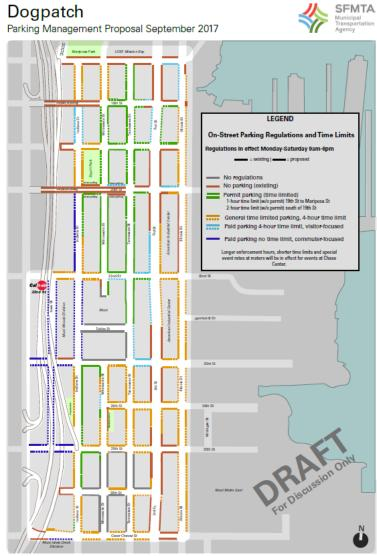
- Establish Dogpatch as a separate residential permit parking area, EE
- Cap the total number of permits issued (--if pilot area is established)
 - One per driver
 - Two per household
- New development not included in RPP Area EE

On-street Parking Controls

- Apply parking management tools:
 - Permit parking
 - Residential areas
 - General time limits
 - Commercial/industrial areas
 - Paid parking
 - Commercial areas where turnover is desired
 - For commuter parking near Caltrain and Muni
 - Paid + Permit parking
 - Mixed use areas (residential/commercial)

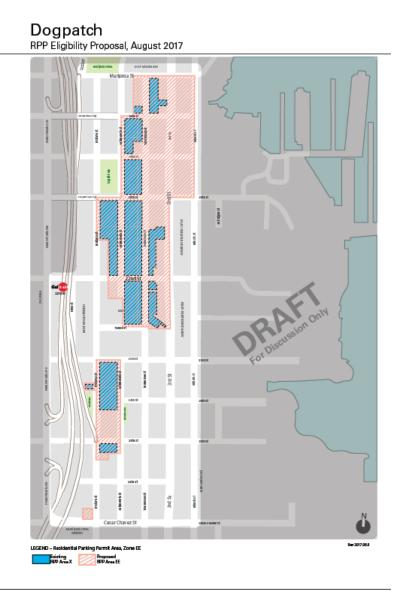
Proposed Parking Plan

Dogpatch



Rev 2017/09/28

RPP Eligibility Boundaries



To Move Forward:

- Winter 2018:
 - SFMTA Public Hearing
- First Quarter 2018:
 - Present proposed legislation to establish
 Dogpatch Pilot Area to SFMTA Board
- Second Quarter 2018:
 - Install parking control signs & equipment
 - Implement pilot policies

Plan Comparisons

