

Streets Quarterly Update January to March 2025

SFMTA Board of Directors

April 1, 2025

Central Subway Water Mitigation

- Completed grouting of cavern and back of house areas successfully
- Finalizing work at the elevator near fare gates
- Evaluation in 4-6 weeks to see if additional work is needed







Great Highway Closure

- Since January, three new traffic signals have been installed to manage rerouted traffic
 - o 41st & Lincoln,
 - Sloat & Skyline
 - Skyline & Great Highway
- Collaborated with Public Works to fully repave
 Sunset Boulevard, to improve driving conditions
- Reconfigured intersections
 - Lincoln & Great Highway
 - o Sloat & Great Highway
- New bike connections from Golden Gate Park and Sloat to Great Highway





Great Highway Closure Next Steps

- Actively monitoring traffic on Lincoln, Sunset and Sloat, along with residential avenues to identify areas for improvement
 - Adjusting signal timing and signage on detour routes
 - o Traffic data collection this spring
- Removing deteriorating signal infrastructure on Great Highway
- Advancing next phase capital improvements
 - Signals at 45th and Lincoln & La Playa at Lincoln
 - Park 'gateway' treatment improvements at Great Highway at Lincoln
 - Improving Zoo driveway access at Sloat/ Great Highway





Signals Installed

New Traffic Signals

- 41st Ave & Lincoln Way (Temporary)
- Buchanan St & Golden Gate Ave
- Golden Gate Ave & Octavia St
- Sloat Blvd & Skyline Blvd

New Pedestrian Countdown Signals

- 19th St. & Folsom St
- 21st St. & Folsom St
- 22nd St. & Folsom St
- 23rd St & Folsom St

New Rectangular Rapid Flashing Beacons

- Buchanan St & Fulton St
- Buchanan St & Turk St








Speed Safety Cameras Launch & Next Steps

- First city in California to install speed cameras under five-year pilot program
- Kicked off public education campaign in January across the city on billboards, Muni bus shelters, and an extensive digital ad campaign
- Installed all cameras with the first batch going live on March 20th across the city
- Additional cameras will be activated in the next several months
- Data collection next



Biking and Rolling Plan Adoption

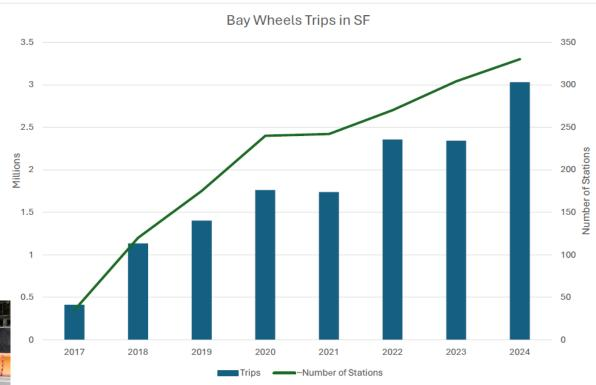
- Long-range roadmap toward a network that ensures every San Franciscan is within 1/4 mile of an all-ages-and-abilities bikeway
- Prioritized upgrading existing routes, closing network gaps, and enhancing access to schools and key destinations in first projects
- Focused on engagement and codeveloping projects in neighborhoods where past projects have been particularly divisive with historically marginalized communities
- Projects to be moving forward over the next year or so are identified in the CIP



Bikeshare

- More than 330 stations citywide
- 3,000 total bikes pedal bikes, eBikes and hybrid
- Working with the Metropolitan Transportation Commission (MTC) on future of bikeshare





Served a record 3 million trips in 2024

Slow Streets Recently Completed

Traffic diverter on Minnesota at 19th St



New, more robust paddle in testing (Lyon St) Street murals on Lyon, other Slow Streets



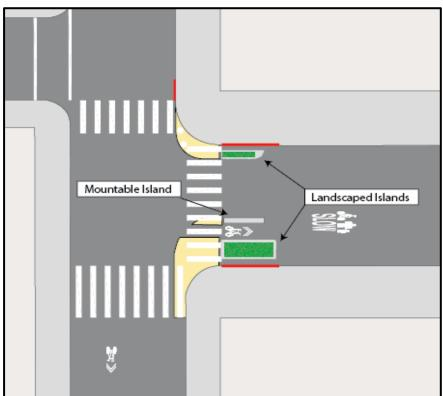


Slow Street Next Steps

Murals on Sanchez (illustrative example)



Landscaped bulb islands (Sanchez at 30th)



Slow Street Next Steps

Traffic calming + Painted Safety Zones (20th Street)



Diverter upgrades on Page Street (Page/Divisadero shown)



Quick Builds Work Recently Completed


Lake Merced Transit Boarding Islands





7th/Folsom Bike Signal

Beale Street at Howard Street

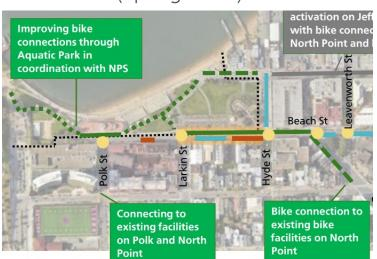


Quick Builds – Next Steps



Sloat, Skyline to 47th (Spring 2025)

Beach, Leavenworth to Van Ness (Spring 2025)



Alemany (westbound), Ellsworth to Putnam (Spring 2025)



Valencia Construction Underway









Streetscape Projects Underway

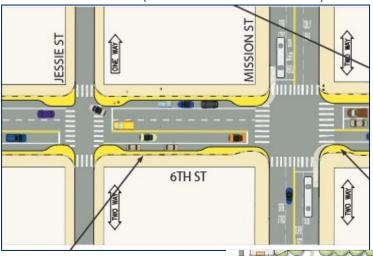
Taylor Street wrapping up



Folsom Streetscape (2nd to 11th)



6th Street (Market to Folsom)



Beale St Streetscape (Tehama to Folsom)

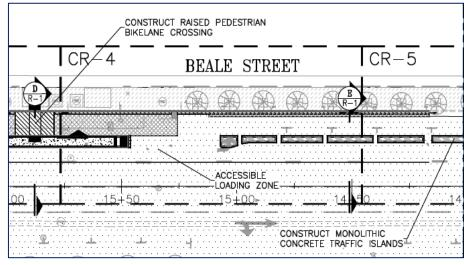


Streetscape Projects Starting Construction

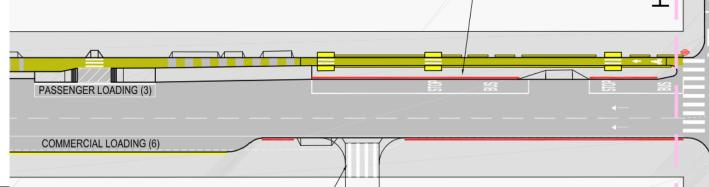
13th Street (Folsom to Duboce)



Beale Phase 1 (Market to Howard)



Main Street (Howard to Market)



Meter Modernization Project Completed


- Completed three-year project of replacing all parking meters in the City.
- Almost three thousands single-space meters were replaced during the last quarter.
- Recycled old meter hardware in most environmentally friendly manner.
- New meters are much easier for public to use and for SFMTA to maintain.
- All new meters operate with solar panels and rechargeable batteries.
- Finished replacing all the meter housings coin vault doors that have been in use since 2002.





Loading Zones Rightsizing

- In the last year +
 - o Reduced the backlog from 766 to 39
 - Collected payment for 478 zones (66%) and rescinded 249 (34%)
 - o Collected about \$550,000 in previously unpaid fees
 - Moved about 450 spaces to general parking by rescinding unused loading zones



Vision Zero: Our Commitment to Street Safety

- Renewed commitment to Vision Zero, focusing on three core ideas:
 - Design and enforce safe speeds for people walking, biking and driving
 - o Provide protection for the most vulnerable road users
 - o Ensure that transit, walking, biking, and driving are safe, predictable, and comfortable











Proactive Signal Changes



Thank you

