#### SFMTA - TASC SUMMARY SHEET

| PreStaff_Date: 11/3/2020 Requested_by: SFMTA  | Public Hearing Public Hearing   |   | No objections:   |
|---|---|---|--|
| Handled: Kevin Shue, 646 2046   | Informational /   | •   | Other:   |
| Section Head: CL Cacallact  Location: 1st Street and Fi   | PH - Regular remont Street SOMA   |   |  |
| Subject: Sidewalk Wideni  | ing and color curb changes  |   |  |
| PROPOSAL / REQUEST: Please see attached document for  | or specific changes   |   |  |
| Supervisor District 6<br>Kevin Shue, Kevin.Shue@sfmta.  | com   |   |  |
| and the subsequent planning wor<br>1st and Fremont streets serve as<br>the Market Street and are expecte<br>City. Door-to-door outreach regar<br>Specific changes include:<br>•1st Street: west sidewalk widene<br>hour travel lanes reduced from 3 | and Fremont streets between Ma<br>1st and Fremont streets. The pro-<br>o support the objectives of the T<br>k completed as part of the South<br>critical pedestrian and transit lin-<br>ed to have some of the highest widing loading needs was comple-<br>ed by 4' along full block, with add<br>to 2; loading retained on both sidewalks widened by 5'; peak-hoof<br>idened by 2' along full block<br>hinal | oposal include<br>ransit Center<br>h Downtown<br>iks between to<br>volumes of peted in Decem-<br>itional 6' bulb<br>des of street | es widened sidewalks, corner r District Plan (completed in 2012) Design + Activation Plan (SODA). the Salesforce Transit Center and edestrian and bus trips within the |
| HEARING NOTIFICATION A  |   | ☐ SFM7  | MENTAL CLEARANCE BY:  TA Attached Pending  |
| CHECK IF PREPARING SEPA   | AKATE SEMTA BOARD CAL   | LENDAR IT   | EM FOR PROPOSAL:   |

#### 1st Street

RESCIND – TOW-AWAY NO STOPPING 7AM TO 9AM, 3PM TO 7PM, MONDAY THROUGH FRIDAY 1st Street, west side between Mission and Market streets

Rescind – TOW-AWAY NO STOPPING, 3PM TO 7PM, MONDAY THROUGH FRIDAY

1<sup>st</sup> Street, east side, from Market Street to 221 feet southerly

#### ESTABLISH - SIDEWALK WIDENING

ESTABLISH -NO STOPPING ANYTIME

RESCIND - YELLOW COMMERICAL LOADING ZONE, 9AM TO 6PM, MONDAY THROUGH FRIDAY

- 1<sup>st</sup> Street, east side, from Market Street to 60 feet southerly (6-foot wide bulb, removes meters 3 and 5)
- 1<sup>st</sup> Street, east side, from Mission Street to 46 feet northerly (6-foot wide bulb, removes meter 51 and 53)

#### ESTABLISH - SIDEWALK WIDENING

ESTABLISH -NO STOPPING ANYTIME

1<sup>st</sup> Street, west side, from Market Street to 60 feet southerly (6-foot wide bulb and 4-foot wide sidewalk widening)

#### ESTABLISH - SIDEWALK WIDENING

1st Street, west side, from Market to Mission Street (4-foot wide, block long sidewalk widening)

#### ESTABLISH – WHITE ZONE, PASSENGER LOADING, AT ALL TIMES

1<sup>st</sup> Street, west side, from 60 feet to 126 feet south of Market Street (removes part time bus zone meters 8, 10 and 12)

#### ESTABLISH - TOW AWAY NO PARKING ANYTIME

1<sup>st</sup> Street, west side, from 126 feet to 155 feet southerly (fire hydrant red zone for existing hydrant, removes meter 14)

#### ESTABLISH – WHITE ZONE, PASSENGER LOADING AT ALL TIMES

- 1<sup>st</sup> Street, west side, from 11 feet to 140 feet south of Stevenson Street (removes commercial loading meters 20, 22, 24, 26, 28 and 30)
- 1<sup>st</sup> Street, west side, from 187.5 feet to 253.5 feet south of Stevenson Street (removes commercial loading meters 40, 42 and 44)

#### ESTABLISH - TOW-AWAY NO STOPPING ANYTIME

- 1st Street, west side, from 140 feet to 187.5 feet south of Stevenson Street (red zone for SFFD)
- 1<sup>st</sup> Street, west side, from Mission Street to 100 feet northerly (extends existing TANSAT by 50 feet, removes commercial loading meters 46 and 48)

ESTABLISH – YELLOW ZONE, 6-WHEEL COMMERCIAL LOADING, 30-MINUTE TIME LIMIT, 7AM TO 6PM, MONDAY THROUGH SATURDAY

- 1<sup>st</sup> Street, east side, from 60 feet to 132 feet south of Market Street (Shifts 6-wheel loading and extends parking meter restrictions to include Saturday)
- 1<sup>st</sup> Street, east side, from 204 feet to 423 feet south of Market Street (Extends parking meter restrictions to include Saturday)

ESTABLISH - WHITE ZONE, PASSENGER LOADING, 7AM TO 3PM, MONDAY THROUGH SATURDAY 1<sup>st</sup> Street, east side, from 132 feet to 172 feet south of Market Street (Extends restriction for passenger loading zone to include Saturday)

#### Fremont Street

ESTABLISH - SIDEWALK WIDENING

ESTABLISH - NO STOPPING ANYTIME

Fremont Street, west side, from Market Street to 247 feet southerly (5-foot wide sidewalk widening, replaces commercial loading spaces 20 and 22)

Fremont Street, west side, from Mission Street to 48 feet north of Mission Street (5-foot wide widening, replaces 11 motorcycle parking spaces)

#### ESTABLISH - SIDEWALK WIDENING

Fremont Street, east side, from Market Street to Mission Street (5-foot wide block long widening)

#### **ESTABLISH- SIDEWALK NARROWING**

Fremont Street, west side, from 48 feet to 305 feet north of Mission Street (narrows sidewalk by 3 feet from 15 feet to 12 feet for loading bay)

#### ESTABLISH – WHITE ZONE PASSENGER LOADING, AT ALL TIMES

Fremont Street, west side, from 48 feet to 240 feet north of Mission Street (removes meters 38, 40, 42, 44, 46, 48 and 50)

#### ESTABLISH – TOW AWAY NO STOPPING ANYTIME

Fremont Street, east side, from 220 feet to 230 feet south of Market Street (reduces passenger loading zone from 66 feet to 56 feet)

#### **RESCIND - RED ZONE**

#### ESTABLISH – WHITE ZONE, PASSENGER LOADING, AT ALL TIMES

Fremont Street, east side, from 286 feet to 293 feet south of Market Street (reduces red zone from 24 feet to 17 feet and extends existing passenger loading zone by 7 feet)

#### ESTABLISH - SIDEWALK NARROWING

Fremont Street, west side, from 48 feet to 305 feet north of Mission Street (narrows sidewalk by 3-feet for loading bay)

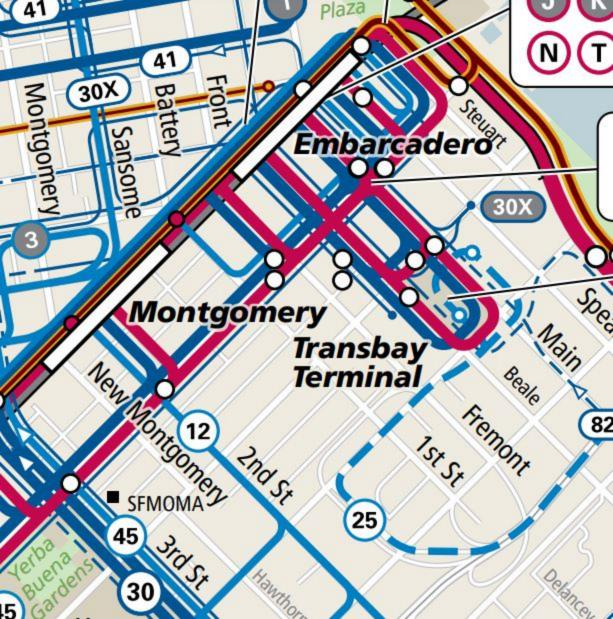
#### ESTABLISH – WHITE ZONE, PASSENGER LOADING, AT ALL TIMES

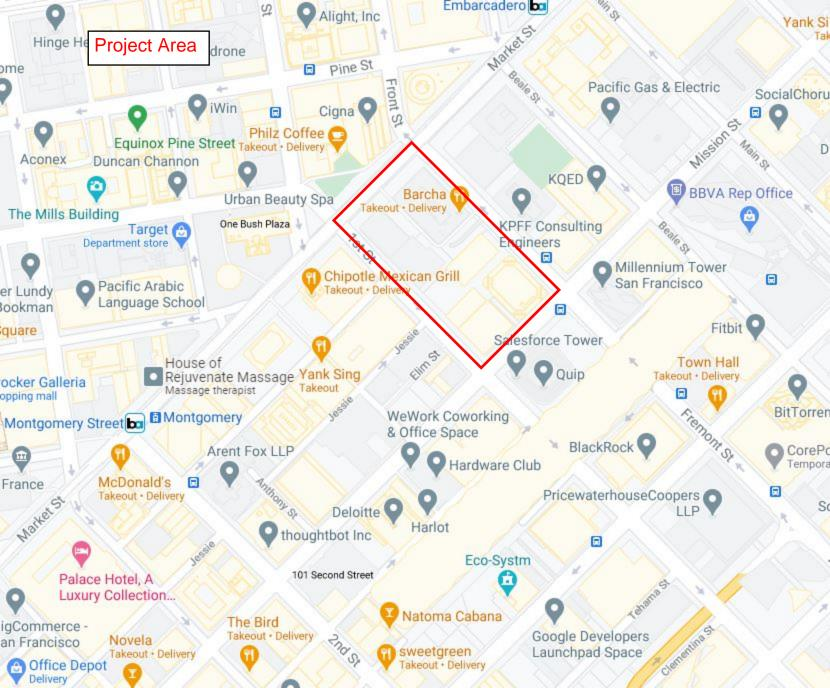
Fremont Street, west side, from 48 feet to 240 feet south of Market Street

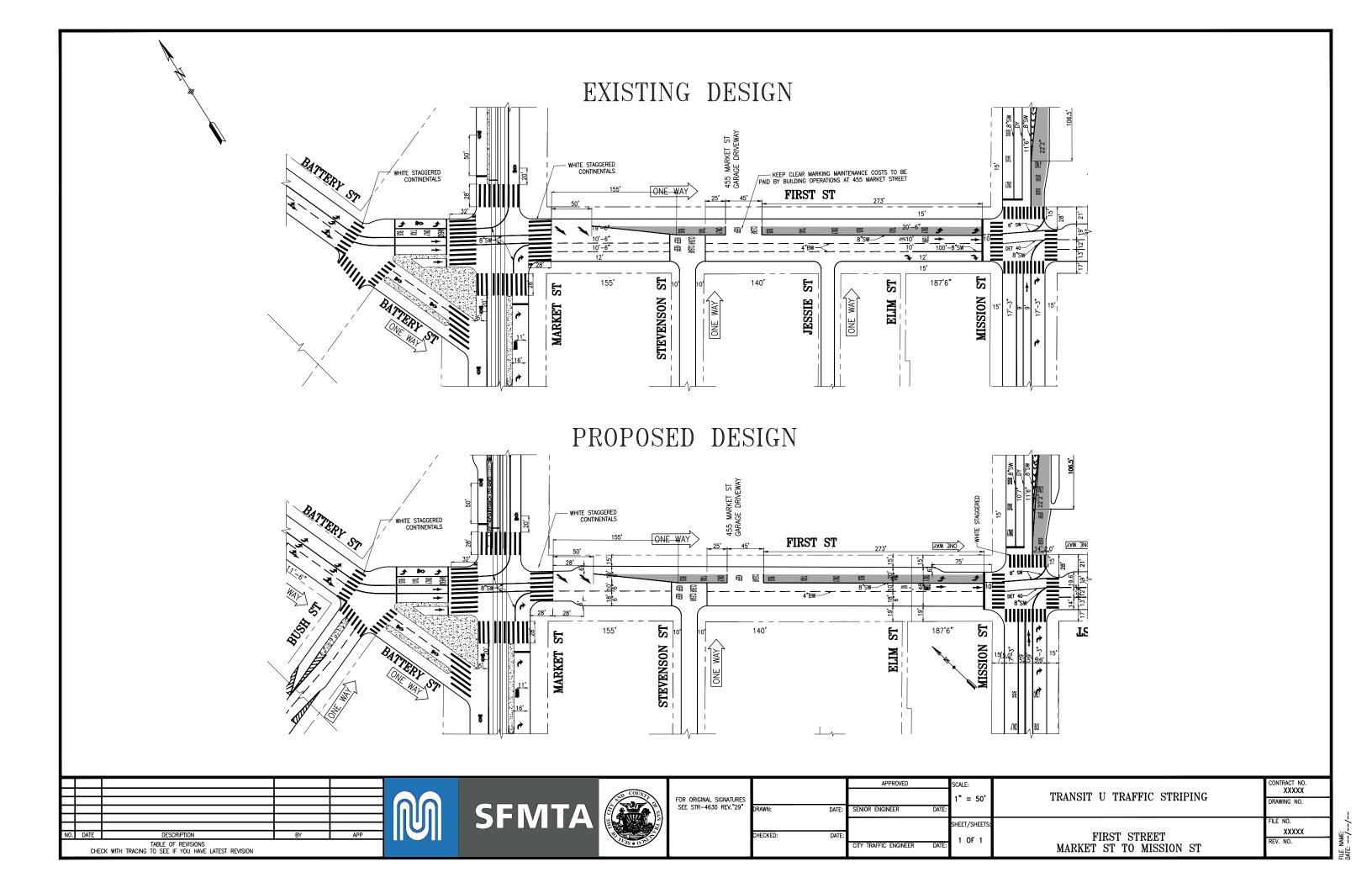
ESTABLISH – YELLOW ZONE, COMMERCIAL LOADING, 9AM to 3PM, MONDAY THROUGH SATURDAY Fremont Street, east side, from 132 feet to 240 feet north of Mission Street (Removes 6-wheel designation and extends restriction to Saturday)

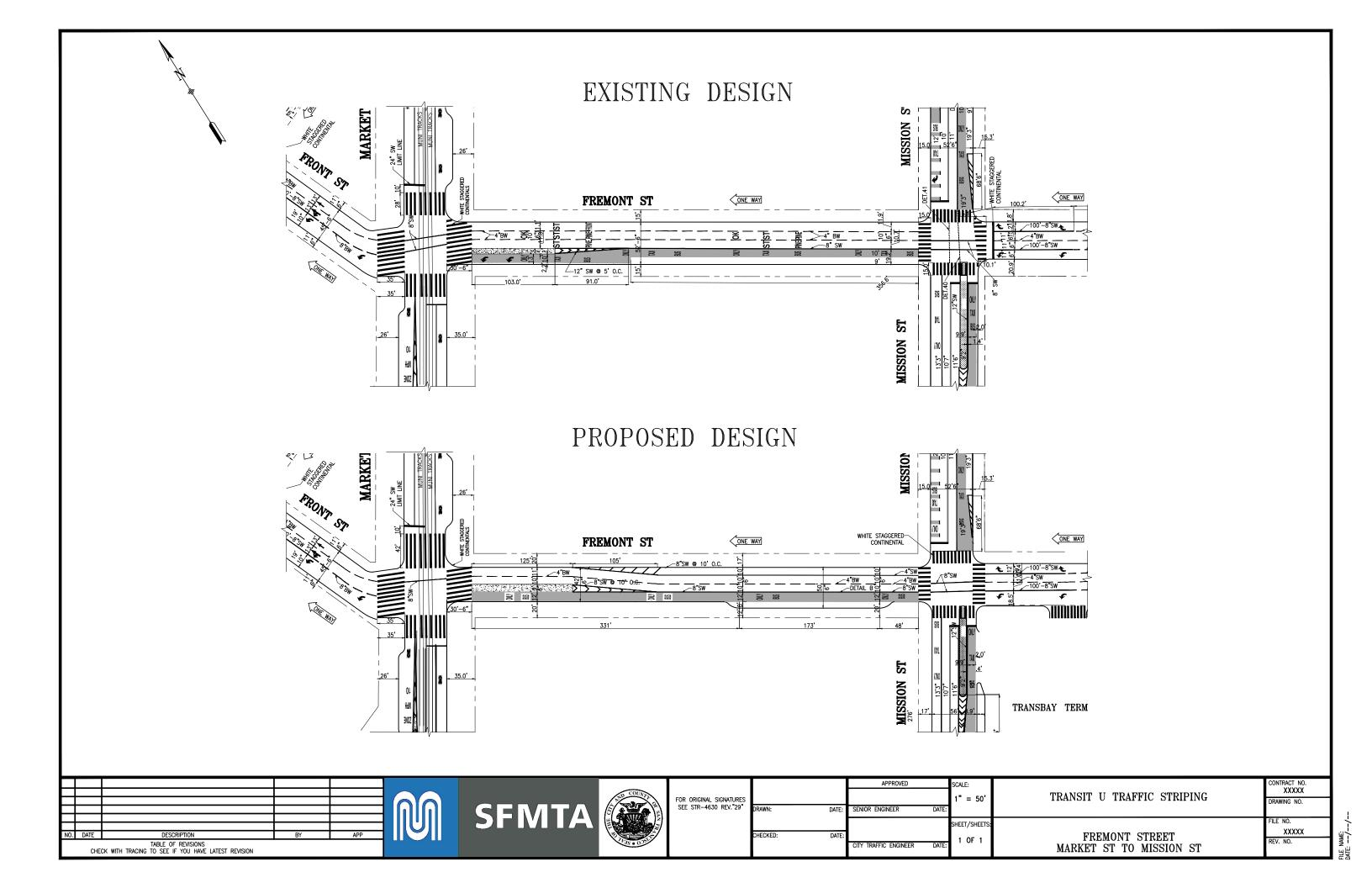
# ESTABLISH – YELLOW ZONE, 6-WHEEL COMMERCIAL LOADING, 30-MINUTE LIMIT 9AM to 3PM, MONDAY THROUGH SATURDAY

Fremont Street, east side, from 2 feet to 88 feet north of Mission Street (Adds 6-wheel designation to commercial loading and extends to Saturday)

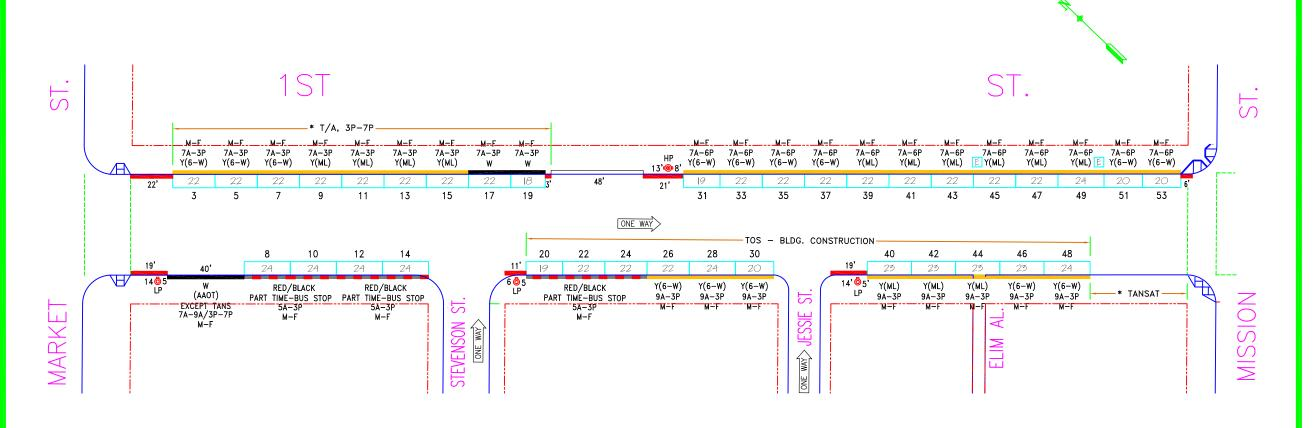








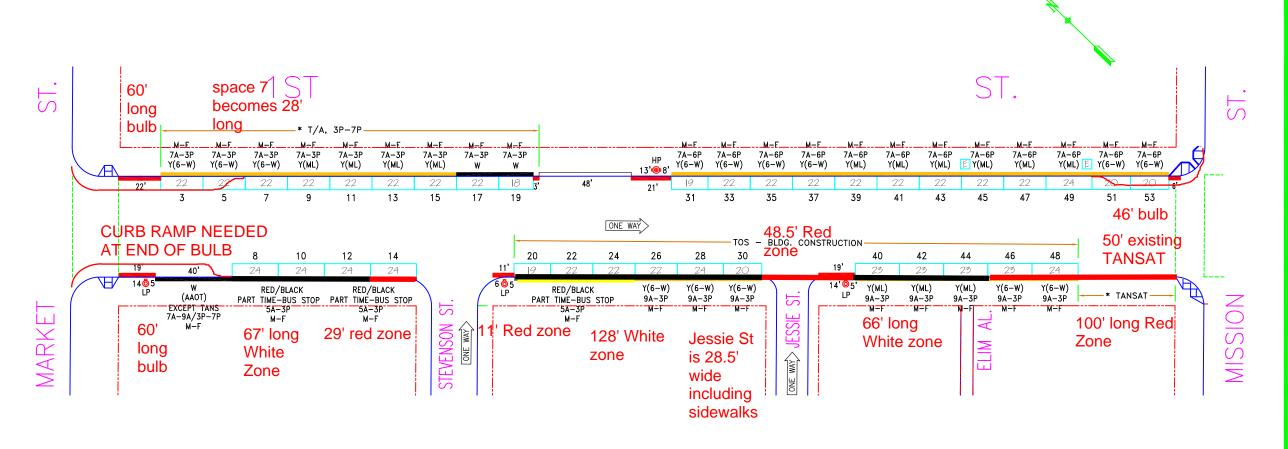






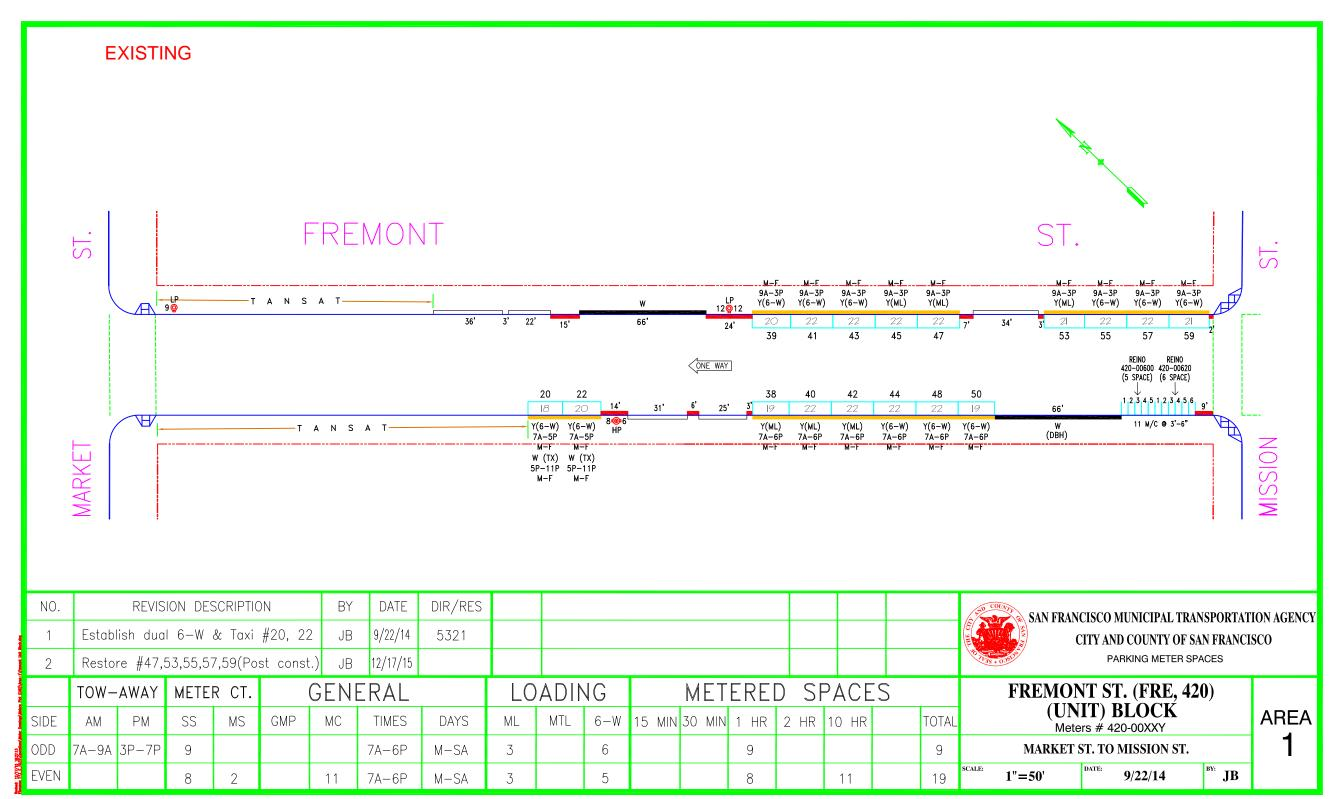
| NO.             |       | REVIS   | ION DES  | SCRIPTIC | N       | BY      | DATE     | DIR/RES | 3  | Estab  | lish PT- | -BZ#20, | 22,24,re | voke ML | . JB  | 8/7/14  | 14-109 | AND    | SAN FRAN  | CISCO MUNICIPAL TRAN            | SPORTAT | TON AGENCY |  |
|-----------------|-------|---------|----------|----------|---------|---------|----------|---------|----|--|----------|---------|----------|---------|-------|---------|--------|--------|-----------|---------------------------------|---------|------------|--|
| 1               | AREA  | 1: 1 H  | R TIME   | LIMIT    |         |         | 11-28-06 |         | 4  | Establish PT-BZ#8,10,12,14,revokeML  Est.RZ,MOS#1(E/S)/PLZ,MOS#4,6(W/S |          |         |          |         | L JB  | 3/3/17  | 5716   |        | \$ 8      | CITY AND COUNTY OF SAI          |         |            |  |
| 2               | GGT F | PT-BZ # | ¥20,22,2 | 24, 5A-  | 10A,M-F | -<br>JB | 10/19/09 | 09-144  | 5  | Est.R  | Z,MOS#´  | (E/S)/F | PLZ,MOS  | #4,6(W/ | S) JB | 9/26/19 |        | 100    | ds • 0050 | PARKING METER SPA               | CES     |            |  |
| - Mar (000)/Mar | TOW-  | -AWAY   | METE     | R CT.    | (       | GENE    | ERAL     |         | LO | ADII   | ٧G       |         | MET      | ERED    | ) SF  | ACE:    | S      |        |           | ST. (01S, 201)                  |         |            |  |
| SIDE            | AM    | PM      | SS       | MS       | GMP     | MC      | TIMES    | DAYS    | ML | MTL  | 6-W      | 15 MIN  | 30 MIN   | 1 HR    | 2 HR  | 10 HR   | TOTA   | ۸L     | `         | (UNIT) BLOCK Meters # 201-00XXY |         |            |  |
| ODD             |       |         | 21       |          | 2       |         | 7A-6P    | M-SA    | 10 |  | 9        |         |          | 19      | 2     |         | 21     |        | MARKET S  | ST. TO MISSION ST.              |         | 1          |  |
| EVEN            | 7A-9A | 3P-7P   | 15       |          | 7       |         | 7A-6P    | M-SA    | 3  |  | 5        |         |          | 8       | 7     |         | 15     | SCALE: | 1"=50'    | DATE: 10/19/09                  | BY: JB  |            |  |

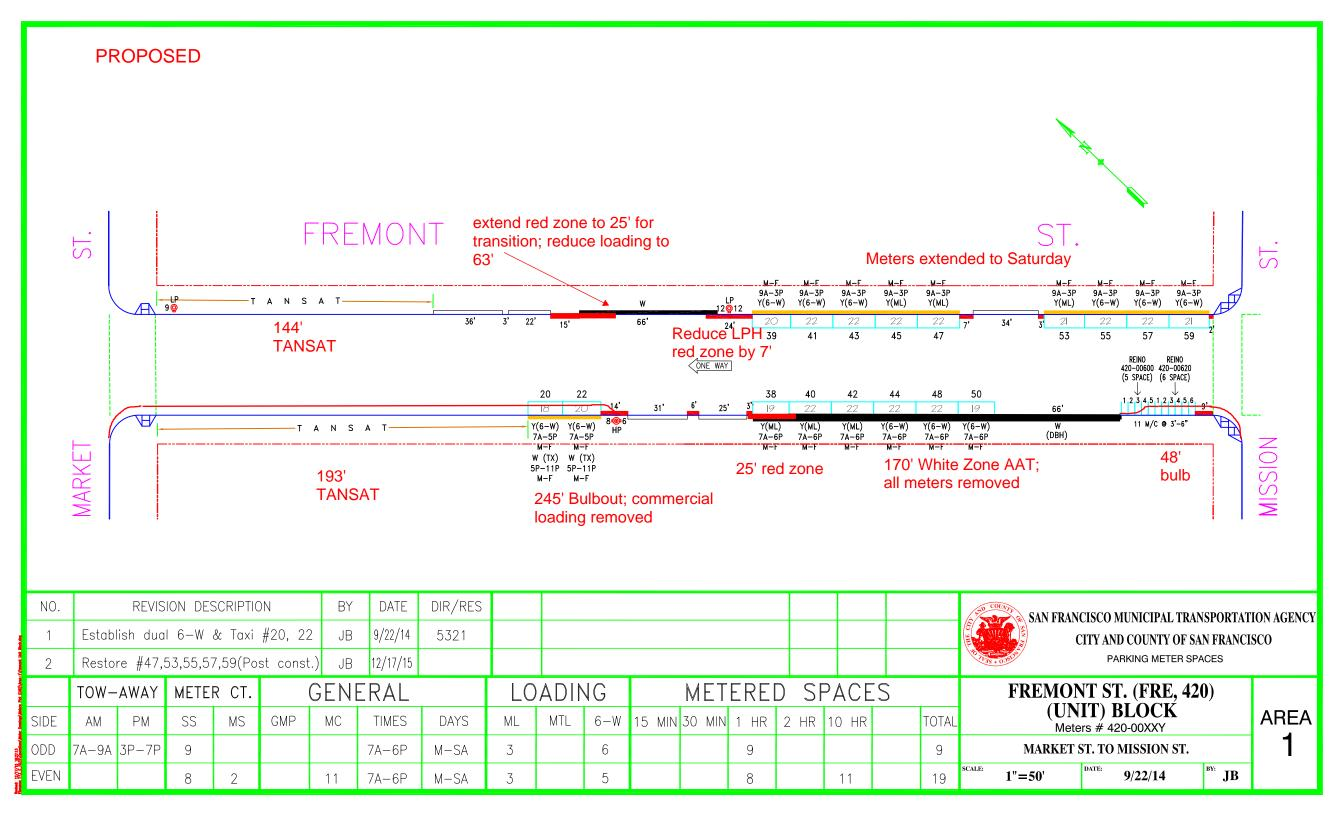






| NO.             |       | REVIS   | ION DES              | SCRIPTIC | N       | BY   | DATE     | DIR/RES | 3   | Estab | lish PT- | -BZ#20,: | 22,24,re | voke Ml | _ JB   | 8/7/14  | 14-109 | A VIEW   | SAN FRAN               | NCISCO MUNICIPAL TRAN        | SPORTAT | ION AGENCY |
|-----------------|-------|---------|----------------------|----------|---------|------|----------|---------|---|-------|----------|----------|----------|---------|--------|---------|--------|--|------------------------|------------------------------|---------|------------|
| 1               | AREA  | 1: 1 H  | R TIME               | LIMIT    |         |      | 11-28-06 |         | 4 Establish PT-BZ#8,10,12,14,revokeML 5 Est.RZ,MOS#1(E/S)/PLZ,MOS#4,6(W/S |       |          |          |          | L JB    | 3/3/17 | 5716    | THE CI | \sigma \s | CITY AND COUNTY OF SAI |                              |         |            |
| 2               | GGT F | PT-BZ # | <sup>‡</sup> 20,22,2 | 24, 5A-  | 10A,M-F | JB   | 10/19/09 | 09-144  | 5   | Est.R | Z,MOS#´  | (E/S)/F  | PLZ,MOS  | #4,6(W/ | S) JB  | 9/26/19 |        | 1000   | Pas - 0.050            | PARKING METER SPA            | CES     |            |
| - Pet (0:0)\vec | TOW-  | ·AWAY   | METEI                | R CT.    | ı       | GENE | ERAL     |         | LO  | ADII  | ٧G       |          | MET      | ERE     | ) SF   | ACE;    | S      |  |                        | ST. (01S, 201)<br>IIT) BLOCK |         |            |
| SIDE            | AM    | PM      | SS                   | MS       | GMP     | MC   | TIMES    | DAYS    | ML  | MTL   | 6-W      | 15 MIN   | 30 MIN   | 1 HR    | 2 HR   | 10 HR   | TOTA   | 4L   | (UN<br>Met             | AREA                         |         |            |
| ODD             |       |         | 21                   |          | 2       |      | 7A-6P    | M-SA    | 10  |       | 9        |          |          | 19      | 2      |         | 21     |  | MARKET S               | ST. TO MISSION ST.           |         | 1          |
| EVEN            | 7A-9A | 3P-7P   | 15                   |          | 7       |      | 7A-6P    | M-SA    | 3   |       | 5        |          |          | 8       | 7      |         | 15     | SCALE:   | 1"=50'                 | DATE: 10/19/09               | BY: JB  |            |





#### **Summary of Parking Changes for Transit U Project**

|                           |                    |                   | Part Time Bus Stop |                    |
|---------------------------|--------------------|-------------------|--------------------|--------------------|
| Existing Parking by block | Commercial Loading | Passenger Loading | Metered Spaces     | Motorcycle Parking |
| 1st St East side          | 19                 | 2                 | 0                  | 0                  |
| 1st St West side          | 8                  | 0                 | 7                  | 0                  |
| Fremont East side         | 9                  | 3                 | 0                  | 0                  |
| Fremont West side         | 8                  | 3                 | 0                  | 11                 |
| Total                     | 44                 | 8                 | 7                  | 11                 |

| Proposed Parking by block |    |    |   |   |
|---------------------------|----|----|---|---|
| 1st St East side          | 15 | 2  | 0 | 0 |
| 1st St West side          | 0  | 9  | 0 | 0 |
| Fremont East side         | 9  | 3  | 0 | 0 |
| Fremont West side         | 0  | 9  | 0 | 0 |
| Total                     | 24 | 23 | 0 | 0 |

| Parking change in proposed |     |    |    |     |
|----------------------------|-----|----|----|-----|
| condition                  | -20 | 15 | -7 | -11 |

<sup>\*</sup>part time bus stop was used for GGT stop but has since been relocated

Created by Kevin Shue

11/1/2020

# OUTREACH FRAMEWORK

The Soda planning process lasted two years and included a robust community outreach process. The Soda team hosted a wide-range of outreach events that sought to maximize the range of people and organizations that participate and give input into plan's development.

#### In-Person Outreach

In-person outreach activities included:

- Three large public workshops
- A neighborhood walking tour & community lunch
- Mobile Soda outreach pop-ups that focused on downtown office workers at their job sites
- A pop-up Soda planning office in a vacant retail space downtown
- A pop-up street party which included tactical architectural installations in to explore converting an underutilized city street into a public open space
- Presentations to community organizations
- Small group meetings and oneon-one meetings with merchants, property owners, building managers and developers of future buildings that front streets with immanent streetscape projects

| Date                      | Outreach Summary   |
|---------------------------|--|
| August 2, 2017            |  |
| August -<br>December 2017 | First Outreach Event: Kickoff and Project Overview   |
| September 10,<br>2017     | Focused Outreach Events, Lunch-and-Learns  |
| October 30, 2017          | Walking Tour and Street Party  |
| May 5, 2018               | Community Workshop Number 2  |
| Spring 2018               | Spear Street Cul-de-Sac Park Pop-up Party  |
| Spring 2018               | Soda Studio: Focused pop-up lunchtime outreach events for office workers   |
| Spring 2019               | Pop-up Planning Office at 160 Spear Street   |
| May 16 & 18, 2019         | Focused Outreach Events to Property Owners, Tenants, and Merchants along Corridors with Near-Term Streetscape Projects |
| July 31, 2019             | Community Workshop Number 3  |
| Fall 2019                 | Minna/Natoma Art Corridor Stakeholder Workshop   |

#### Online Outreach

In addition to in-person outreach meetings and events, the Soda project hosted two websites where members of the public were invited to learn about the planning process. The Planning Department hosted a traditional project website (https:// sfplanning.org/southdowntown) which contained basic project information a project like a project schedule, and summaries of and materials presented at outreach events. The East Cut CBD hosted an interactive website using the Neighborland platform (https://neighborland.com/sodasf) where members of the public were invited to comment on their priorities for the neighborhood. Over the course of the planning process, the Neighborland site saw over 3,000 unique visitors over 1,300 of which actively contributed to the site (meaning they commented, voted, shared an idea or took a survey).

# "Pull quote about community..."

-Author, work

# WHAT WE HEARD

The following summarizes community desires for improving safety and mobility in the neighborhood, improving the quality of the built environment, and seeding a vibrant neighborhood culture.

# Safety and Mobility

Public feedback indicated a strong preference for the City to invest in improving safety for all streetscape users with an emphasis on people walking, biking, and riding transit. Feedback also highlighted the public's desire for the City to better manage traffic in the plan area.

#### Walking

- Better enforcement on cars that that cars block crosswalks and other spaces intended for pedestrians
- Strong demand for traffic calming and roadway safety measures throughout the neighborhood
- Improved lighting of areas under bridges and in public stairwells.
- Improved wayfinding for people walking
- Improved wayfinding for people walking

#### **Transit**

 Faster and more frequent and more consistent public transit

#### **Biking**

- More places to securely store bikes
- Additional bike share stations in the neighborhood
- Strong demand for safer connected bike facilities

#### **Traffic Management**

- Better management of the curbside especially with regards to rideshare (i.e. Uber/Lyft) pickup and dropoff
- Improved traffic enforcement especially during rush hour and other strategies that improve pedestrian safety

# Elevate the Experience

These comments reflect the community's ideas for enlivening the culture life and improving overall livability in the South Downtown as well as ideas for informing the design and programming of future open spaces in the neighborhood. The implementation of many of the ideas generated in this category will be led by the East Cut CBD.

#### **Programming**

- Increased programming in public spaces such as interactive public art, performances, and activities that promote public health (e.g. exercise classes, gardening, dance classes)
- Providing activities for children
- Establishing a community market
- Scheduling for events that foster community interaction on evenings and weekends

#### **Social Services**

 Increased services to assist the neighborhood's homeless population

#### **Public Space Design**

- Public spaces that are clean, safe
- Places for socializing and sitting
- Providing children's play spaces
- Incorporating natural features like landscaping, trees, and water into the design of sidewalks and public open spaces

#### Retail

- Promoting more small retail businesses (vs. large chains)
- Neighborhood-serving retail as opposed to solely commuter-oriented retail
- Demand for more restaurants that are open during the weekend and after work hours

### Enhance the Built Environment

Public feedback in this category indicated a strong desire for more trees and greening, public art and places to sit.

#### **Sidewalks**

- Wide sidewalks and more spaces that prioritize people walking and biking
- Improved lighting, cleanliness, and overall safety in the neighborhoods public staircases and alleys
- Additional places for people to sit, including seating that can accommodate groups.

#### Art

 More public art, especially sculpture and other forms that the public can engage with

#### **Open Space**


- Park design features that accommodate children and dogs, community gardens and recreational sports
- Prevent private properties from gating off or restricting access to public open spaces

#### Greening

 The integration of green stormwater management features like rain gardens and green walls into the built environment

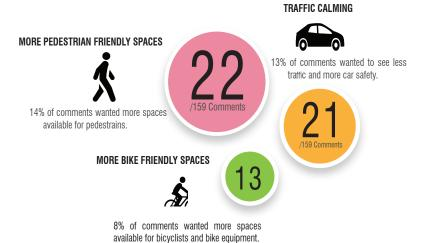


Participants were able to choose their three favorite activities out of a selection of thirteen different activities that were depicted on stamps. Beside are the top five activities that received the most stamps.



# SAFETY SOCIAL ATMOSPHERE STREET CLEANLINESS RETAIL SECTOR

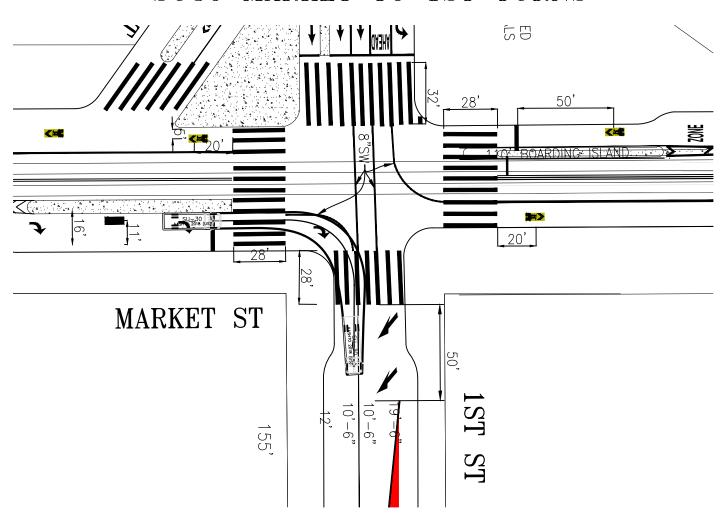
Out of all responses to the activities and comment cards, these were the overarching trends within the 200+ comments and responses.



South Downtown Design and Activation Plan

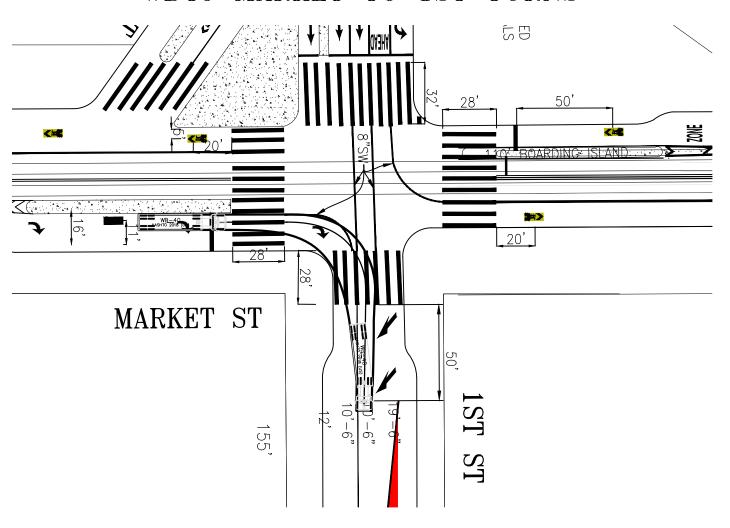


# SU30 MARKET TO 1ST TURNS



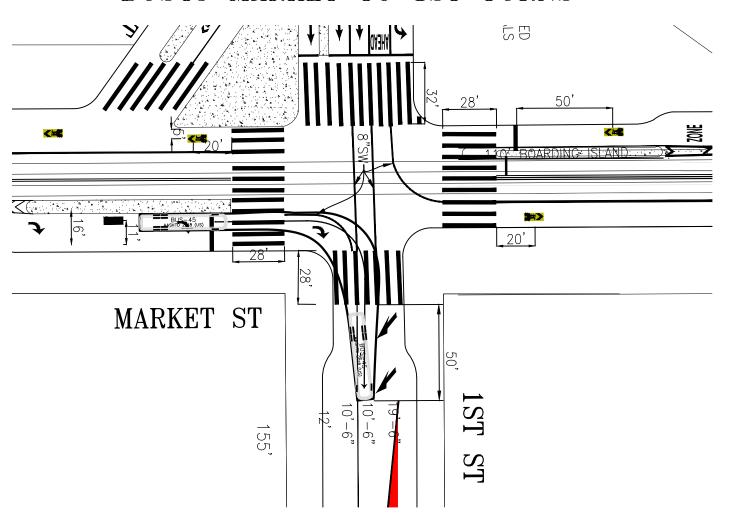


# WB40 MARKET TO 1ST TURNS



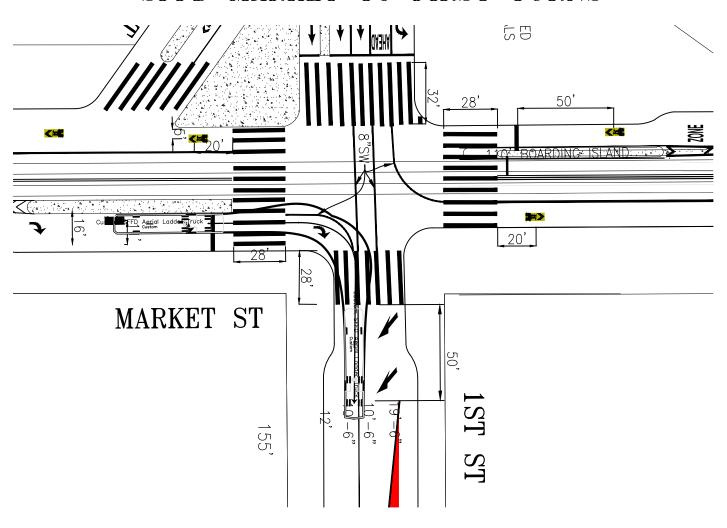


# BUS45 MARKET TO 1ST TURNS



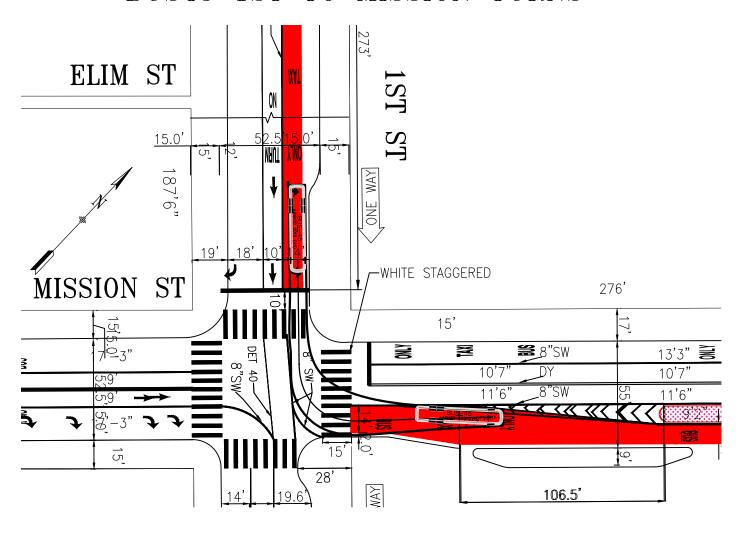


# SFFD MARKET TO FIRST TURNS



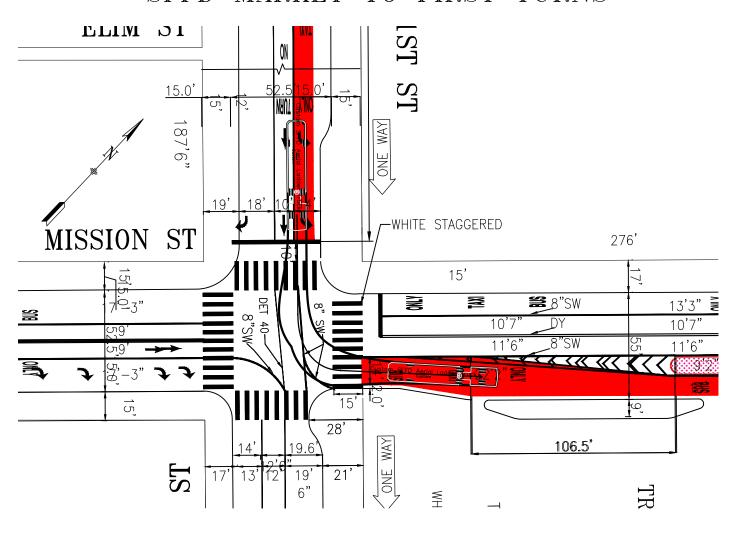


# BUS45 1ST TO MISSION TURNS



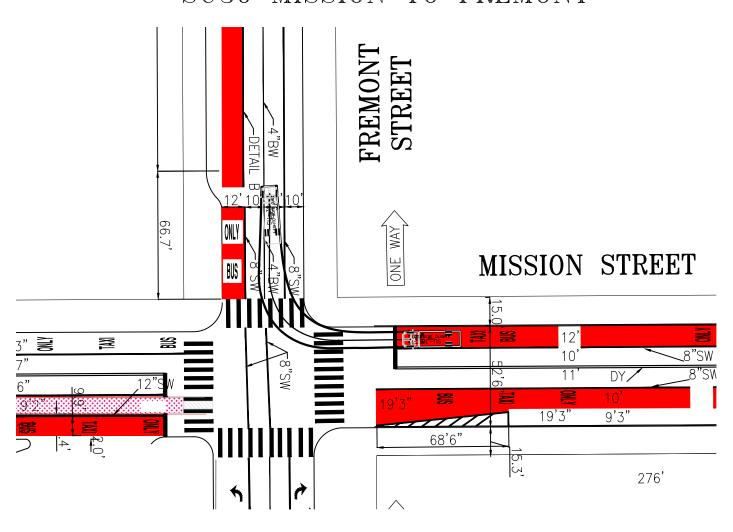
# TI.

## SFFD MARKET TO FIRST TURNS



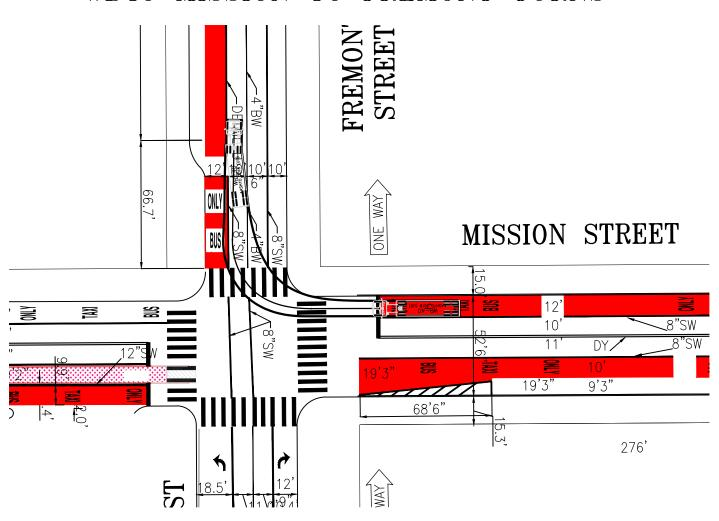


# SU30 MISSION TO FREMONT



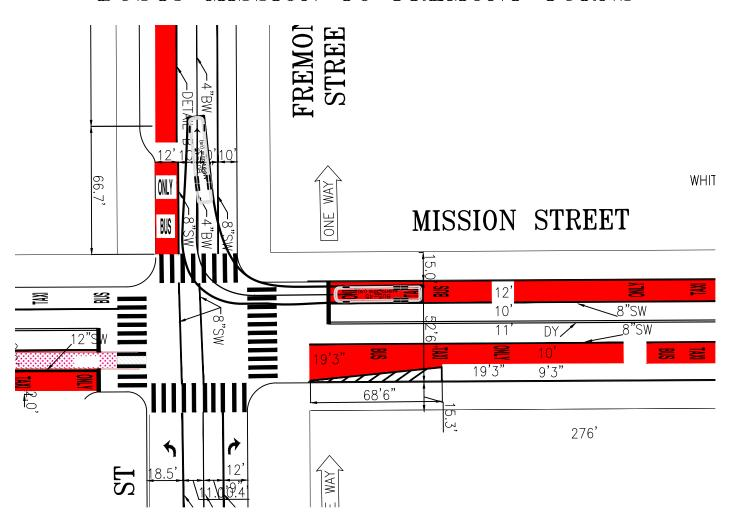


# WB40 MISSION TO FREMONT TURNS



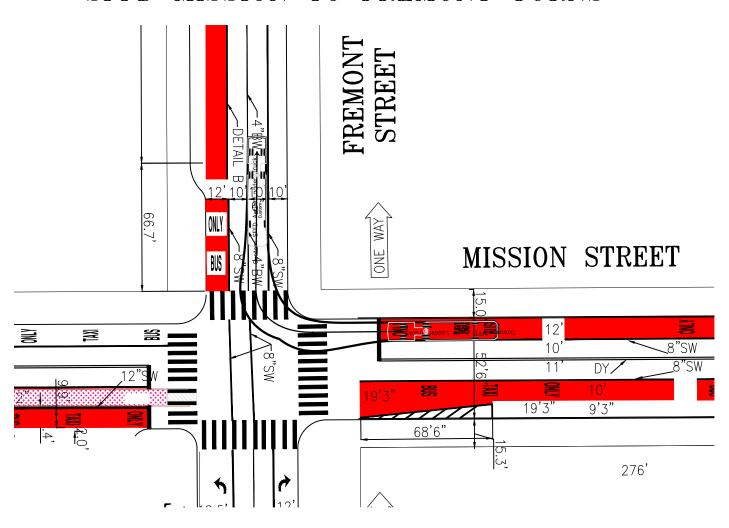


# BUS45 MISSION TO FREMONT TURNS





# SFFD MISSION TO FREMONT TURNS



Geographic Extent: 01ST ST from BUSH ST/MARKET ST to MISSION ST (0.15 miles/769.25 feet)

Spatial Intersect: No Restriction (SFMTA 20ft/150ft Buffer)

Data Range: 07/01/2015 to 06/30/2020

Pull Date: 10/14/2020

# Collision/Party/Victim Table Showing 1 to 30 of 30 entries

Count of Fatal Collisions: 0

Count of Non-Fatal Injury Collisions: 30

Total Count of Fatal/Non-Fatal Injury Collisions: 30

| Case ID   | Collision<br>Date | Collision<br>Time | Day of<br>Week | Primary<br>Road | Secondary<br>Road | Distance | Direction     | Party 1<br>Type | Party 1<br>Direction<br>of Travel | Party 1<br>Movement<br>Preceeding<br>Crash | Party 2<br>Type | Party 2<br>Direction<br>of Travel | Party 2<br>Movement<br>Preceeding<br>Crash | Vehicle<br>Code<br>Violation | Highest<br>Degree of<br>Injury   | Type of<br>Collision   | Motor<br>Vehicle<br>Involved<br>With | Weather | Lighting                   |
|-----------|-------------------|-------------------|----------------|-----------------|-------------------|----------|---------------|-----------------|-----------------------------------|--|-----------------|-----------------------------------|--|------------------------------|----------------------------------|------------------------|--------------------------------------|---------|----------------------------|
| 200234657 | 04/11/2020        | 20:11             | Saturday       | MARKET<br>ST    | 01ST ST           | 0        | Not<br>Stated | Driver          | East                              | Slowing/<br>Stopping                       | Driver          | South                             | Proceeding<br>Straight                     | CVC<br>21453(a)              | Injury<br>(Complaint<br>of Pain) | Broadside              | Other<br>Motor<br>Vehicle            | Clear   | Dark -<br>Street<br>Lights |
| 200146911 | 02/27/2020        | 10:32             | Thursday       | 01ST ST         | STEVENSON<br>ST   | 0        | Not<br>Stated | Bicyclist       | South                             | Proceeding<br>Straight                     | Pedestrian      | East                              | Other                                      | CVC<br>21950(a)              | Injury<br>(Other<br>Visible)     | Vehicle/<br>Pedestrian | Pedestrian                           | Clear   | Daylight                   |
| 190824542 | 10/31/2019        | 17:10             | Thursday       | 01ST ST         | STEVENSON<br>ST   | 105      | South         | Driver          | West                              | Entering<br>Traffic                        | Driver          | South                             | Proceeding<br>Straight                     | CVC<br>21804(a)              | Injury<br>(Severe)               | Broadside              | Other<br>Motor<br>Vehicle            | Clear   | Daylight                   |
| 190801932 | 10/23/2019        | 16:00             | Wednesday      | 01ST ST         | MARKET ST         | 0        | Not<br>Stated | Driver          | North                             | Stopped                                    | Other           | North                             | Stopped                                    | CVC<br>22100(b)              | Injury<br>(Complaint<br>of Pain) | Not Stated             | Other<br>Motor<br>Vehicle            | Clear   | Dark -<br>Street<br>Lights |
| 190569732 | 08/05/2019        | 01:53             | Monday         | MARKET<br>ST    | BUSH ST           | 0        | Not<br>Stated | Driver          | South                             | Proceeding<br>Straight                     | Driver          | West                              | Proceeding<br>Straight                     | CVC<br>21453(a)              | Injury<br>(Complaint<br>of Pain) | Broadside              | Other<br>Motor<br>Vehicle            | Clear   | Dark -<br>Street<br>Lights |
| 190522423 | 07/19/2019        | 01:14             | Friday         | MARKET<br>ST    | 01ST ST           | 0        | Not<br>Stated | Driver          | East                              | Making Left<br>Turn                        | Pedestrian      | South                             | Not Stated                                 | CVC<br>21801(a)              | Injury<br>(Other<br>Visible)     | Vehicle/<br>Pedestrian | Pedestrian                           | Clear   | Dark -<br>Street<br>Lights |
| 190522962 | 07/19/2019        | 09:30             | Friday         | 01ST ST         | STEVENSON<br>ST   | 0        | Not<br>Stated | Driver          | South                             | Changing<br>Lanes                          | Driver          | South                             | Proceeding<br>Straight                     | CVC<br>22107                 | Injury<br>(Complaint<br>of Pain) | Sideswipe              | Other<br>Motor<br>Vehicle            | Clear   | Daylight                   |
| 190077901 | 01/31/2019        | 15:26             | Thursday       | MISSION<br>ST   | 01ST ST           | 0        | Not<br>Stated | Driver          | South                             | Changing<br>Lanes                          | Driver          | South                             | Proceeding<br>Straight                     | CVC<br>22107                 | Injury<br>(Complaint<br>of Pain) | Sideswipe              | Other<br>Motor<br>Vehicle            | Cloudy  | Daylight                   |
| 190019408 | 01/08/2019        | 19:03             | Tuesday        | 01ST ST         | MARKET ST         | 63       | South         | Driver          | South                             | Proceeding<br>Straight                     | Driver          | South                             | Stopped                                    | CVC<br>21658(a)              | Injury<br>(Complaint<br>of Pain) | Sideswipe              | Other<br>Motor<br>Vehicle            | Clear   | Dark -<br>Street<br>Lights |
| 180958957 | 12/21/2018        | 04:17             | Friday         | MISSION<br>ST   | 01ST ST           | 0        | Not<br>Stated | Driver          | East                              | Proceeding<br>Straight                     |                 |                                   |  | CVC<br>22350                 | Injury<br>(Complaint<br>of Pain) | Other                  | Not Stated                           | Raining | Dark -<br>Street<br>Lights |
| 180587512 | 08/06/2018        | 15:00             | Monday         | 01ST ST         | MISSION ST        | 149      | North         | Driver          | South                             | Proceeding<br>Straight                     | Pedestrian      | Not<br>Stated                     | Stopped                                    | CVC<br>21100.3               | Injury<br>(Complaint<br>of Pain) | Vehicle/<br>Pedestrian | Pedestrian                           | Clear   | Daylight                   |
| 180382237 | 05/22/2018        | 18:10             | Tuesday        | 01ST ST         | MISSION ST        | 0        | Not<br>Stated | Driver          | South                             | Making Right<br>Turn                       | Pedestrian      | South                             | Other                                      | CVC<br>22107                 | Injury<br>(Complaint<br>of Pain) | Vehicle/<br>Pedestrian | Pedestrian                           | Clear   | Daylight                   |
| 180316361 | 04/29/2018        | 02:20             | Sunday         | MISSION<br>ST   | 01ST ST           | 0        | Not<br>Stated | Driver          | South                             | Proceeding<br>Straight                     | Driver          | West                              | Proceeding<br>Straight                     | CVC<br>21453(a)              | Injury<br>(Complaint<br>of Pain) | Broadside              | Other<br>Motor<br>Vehicle            | Clear   | Dark -<br>Street<br>Lights |

Geographic Extent: 01ST ST from BUSH ST/MARKET ST to MISSION ST (0.15 miles/769.25 feet) Spatial Intersect: No Restriction (SFMTA 20ft/150ft Buffer) Data Range: 07/01/2015 to 06/30/2020

Pull Date: 10/14/2020

| Case ID   | Collision<br>Date | Collision<br>Time | Day of<br>Week | Primary<br>Road | Secondary<br>Road | Distance | Direction     | Party 1<br>Type | Party 1<br>Direction<br>of Travel | Party 1<br>Movement<br>Preceeding<br>Crash | Party 2<br>Type | Party 2<br>Direction<br>of Travel | Party 2<br>Movement<br>Preceeding<br>Crash | Vehicle<br>Code<br>Violation | Highest<br>Degree of<br>Injury   | Type of<br>Collision   | Motor<br>Vehicle<br>Involved<br>With | Weather | Lighting                   |
|-----------|-------------------|-------------------|----------------|-----------------|-------------------|----------|---------------|-----------------|-----------------------------------|--|-----------------|-----------------------------------|--|------------------------------|----------------------------------|------------------------|--------------------------------------|---------|----------------------------|
| 180198802 | 03/16/2018        | 03:30             | Friday         | MISSION<br>ST   | 01ST ST           | 0        | Not<br>Stated | Driver          | East                              | Proceeding<br>Straight                     | Driver          | South                             | Proceeding<br>Straight                     | CVC<br>21453(a)              | Injury<br>(Complaint<br>of Pain) | Broadside              | Other<br>Motor<br>Vehicle            | Raining | Dark -<br>Street<br>Lights |
| 180149231 | 02/25/2018        | 11:35             | Sunday         | MARKET<br>ST    | 01ST ST           | 0        | Not<br>Stated | Driver          | South                             | Proceeding<br>Straight                     | Driver          | West                              | Proceeding<br>Straight                     | CVC<br>21453(a)              | Injury<br>(Complaint<br>of Pain) | Broadside              | Other<br>Motor<br>Vehicle            | Clear   | Daylight                   |
| 180000661 | 01/01/2018        | 07:30             | Monday         | 01ST ST         | MARKET ST         | 0        | Not<br>Stated | Driver          | West                              | Proceeding<br>Straight                     | Driver          | South                             | Proceeding<br>Straight                     | CVC<br>21453(a)              | Injury<br>(Complaint<br>of Pain) | Broadside              | Other<br>Motor<br>Vehicle            | Clear   | Dusk -<br>Dawn             |
| 170996280 | 12/09/2017        | 14:31             | Saturday       | MARKET<br>ST    | 01ST ST           | 0        | Not<br>Stated | Bicyclist       | South                             | Proceeding<br>Straight                     |                 |                                   |  | CVC<br>Unknown               | Injury<br>(Complaint<br>of Pain) | Other                  | Non-<br>Collision                    | Clear   | Daylight                   |
| 170601495 | 07/24/2017        | 10:45             | Monday         | MARKET<br>ST    | BUSH ST           | 0        | Not<br>Stated | Pedestrian      | East                              | Entering<br>Traffic                        | Driver          | South                             | Making Right<br>Turn                       | CVC<br>21954(a)              | Injury<br>(Complaint<br>of Pain) | Vehicle/<br>Pedestrian | Pedestrian                           | Clear   | Daylight                   |
| 170531701 | 06/30/2017        | 03:14             | Friday         | MISSION<br>ST   | 01ST ST           | 0        | Not<br>Stated | Driver          | West                              | Proceeding<br>Straight                     | Driver          | South                             | Proceeding<br>Straight                     | CVC<br>21453(a)              | Injury<br>(Other<br>Visible)     | Broadside              | Other<br>Motor<br>Vehicle            | Clear   | Dark -<br>Street<br>Lights |
| 170250462 | 03/27/2017        | 11:00             | Monday         | 01ST ST         | STEVENSON<br>ST   | 123      | South         | Driver          | South                             | Changing<br>Lanes                          | Driver          | South                             | Proceeding<br>Straight                     | CVC<br>21658(a)              | Injury<br>(Complaint<br>of Pain) | Rear End               | Other<br>Motor<br>Vehicle            | Clear   | Daylight                   |
| 170113779 | 02/09/2017        | 16:37             | Thursday       | 01ST ST         | MARKET ST         | 0        | Not<br>Stated | Driver          | South                             | Proceeding<br>Straight                     | Pedestrian      | South                             | Stopped In<br>Road                         | CVC<br>7.2.40                | Injury<br>(Complaint<br>of Pain) | Vehicle/<br>Pedestrian | Pedestrian                           | Raining | Daylight                   |
| 161031627 | 12/20/2016        | 11:50             | Tuesday        | 01ST ST         | MARKET ST         | 10       | South         | Pedestrian      | East                              | Proceeding<br>Straight                     | Driver          | South                             | Making Right<br>Turn                       | CVC<br>21954(a)              | Injury<br>(Complaint<br>of Pain) | Vehicle/<br>Pedestrian | Pedestrian                           | Clear   | Daylight                   |
| 160688174 | 08/25/2016        | 10:53             | Thursday       | 01ST ST         | MARKET ST         | 0        | Not<br>Stated | Driver          | South                             | Stopped In<br>Road                         | Pedestrian      | West                              | Other                                      | CVC<br>21950(a)              | Injury<br>(Complaint<br>of Pain) | Vehicle/<br>Pedestrian | Pedestrian                           | Clear   | Daylight                   |
| 160548647 | 07/07/2016        | 09:01             | Thursday       | 01ST ST         | STEVENSON<br>ST   | 0        | Not<br>Stated | Driver          | South                             | Making Left<br>Turn                        | Driver          | South                             | Proceeding<br>Straight                     | CVC<br>22100(b)              | Injury<br>(Other<br>Visible)     | Broadside              | Other<br>Motor<br>Vehicle            | Cloudy  | Daylight                   |
| 160251615 | 06/27/2016        | 16:08             | Monday         | 01ST ST         | MARKET ST         | 114      | South         | Pedestrian      | East                              | Entering<br>Traffic                        | Driver          | South                             | Proceeding<br>Straight                     | CVC<br>21950(a)              | Injury<br>(Other<br>Visible)     | Vehicle/<br>Pedestrian | Pedestrian                           | Clear   | Daylight                   |
| 160400097 | 05/16/2016        | 11:45             | Monday         | MARKET<br>ST    | 01ST ST           | 0        | Not<br>Stated | Bicyclist       | East                              | Proceeding<br>Straight                     |                 |                                   |  | CVC<br>Unknown               | Injury<br>(Other<br>Visible)     | Other                  | Not Stated                           | Clear   | Daylight                   |
| 160521615 | 03/27/2016        | 16:08             | Sunday         | 01ST ST         | MARKET ST         | 114      | South         | Pedestrian      | East                              | Entering<br>Traffic                        | Driver          | South                             | Proceeding<br>Straight                     | CVC<br>21950(b)              | Injury<br>(Other<br>Visible)     | Vehicle/<br>Pedestrian | Pedestrian                           | Clear   | Daylight                   |
| 160221467 | 03/16/2016        | 13:30             | Wednesday      | 01ST ST         | STEVENSON<br>ST   | 0        | Not<br>Stated | Pedestrian      | West                              | Other                                      | Driver          | South                             | Proceeding<br>Straight                     | CVC<br>21954(a)              | Injury<br>(Other<br>Visible)     | Vehicle/<br>Pedestrian | Pedestrian                           | Clear   | Daylight                   |
| 160000794 | 01/01/2016        | 03:08             | Friday         | 01ST ST         | MISSION ST        | 0        | Not<br>Stated | Driver          | South                             | Making Left<br>Turn                        | Driver          | South                             | Proceeding<br>Straight                     | CVC<br>22100(b)              | Injury<br>(Complaint<br>of Pain) | Broadside              | Other<br>Motor<br>Vehicle            | Clear   | Dark -<br>Street<br>Lights |

Geographic Extent: 01ST ST from BUSH ST/MARKET ST to MISSION ST (0.15 miles/769.25 feet) Spatial Intersect: No Restriction (SFMTA 20ft/150ft Buffer) Data Range: 07/01/2015 to 06/30/2020

Pull Date: 10/14/2020

| Case ID   | Collision<br>Date | Collision<br>Time | Day of<br>Week | Primary<br>Road | Secondary<br>Road | Distance | Direction | Party 1<br>Type | Party 1<br>Direction<br>of Travel | Party 1<br>Movement<br>Preceeding<br>Crash | Party 2<br>Type | Party 2<br>Direction<br>of Travel | Party 2<br>Movement<br>Preceeding<br>Crash | Vehicle<br>Code<br>Violation | Highest<br>Degree of<br>Injury | Type of<br>Collision   | Motor<br>Vehicle<br>Involved<br>With | Weather | Lighting |
|-----------|-------------------|-------------------|----------------|-----------------|-------------------|----------|-----------|-----------------|-----------------------------------|--|-----------------|-----------------------------------|--|------------------------------|--------------------------------|------------------------|--------------------------------------|---------|----------|
| 150809346 | 09/15/2015        | 10:00             | Tuesday        | 01ST ST         | JESSIE ST         | 20       | South     | Pedestrian      | East                              | Proceeding<br>Straight                     | Driver          | South                             | Proceeding<br>Straight                     | CVC<br>21954(a)              | Injury<br>(Other<br>Visible)   | Vehicle/<br>Pedestrian | Pedestrian                           | Cloudy  | Daylight |

Geographic Extent: 01ST ST from BUSH ST/MARKET ST to MISSION ST (0.15 miles/769.25 feet)

Spatial Intersect: No Restriction (SFMTA 20ft/150ft Buffer)

Data Range: 07/01/2015 to 06/30/2020

Pull Date: 10/14/2020

#### **Metadata Information**

#### **Collision Filters**

Database Source: TransBASESF.org Database Pull Date: 10/14/2020 Collision Level: Injury Collisions Boundary: 01ST ST from BUSH ST/MARKET ST to MISSION ST (0.15 miles/769.25 feet) Collision Dates: 07/01/2015 to 06/30/2020 Collision Month Filter(s): No Restrictions Collision Distance: Any Distance Collision Severity Filter(s): No Restrictions Primary Collision Factor Filter(s): No Restrictions Collision Type Filter(s): No Restrictions Intersection/Midblock: No Restriction (SFMTA 20ft/150ft Buffer)

#### Party Filters

Party Involved Type: No Restrictions Party Involved Gender: No Restrictions Party Involved at Fault: No Restrictions Party Involved Age: No Restriction Party Involved Sobriety: No Restrictions Party Involved Condition: No Restrictions Party Involved Direction of Travel: No Restrictions Party Involved Safety Equipment 1: No Restrictions Party Involved Safety Equipment 2: No Restrictions Party Involved Insurance: No Restrictions Party Involved Other Associated Factors: No Restrictions

Party Involved Movement Preceding Collision: No Restrictions Party Involved Vehicle Type: No Restrictions Party Involved Race: No Restrictions Party Involved Special Info: No Restrictions

#### Victim Filters

Victim Involved Role: No Restrictions Victim Involved Degree of Injury: No Restrictions Victim Involved Age: No Restriction Victim Involved Seating Position: No Restrictions Victim Involved Safety Equipment: No Restrictions Victim Involved Ejected: No Restrictions

#### **Environmental Filters**

Neaest Traffic Control: No Restriction Intersecting Speed Limit: No Restriction Intersecting Network: No Restriction Intersecting Street Class: No Restriction Weather Description: No Restrictions Lighting Description: No Restrictions

Geographic Extent: FREMONT ST from FRONT ST/MARKET ST to MISSION ST (0.12 miles/644.89 feet)

Spatial Intersect: No Restriction (SFMTA 20ft/150ft Buffer)

Data Range: 07/01/2015 to 06/30/2020

Pull Date: 10/14/2020

# Collision/Party/Victim Table Showing 1 to 11 of 11 entries

Count of Fatal Collisions: 0

Count of Non-Fatal Injury Collisions: 11

Total Count of Fatal/Non-Fatal Injury Collisions: 11

| Case ID   | Collision<br>Date | Collision<br>Time | Day of<br>Week | Primary<br>Road | Secondary<br>Road | Distance | Direction     | Party 1<br>Type | Party 1<br>Direction<br>of Travel | Party 1<br>Movement<br>Preceeding<br>Crash | Party 2<br>Type | Party 2<br>Direction<br>of Travel | Party 2<br>Movement<br>Preceeding<br>Crash | Vehicle<br>Code<br>Violation | Highest<br>Degree of<br>Injury   | Type of<br>Collision   | Motor<br>Vehicle<br>Involved<br>With | Weather | Lighting                   |
|-----------|-------------------|-------------------|----------------|-----------------|-------------------|----------|---------------|-----------------|-----------------------------------|--|-----------------|-----------------------------------|--|------------------------------|----------------------------------|------------------------|--------------------------------------|---------|----------------------------|
| 190766778 | 10/11/2019        | 16:20             | Friday         | FREMONT<br>ST   | MISSION<br>ST     | 108      | North         | Pedestrian      | Not<br>Stated                     | Proceeding<br>Straight                     | Driver          | North                             | Making Left<br>Turn                        | CVC<br>21955                 | Injury<br>(Complaint<br>of Pain) | Vehicle/<br>Pedestrian | Pedestrian                           | Clear   | Daylight                   |
| 190250088 | 04/08/2019        | 19:30             | Monday         | MISSION<br>ST   | FREMONT<br>ST     | 0        | Not<br>Stated | Driver          | North                             | Proceeding<br>Straight                     | Driver          | East                              | Proceeding<br>Straight                     | CVC<br>21453(a)              | Injury<br>(Other<br>Visible)     | Broadside              | Other Motor<br>Vehicle               | Raining | Dusk -<br>Dawn             |
| 190167574 | 03/07/2019        | 21:45             | Thursday       | FREMONT<br>ST   | MARKET<br>ST      | 0        | Not<br>Stated | Driver          | East                              | Proceeding<br>Straight                     | Driver          | North                             | Proceeding<br>Straight                     | CVC<br>21453(a)              | Injury<br>(Complaint<br>of Pain) | Broadside              | Other Motor<br>Vehicle               | Clear   | Dark -<br>Street<br>Lights |
| 190105308 | 02/11/2019        | 16:40             | Monday         | MISSION<br>ST   | FREMONT<br>ST     | 0        | Not<br>Stated | Driver          | North                             | Making Left<br>Turn                        | Driver          | West                              | Proceeding<br>Straight                     | CVC<br>22101(d)              | Injury<br>(Complaint<br>of Pain) | Broadside              | Other Motor<br>Vehicle               | Cloudy  | Daylight                   |
| 190023324 | 01/10/2019        | 06:35             | Thursday       | FREMONT<br>ST   | MARKET<br>ST      | 358      | South         | Other           | Not<br>Stated                     | Not Stated                                 | Driver          | North                             | Proceeding<br>Straight                     | CVC Other<br>than<br>driver  | Injury<br>(Complaint<br>of Pain) | Other                  | Other<br>Object                      | Clear   | Dark -<br>Street<br>Lights |
| 180830123 | 11/01/2018        | 14:25             | Thursday       | MARKET<br>ST    | FRONT ST          | 0        | Not<br>Stated | Bicyclist       | South                             | Proceeding<br>Straight                     | Other           | West                              | Not Stated                                 | CVC<br>21202(a)              | Injury<br>(Complaint<br>of Pain) | Broadside              | Bicycle                              | Clear   | Daylight                   |
| 180480756 | 06/28/2018        | 18:40             | Thursday       | MISSION<br>ST   | FREMONT<br>ST     | 0        | Not<br>Stated | Driver          | East                              | Proceeding<br>Straight                     | Pedestrian      | East                              | Slowing/<br>Stopping                       | CVC<br>Unknown               | Injury<br>(Complaint<br>of Pain) | Vehicle/<br>Pedestrian | Pedestrian                           | Clear   | Daylight                   |
| 180273755 | 04/13/2018        | 15:32             | Friday         | MARKET<br>ST    | FRONT ST          | 0        | Not<br>Stated | Other           | West                              | Proceeding<br>Straight                     | Driver          | West                              | Proceeding<br>Straight                     | CVC<br>Unknown               | Injury<br>(Other<br>Visible)     | Sideswipe              | Other Motor<br>Vehicle               | Clear   | Daylight                   |
| 170815113 | 10/06/2017        | 09:30             | Friday         | MISSION<br>ST   | FREMONT<br>ST     | 0        | Not<br>Stated | Pedestrian      | North                             | Making Right<br>Turn                       | Driver          | East                              | Proceeding<br>Straight                     | CVC<br>21451(c)              | Injury<br>(Complaint<br>of Pain) | Vehicle/<br>Pedestrian | Pedestrian                           | Clear   | Daylight                   |
| 170293531 | 04/10/2017        | 15:24             | Monday         | MARKET<br>ST    | FRONT ST          | 0        | Not<br>Stated | Bicyclist       | East                              | Proceeding<br>Straight                     | Driver          | North                             | Proceeding<br>Straight                     | CVC<br>21453(a)              | Injury<br>(Complaint<br>of Pain) | Broadside              | Bicycle                              | Clear   | Daylight                   |
| 160520140 | 06/27/2016        | 06:22             | Monday         | FREMONT<br>ST   | MARKET<br>ST      | 300      | South         | Pedestrian      | North                             | Backing                                    | Driver          | South                             | Proceeding<br>Straight                     | CVC<br>21955                 | Injury<br>(Complaint<br>of Pain) | Vehicle/<br>Pedestrian | Pedestrian                           | Clear   | Daylight                   |

Geographic Extent: FREMONT ST from FRONT ST/MARKET ST to MISSION ST (0.12 miles/644.89 feet)

Spatial Intersect: No Restriction (SFMTA 20ft/150ft Buffer)

Data Range: 07/01/2015 to 06/30/2020

Pull Date: 10/14/2020

#### **Metadata Information**

#### **Collision Filters**

Database Source: TransBASESF.org Database Pull Date: 10/14/2020 Collision Level: Injury Collisions Boundary: FREMONT ST from FRONT ST/ MARKET ST to MISSION ST (0.12 miles/644.89 feet) Collision Dates: 07/01/2015 to 06/30/2020 Collision Month Filter(s): No Restrictions Collision Distance: Any Distance Collision Severity Filter(s): No Restrictions Primary Collision Factor Filter(s): No Restrictions Collision Type Filter(s): No Restrictions Intersection/Midblock: No Restriction (SFMTA 20ft/150ft Buffer)

#### Party Filters

Party Involved Type: No Restrictions Party Involved Gender: No Restrictions Party Involved at Fault: No Restrictions Party Involved Age: No Restriction Party Involved Sobriety: No Restrictions Party Involved Condition: No Restrictions Party Involved Direction of Travel: No Restrictions Party Involved Safety Equipment 1: No Restrictions Party Involved Safety Equipment 2: No Restrictions Party Involved Insurance: No Restrictions Party Involved Other Associated Factors: No Restrictions

Party Involved Movement Preceding Collision: No Restrictions Party Involved Vehicle Type: No Restrictions Party Involved Race: No Restrictions Party Involved Special Info: No Restrictions

#### Victim Filters

Victim Involved Role: No Restrictions Victim Involved Degree of Injury: No Restrictions Victim Involved Age: No Restriction Victim Involved Seating Position: No Restrictions Victim Involved Safety Equipment: No Restrictions Victim Involved Ejected: No Restrictions

#### **Environmental Filters**

Neaest Traffic Control: No Restriction Intersecting Speed Limit: No Restriction Intersecting Network: No Restriction Intersecting Street Class: No Restriction Weather Description: No Restrictions Lighting Description: No Restrictions