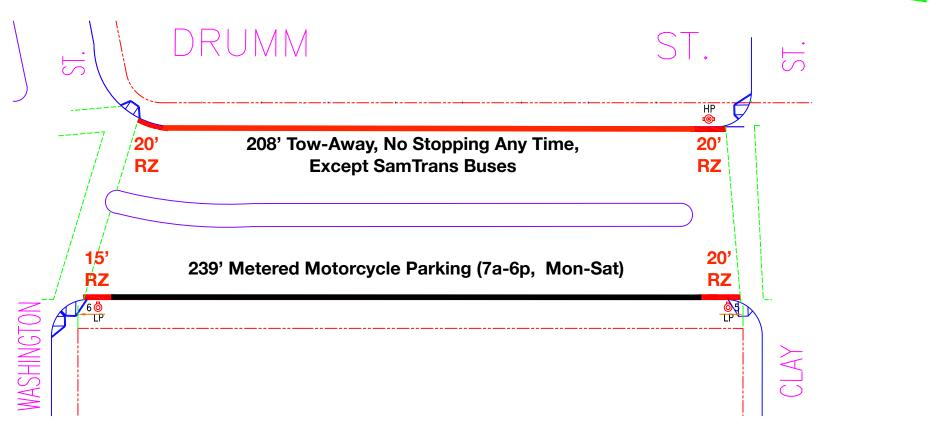
SFMTA - TASC SUMMARY SHEET

ProCtoff Date: 24 Jun 24														
PreStaff_Date: 24-Jun-21	Public Hearing Consent	No objections:												
Requested_by: SFMTA	Public Hearing Regular	Item Held:												
Handled: Mark Dreger Section Head: M. Sallaberry	Informational / Other PH - Consent	Other:												
Location: Drumm Street, between	Location: Drumm Street, between Washington and Clay streets													
	ans bus stop and motorcycle park	ing												
PROPOSAL / REQUEST: ESTABLISH – METERED MOTORCYC Drumm Street, west side, from 15 feet s														
ESTABLISH – TOW-AWAY, NO STOP Drumm Street, east side, from 20 feet n														
ESTABLISH – RED ZONE Drumm Street, west side, from Washing Drumm Street, west side, from Clay Str Drumm Street, east side, from Washing Drumm Street, east side, from Clay Street	eet to 20 feet northerly ton Street to 20 feet southerly													
These changes move the location of SamTrans' Financial District layover on Drumm Street, based on changes with the Central Embarcadero Safety Project. The existing SamTrans bus zone moves from the west side of the street to the east side, switching places with metered motorcycle parking, which moves to the west side. (Supervisor District 3)														
Mark Dreger, mark.dreger@sfmta.com	OMMENTS													
BACKGROUND INFORMATION / COMMENTS The Central Embarcadero Safety Project is making changes to the Embarcadero between Mission Street and Broadway, under Port jurisdiction. To provide more loading space and better utilize the curb space in front of the Ferry Building, staff coordinated with SamTrans to adjust bus stops and routes to better serve passengers, including those connecting with ferries. These changes establish a new clockwise loop for SamTrans buses, with the Financial District layover moving from the west side of Drumm Street between Washington and Clay streets to its east side. Staff tested the new routing for buses in the field with SamTrans staff and have coordinated with SFMTA Transit Engineering staff on the changes.														
UEADINO NOTIFICATION AND TO		MENTAL OF SARANCE SY												
HEARING NOTIFICATION AND PR		MENTAL CLEARANCE BY: 「A ☐ Attached ☐ Pending												

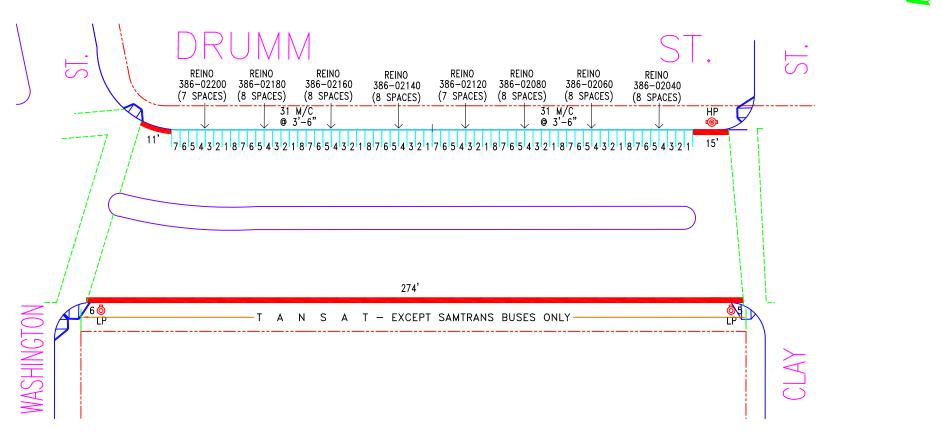






NO.	REVISION DESCRIPTION BY DATE DIR/RES							3.a	Est.T/	A,MOS	M/C#20	3-11,(#	¥213-33	3) JB	12/18/1	318120	4.150	SAN FRANCISCO MUNICIPAL TRANSPORTATION AGENC					
1	1 Establish SBLZ#214,216,218,220,222						5/28/13	5109	3.b	Est.MS	S-M/C	#214-20	(MOS#2	14-22)	JB	12/18/1	18120	4.150	CITY AND COUNTY OF SAN FRANCISCO				
2	Resto	ore#214,	16,18,2	0,22(po	st const	.) JB	5/28/13			PARKING N								PARKING METER SPACES					
- Pad (COO) Area	TOW-AWAY METER CT. GENER								LO	ADIN	G	METERED SPACES							DRUMM ST. (DRM, 386)				
SIDE	AM	PM	SS	MS	GMP	MC	TIMES	DAYS	ML	MTL	6-W	15 MIN	30 MIN	1 HR	2 HR	10 HR	4 HR	TOTAL	(200) BLOCK Meters # 386-02XXY AREA				
ODD																			CLAY ST. TO WASHINGTON ST.				
EVEN				8		62	7A-6P	M-SA								62		62	SCALE: $1''=40'$ DATE: $5/28/13$ BY: JB				

Existing Meter Drawing





NO. 1 2	_	olish SBI		216,218)N 3,220,222 st const		DATE 5/28/13 5/28/13	DIR/RES 5109	3.a 3.b	*				#213-33 214-22)	-	JB 12/18/18 181204.150 JB 12/18/19 181204.150 CITY AND COUNTY OF SAN FRANCES PARKING METER SPACES							
Pat (000)/ww	TOW-AWAY METER CT. GENERAL							LO	LOADING METERED SPACES								DRUMM ST. (DRM, 386) (200) BLOCK						
SIDE	AM	PM	SS	MS	GMP	МС	TIMES	DAYS	ML	MTL	6-W	15 MIN	30 MIN	1 HR	2 HR	10 HR	4 HR	TOTAL		AREA			
ODD																				CLAY ST. T	1		
EVEN				8		62	7A-6P	M-SA								62		62	SCALE:	1"=40'	DATE: 5/28/13	BY: JB	

Summary of SamTrans' feedback

Drumm St btw Clay St & Washington St

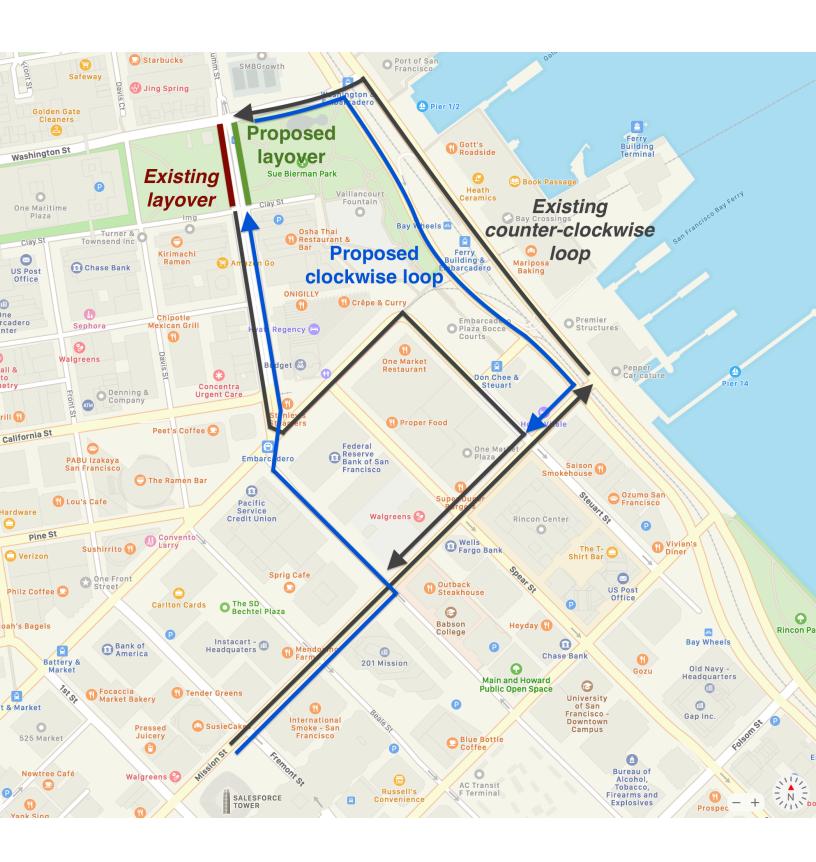
Reviewed: new layover on east side of street

- More usable space on east side because there's a big tree that sticks out in the west side (existing layover) that SamTrans buses regularly hit
 - · A hatched yellow box with cone were placed along the curb to encourage operators to avoid hitting it
- Room for three 60-foot buses (maybe also a 4th 40' bus) on the west side (proposed new layover); no issues with trees blocking doors

Drumm St & Washington St

Tested: NBRT

• Turn is OK with a 20' RZ with flexible posts on Drumm St to encourage bus operators to swing out left before turning right onto Washington St



NB Drumm St (east side) looking from Clay St



SB Drumm St (west side) looking from Washington St

