









MUNIFORWARD



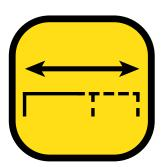


Proposal Detail: Broderick to Divisadero




ALTERNATIVE B ONLY Part-Time Transit Lane on eastbound Chestnut from Broderick to Van Ness

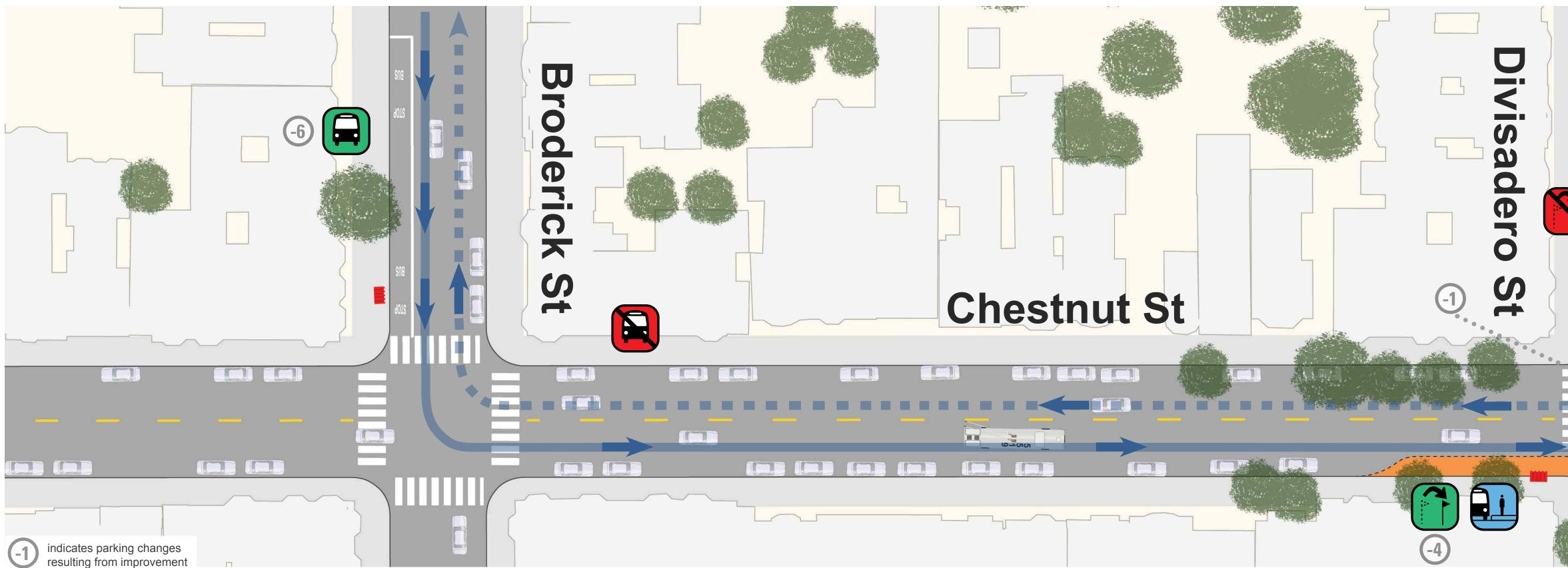




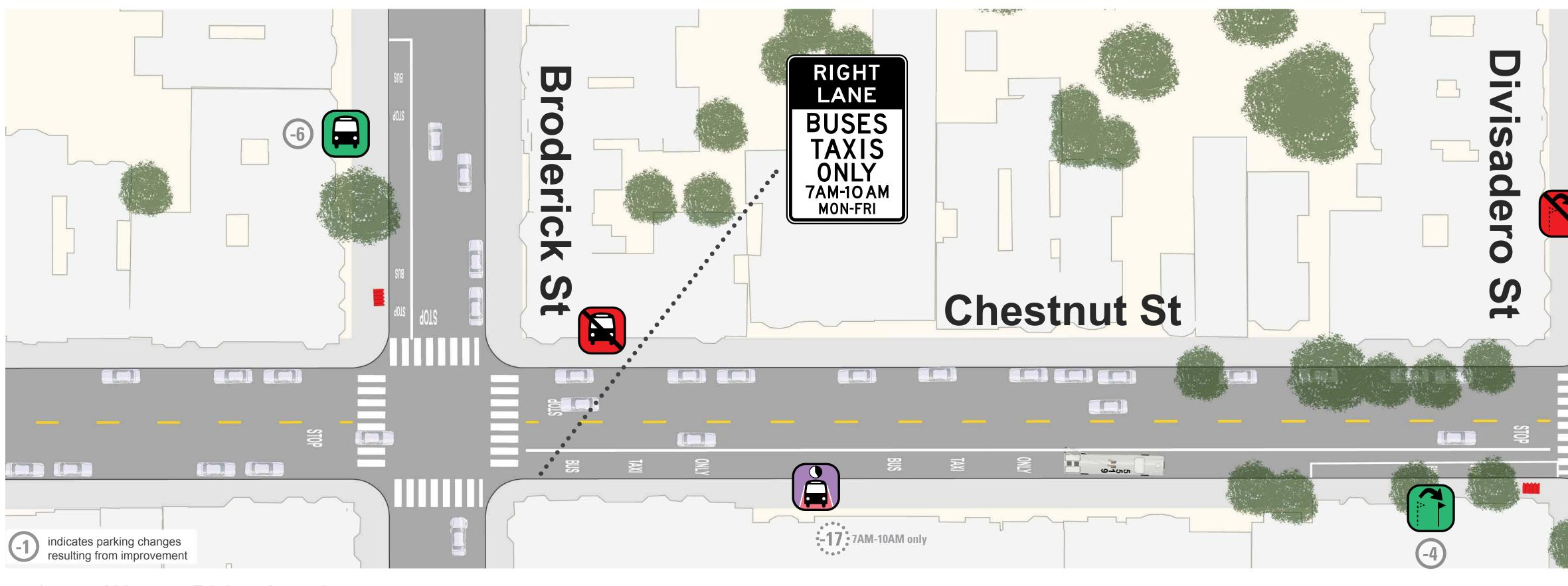
Extend Bus Zone at Divisadero (westbound)



ALTERNATIVE A



ALTERNATIVE B



West to Richardson Ave







New Stop at Broderick (inbound)

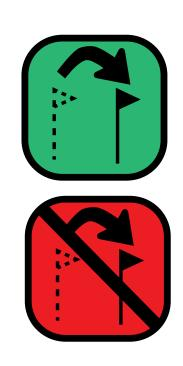


ALTERNATIVE A ONLY New Transit Bulb at Divisadero (eastbound)

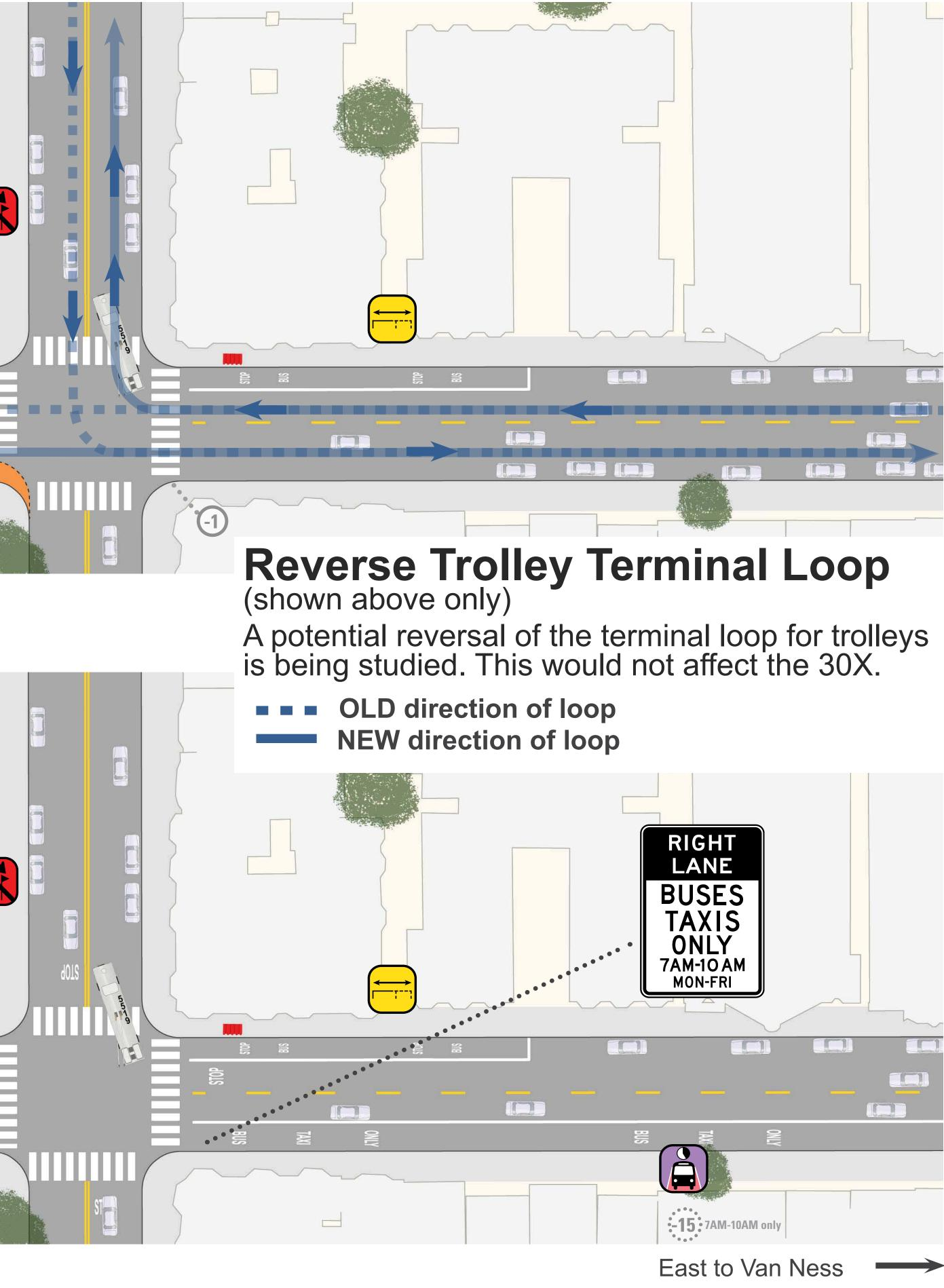
Remove Stop at Broderick (outbound) This stop would remain for 30X.

MUNIFORWARD





Relocate Stop at Divisadero (inbound) from north to south side of intersection. The 30X stop would not be relocated.



MuniForward f facebook.com/muniforward




Proposal Detail: Scott to Pierce



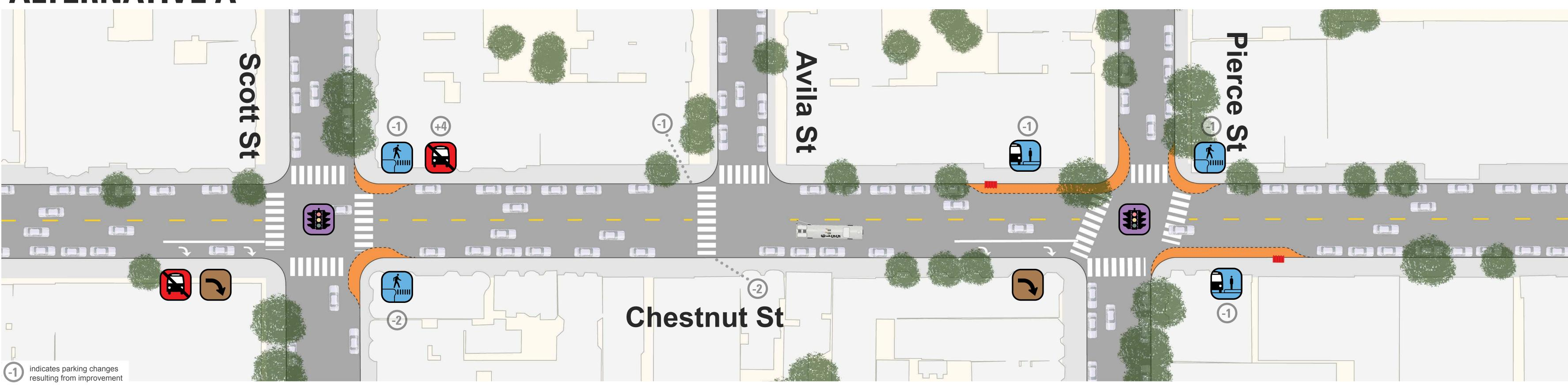
ALTERNATIVE B ONLY Part-Time Transit Lane on eastbound Chestnut from Broderick to Van Ness



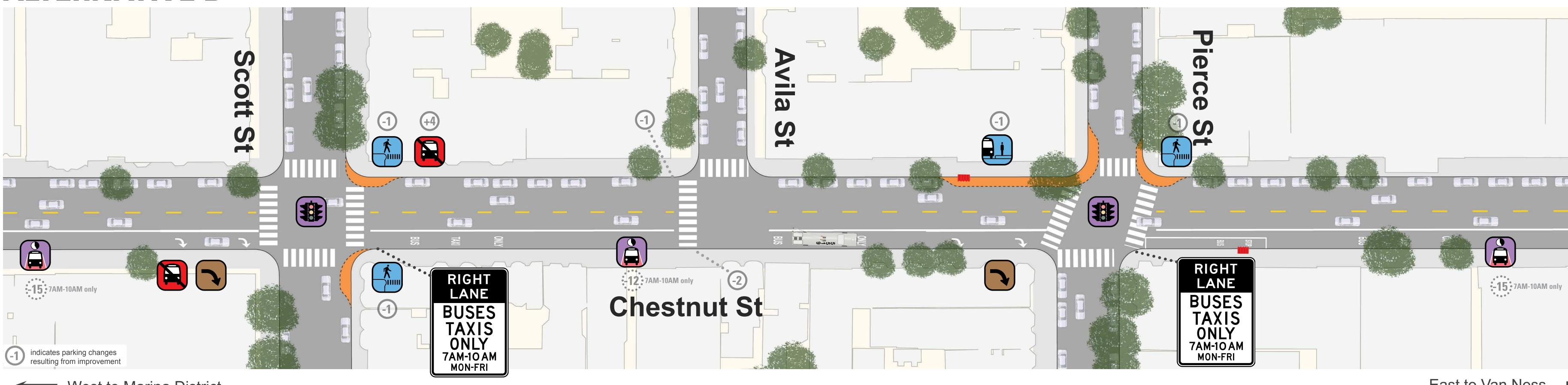


New Right Turn Pockets at Scott and at Pierce (eastbound)

ALTERNATIVE A



ALTERNATIVE B



West to Marina District



SFMTA Municipal Transportation Agency



Remove Stops at Scott



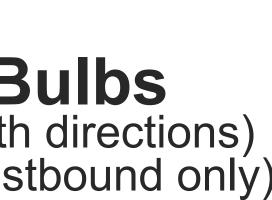
New Pedestrian Bulbs at Scott, Avila, and Pierce



New Transit Bulbs ALT A at Pierce (both directions) **ALT B** at Pierce (westbound only)

March 4, 2015 Fort Mason

MUNIFORWARD





New Traffic Signal OR Traffic Calming at Pierce and Scott

(traffic signal option shown below)

East to Van Ness



MuniForward facebook.com/muniforward

