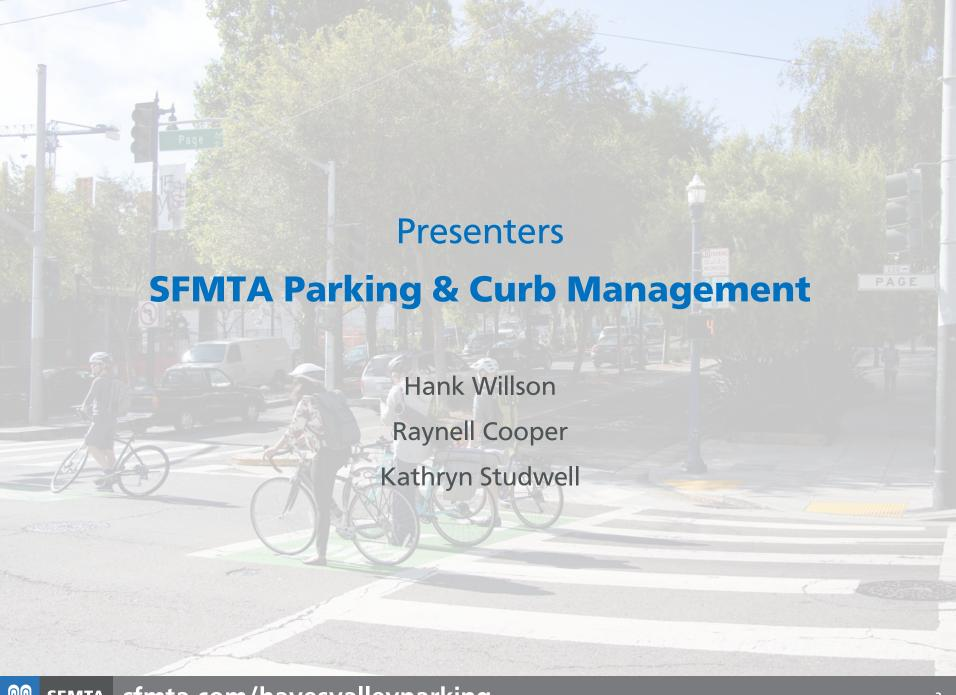


Hayes Valley Parking & Curb Management Plan Community Meeting

February 17, 2021

Co-Sponsors





Agenda

- Purpose
- Issues
- Planning process and outreach
- Proposals
 - Residential Permit Parking
 - Pay or Permit Parking
 - Hayes Street curb modifications
- Project timeline & next steps
- Questions & comments

Purpose

- Implement Market/ Octavia plan
- City policies that encourage alternative/active transportation
- Meet sustainability goals that require reduced vehicle use



Market-Octavia Neighborhood Plan




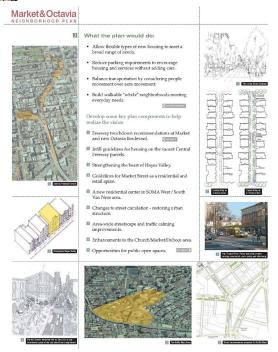




www.marketoctavia.betterneighborhoods.org







SFMTA Strategic Plan Objectives

Goal 2: Make transit and other sustainable modes of transportation the most attractive and preferred means of travel.

Objective 2.2: Enhance and expand use of the city's sustainable modes of transportation.

Objective 2.3: Manage congestion and parking demand to support the Transit First Policy.

Goal 3: Improve the quality of life and environment in San Francisco and the region.

Objective 3.2: Advance policies and decisions in support of sustainable transportation and land use principles.

Objective 3.4: Provide environmental stewardship to improve air quality, enhance resource efficiency, and address climate change.






Hayes Valley: Before









Hayes Valley: Now













Planning issues

- Increasing demand on limited curb & more circling for parking
- Need more flexibility in <u>curb management</u> for mixed uses (residential & commercial)
- Increased requests for RPP Area expansion
- Support local business vitality



Curb management has always been a challenge in San Francisco



Many users competing for curb space; new curb uses are growing and expanding







Lack of loading space creates safety hazards, transit delay

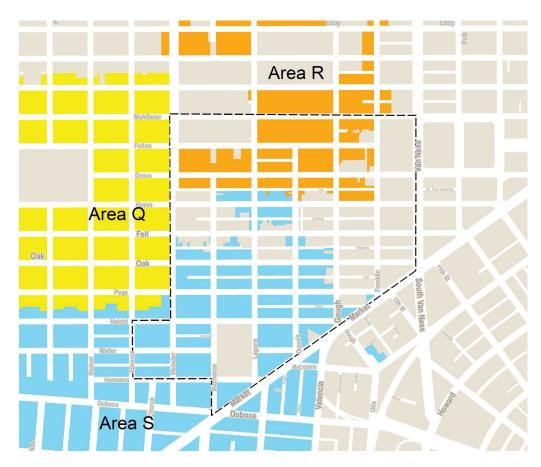






Existing RPP Area

- Not all residents are eligible for the benefit
- Neighborhood is divided into two RPP Areas
- Area S is the largest RPP Area in the city.
- People outside Hayes Valley park there for downtown jobs



Planning timeline

Working Group meetings:


- November 14, 2018
- February 19, 2019
- July 22, 2019
- March 4, 2020
- August 5, 2020

Transportation & Planning Committee meetings:

- April 22, 2019
- December 7, 2020

Public feedback:

- Project website: August 2019
- November 2019 MetroQuest survey



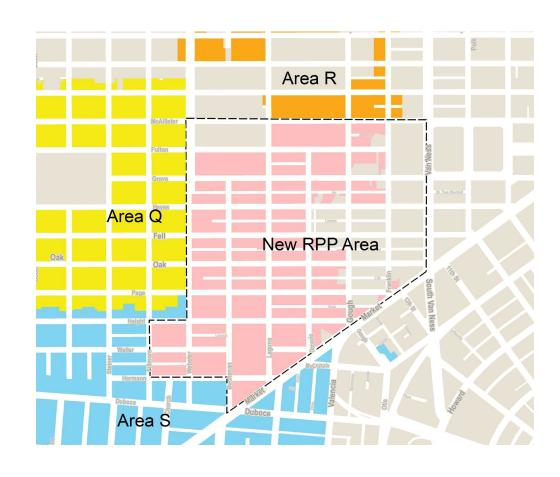
The Plan

Three key elements:

- 1. RPP area and policy modifications
- 2. On-street parking modifications
- Parking and loading modifications to Hayes Street

1. Proposed new RPP Area

- Create new RPP Area to include more residents
- Establish consistent hours & days of enforcement
 - Monday—Saturday
 - 9am—9pm
- All residents limited to one permit per address, with exceptions



2. Proposed parking changes

- Most block faces have no change, stay RPP
- About 31 block faces converted from RPP to Pay or Permit (about 280 spaces)
- 23 unmanaged block faces converted to:
 - RPP (15)
 - Metered (5)
 - Pay or Permit (3)
- Meters only:
 - Monday—Saturday
 - 9am–10pm



RPP v. Pay or Permit

Residential Permit Parking



- Residents with permits exempt
- Visitors park for free for 2 hours
- Typically enforced 8AM-6PM
- Visitor permits must be purchased in advance

Pay or Permit Parking (new)



- Residents with permits exempt
- Visitors pay for needed time
 - No time limit
 - Pay by phone/card/coin
- No need for visitor permits
- Provides greatest flexibility

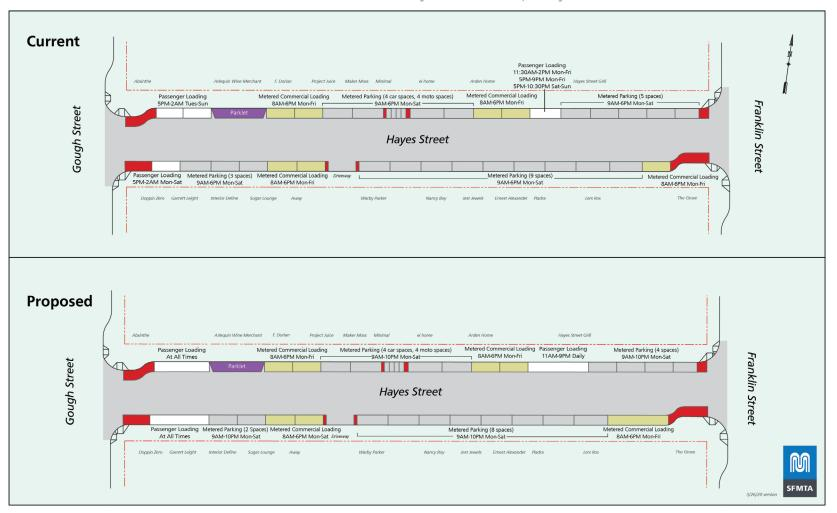
3. Proposed Hayes Street Curb Changes

- 3 blocks of Hayes Street
- More passenger and commercial loading zones
- Better placement of loading zones

Proposed Hayes Street Improvements

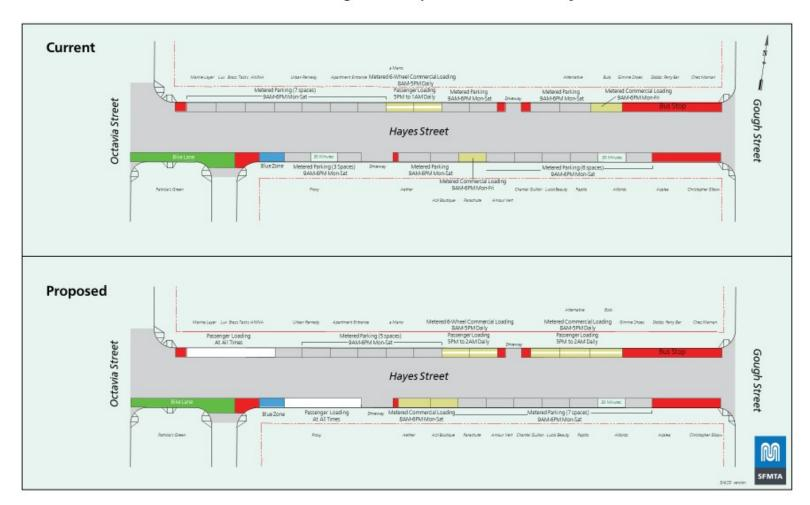
DRAFT Curb Management Proposal - 300 Block of Hayes

Business names are included for reference and do not reflect retail changes since March 2020. Shared Spaces dining zones are also not shown.



Proposed Hayes Street Improvements

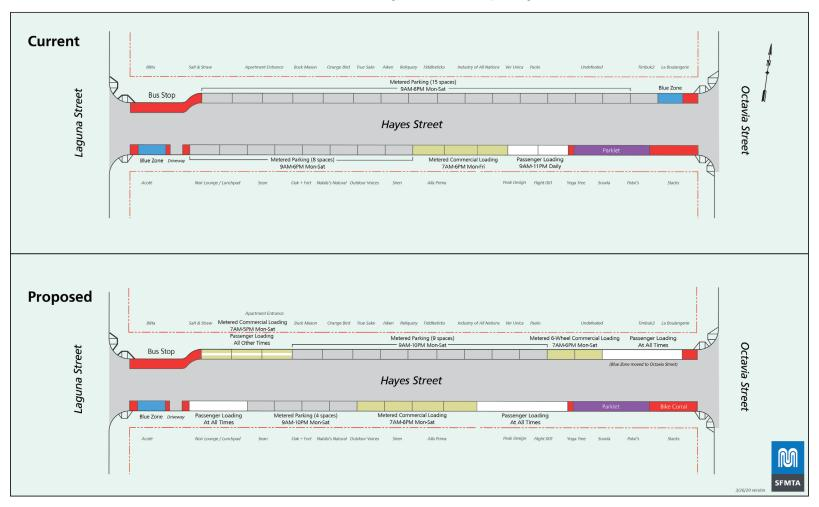
DRAFT Curb Management Proposal - 400 Block of Hayes



Proposed Hayes Street Improvements

DRAFT Curb Management Proposal - 500 Block of Hayes

Business names are included for reference and do not reflect retail changes since March 2020. Shared Spaces dining zones are also not shown



Next Steps

Incorporate feedback from community meeting

Post revised parking management plan on project website

Mail notices of scheduled Public Hearing with description of final proposed plan

Hold Public Hearing and receive feedback on proposed plan

Questions and Comments?

