
BACKGROUND

Project initiation

- The Octavia Boulevard Enhancement Program seeks to make the boulevard and surrounding streets safer, more pedestrian-friendly, and better at serving multiple users.
- SFMTA has received many requests from constituents for traffic calming on Octavia Street around Patricia's Green.
- Community members have also asked for more 'elbow room' around the park and a safer connection across Octavia.
- Staff evaluated traditional traffic calming (speed humps), but determined the area would benefit more from a pedestrianfocused re-design rather than mere management of speeds.



Octavia at Hayes sees conflict between those walking, bicycling, and driving. The dog-leg junction results in congestion and right-of-way is often unclear.

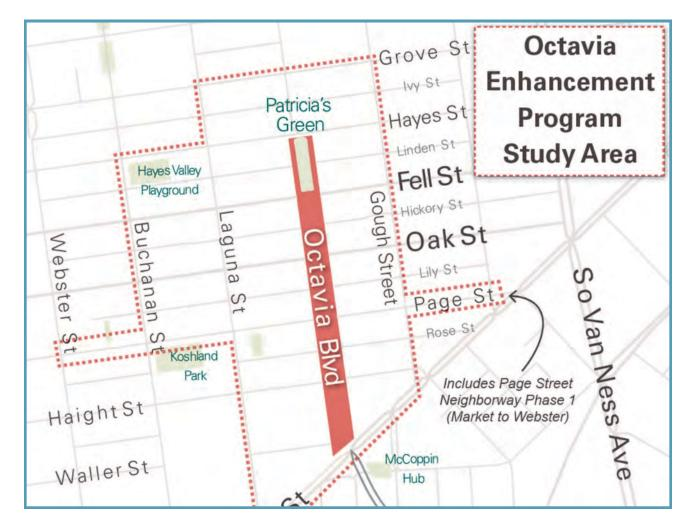




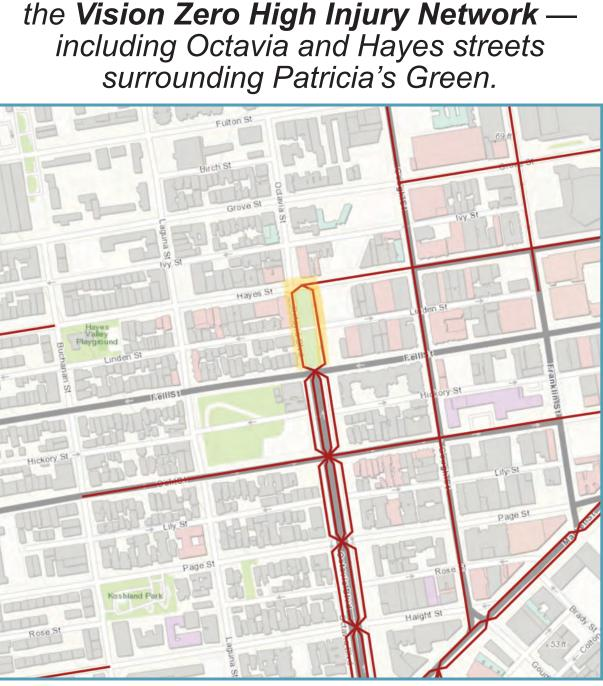


Vision Zero & traffic safety

- In San Francisco, about 30 people die in traffic collisions each year, and one is too many. SFMTA adopted a Vision Zero policy in 2014 with a goal of eliminating all traffic fatalities and reducing injuries caused by collisions.
- Octavia and Hayes streets are on the High Injury Network — the 13% of streets that account for over 70% of traffic collisions resulting in severe and fatal injuries.
- In addition to reported collisions, conflicts between users and unreported traffic incidents are common in the area; staff hear of safety concerns particularly involving children and pets crossing Octavia Street in and out of Patricia's Green.



In addition to this project, the **Octavia** Boulevard Enhancement Program is taking a broader look at the boulevard, focused on a possible re-design of the northbound local lane. It also includes traffic safety and streetscape upgrades on Page Street and other spot improvements throughout the study area.



Octavia 'Open Street' Project Open House — June 4, 2019



The streets highlighted in red below are on



TEMPORARY CLOSURES – Engagement

SFMTA studied traffic patterns and engaged the public at a number of community events that closed Octavia Street to vehicles...

Passers-by wrote comments with ideas for what they'd like to see on Octavia.





2015 & 2016 1-day closures

East side of Patricia's Green only (northbound)

Outdoor open houses to discuss planned projects

June 2017

8-day closure

East side of Patricia's Green and daytime hours only

Two outdoor open houses (Saturday and weeknight)

'Walk n Talk' along Octavia to discuss planned projects


Closure area served as a Walk to Work Day hub

Hosted PROXY events





Collapsible bollards were tested in 2018.



June 2018

17-day closure

Both sides of Patricia's Green and included overnight hours

Temporarily reversed Linden from Laguna to Octavia

Two 'office hours' with staff

Joined HVNA & PROXY events

Weekend meeting with Linden neighbors observe and discuss Mostly positive feedback received from community members during outreach for the temporary closures

Many expressed that the neighborhood needs more people/pedestrian space, especially for children

Some were concerned for additional traffic on Linden and suggested designing for local access and adding traffic calming

There was a desire by some to see expanded 'living alley' treatments on Linden Street

People biking said it was easier to travel thru Hayes & Octavia, but wished for a better connection

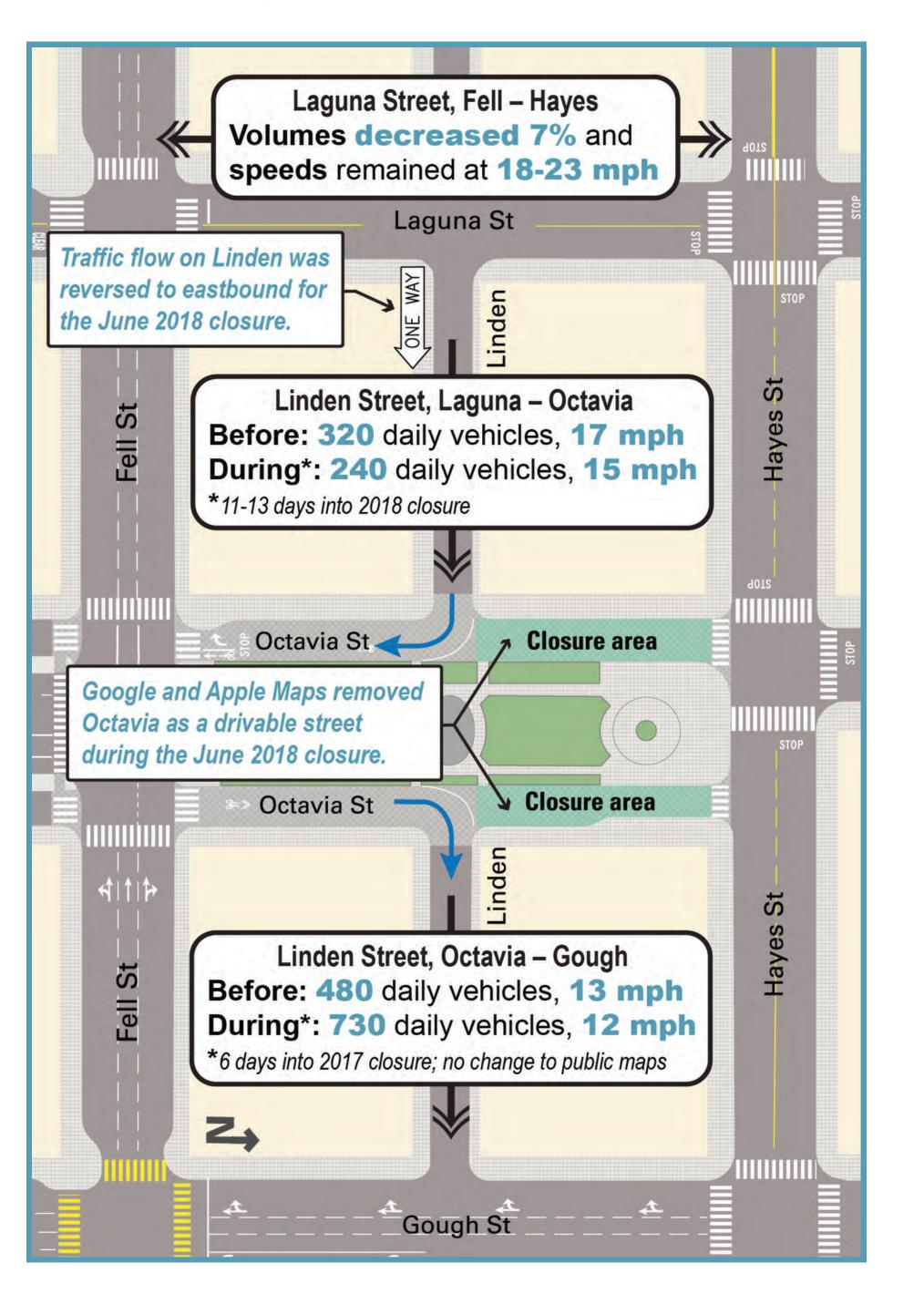
Parking is always a concern in Hayes Valley

Octavia 'Open Street' Project Open House — June 4, 2019

Public feedback

TEMPORARY CLOSURES – Evaluation

Traffic speeds & volumes







The temporary closures resulted in only a modest increase in traffic on Linden in 2017. Though there was an issue with the data collection device used on the Octavia-Gough block in 2018, staff observations and public comment showed that changes to traffic patterns were reduced from the previous year.

The temporary removal of Octavia as a drivable street by mapping providers in 2018 aided in the reduction of traffic on Linden. If approved, the changes would be permanently reflected on maps used by the public and Uber/Lyft drivers.

Observations

People naturally took to the space — the east side of Patricia's Green is well activated; the west side could use something more formal.

Turning Hayes & Octavia into a T intersection simplified the junction for all modes of travel, both benefitting safety and improving traffic flow.

There is a need for more and better located loading space around the Green.



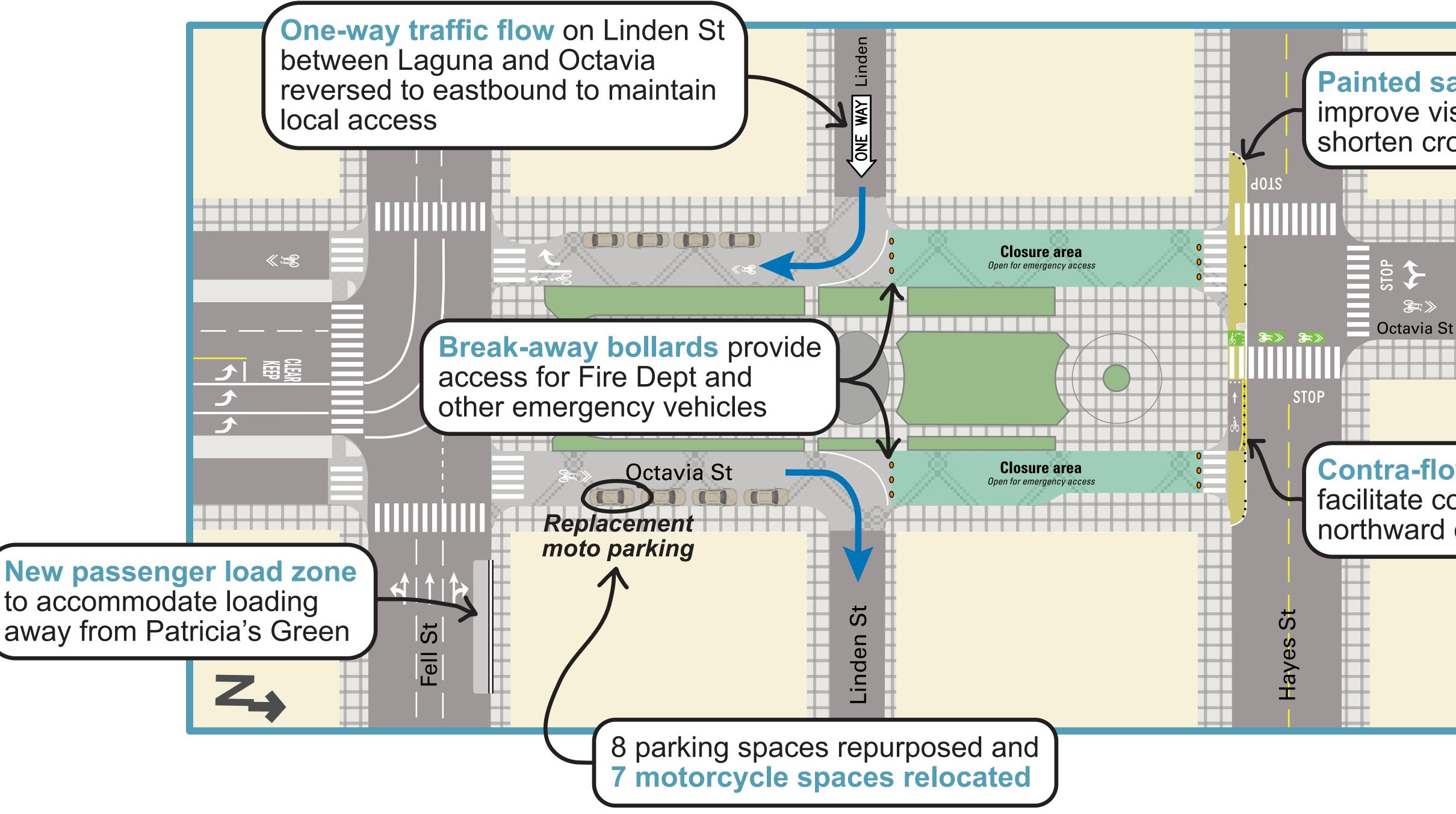
A portion of the east side is curb-less, helping to integrate the park with the adjacent sidewalk.



Octavia 'Open Street' Project Open House — June 4, 2019

Break-away bollards – which collapse to provide immediate access for emergency services – were successfully used in 2018.

CONCEPT PLAN





VISION SF SF SF SF



Octavia 'Open Street' Project Open House — June 4, 2019

Painted safety zone to improve visibility and shorten crossing distance \gg

Contra-flow bike lane to facilitate connections northward on Octavia St

FUTURE EFFORTS

'Living Alley' treatments

A 'Living Alley' is a street designed as a place for people. Its design can reconfigure the geometry and surfacing of the street, or simply add low-cost amenities while maintaining a more traditional design. Whatever approach, Living Alleys calm and discourage thru traffic to give priority to people walking.

The 2008 Market-Octavia Plan included Living Alleys as one of the anticipated improvements in the plan area.

Elements in the Living Alley toolkit that might fit Linden Street:

Sidewalk gardens **Planter boxes**

Raised crosswalks **Decorative paving**

Light strings or other creative lighting



Hanging lanterns over Linden St connect the shared, curb-less end at Gough with Patricia's Green.

Sidewalk gardens add interest and absorb rainwater.







Development and other projects

- Trees
- **Public art**

- Housing development: Former freeway and other parcels are still pending development; housing will replace those parcels temporarily hosting PROXY and Biergarten.
- Octavia streetscape: This project team is considering adding 'living alley' streetscape enhancements to Octavia Blvd's northbound local lane between Page and Fell streets.
- Parking management: SFMTA's Curb Management team is in the early stages of a parking plan, focused on addressing the affects of development and new mobility options, as well as re-thinking Residential Permit Parking.

Raised crosswalks slow traffic and could be used at the Fell and Gough entries to Patricia's Green.

Stamped/colored asphalt calms traffic and creates a more neighborhood feel.

Octavia 'Open Street' Project Open House — June 4, 2019





NEXT STEPS

Why now?

- Vision Zero: The City is committed to acting quickly to install safety improvements, particularly on the High Injury Network.
- **Traffic circulation:** We are confident the modified traffic patterns will work provided what was learned from the temporary closures over the past four years.
- Emergency access: The project team has developed a design solution for providing emergency access — last year finding success with collapsible bollards to secure the space.
- Maintenance: There is now a viable option to keep the block clear of trash and debris — we plan to use the same mini street sweepers that clean our protected bikeways.
- **Enjoy it now!** With housing to replace the PROXY and Biergarten sites still a couple years away, there there is still time to enjoy more public space before construction begins.







Octavia 'Open Street' Project Open House — June 4, 2019

SFMTA Board public hearing



Expected date: Tues, July 16th at 1pm[^] City Hall, Room 400

As informed by this public outreach event, staff anticipate presenting the final project proposal to the SFMTA Board of Directors in July. This would be the official public hearing for the project and your opportunity to formally provide your comment, either by attending in person or writing beforehand.

[^]We will confirm the SFMTA Board hearing date and additional information via a project update and street postings.

