Project Overview

Key Facts

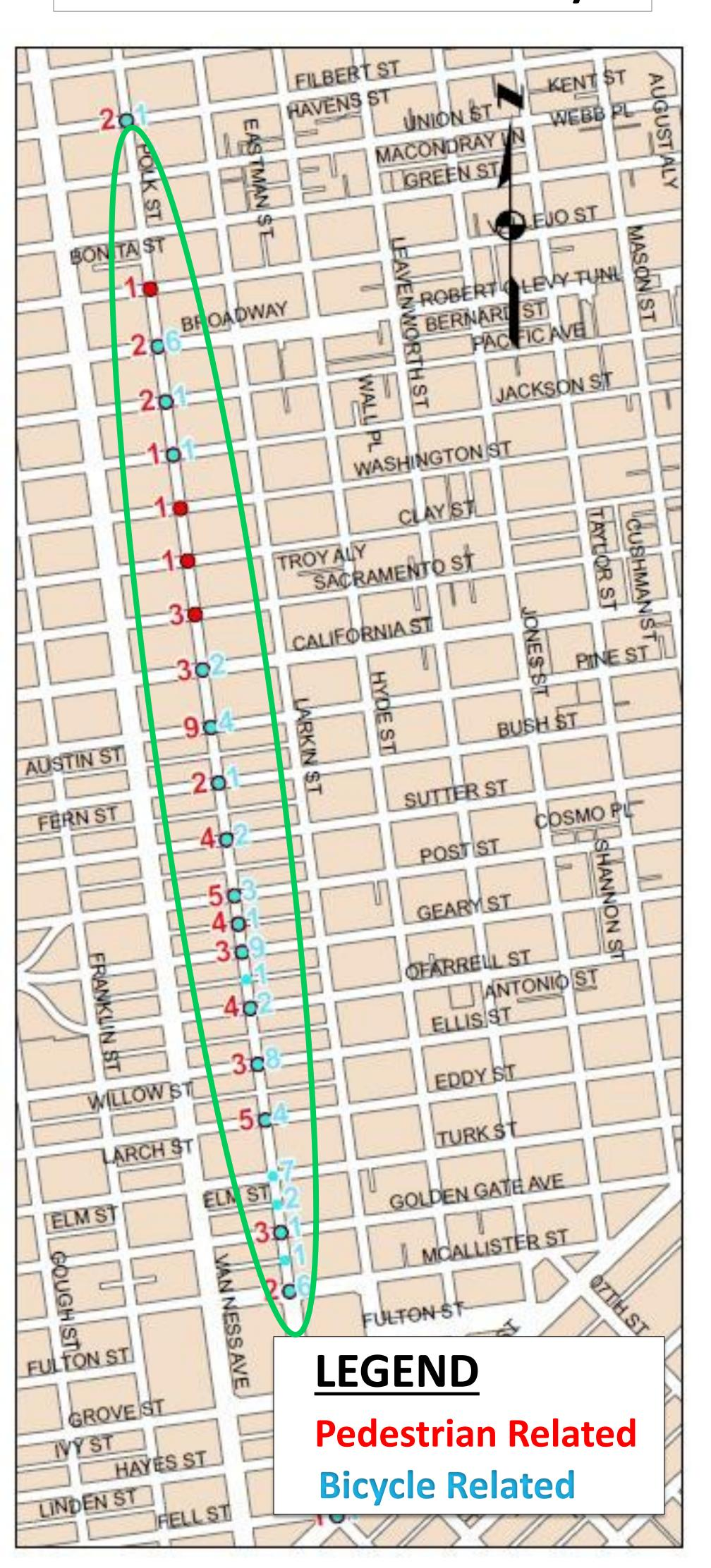
- Project funded by Prop B
 Bonds & coordinated with
 street repaving in 2015
- Part of overall citywide effort to improve pedestrian & bicycle safety & promote neighborhood commercial districts
- Polk Street has one of the highest concentrations of pedestrian and bicycle injury collisions in the city



Project Goals

- Create a green, vibrant street for people shopping and living near Polk Street
- 2. Make Polk Street an inviting place to walk and bike
- 3. Improve safety for everyone

5 Year Collision Summary



Parking Overview

NARROWER PORTION Union to Post Streets

On-street spaces in	On-street spaces on
area	Polk Street
1300	240 (18%)

Total spaces in area	Spaces on Polk St
2000	240 (10%)

Potential Gain on Cross Streets

20

WIDER PORTION Post to McAllister Streets

On-street spaces in	On-street spaces on
area	Polk Street
810	90 (11%)

Total spaces in area	Spaces on Polk St
3100	90 (3%)

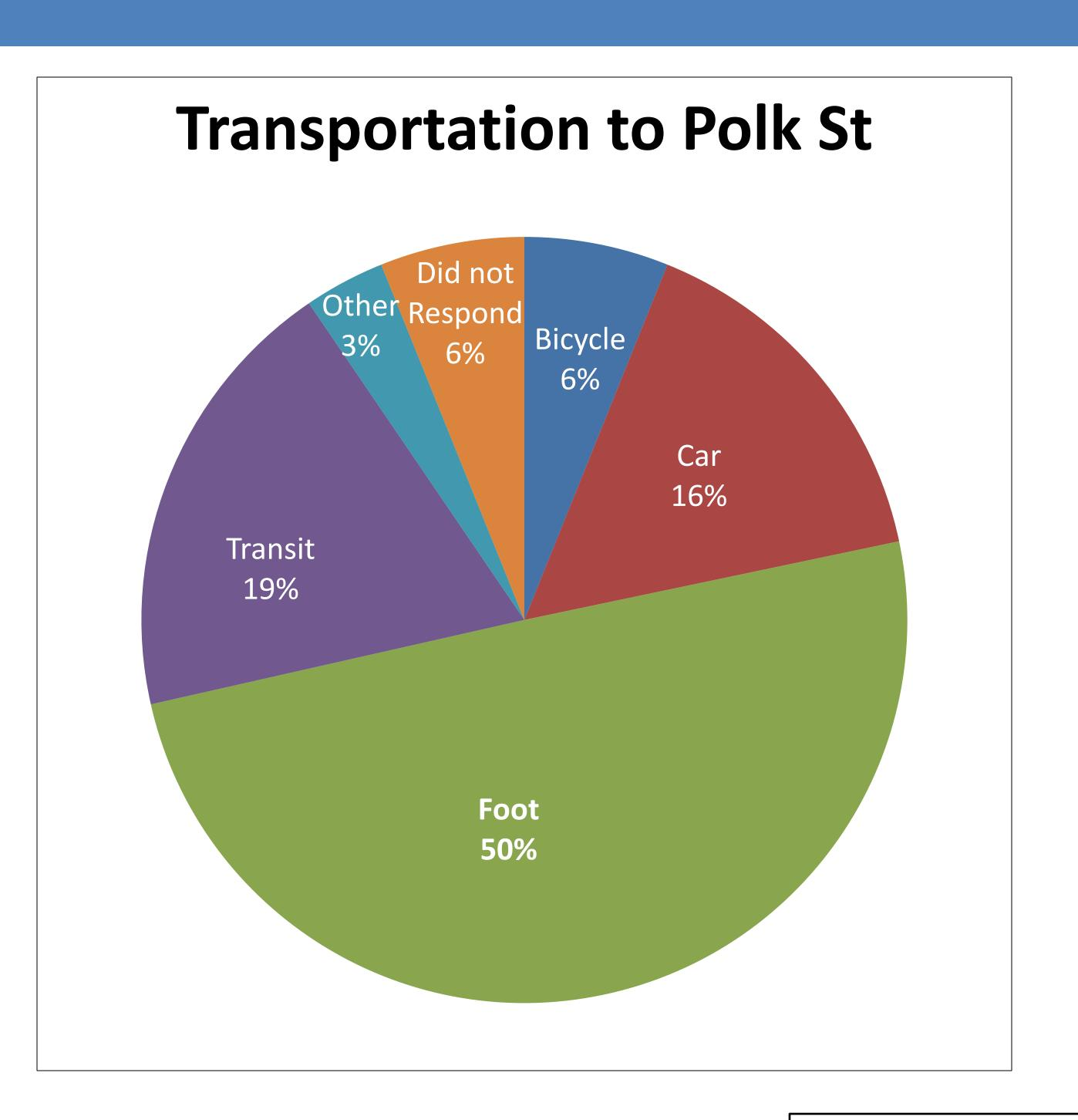
Potential Gain on Cross Streets

5



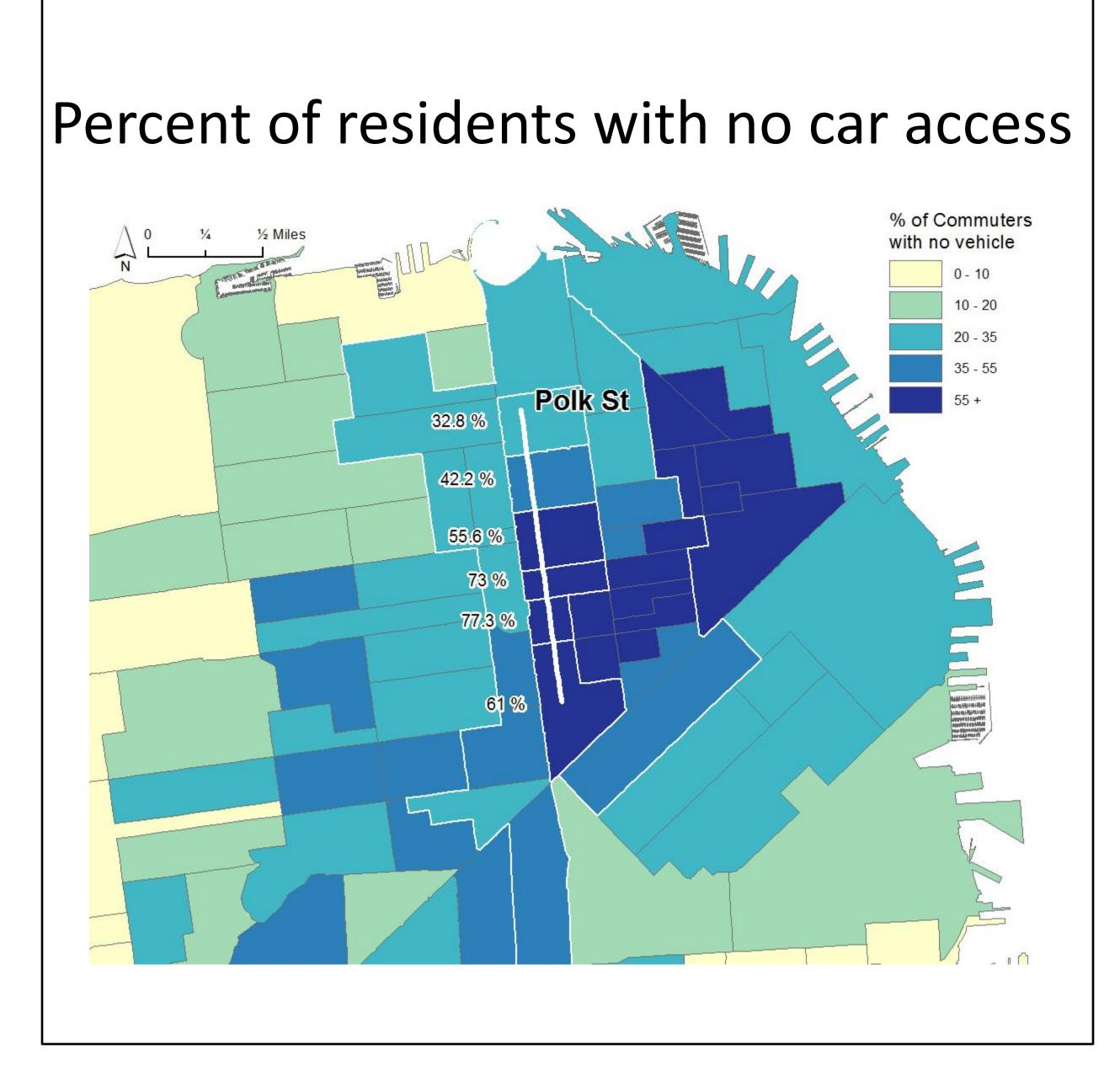
<u>NOTE:</u> These parking numbers are approximate and include modifications proposed for the Van Ness Bus Rapid Transit (BRT) project.

Transportation Choices



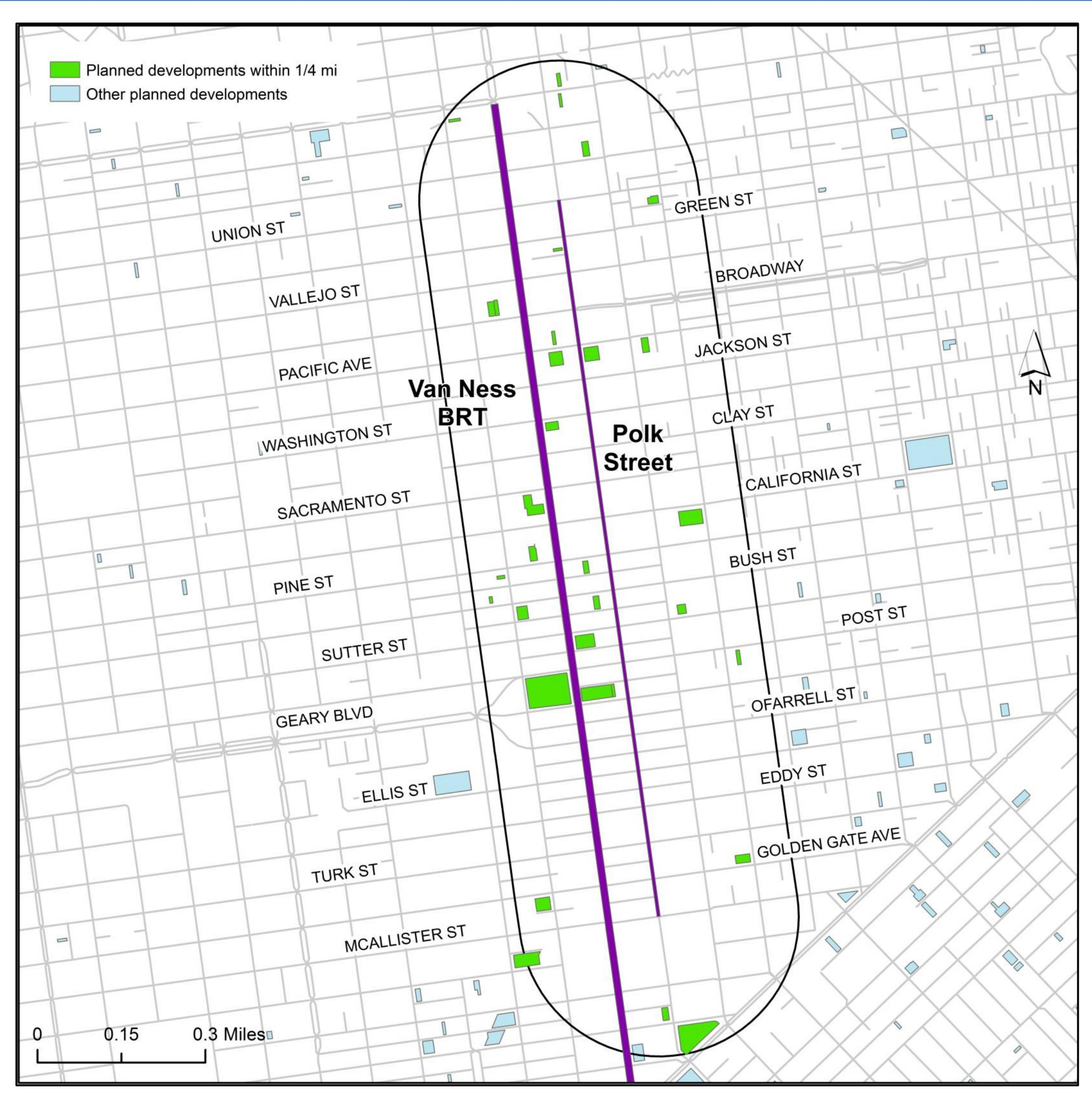
An SFMTA survey
found that most
people don't drive to
Polk Street

Census data
indicates that many
local residents do
not own cars



Nearby Projects

(based on approved building permits)



Number of planned developments: 36

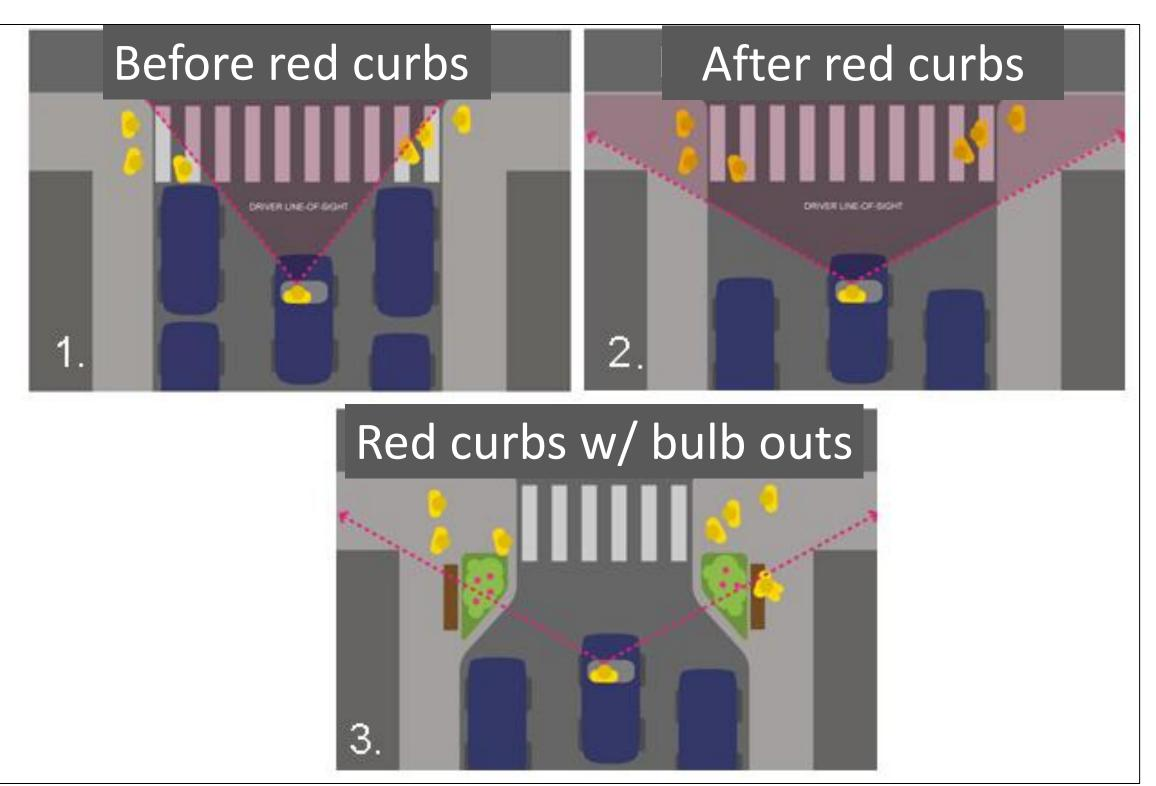
Net additional residential units: 2,249

Net additional non-residential square footage: 633,799 sf

Data from SF Planning Department Pipeline Report

Pedestrian Safety Improvements


(will occur regardless of which option is selected)



- Red curbs for visibility
- Bulb-outs
- High visibility crosswalks



Pedestrian signals
 & retiming reduce
 pedestrian
 collisions &
 jaywalking



Raised crosswalks at alleys encourage slower vehicle speeds & better pedestrian visibility

